TRANSPORTATION ALTERNATIVES SET-ASIDE PROGRAM

2017 Call for Projects Recommendations

for the North Central Texas Region

Kevin Kokes
Regional Transportation Council
June 8, 2017





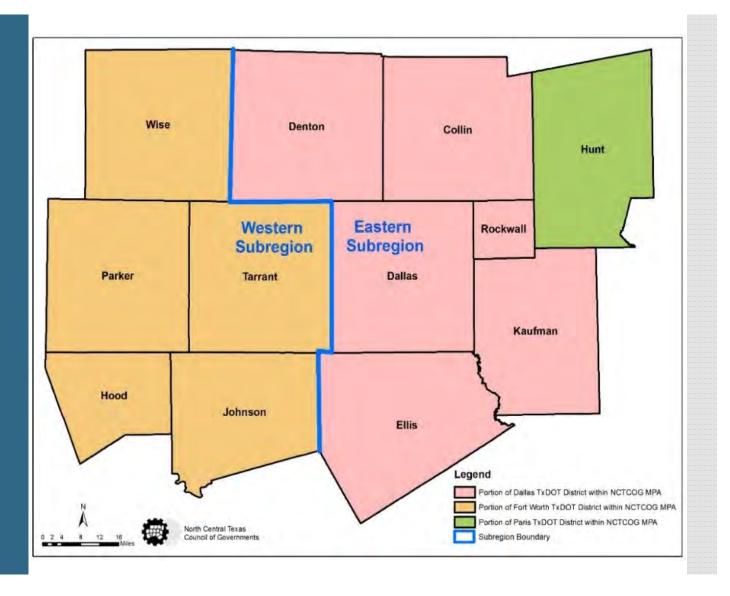
What is the Transportation Alternatives Set-Aside Program?

FAST Act: Fixing America's Surface Transportation

(Current federal transportation funding bill)

- Similar to the previous Transportation Alternatives Program (TAP) and Transportation Enhancements (TE)
- Requires states to sub-allocate to areas based on population
- MPOs serving urbanized areas with populations over 200,000 are responsible for selecting projects through a competitive process

Eligible Project Area





2017

Call for Projects (North Central Texas)

Eligible Project Activities

Active Transportation

Shared-Use Paths
On-Street Bikeways
Bicycle/Pedestrian
Signalization
Sidewalks, Crosswalks,
Curb Ramps
Traffic Controls and
Calming Measures
Signage
Road Diets

Safe Routes to School

Shared-Use Paths
On-Street Bikeways
Bicycle/Pedestrian
Signalization
Sidewalks, Crosswalks,
Curb Ramps
Traffic Controls and
Calming Measures
Signage



Federal Funding Allocation for Fiscal Years 16, 17, 18, and 19

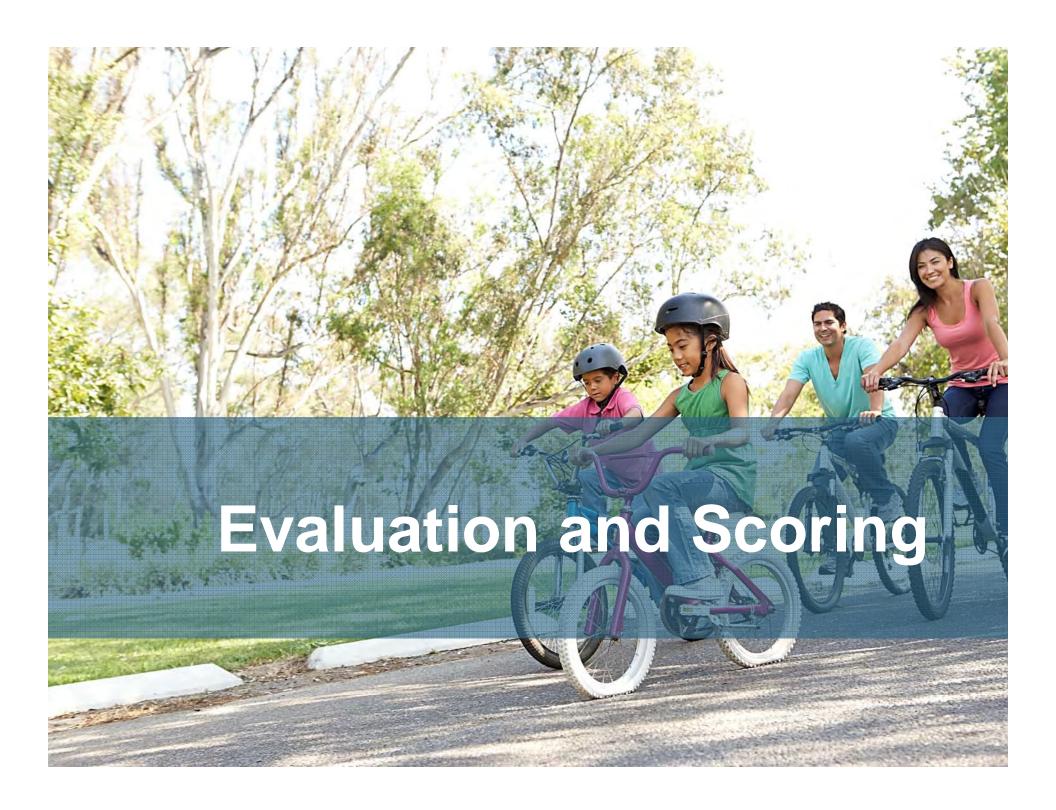
Funding Categories	Western Region (Fort Worth District) (34%)	Eastern Region (Dallas District) (66%)	Total
2016 TAP Funds Carryover (FY 16)	\$ 1,444,697	\$ 2,804,412	\$ 4,249,109
2017 TA Set-Aside Funds Available (FY 17, 18, 19)	\$ 7,890,720	\$ 15,317,280	\$ 23,208,000
Total TA Funds Available	\$ 9,335,417	\$ 18,121,692	1 \$ 27,457,109



= additional funds were identified after the program launch in Dec. 2016

Federal Funding Award Per Project

Maximum Federal Funding Award per Project	Minimum Federal Funding Award per Project	
\$ 5,000,000	\$ 150,000	



Evaluation and Scoring Criteria for **Active Transportation** Projects

Category	Scoring (pts)	Description
Regional Network Connectivity	25	Improves connectivity of Mobility 2040 regional paths and bikeways between cities and counties.
Mobility	20	Improves connections and access to transit.
Safety	15	Improves safety and provides facilities for pedestrians and bicyclists with a high level of comfort and suitability for users of all ages and abilities.
Reducing Barriers	10	Provides safe crossing of existing travel obstacles such as major roadways, interchanges, railroads, and bodies of water.
Congestion Reduction	10	Provide alternative travel options as an option to motor vehicle trips in areas with greater opportunity for walking and bicycling
Destination Density	5	Provides access to areas with a high density of major employers and destinations.
Air Quality Benefits	5	Improves air quality by supporting non-motorized facility usage.
Equity	5	Improves access to disadvantaged populations and underserved communities.
Local Network Connectivity	5	Implements locally planned priorities.

Evaluation and Scoring Criteria for Safe Routes to School Projects

Category	Scoring (pts)	Description
Implements a Local Plan	20	Implements a project identified as a priority in a local Safe Routes to School plan.
Safety	20	Improves the safety of students walking and bicycling to school.
Congestion Reduction	20	Strong potential for the project to increase walking and bicycling by students in lieu of motor vehicle trips to and from school.
Equity	20	Improves school access for disadvantaged populations and underserved communities.
Community Support and Stakeholder Involvement	15	Builds upon demonstrated community support for walking and bicycling to school.
Air Quality Benefits	5	Improves air quality by supporting non-motorized facility usage.

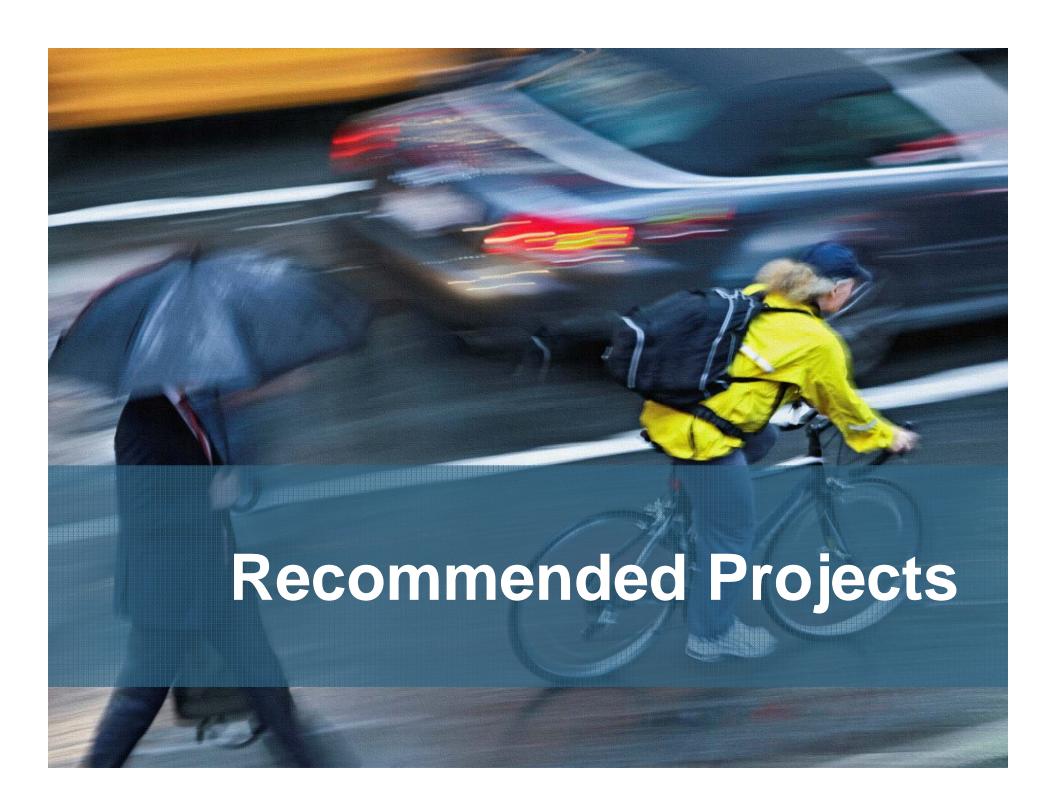
Additional Considerations

Active Transportation Applications and Safe Routes to School Applications

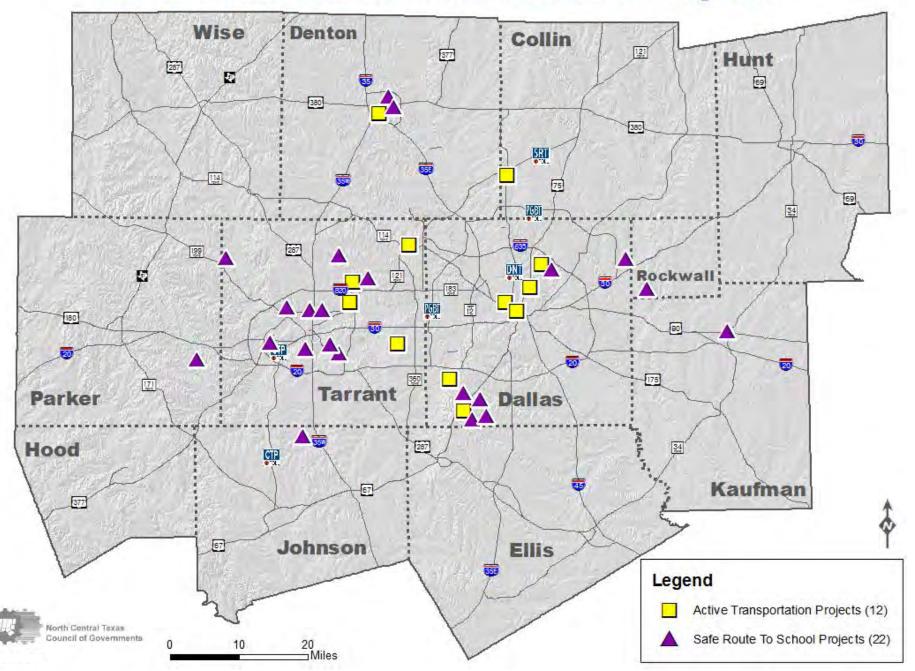
Category	Scoring (pts)	Description
Project Readiness and Other Factors	20	Project readiness / ability to obligate funds and initiate construction quickly. Other factors related to project impact upon the community.
Project Innovation	5	Project implements innovative or new treatments and technology that can serve as a model for the region.

2017 TA Set-Aside Applications Received and Requested Federal Funding

Funding Categories	Western Region (Fort Worth District)	Eastern Region (Dallas District)	Total
Active Transportation	\$ 10,956,589	\$ 23,581,601	\$ 34,538,190
Safe Routes to School	\$ 12,264,968	\$ 9,520,911	\$ 21,787,879
Total Requested Federal Funding	\$ 23,221,557	\$ 33,102,512	\$ 56,324,069
Total Number of Applications	31	30	61



2017 TA Set-Aside Recommended Projects DRAFT



Recommended Project Scoring Tables

- Tables are provided with detailed scoring information.
- Please note: shaded projects are recommended to have reduced funding based on ineligible expenses or various cost factors.

\$

 Reduced amounts were confirmed with the recommended agency.



2017 TA Set-Aside Funding Recommendations Fort Worth District: Active Transportation

	Nominating Entity	Project Name	Recommended Federal Funds
1	City of Grapevine	Dallas Road TOD Corridor / Cotton Belt Trail Extension	\$ 5,000,000
2	City of North Richland Hills	NRH Active Transportation Project for Trail / On-Road	\$ 617,294
3	City of Richland Hills	Richland Hills TRE Connection	\$ 1,677,121
4	City of Arlington	Julia Burgen Linear Park Trail System	\$ 542,568
		Total	\$ 7,836,983

\$

= highlighted projects indicate reduced funding based on reductions in project scope, design costs, or other project elements.

2017 TA Set-Aside Funding Recommendations Fort Worth District: Safe Routes to School

	Nominating Entity	Project Name	Recommended Federal Funds
1	City of Fort Worth*	CC Moss Elementary School SRTS	\$ 310,736
2	City of Fort Worth*	Diamond Hill Elementary School SRTS	\$ 676,906
3	City of Fort Worth*	WJ Turner Elementary School SRTS	\$ 541,572
4	City of Fort Worth*	ML Phillips Elementary School SRTS	\$ 551,405
5	City of Fort Worth*	D. McRae Elementary School SRTS	\$ 383,734
6	City of Burleson	Irene Street & Gardens to Johnson Safe Routes Project	\$ 1,721,019
7	City of Fort Worth*	Bonnie Brae Elementary School SRTS	\$ 310,677
8	City of Fort Worth*	Daggett Elementary/ Montessori School SRTS	\$ 428,775
9	City of Keller	Whitley Road Safe Routes to School	\$ 775,039
10	City of North Richland Hills	Smithfield Middle School	\$ 211,137
11	City of Aledo	Old Annetta Road - Safe Routes to School	\$ 833,880
12	Azle ISD	Walnut Creek Elementary Pedestrian Walkway	\$ 301,116
*	= projects to be co	\$ 7,045,996	

2017 TA Set-Aside Funding Recommendations Dallas District: Active Transportation

	Nominating Entity	Project Name	Recommended Federal Funds
1	City of Dallas	Trinity Strand Trail Phase 2	\$ 5,000,000
2	City of Denton	Sycamore - Welch Active Transportation Connection	\$ 762,508
3	City of Dallas	Lake Highlands Trail Phase 2A, 2B	\$ 4,079,294
4	City of Dallas	Union Bikeway Connector	\$ 610,150
5	City of Dallas	Ridgewood Trail Lighting	\$ 687,280
6	City of Plano	Legacy Drive / Dallas Parkway Pedestrian / Bicycle Crossing	\$ 355,784
7	City of Cedar Hill	South Clark Rd. Trail Veloweb Connection	\$ 1,053,151
8	Dallas County	FM 1382 Sidepath	\$ 1,628,951
		Total	\$ 14,177,118

2017 TA Set-Aside Funding Recommendations Dallas District: Safe Routes to School

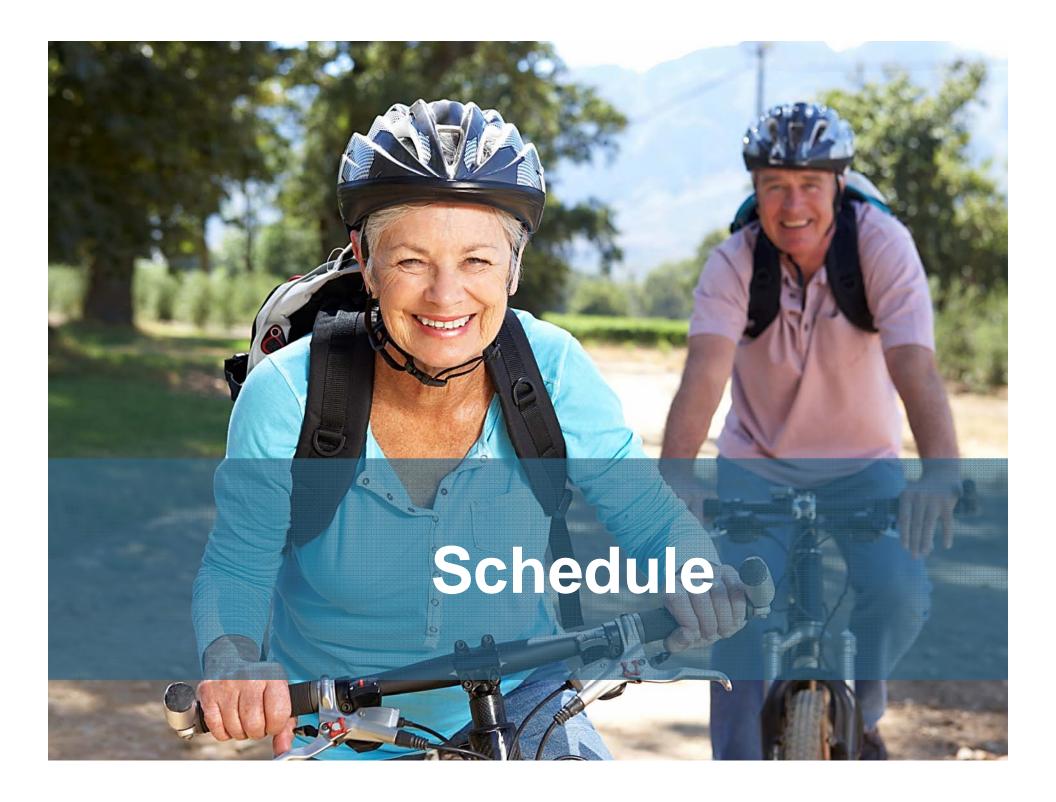
	Nominating Entity	Project Name	Recommended Federal Funds
1	City of Denton*	Ginnings Elementary School Sidewalk Project	\$ 525,142
2	City of Denton*	Lee Elementary School Sidewalk Project	\$ 237,169
3	City of Terrell	Dr. Bruce Wood ES Connection Extensions	\$ 534,380
4	City of Heath	SRTS Trail Project - Smirl & Hubbard	\$ 380,228
5	City of Cedar Hill*	Group 4 - Sidewalk and Crosswalk Improvements	\$ 129,981
6	City of Cedar Hill*	Group 1 - Sidewalk and Crosswalk Improvements	\$ 757,518
7	City of Cedar Hill*	Group 2 - Sidewalk and Crosswalk Improvements	\$ 594,745
8	City of Dallas	Lake Highlands Trail Northern Extension	\$ 1,597,200
9	City of Rowlett	Miller Rd. and Chiesa Rd. Sidewalk	\$ 349,348
10	City of Cedar Hill*	Group 3 - Sidewalk and Crosswalk Improvements	\$ 77,616
*	= projects to be cor	\$ 5,183,327	

Recommended Federal Funding

Funding Categories	Western Region (Fort Worth District)	Eastern Region (Dallas District)	Total
Active Transportation (12 Projects)	\$ 7,836,983	\$ 14,177,118	\$ 22,014,101
Safe Routes to School (22 Projects)	\$ 7,045,996	\$ 5,183,327	\$ 12,229,323
Total Recommended Federal Funding (34 Projects)	\$ 14,882,979	\$ 19,360,445	\$ 34,243,424

Recommended Federal Funding, cont.

Funding Categories	Western Region (Fort Worth District)	Eastern Region (Dallas District)	Total
2016 TAP Carryover (FY 16)	\$ 1,444,697	\$ 2,804,412	\$ 4,249,109
2017 TA Set-Aside Funds Available (FY 17, 18, 19)	\$ 7,890,720	\$ 15,317,280	\$ 23,208,000
Total TA Set-Aside Funds Recommended	(34%) \$ 9,335,417	(66%) \$ 18,121,692	\$ 27,457,109
CMAQ Funds Recommended	\$ 5,547,562	\$ 1,238,753	\$ 6,786,315
Total Recommended TA Set-Aside and CMAQ Funding	\$ 14,882,979	\$ 19,360,445	\$ 34,243,424



Schedule

	Date
BPAC / Transportation Alternatives Call for Projects Public Meeting	11/16/16
STTC Action (CFP Guidelines)	12/2/16
RTC Action (CFP Guidelines)	12/8/16
Call for Projects <u>Opens</u>	12/12/16
Application Workshop	12/14/16
Deadline for Meetings to Review Applications for Completeness	2/10/17
Call for Projects <u>Closes</u>	<u>2/24/17</u> ; <u>5:00pm</u>
Review of Projects / Scoring by NCTCOG	March – April
Public Meetings	Early May
STTC Action (Selected Projects)	5/26/17
RTC Action (Selected Projects)	6/8/17
Meetings with Awarded Agencies (Dallas District)	6/21/17
Meetings with Awarded Agencies (Fort Worth District)	6/22/17
Submittal Deadline for Transportation Improvement Program (TIP) modifications (November 2017 Cycle)	7/28/17
Approval of Statewide Transportation Improvement Program (STIP)	Nov/Dec 2017

Approval of the:

Requested Action

- 2017 Transportation Alternatives Set-Aside Program (TA Set-Aside) Call for Projects as provided in Reference Item 4.2, which includes the use of a combination of TA Set-Aside and Congestion Mitigation and Air Quality Improvement Program funds.
- Ability to administratively amend the TIP/STIP and any other documents as appropriate to include all TA Set-Aside projects in the Region.



Questions?







Contact Information

Karla Weaver, AICP

Sustainable Development Senior Program Manager kweaver@nctcog.org 817-608-2376

Kevin Kokes, AICP

Principal Transportation Planner kkokes@nctcog.org 817-695-9275

Shawn Conrad

Senior Transportation Planner sconrad@nctcog.org 817-705-5695

Daniel Snyder

Transportation Planner dsnyder@nctcog.org 817-608-2394

Kathryn Rush

Transportation Planner krush@nctcog.org 817-704-5601





