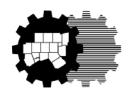
TRANSPORTATION IMPROVEMENT PROGRAM (TIP) PROJECT IMPLEMENTATION WORKSHOP

Presented by
North Central Texas Council of Governments
and
Texas Department of Transportation

Friday, August 22, 2014





TIP PROJECT IMPLEMENTATION WORKSHOP TOPICS

- Introductions
- Purpose, Objectives, and Responsibilities
- Project Delivery Expectations
- Funding Programs and Project Eligibility
- Project Selection and Development Process
- Project Guidance
- Project Modifications, Tracking, and Close-out
- Questions/Comments

PURPOSE, OBJECTIVES, AND RESPONSIBILITIES

PURPOSE AND OBJECTIVES

- Provide a refresher on the TIP project implementation process
 - Transportation needs
 - Sources of funding
 - Project selection and development
 - TxDOT & NCTCOG construction/implementation guidelines
 - Project tracking and closeout processes for TxDOT and NCTCOG
- Emphasize the importance of expedient and efficient project delivery practices

TRANSPORTATION FUNDING AND PROJECT IMPLEMENTATION

A COLLABORATIVE EFFORT

Local Governments

- Cities
- Counties

Texas Department of Transportation


- Dallas
- Fort Worth
- Paris

Transit Agencies

- DART
- FWTA (The T)
- DCTA & Others

Transportation Agencies

- NTTA
- DFW Airport
- Others



MAIN PROGRAMMING FUNCTIONS RTC ROLES

- Project selection and funding
- TIP documents, currently 2013-2016
 - Transportation Improvement Program (TIP)
 - Statewide Transportation Improvement Program (STIP)
 - 2015-2018 pending State and federal approval
- Quarterly modifications to the TIP/STIP

PROJECT IMPLEMENTATION NCTCOG STAFF RESPONSIBILITIES

- Evaluates, selects and recommends projects for RTC approval
- Develops the TIP document and quarterly modifications
- Provides project implementation assistance
- Aids in the implementation and tracking of all active and completed projects
- Provides guidance/assistance through the process
- Determines eligibility of project elements (in coordination with TxDOT and federal agencies)
- Implements RTC funds and policies consistently
- Acts as a steward of public funds

PROJECT IMPLEMENTATION TXDOT STAFF RESPONSIBILITIES

- Funding of TxDOT categories including the provision of State matches
- Project tracking
- Fund tracking and reporting
- Agreements
- Invoicing

PROJECT DELIVERY EXPECTATIONS

PROJECT DELIVERY EXPECTATIONS

- RTC expects that all project phases will adhere to the schedules as reported by the agencies
 - Data collected through TIP modifications and TIP Development
- Insufficient or inaccurate communication on the project schedule results in the following:
 - Project delays
 - Financial constraint problems
 - Increase in number of TIP modifications to accommodate fiscal year changes

TIP Modification Cycle	FY 2013	FY 2014
May	6	8
August	39	35
Total	45	43

PROJECT DELIVERY EXPECTATIONS TXDOT STIP ACCOUNTABILITY REPORT

- State legislative mandate to ensure timely project delivery
- It is a State performance measure

	Percentage of Projects that Let On Time by TxDOT District		
Fiscal Year	Dallas	Fort Worth	Paris
2009	40%	64%	43%
2010	49%	40%	30%
2011	58%	61%	33%
2012	85%	68%	100%

PROJECT DELIVERY EXPECTATIONS INACTIVE PROJECTS

- Federal Highway Administration Inactivity List
 - Projects that do not have charges at least four months after agreement execution
 - Engineering obligations over 10 years old
 - Right-of-way obligations over 20 years old
- Timely billings for Federal reimbursements are needed to remain off the inactive projects list
 - Bill regularly to avoid being flagged as inactive

FUNDING PROGRAMS AND PROJECT ELIGIBILITY

FUNDING SOURCES/CATEGORIES

- STP-MM
- CMAQ
- CMAQ "Flex"
- Metropolitan Corridor
- RTC/Local
- Texas Mobility Funds
- Toll Bonds
- Regional Toll Revenue

- Proposition 14
- Proposition 12
- Transportation Development
 Credits
- Transportation Enhancement
 Program
- Transportation Alternatives
 Program
- Category 12 Strategic Priority (Category 5 & 7 Reconciliation)

FUNDING SOURCES/CATEGORIES

SURFACE TRANSPORTATION PROGRAM-METROPOLITAN MOBILITY (STP-MM)

- Known as "Mobility Funds"
- Federal funds
- Selected by the RTC
- Used on capacity increasing projects (Freeway/HOV improvements, arterial street widenings/extensions, traffic flow improvements, air quality projects, etc.)
- Receive \$89M/year on average

FUNDING SOURCES/CATEGORIES CONGESTION MITIGATION AND AIR QUALITY IMPROVEMENT PROGRAM (CMAQ)

- Known as "Air Quality Funds"
- Federal funds
- Selected by the RTC
- Used on projects with emissions benefits (Traffic flow improvements, bus/rail transit expansion, other air quality projects)
- Receive \$74M/year on average

FUNDING SOURCES/CATEGORIES CMAQ "FLEX" PROGRAM

- MAP-21 legislation enabled up to 50% of CMAQ funds to be converted to a more flexible source
- Federal funds
- Selected by TxDOT and the RTC
- Fund eligibility similar to STP-MM funds
- Variable amount of funding (only \$25M to date for our region)

FUNDING SOURCES/CATEGORIES METROPOLITAN CORRIDOR FUNDS

- Also known as "Category 2 Funds"
- Combination of federal and State funds
- Selected jointly by the RTC and TxDOT (generally through the Unified Transportation Program or UTP approval process)
- Used on capacity increasing projects along major urban highway corridors
- Only available to projects on the state highway system
- Variable amount of funding per year

FUNDING SOURCES/CATEGORIES RTC/LOCAL FUNDS

- Local funds created by and available to the RTC
- Selected by the RTC
- Primarily used for Air Quality and Sustainable Development projects
- \$83M in authorized funds exist and is mostly programmed
- Hope to develop future partnerships that will refuel this fund

FUNDING SOURCES/CATEGORIES TEXAS MOBILITY FUNDS (TMF)

- Funded by registration/user fees
- Used on major transit and highway projects
- Selected by the RTC with final approval by the Texas
 Transportation Commission (TTC) or just by the TTC
- Variable amount of funding

FUNDING SOURCES/CATEGORIES TOLL BONDS

- Funded by North Texas Tollway Authority (NTTA) or through Comprehensive Development Agreements (CDAs) [CDAs are also known as public-private partnerships]
- Toll bonds typically used to finance projects that produce revenue such as toll roads and HOV/ managed lane projects
- Variable amount of funding

FUNDING SOURCES/CATEGORIES REGIONAL TOLL REVENUE (RTR) FUNDS

- Funded with toll proceeds from toll projects--NTTA or CDA
- Source of funds:
 - Up-front payment by tolling entity,
 - Excess revenue payment by tolling entity, or
 - Interest accrued on these funds
- May be spent on state highway system, public transit, or air quality projects
- Selected by the RTC with strong participation levels from local agencies (cities, counties, etc.)
- Final approval by the Texas Transportation Commission
- Variable amount of funding—to date, the region has
 ≈ \$3.6 billion in RTR funds from SH 121 and SH 161
- \$2.19 billion spent as of June 2014

FUNDING SOURCES/CATEGORIES PROPOSITION 14

- Revenue bonds backed by future dollars in Fund 6
- Fund monies may be spent to acquire right-of-way, build, maintain and police public roadways, and to enforce traffic and safety laws
- Helps to advance projects to reduce project backlog
- Does not bring new money to the table (debt financing)
- Variable amount of funding

FUNDING SOURCES/CATEGORIES PROPOSITION 12

- Backed by funds from the State's general fund
- Fund monies may be spent to acquire right-of-way, build, maintain and police public roadways, and to enforce traffic and safety laws
- Helps to advance projects to reduce project backlog
- Does not bring new money to the table (debt financing)
- Variable amount of funding

FUNDING SOURCES/CATEGORIES TRANSPORTATION DEVELOPMENT CREDITS (TDCs)

- TDCs are "earned" by the region when toll revenues are used to fund capital projects on public highways
- TDCs are not money or cash
- They do not increase funding for a given project
- Eligible "match" to federal funding award
- 465 million credits available presently in DFW region
- 131.46 million TDCs programmed to date

FUNDING SOURCES/CATEGORIES CATEGORY 12 STRATEGIC PRIORITY

- Projects with specific importance to the State
- Funds projects that:
 - Promote economic opportunity
 - Increase efficiency on military deployment routes
 - Retain military assets in response to the federal military base realignment and closure reports
 - Maintain the ability to respond to both man-made and natural emergencies
- Provide pass-through toll financing for local communities
- Projects are selected by TxDOT

FUNDING SOURCES/CATEGORIES

CATEGORY 12 STRATEGIC PRIORITY (CMAQ & STP-MM RECONCILIATION)

- NCTCOG staff in coordination with TxDOT staff work to reconcile the Category 5 and 7 funds annually.
- These funds represent a periodic reallocation of funds identified as part of the annual reconciliation
- Funds are placed into the following subcategories
 - Category 12 (S) for Category 7 (STP-MM) Reconciliation
 - Category 12 (C) for Category 5 (CMAQ) Reconciliation
- Shown as Category 12 (S) and Category 12 (C) in the TIP/STIP
- Variable amount of funding

ELIGIBILITY FOR FEDERAL FUNDS FEDERAL FUNCTIONAL CLASSIFICATION SYSTEM

Functional Classification Eligibility		
Principal Arterials (Rural/Urban), Including Interstates	Eligible	
Minor Arterials	Eligible	
Major Collectors	Eligible	
Minor Collectors	Not Eligible	
Local Streets	Not Eligible	
Local Roads	Not Eligible	

Projects must be on the Federal-aid Highway System, and Facility must be functionally classified above a major collector

PROJECT SELECTION AND DEVELOPMENT

PROJECT SELECTION

Occurs through:

- Calls for projects
- Funding initiatives

Involves:

- Competitive project selection (technical review),
- Strategic project selection (based on priorities), or
- Partnerships ("roundtable discussions")

Timing:

- Federal funds = every 2-3 years or as funds become available
- Regional Toll Revenue, RTC/Local = as funds become available

PROJECT SELECTION

Projects Can Be Submitted:

- Through calls for projects
- In between calls for projects, agencies can request project funding; however, there is no guarantee that the project will be funded between calls

Future Calls for Projects:

- Anticipate funding the Metropolitan Transportation Plan (MTP) in the future
- In this scenario, there would be no large calls for projects
- Instead, Staff and the RTC would review the staging of the MTP to identify the next subset of projects to fund

APPROVAL PROCESS

- Staff review & recommendation
- Public Involvement
- STTC Action
- RTC Action
- Commission approves projects through UTP
- Commission concurrence on RTR-funded projects
- Add projects to TIP/STIP
- Local agency signs agreement with TxDOT

PRIORITIZATION OF IMPROVEMENTS IN THE MOBILITY PLAN

Maintenance and Operation of Existing Facilities

Improve Efficiency of Existing Facilities

Trans. System Management Intelligent Trans. Systems

Remove Trips From System

Carpool/Vanpool Program Pedestrian/Bicycle Facilities

Induce Switch to Transit

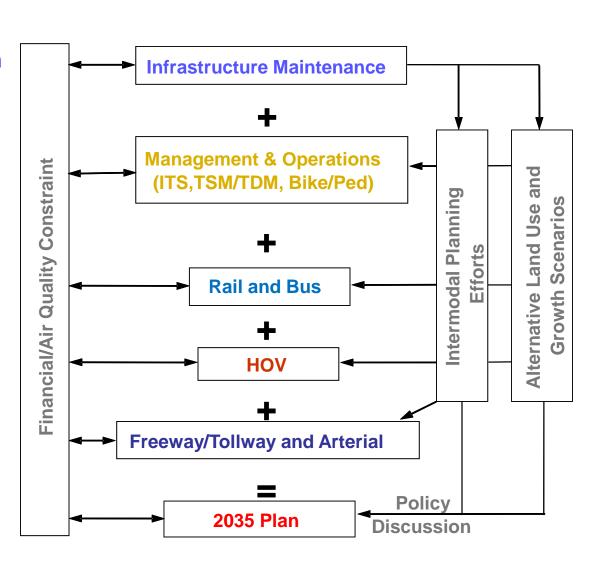
Bus/Commuter Rail/Light Rail

Increase Auto Occupancy

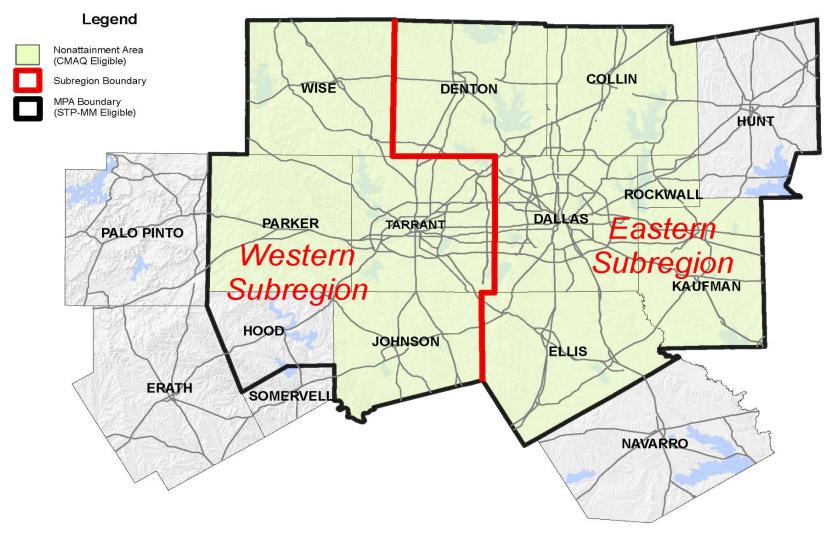
HOV System

Additional Single Occupant Vehicle Capacity

Freeway/Tollway
Regional Arterial



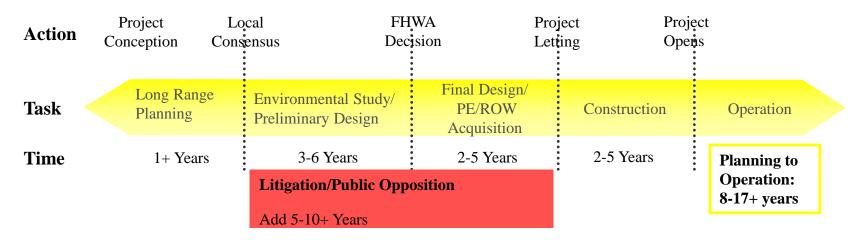
MPO PLANNING AREA AND SUBREGIONS



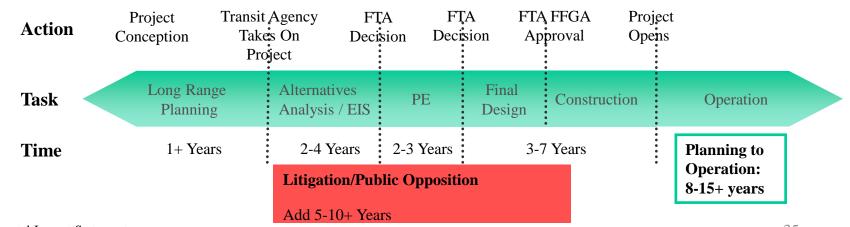


PROJECT DEVELOPMENT SCHEDULES

Typical Roadway Project Development Process

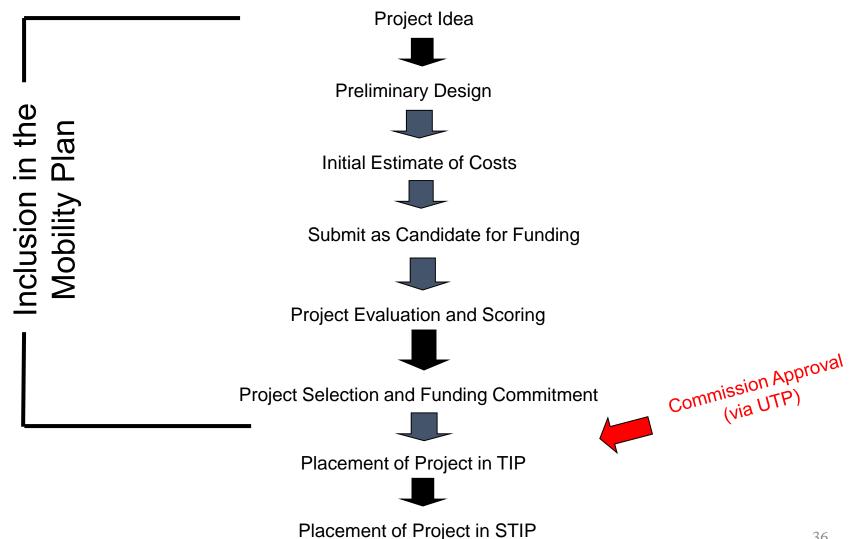


Typical **Transit** Project Development Process



EIS: Environmental Impact Statement FFGA: Full Funding Grant Agreement

PROJECT DEVELOPMENT PROCESS



PROJECT DEVELOPMENT PROCESS (Continued)

Development of LPAFA



Collection of Local Match



LPAFA Executed



FPAA Issued



Environmental Clearance (Federal/State)



Development of Plans, Specifications, & Estimates



Acquisition of Right-of-Way



Utility Relocation



Performance Monitoring



Project Opening




Project Construction



Project Letting

PROJECT GUIDANCE



COST ESTIMATES

- Specify Requested Funding by Phase (i.e., Environmental, PE, ROW, Utilities, Construction, E&C)
 - Ranges/Estimates provided in packet, used by staff when reviewing project requests
 - Utilities (Eligibility, Match Agreement)
- Provide Cost Breakdown by Phase
- Provide Date of Latest Cost Estimate
- Show Roadway and Non-Roadway Costs
 - Landscaping
 - Mitigation
 - Pedestrian Amenities
- Eligible project costs and construction cost ranges available in packet



COST ESTIMATES (CONTINUED)

Amenities and Landscaping

- One percent (1%) threshold (construction costs) for On-System Projects
- Above 1% may be eligible for federal funding, but not eligible for State match for On-System Projects
- Some amenities may be 100% local and not apply toward 20% Match

E&C Charges

- What are they?
- When do they apply?
- Estimate is given as an average, as they change every year
- Make sure to account for them in project cost estimates
- See handout in packet for general guidelines

PROJECT COSTS

- Pros and cons of using federal funds for PE and ROW
 - Federal/TxDOT design standards
 - Federal procedures
 - Timing
- Pros and cons of using local funds for PE and ROW
- Items typically funded 100% locally on federal projects
 - May not count toward the local match requirement
 - Examples include environmental mitigation hazardous waste, tree mitigation, wetlands
 - Cost for zoning/ordinances required above TxDOT standards
- Guidance regarding eligible project costs is available in the packet

LOCAL MATCH

- Generally a 20% local match is required for federal funds
 - Cash match is best
 - In-kind match is possible, but difficult to implement or justify
 - Local funds spent prior to LPAFA execution does not count in the 20% match calculation
- Regional Toll Revenue and RTC/Local funds have varying local match requirements
 - Cash match up to 20% generally required
 - In-kind matches may be accepted on a project by project basis

UTILITIES

- Federally funded, On-System, non-interstate project (i.e., SH, US, FM, BUS), in which utilities are in State's ROW-if utilities must be moved to widen facility, owner must move at owner's or local government's expense
- Federally funded, On-System, non-interstate project in which utilities are in own easement—if Roadway encroaches upon easement, federal and State funds can pay for relocation
- Federally funded, On-System, interstate project—utility relocation funded with 100% federal funds
- Federally funded, Off-System project, in which utilities are located in easement—relocation reimbursed with federal funds

UTILITIES (CONTINUED)

- Federally funded, Off-System project, in which utilities are located in easement—relocation funded 100% locally
- Federally funded, Off-System project, in which utilities are not in easement—relocation funded 100% locally
- Federal or state funded, bridge program—local entities must buy ROW and pay for relocation costs (100% local)
- RTC/Locally Funded project—relocation not eligible
- Burying utilities—not eligible
- Additional information available in workshop materials and on TxDOT's local government web page



OTHER REQUIREMENTS

- ITS Architecture statement required for all ITS projects
- See handout in packet for details

CONTRACTING WITH TXDOT

- Applies to all federally and State-funded projects
- Local agreement execution process
 - Once project is approved in TIP/STIP, implementing agency should contact district representative
 - District sends draft LPAFA to implementing agency
 - Implementing agency sends executed LPAFA to district with first installment of local match
 - District sends final LPAFA to TxDOT Austin
 - TxDOT sends request to FHWA for FPAA
 - FPAA is received from FHWA
 - Project initiation
 - TxDOT Fort Worth initiates kickoff meeting
 - Agencies in TxDOT Dallas District should initiate kickoff meeting
 - TxDOT Paris District works in coordination with agencies to initiate kickoff meeting

CONTRACTING WITH TXDOT (CONTINUED)

- Timeline
- Supplemental agreements
- Implementing agencies must sign standard agreement
 - LPAFA (example in handout)
 - Right-of-Way Participation Agreement (example in handout)
 - Terms are not negotiable
- Link and Table of Contents for TxDOT's Local Government Project Procedures Manual is provided in the packet

CONTRACTING FOR RTR PROJECTS

- On-system Projects—Some or all work on the State Highway System
- Off-system Projects—Projects are entirely off the State Highway System
- Sustainable Development RTR Projects
 - Three party agreement between TxDOT, NCTCOG, and Agency
 - Guidance is available online at:
 http://www.nctcog.org/trans/sustdev/landuse/funding/CFP09.asp
- Templates available in the packet

CONTRACTING FOR RTC/LOCAL PROJECTS

- Coordinate with NCTCOG staff to initiate the agreement process
- Ensure that the Agency's policy board has taken all necessary actions to receive RTC/Local funds
- Require before and after photos to close out (if applicable)

FEDERAL STANDARDS/PROCESS

- TxDOT standards and specifications required on all federally and State-funded projects
- Required even if project is locally let
- If paying for PE 100% locally, agencies must still use Federal/ TxDOT standards on federal projects



 If paying for ROW 100% locally, agencies must still follow federal/TxDOT requirements on federal projects

ENVIRONMENTAL DOCUMENTATION

Types of Environmental Documentation

- Categorical Exclusions (CE):
 - ALL Approved at District Level (since Feb of 2014)
 - Examples of c-Listed projects: bike/ped; safety projects; landscaping; signal work; pavement markings
 - Examples of d-Listed projects: Adding shoulders, auxiliary lanes; bridge replacement/reconstruction; changes in access control
- Environmental Assessments (EA) and Environmental Impact Statement (EIS):
 - Both will be approved at ENV Level pending NEPA Assignment (anticipated by the end of 2014)
 - EA Example: Added Capacity
 - EIS Example: Toll Road
 - More collaboration will occur between Districts and ENV in developing these documents
 - Early coordination and approval of Technical Memorandums prior to submittal of the formal document

ENVIRONMENTAL DOCUMENTATION (Continued)

- Environmental Document must be completed Before project can go to letting or project Will Be Delayed
- Early coordination with respective district ENV Coordinators is essential to the project schedule
 - Project scoping needs to be done prior to beginning any ENV work
 - Communication between environmental and design staff is crucial to project development
 - Engineering plans cannot pre-determine the outcome of the Environmental Documentation
- Implementing agencies should be **Proactive** in completing their Environmental Documentation
 - Coordination should begin at the very beginning of the process and not the end
- Depending upon the type of document, the timeframe can vary from 6 months to as long as 36 months

ENVIRONMENTAL DOCUMENTATION (Continued)

- Items to be included in Environmental Documents are now accessible via the Environmental Compliance Toolkit on TxDOT's website
 - search for the keyword "environmental compliance"
- If a consultant is performing the Environmental Documentation, we recommend that they are Pre-certified in the TxDOT Work Categories,
 - If the Implementing Agency is not seeking federal reimbursement, Pre-Certification is not necessary, but Highly Recommended
 - search for the keyword "precertification" on TxDOT's website for more information
- ROW Acquisition cannot occur prior to Environmental Clearance, unless not seeking federal reimbursement for ROW Expenses

Environmental Handbooks



Environmental Handbook

Air Quality

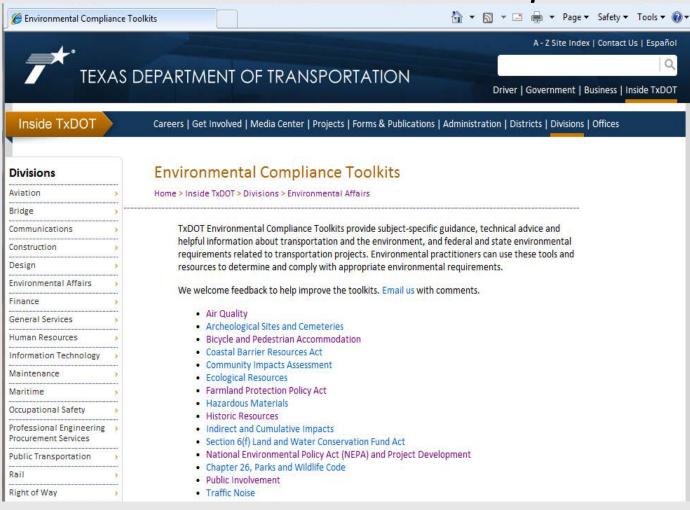
This handbook outlines the process steps necessary to comply with the Clean Air Act (CAA), the National Environmental Policy Act (NEPA), and the Federal-Aid Highways code in regards to potential project effects on air quality.

TxDOT Environmental Affairs Division Release Date: 2/2014 210.01 GUI Version 1

- Replaced the Environmental Manual
- Covers 20 Subjects
- Focused on process steps necessary to develop
 Environmental Documents
- Released on-line in the Environmental Toolkits

Environmental Compliance Toolkits

Official ENV Division Documents are only found here in the "Environmental Compliance Toolkits"



Go to

www.txdot.gov
Search for the
key word
"environmental
compliance"

TxDOT Websites that you should be aware of:

- You can access the Environmental Compliance Toolkits at http://www.txdot.gov/inside-txdot/division/environmental/compliance-toolkits.html
- Presentation at TxDOT's NEPA Assignment Workshop, July 2014 (639 slides) at http://ftp.dot.state.tx.us/pub/txdot-info/env/txdot-nepa-workshop-071014.pdf
- 2014 Environmental Conference at http://www.txdot.gov/inside-txdot/division/environmental/professionals/2014-conference.html
- Training and Development (Non-TxDOT staff, consultants or contractors may attend the following events or training classes) at http://www.txdot.gov/inside-txdot/division/environmental/professionals.html
- NEPA and Project Development Toolkit at http://www.txdot.gov/inside-txdot/division/environmental/compliance-toolkits/nepa.html

ENVIRONMENTAL DOCUMENTATION FOR RTR PROJECTS

- All RTR projects require environmental review per 43 TAC,
 Part 1, Chapter 2, Subchapter A.
- The type depends on if the project is on the federal or state highway system and if the project also has federal and state monies.
- Purpose is to ensure that the implementing agency is complying with applicable state and federal laws and regulations.
- The environmental process must be completed before monies for either right-of-way acquisition or construction are distributed by TxDOT.

LOCAL ENVIRONMENTAL REVIEW FOR RTR PROJECTS

Complete Local Environmental Review



Review and Comment by NCTCOG



Approval by Implementing Agency



Submit Approval & Final Documentation to NCTCOG (if revised)

- Documentation can be submitted based on your own local environmental review process.
- Checklist can be completed before funding agreement is signed with TxDOT.
- Send to NCTCOG via regular mail or e-mail, but document needs to include a signature.
 NCTCOG review averages about two weeks.
- The approval should follow typical approval process for each implementing agency (i.e., city council or board approval).
- Following approval, submit letter or resolution to NCTCOG.

LOCAL ENVIRONMENTAL REVIEW CHECKLIST

- Many local governments do not have a formal local environment review process for transportation projects.
- To assist in fulfilling the local environmental review requirements, NCTCOG has developed two local environmental review checklists with instructions.



Environmental Review Checklist for

ENVIRONMENTAL INFORMATION	<u></u>
ENVIRONMENTAL INFORMATION	
29. Are there any state threatened or endangered species and/or their habitat	(O) Yes (O) No
located within the proposed project area? If no, go to 30. 29A. Has coordination been initiated with TPWD?	(O) Yes (O) No
29B. If yes, explain the results of the coordination efforts and attach all relevant	
If no, when will coordination be initiated?	correspondence.
MIGRATORY BIRD TREATY ACT	(O) Vee (O) Ne
30. Based on field observations, are migratory birds located in the proposed project area?	(O) Yes (O) No
31. Are old or abandoned migratory bird nest located in the proposed project	(O) Yes (O) No
area? State the type of nest and abundance.	(0) 100 (0) 110
	(A) V (A) N-
32. Will the construction plans include specifications that will require compliance with the Migratory Bird Treaty Act?	(O) Yes (O) No
FARMLAND	
33. Does the proposed project area cross any prime or unique farmlands that is	(O) Yes (O) No
not already in or committed to urban development? If yes, fill out form CPA-106	(0)
and submit to the NRCS and attach a copy to this form.	
WETLANDS/WATERS OF THE US	
34. Will the project impact any USACE wetlands, water bodies, or streams?	(O) Yes (O) No
34. Will the project impact any USACE wetlands, water bodies, or streams? If no, go to 35.	1 - 7 - 1 - 7
34. Will the project impact any USACE wetlands, water bodies, or streams? If no, go to 35. 34A. Will the impacts be authorized under a NWP? If no, go to 34B.	(O) Yes (O) No
34. Will the project impact any USACE wetlands, water bodies, or streams? Ifno, go to 35. 34A. Will the impacts be authorized under a NWP? Ifno, go to 34B. 34A.i Will a PCN be required?	(O) Yes (O) No (O) Yes (O) No
34. Will the project impact any USACE wetlands, water bodies, or streams? If no, go to 35. 34A. Will the impacts be authorized under a NWP? If no, go to 34B. 34A.i Will a PCN be required? 34A.ii Specify what NWP will be used and the include date (or	(O) Yes (O) No (O) Yes (O) No NWP:
34. Will the project impact any USACE wetlands, water bodies, or streams? If no, go to 35. 34A. Will the impacts be authorized under a NWP? If no, go to 34B. 34A.i Will a PCN be required? 34A.ii Specify what NWP will be used and the include date (or anticipated date) of permit.	(O) Yes (O) No (O) Yes (O) No NWP: Date:
34. Will the project impact any USACE wetlands, water bodies, or streams? If no, go to 35. 34A. Will the impacts be authorized under a NWP? If no, go to 34B. 34A.i Will a PCN be required? 34A.ii Specify what NWP will be used and the include date (or	(O) Yes (O) No (O) Yes (O) No NWP:
34. Will the project impact any USACE wetlands, water bodies, or streams? If no, go to 35. 34A. Will the impacts be authorized under a NWP? If no, go to 34B. 34A.i Will a PCN be required? 34A.ii Specify what NWP will be used and the include date (or anticipated date) of permit. 34B. Has the USACE issued the IP? List the date (or anticipated date) of permit.	(O) Yes (O) No (O) Yes (O) No NWP: Date: (O) Yes (O) No
34. Will the project impact any USACE wetlands, water bodies, or streams? Ifno, go to 35. 34A. Will the impacts be authorized under a NWP? Ifno, go to 34B. 34A.i Will a PCN be required? 34A.ii Specify what NWP will be used and the include date (or anticipated date) of permit. 34B. Has the USACE issued the IP? List the date (or anticipated date) of permit.	(O) Yes (O) No (O) Yes (O) No NWP: Date: (O) Yes (O) No
34. Will the project impact any USACE wetlands, water bodies, or streams? If no, go to 35. 34A. Will the impacts be authorized under a NWP? If no, go to 34B. 34A.ii Will a PCN be required? 34A.ii Specify what NWP will be used and the include date (or anticipated date) of permit. 34B. Has the USACE issued the IP? List the date (or anticipated date) of permit. Attach all relevant correspondence. WATER QUALITY 35. Will the project require a USACE permit? If no, go to 36. 35A. Are the impacts covered under the USACE permit equal to or greater	() Yes () No () Yes () No NWP: Date: () Yes () No Date:
34. Will the project impact any USACE wetlands, water bodies, or streams? Ifno, go to 35. 34A. Will the impacts be authorized under a NWP? Ifno, go to 34B. 34A.ii Specify what NWP will be used and the include date (or anticipated date) of permit. 34B. Has the USACE issued the IP? List the date (or anticipated date) of permit. Attach all relevant correspondence. WATER QUALITY 35. Will the project require a USACE permit? If no, go to 36. 35A. Are the impacts covered under the USACE permit equal to or greater than three acres of water bodies or wetlands or equal to or greater than 1,500	() Yes () No () Yes () No NWP: Date: () Yes () No Date:
34. Will the project impact any USACE wetlands, water bodies, or streams? If no, go to 35. 34A. Will the impacts be authorized under a NWP? If no, go to 34B. 34A.i Will a PCN be required? 34A.ii Specify what NWP will be used and the include date (or anticipated date) of permit. 34B. Has the USACE issued the IP? List the date (or anticipated date) of permit. Attach all relevant correspondence. WATER QUALITY 35. Will the project require a USACE permit? If no, go to 36. 35A. Are the impacts covered under the USACE permit equal to or greater than three acres of water bodies or wetlands or equal to or greater than 1,500 linear feet of stream? If no, go to 35B.	() Yes () No () Yes () No NWP: Date: () Yes () No Date: () Yes () No () Yes () No
34. Will the project impact any USACE wetlands, water bodies, or streams? Ifno, go to 35. 34A. Will the impacts be authorized under a NWP? Ifno, go to 34B. 34A.ii Specify what NWP will be used and the include date (or anticipated date) of permit. 34B. Has the USACE issued the IP? List the date (or anticipated date) of permit. Attach all relevant correspondence. WATER QUALITY 35. Will the project require a USACE permit? Ifno, go to 36. 35A. Are the impacts covered under the USACE permit equal to or greater than three acres of water bodies or wetlands or equal to or greater than three acres of stream? Ifno, go to 35B. 35A.i. Has a Tier II Section 401 water quality certification been submitted	() Yes () No () Yes () No NWP: Date: () Yes () No Date:
34. Will the project impact any USACE wetlands, water bodies, or streams? Ifno, go to 35. 34A. Will the impacts be authorized under a NWP? Ifno, go to 34B. 34A.ii Specify what NWP will be used and the include date (or anticipated date) of permit. 34B. Has the USACE issued the IP? List the date (or anticipated date) of permit. Attach all relevant correspondence. WATER QUALITY 35. Will the project require a USACE permit? Ifno, go to 36. 35A. Are the impacts covered under the USACE permit equal to or greater than three acres of water bodies or wetlands or equal to or greater than three feet of stream? Ifno, go to 35B. 35A.i. Has a Tier II Section 401 water quality certification been submitted to the TCEQ?	() Yes () No () Yes () No NWP: Date: () Yes () No Date: () Yes () No () Yes () No () Yes () No
34. Will the project impact any USACE wetlands, water bodies, or streams? Ifno, go to 35. 34A. Will the impacts be authorized under a NWP? Ifno, go to 34B. 34A.ii Specify what NWP will be used and the include date (or anticipated date) of permit. 34B. Has the USACE issued the IP? List the date (or anticipated date) of permit. Attach all relevant correspondence. WATER QUALITY 35. Will the project require a USACE permit? If no, go to 36. 35A. Are the impacts covered under the USACE permit equal to or greater than three acres of water bodies or wetlands or equal to or greater than three discrete in the usace of the us	() Yes () No () Yes () No NWP: Date: () Yes () No Date: () Yes () No () Yes () No
34. Will the project impact any USACE wetlands, water bodies, or streams? Ifno, go to 35. 34A. Will the impacts be authorized under a NWP? Ifno, go to 34B. 34A.i Will a PCN be required? 34A.ii Specify what NWP will be used and the include date (or anticipated date) of permit. 34B. Has the USACE issued the IP? List the date (or anticipated date) of permit. Attach all relevant correspondence. WATER QUALITY 35. Will the project require a USACE permit? Ifno, go to 36. 35A. Are the impacts covered under the USACE permit equal to or greater than three acres of water bodies or wetlands or equal to or greater than 1,500 linear feet of stream? Ifno, go to 35B. 35A.i. Has a Tier II Section 401 water quality certification been submitted to the TCEQ? 35A.ii Have BMPs been included in the construction plans? Go to 36. 35B. Has a Tier I Section 401 water quality certification checklist been completed for the permit and sent to the USACE with the PCN or IP (if	() Yes () No () Yes () No NWP: Date: () Yes () No Date: () Yes () No () Yes () No
34. Will the project impact any USACE wetlands, water bodies, or streams? Ifno, go to 35. 34A. Will the impacts be authorized under a NWP? Ifno, go to 34B. 34A.ii Specify what NWP will be used and the include date (or anticipated date) of permit. 34B. Has the USACE issued the IP? List the date (or anticipated date) of permit. Attach all relevant correspondence. WATER QUALITY 35. Will the project require a USACE permit? Ifno, go to 36. 35A. Are the impacts covered under the USACE permit equal to or greater than three acres of water bodies or wetlands or equal to or greater than three acres of water bodies or wetlands or equal to or greater than 1,500 linear feet of stream? Ifno, go to 35B. 35A.i. Has a Tier Il Section 401 water quality certification been submitted to the TCEQ? 35A.ii Have BMPs been included in the construction plans? Go to 36. 35B. Has a Tier I Section 401 water quality certification checklist been completed for the permit and sent to the USACE with the PCN or IP (if applicable)?	() Yes () No () Yes () No NWP: Date: () Yes () No Date: () Yes () No () Yes () No
34. Will the project impact any USACE wetlands, water bodies, or streams? Ifno, go to 35. 34A. Will the impacts be authorized under a NWP? Ifno, go to 34B. 34A.ii Specify what NWP will be used and the include date (or anticipated date) of permit. 34B. Has the USACE issued the IP? List the date (or anticipated date) of permit. Attach all relevant correspondence. WATER QUALITY 35. Will the project require a USACE permit? If no, go to 36. 35A. Are the impacts covered under the USACE permit equal to or greater than three acres of water bodies or wetlands or equal to or greater than three acres of water bodies or wetlands or equal to or greater than three acres of stream? If no, go to 35B. 35A.i. Has a Tier II Section 401 water quality certification been submitted to the TCEQ? 35A.ii Have BMPs been included in the construction plans? Go to 36. 35B. Has a Tier I Section 401 water quality certification checklist been completed for the permit and sent to the USACE with the PCN or IP (if applicable)? 36. Will the project disturb more than one acre but less than five acres?	() Yes () No () Yes () No NWP:
34. Will the project impact any USACE wetlands, water bodies, or streams? If no, go to 35. 34A. Will the impacts be authorized under a NWP? If no, go to 34B. 34A.i Will a PCN be required? 34A.ii Specify what NWP will be used and the include date (or anticipated date) of permit. 34B. Has the USACE issued the IP? List the date (or anticipated date) of permit. Attach all relevant correspondence. WATER QUALITY 35. Will the project require a USACE permit? If no, go to 36. 35A. Are the impacts covered under the USACE permit equal to or greater than three acres of water bodies or wetlands or equal to or greater than three acres of water bodies or wetlands or equal to or greater than 1,500 linear feet of stream? If no, go to 35B. 35A.i. Has a Tier II Section 401 water quality certification been submitted to the TCEQ? 35A.ii Have BMPs been included in the construction plans? Go to 36. 35B. Has a Tier I Section 401 water quality certification checklist been completed for the permit and sent to the USACE with the PCN or IP (if applicable)? 36. Will the project disturb more than one acre but less than five acres? If no, go to 37.	() Yes () No () Yes () No NWP: Date: () Yes () No Date: () Yes () No () Yes () No
34. Will the project impact any USACE wetlands, water bodies, or streams? If no, go to 35. 34A. Will the impacts be authorized under a NWP? If no, go to 34B. 34A.i Will a PCN be required? 34A.ii Specify what NWP will be used and the include date (or anticipated date) of permit. 34B. Has the USACE issued the IP? List the date (or anticipated date) of permit. Attach all relevant correspondence. WATER QUALITY 35. Will the project require a USACE permit? If no, go to 36. 35A. Are the impacts covered under the USACE permit equal to or greater than three acres of water bodies or wetlands or equal to or greater than 1,500 linear feet of stream? If no, go to 35B. 35A.i. Has a Tier II Section 401 water quality certification been submitted to the TCEQ? 35A.ii Have BMPs been included in the construction plans? Go to 36. 35B. Has a Tier I Section 401 water quality certification checklist been completed for the permit and sent to the USACE with the PCN or IP (if applicable)? 36. Will the project disturb more than one acre but less than five acres? If no, go to 37. 36A. Do the construction plans comply with the TPDES General Permit for	() Yes () No () Yes () No NWP: Date: () Yes () No Date: () Yes () No () Yes () No
34. Will the project impact any USACE wetlands, water bodies, or streams? If no, go to 35. 34A. Will the impacts be authorized under a NWP? If no, go to 34B. 34A.ii Specify what NWP will be used and the include date (or anticipated date) of permit. 34B. Has the USACE issued the IP? List the date (or anticipated date) of permit. Attach all relevant correspondence. WATER QUALITY 35. Will the project require a USACE permit? If no, go to 36. 35A. Are the impacts covered under the USACE permit equal to or greater than three acres of water bodies or wetlands or equal to or greater than 1,500 linear feet of stream? If no, go to 35B. 35A.i. Has a Tier II Section 401 water quality certification been submitted to the TCEQ? 35A.ii Have BMPs been included in the construction plans? Go to 36. 35B. Has a Tier I Section 401 water quality certification checklist been completed for the permit and sent to the USACE with the PCN or IP (if applicable)? 36. Will the project disturb more than one acre but less than five acres? If no, go to 37. 36A. Do the construction plans comply with the TPDES General Permit for Construction Activity and include a SW3P?	() Yes () No () Yes () No NWP: Date: () Yes () No Date: () Yes () No () Yes () No
34. Will the project impact any USACE wetlands, water bodies, or streams? If no, go to 35. 34A. Will the impacts be authorized under a NWP? If no, go to 34B. 34A.ii Specify what NWP will be used and the include date (or anticipated date) of permit. 34B. Has the USACE issued the IP? List the date (or anticipated date) of permit. Attach all relevant correspondence. WATER QUALITY 35. Will the project require a USACE permit? If no, go to 36. 35A. Are the impacts covered under the USACE permit equal to or greater than three acres of water bodies or wetlands or equal to or greater than 1,500 linear feet of stream? If no, go to 35B. 35A.i. Has a Tier II Section 401 water quality certification been submitted to the TCEQ? 35A.ii Have BMPs been included in the construction plans? Go to 36. 35B. Has a Tier I Section 401 water quality certification checklist been completed for the permit and sent to the USACE with the PCN or IP (if applicable)? 36. Will the project disturb more than one acre but less than five acres? If no, go to 37. 36A. Do the construction plans comply with the TPDES General Permit for	() Yes () No () Yes () No NWP: Date: () Yes () No Date: () Yes () No () Yes () No

Form Date: Page 5

WHICH CHECKLIST SHOULD BE USED?

- Full Checklist (8 pages)
 - Use if a project requires right-of-way, major construction, or permitting or is controversial.
- Simplified Checklist (1 page)
 - Use if a project would have little or no environmental impacts based up the type of work that is performed under normal circumstances.
 - Typical projects that may qualify include landscaping, fencing, signing, pavement markings, sidewalks, and traffic signals.

BEFORE using the Simplified Checklist, please call Nathan Drozd or Sandy Wesch to verify it is appropriate.

CHECKLISTS

REGIONALTOLLREV

+ RTR Calls for Projects

REGIONA

- + RTR Fund and Project Tracking System
- + Implementing Local Entity Projects with RTR Funds

TxDOT, cities, counties and other transportation partners were recipients of RTR funsteps for initiating and implementing projects awarded RTR funds. Below are agree important to the process.

- Project Closeout Checklist for RTR Advance Projects (PDF)
- Local Entity Progress Report August 2011 [PDF]

Agreements

- Template TxDOT, local entity agreement (on-system projects) [PDF]
 For RTR projects with SOME OR ALL WORK ON the state highway system
- Template TxDOT, local entity agreement (off-system projects) [PDF]
 For RTR projects ENTIRELY OFF the state highway system

Environmental Review

- Instructions/Guidelines for Environmental Review Process for Local Projects (Au
- Full Checklist -- Interactive PDF document form for environmental review [PDF]
- Simplified Checklist [PDF]

Invoicing/Status Reporting

Entities implementing RTR funded projects are required to submit monthly reports to online reporting system (http://rtrinternal.nctcog.org) for each phase of each project a monthly reports should:

- Under "Implementing Local Entity Projects with RTR Funds" on RTR web site
- Instructions/Guidelines: http://www.nctcog.org/trans/rtr/GlinesAug2011.pdf
- Full Checklist: http://www.nctcog.org/trans/rtr/LERForm 20101022.pdf
- Simplified Checklist: http://www.nctcog.org/trans/rtr/FormAug2011.pdf

www.nctcog.org/trans/rtr/

HELPFUL HINTS

- If hiring a consultant, make them aware of the checklist and/or contact NCTCOG to help develop the scope for the environmental work
- If using the checklist, the document needs to include a signature
- If a NEPA document was approved for the project prior to the funding change to RTR, submit the document and approval letter to fulfill the environmental requirement
- Attach additional pages, as necessary, to answer the questions

TXDOT REVIEW OF PLANS

- Every federal or state funded project requires TxDOT review of plans
- 30% Plans
 - Implementing agency sends to TxDOT District
 - TxDOT reviews plans
- 60% Plans
 - Implementing agency sends to TxDOT District
 - TxDOT reviews plans
- 90-95% Plans
 - Implementing agency sends to TxDOT District

TXDOT REVIEW OF PLANS (CONTINUED)

- 100% Plans (Final Review)
 - Implementing agency sends to TxDOT District
 - Plans are processed for letting
- Other review requirements
 - Bridge layouts
 - Railroad crossings
- Timeline of the plan review process is available in the packet



LOCAL LETS

- What is a locally let project?
- TxDOT makes the decision regarding ability to locally let a project upfront
- Differences between TxDOT let and locally let projects
- Process/Requirements
 - Implementing Agency Requests Local Letting
 - TxDOT Staff Must Sit in on Bid
 - Inspected Periodically to Verify Billing Submittals
 - Plans Must Meet AASHTO Standards
- Timeline
- Local agency has to attend the TxDOT Local Government Project
 Procedures training

PROJECT MODIFICATIONS, TRACKING, AND CLOSE-OUT

DEVELOPMENT OF THE TIP

www.nctcog.org/trans/tip/

- Inventory of funded projects
- Identifies
 - Scope of work
 - Approved funding types, amounts, and phases
 - Approved timing for projects
- Approved by the RTC
- Included in the Statewide TIP (STIP)
- Financially constrained using allocations from the Unified Transportation Program (UTP)

MODIFICATION OF THE TIP

- Governed by Regional Transportation Council TIP modification policy
- Includes RTC action items, administrative amendments, previous action items, and staff action items
- Quarterly cycle (Feb., May, Aug., & Nov.)
- Information on the TIP modification process is available at http://www.nctcog.org/trans/tip/modification.asp
- Requests for adding, deleting, or modifying projects must be submitted online in the Revenue and Project Tracking System (RAPTS) at http://rtrinternal.nctcog.org
- TIP modification submittal workshop was held in July 2014; detailed information available online:
 - <u>http://www.nctcog.org/trans/tip/TIPModSubWkshp.pdf</u> (Handouts)
 - http://nctcog.swagit.com/play/07082014-536 (Video Recording)

TIP MODIFICATIONS (CONTINUED)

- STIP Revision Policy
 - Only Applies to Certain Modifications
 - Entails Federal and State Review (two additional months of review time)
- Types of changes that require a TIP modification are:
 - Changes in fiscal year
 - Funding revisions
 - Scope, limits, or facility changes
 - Others (See policy)
- Fixed Funded Projects
 - Sustainable Development
 - ITS

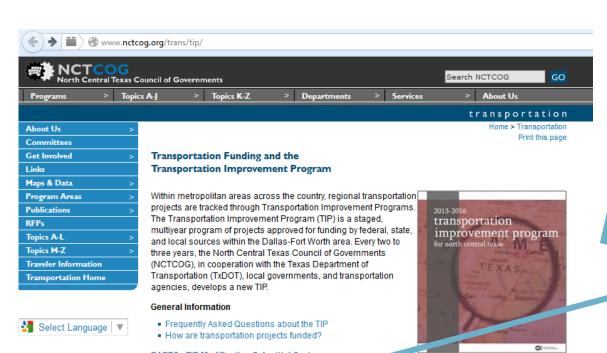


TIP MODIFICATIONS (CONTINUED)

- Established "TIP Points of Contact" must enter TIP modifications
- TIP Modifications deadlines must be met and are available in your packet and continually updated at http://www.nctcog.org/trans/tip/modification.asp

PROJECT VERIFICATIONS

- Verification of project status should be completed by local partners throughout the project development process.
- Specifically, agencies should check the TIP/STIP six months prior to:
 - Environmental clearance
 - Starting any phase of the project (includes engineering, ROW acquisition, utilities, and construction)
 - Letting
- Lack of planning can cause significant project delays



2013-2016 TIP

- **RAPTS TIP Modification Submittal System**
- TIP Modification Submittal Workshop Harry July
- Video Recording of TIP Modification Submittal Workshop

2013-2016 TIP

- RTC approved on April 12, 2012
- FHWA and FTA approved on November 1, 2012. See Appendix G for federal approval letter.
- Modification of the TIP policies, procedures, archived modifications

2015-2018 TIP--pending State and federal approval

Previous TIPs

2011-2014 TIP - 2011 Amendment (Federal Highway Administration and RTC-approveu) 2008-2011 TIP - 2009 Amendment

Annual Project Listings

RAPTS - Revenue and Project Tracking System (Current as of May 2014) - click on icon below:



TIPINS - Transportation Improvement Program Information System (Current as of August 2014)

Project Search Engine

2015-2018 TIP pending State and federal approval

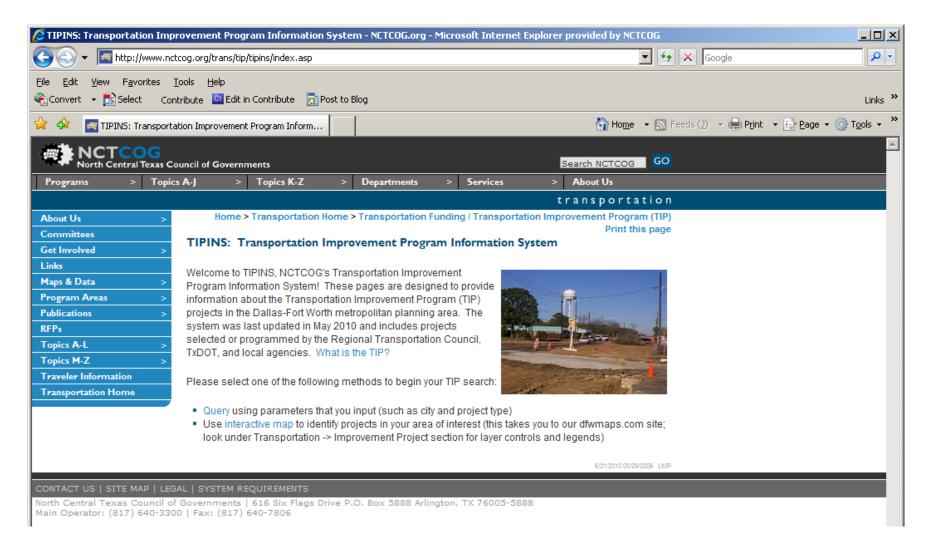
FINDING PROJECT-SPECIFIC INFORMATION



73

TIPINS HOMEPAGE

http://nctcog.org/trans/tip/tipins



RTR PROJECT CLOSEOUTS

- RTR projects must be closed out properly so that any remaining funds are placed back in the appropriate accounts and made available for future programming.
- Information on the closeout process is available at the following web address.
 - http://nctcog.org/trans/rtr/Aug2012Wrkshp2.pdf (Handouts)
 - <u>http://nctcog.swagit.com/play/08242012-530</u> (Video Recording)
- Sample RTR closeout checklist provided in the packet

RTR HOMEPAGE

http://nctcog.org/trans/rtr/

transportation

Home > Transportation Print this page

Regional Toll Revenue (RTR) Program

Events and Timeline

Fund and Project Tracking System

Transportation Home

Agency Administration Home

Regional Toll Revenue Funding Initiative Overview

Receive updates with RSS



The Regional Toll Revenue funding initiative expedites transportation projects by providing desperately needed funding.

The Texas Legislature enabled the Texas Department of Transportation to consider public- and private-sector partnerships to finance roadways. The result is a completed project with a toll component and revenue for transportation projects.

Reliance on traditional funding sources will not be sufficient to meet mobility needs of the growing region.

Increasing costs, an aging infrastructure system and decreasing revenue contribute to a funding shortfall. A general summary of how transportation projects move from idea to funding to implementation is available.

- + SH 121 and Other Transportation Projects
- + RTR Calls for Projects



RTR TRACKING SYSTEM

http://rtr.nctcog.org/



My Projects

No Projects have been added to My Projects.

SH 121 RTR Funding Balances as of June 30, 2014			
Description	Account 1	Account 2	Total
RTR Initial Allocation	\$2,459,931,000	\$737,173,248	\$3,197,104,248
Interest Received	\$187,446,273	\$45,576,519	\$233,022,792
Equity Reclassifications	\$14,724,988	-\$9,243,652	\$5,481,336
Loan Payoffs Received	\$8,000,000	\$280,438,490	\$288,438,490
Project Disbursements	-\$1,432,592,514	-\$625,917,155	-\$2,058,509,669
RTR Investment Balance	\$1,237,509,747	\$428,027,450	\$1,665,537,197
Advances to Local Entities	\$732,992,654	\$49,915,267	\$782,907,921
Local Entity Interest	\$15,123,424	\$90,571	\$15,213,995
Local Entity Expenditures	-\$287,779,798	-\$21,853,694	-\$309,633,492
RTR Funds Balance as of 6/30/2014*	\$1,697,846,027	\$456,179,594	\$2,154,025,621

^{* =} Spent to Date amounts are less than TxDOT reported expenditures to reflect the unused advance balances being held by Local RTR Entities by \$473,274,429

SH 121 RTR Project Commitments			+
Description	Account 1	Account 2	Total
RTR Initial Balances	\$2,459,931,000	\$737,173,248	\$3,197,104,248
Interest Earned	\$187,446,273	\$45,576,519	\$233,022,792
Equity Reclassifications	\$14,724,988	\$-9,243,652	\$5,481,336
Current Committed Projects*	-\$2,728,068,482	-\$557,763,143	-\$3,285,831,625
Loan Committed Projects*	-\$136,858,400	-\$527,533,394	-\$664,391,794
Loan Payoffs Received	\$8,000,000	\$280,438,490	\$288,438,490
Funds for Future projects	-\$194,824,621	-\$31,351,932	-\$226,176,553

^{* =} Committed Funds are as of May 1, 2014

^{**}Negative Available Funds are Committed Loans to be paid back in near term.

RTR REPORT SAMPLE

http://rtr.nctcog.org/

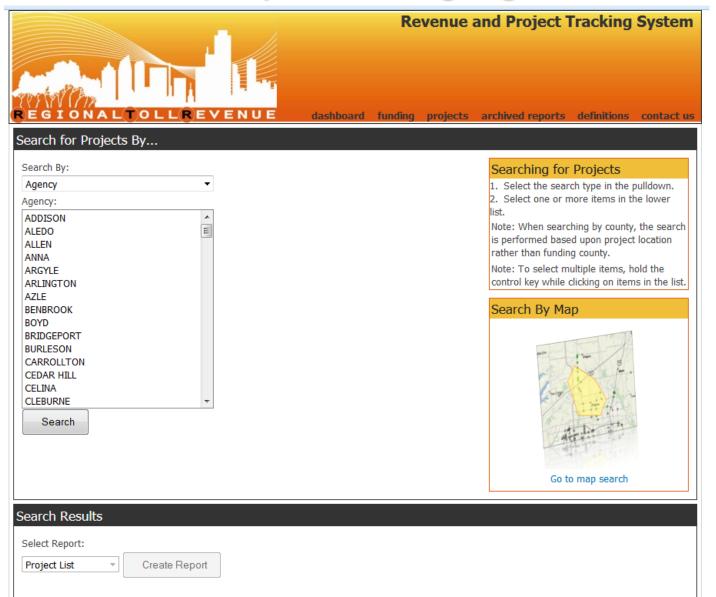


1 121 RTR Funding Balances By County as of June 30, 2014					
County	RTR Initial Allocation	Interest Received	Spent To Date	Reclassifications	Ending Balances
COLLIN	\$873,675,036	\$72,616,130	\$416,288,335	\$25,746,766	\$555,749,597
DALLAS	\$509,618,479	\$26,758,496	\$537,005,572	\$78,338,587	\$77,709,990
DENTON	\$1,608,602,851	\$120,026,720	\$566,280,973	\$19,907	\$1,162,368,505
ELLIS	\$3,568,674	\$917,737	\$27,642,701	\$24,100,000	\$943,710
HOOD	\$0	\$0	\$0	\$0	\$0
<u>HUNT</u>	\$0	\$0	\$0	\$0	\$0
JOHNSON .	\$4,198,212	\$211,437	\$0	\$-4,409,649	\$0
KAUFMAN	\$2,727,555	\$431,562	\$12,330,350	\$9,094,826	\$-76,407
PARKER	\$3,411,047	\$171,877	\$0	\$-3,582,839	\$85
ROCKWALL	\$8,490,069	\$1,166,903	\$41,716,074	\$23,142,344	\$-8,916,758
TARRANT	\$117,812,324	\$5,933,437	\$0	\$-120,234,516	\$3,511,245
WISE	\$0	\$0	\$0	\$0	\$0
EAST SET ASIDES	\$37,600,000	\$3,405,917	\$4,343,962	\$2,048,488	\$38,710,443
WEST SET ASIDES	\$27,400,000	\$1,382,579	\$0	\$-28,782,579	\$0
VARIOUS	\$0	\$0	\$0	\$0	\$0
Total	\$3,197,104,247	\$233,022,795	\$1,605,607,967	\$5,481,335	\$1,830,000,410

SH 121 RTR Project Commitments By County						
County	RTR Initial Allocation	Interest R Received	teclassifications	Project Commitments	Loan Commitments	Funds for Future Projects
COLLIN	\$873,675,036	\$72,616,130	\$25,746,766	\$968,903,434	\$19,102,758	\$-15,968,260
DALLAS	\$509,618,479	\$26,758,496	\$78,338,587	\$485,810,065	\$626,186,279	\$-497,280,782
DENTON	\$1,608,602,851	\$120,026,720	\$19,907	\$1,670,792,457	\$19,102,757	\$38,754,264
ELLIS	\$3,568,674	\$917,737	\$24,100,000	\$28,400,000	\$0	\$186,411
HOOD	\$0	\$0	\$0	\$0	\$0	\$0
HUNT	\$0	\$0	\$0	\$0	\$0	\$0
JOHNSON	\$4,198,212	\$211,437	\$-4,409,649	\$0	\$0	\$0
KAUFMAN	\$2,727,555	\$431,562	\$9,094,826	\$27,259,438	\$0	\$-15,005,495

RTR PROJECT SEARCH

http://rtr.nctcog.org/



TIP TEAM CONTACT INFORMATION

www.nctcog.org/trans/tip

<u>Name</u>	<u>Title</u>	Phone	E-mail @nctcog.org
Christie Gotti	Sr. Program Manager	817 608 2338	cgotti
Laura Person	Administrative Assistant	817 608 2349	Iperson
Information Systems Omar Barrios	Sr. Transportation Planner	817 608 2337	obarrios
	gional Toll Revenue Projects & Fund	•	
Adam Beckom	Prin. Transportation Planner	817 608 2344	abeckom
Andrew Malkowski	Transportation Planner I	817 608 7353	amalkowski
Michael Overton	Transportation Planner II	817 704 2548	moverton
Angela Smith	Transportation Planner III	817 695 9254	asmith2
TIP/STIP and Federal/St	ate Projects		
Kenneth Bunkley	Sr. Transportation Planner	817 695 9288	kbunkley

NCTCOG CONTACT INFORMATION

www.nctcog.org/trans/tip

<u>Name</u>	<u>Title</u>	<u>Phone</u>	E-mail <u>@nctcog.org</u>
Streamline Project Deliv	very (Environmental)		
Sandy Wesch	Project Engineer	817 704 5632	swesch
Nathan Drozd	Transportation Planner III	817 704 5635	ndrozd
Sustainable Developme	nt & Bike/Pedestrian		
Patrick Mandapaka	Sr. Transportation Planner	817 704 2503	pmandapaka
Trey Ingram	Transportation Planner II	817 704 2505	tingram
Fiscal Management Tea	m		
Emily Beckham	Grants and Contract Supervisor	817 608 2308	ebeckham

TXDOT CONTACT INFORMATION

<u>Name</u>	<u>Title</u>	<u>Phone</u>	E-mail @txdot.gov
TxDOT Dallas District			
Wes McClure	Advanced Transp Plan Director	214 320 4461	wes.mcclure
Sandra Williams	Environmental Specialist	214 320 6686	sandra.williams2
Chelsea Dilday	Contract Specialist	214 320 6124	chelsea.dilday
Tamelia Spillman	Transp Planner	214 320 4476	tamelia.spillman
Dan Perge	Asst Advanced Project Engineer	214 320 6283	dan.perge
TxDOT Fort Worth Dist	rict		
Loyl Bussell Michael Bolin	Director of Transp Plan & Dev Advanced Transp Plan Director	817 370 6532	loyl.bussell michael.bolin
Shannon Hawkins	Transp Funding Specialist	817 370 6948	shannon.hawkins
Sara Finch	Transp Funding Specialist	817 370 6868	sara.finch
TxDOT Paris District			
Rick Mackey	Director of Transp Plan & Dev	903 737 9375	ricky.mackey
Penny Sansom	Transportation Planner	903 737 9373	penny.sansom

QUESTIONS/COMMENTS