

NORTH CENTRAL TEXAS COUNCIL OF GOVERNMENTS

UPPER WEST FORK TRINITY WATERSHED PRE-DISCOVERY MEETING







DISCOVERY | CONTACT

NCTCOG:

- Edith Marvin EMarvin@nctcog.org
- Jai-W Hayes-Jackson JHayes-Jackson@nctcog.org
- Kate Zielke KZielke@nctcog.org



TWDB:

- Manuel Razo Manuel.Razo@twdb.texas.gov
- Paul Gutierrez Paul.Gutierrez@twdb.texas.gov



Halff Associates:

- Jarred Overbey jOverbey@halff.com
- Samuel Amoako-Atta sAmoako-Atta@halff.com
- Alison Hanson aHanson@halff.com
- Katy Overbey kOverbey@halff.com



FEMA:

■ Cameron Cornett – Cameron.Cornett@fema.dhs.gov



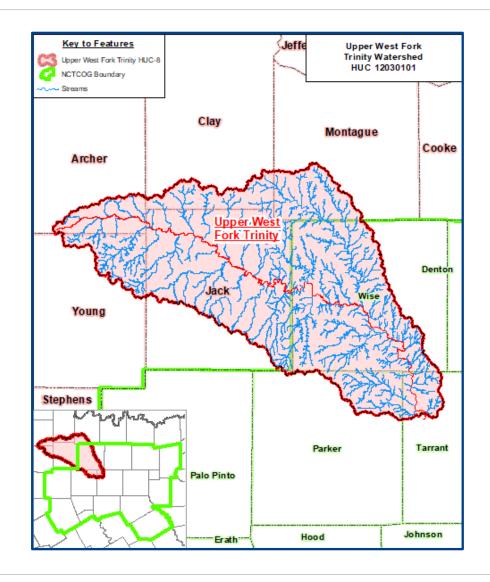






DISCOVERY | AGENDA

- NCTCOG Overview
- Risk MAP Overview
- Discovery Overview
- NCTCOG Discovery
 - Upper West Fork Trinity Watershed
 - Pre-Discovery Activities
 - Discovery Activities
 - Post Discovery Activities
- Data Gathering and Website walk through







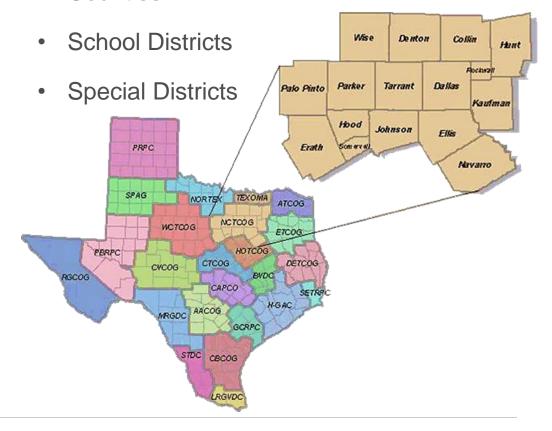


VOLUNTARY ASSOCIATION OF, BY, AND FOR LOCAL GOVERNMENTS, ESTABLISHED IN 1966, TO HELP THEM:

- Plan for common needs
- Strengthen their individual and collective power
- Recognize regional opportunities
- Resolve regional problems
- Make joint decisions/cooperate for mutual benefit

■ 230+ Member Governments

- Cities
- Counties



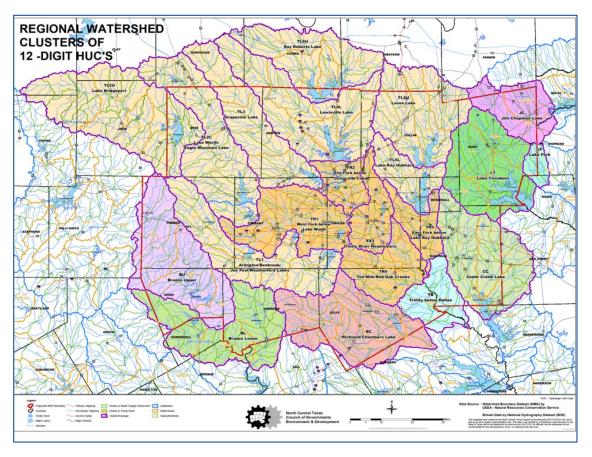






NCTCOG ENVIRONMENT AND DEVELOPMENT WATERSHED MANAGEMENT PROGRAM:

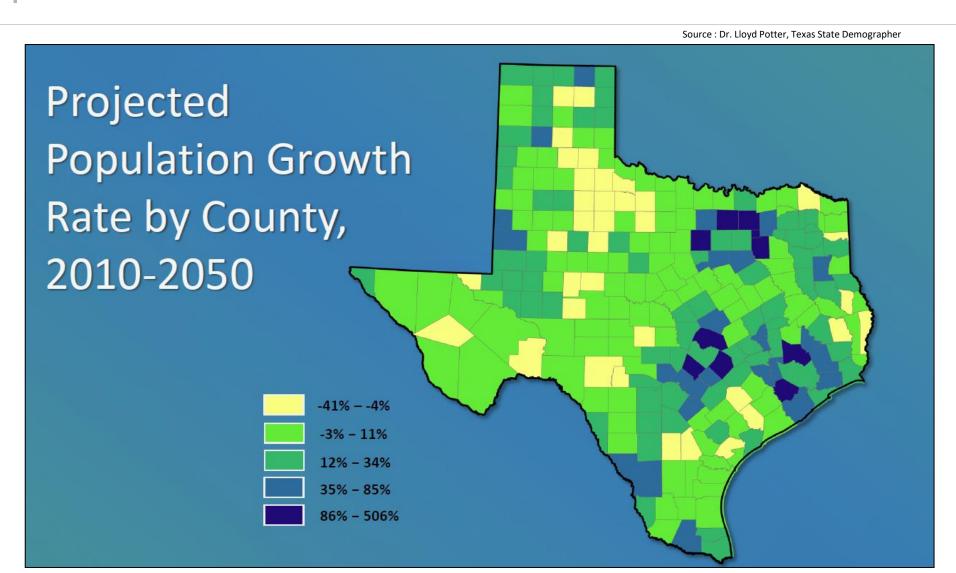
- Focus on water quality, stormwater, and floodplain topics/issues
- Floodplain
 - NCT region does not have a flood control district. Lots of local/regional entities working in their own jurisdictions
 - NCTCOG will never replace a flood control district, but as an agency, we work toward regional cooperation on flooding issues to help everyone accomplish common goals together









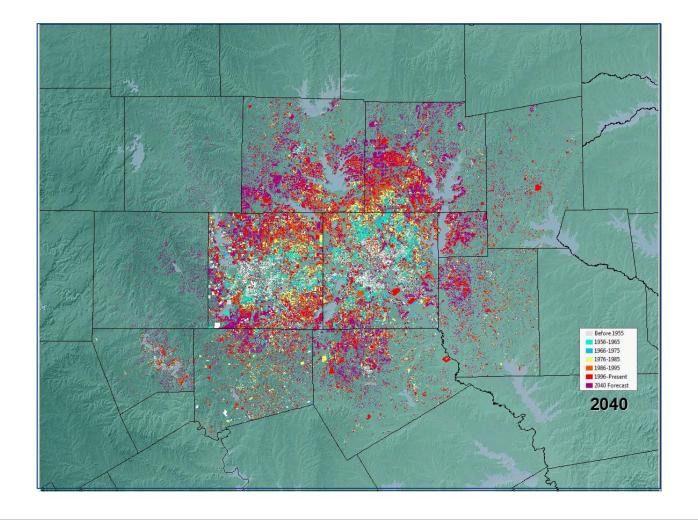








NORTH CENTRAL TEXAS 1950-2040 GROWTH









NCTCOG GOALS AS A COOPERATING TECHNICAL PARTNER

- Direct Goals:
 - Better data for better decision making
 - Coordination between communities and local/regional/state/federal organizations (what COGs do best!)
 - Partnerships
- Indirect Goals:
 - Higher Standards







DISCOVERY | OVERVIEW

FEMA'S RISK MAPPING, ASSESSMENT, AND PLANNING (MAP) PROGRAM

- Provide flood information and tools for better **protection**
- Action-Driven, not Map-Driven, through local understanding and ownership of risk









DISCOVERY | OVERVIEW

FEMA'S RISK MAPPING, ASSESSMENT, AND PLANNING (MAP) PROGRAM

- Provide flood information and tools for better **protection**
- Action-Driven, not Map-Driven, through local understanding and ownership of risk









 Capture a more complete picture of your watershed by working closely with local communities...

Watershed Selected for Discovery

- Selection Criteria:
- Risk
- Need
- Elevation data availability
- Regional knowledge
- •CTP/State input

Community Engagement / Data Collection

- Develop watershed partnerships
- Discovery Newsletter
- Pre-Discovery community visits
- Gather all available data
- Data needs
- •Issues / Concerns
- Areas of Mitigation

Discovery Meeting

- Review / validate watershed for project areas
- Provide information
- Mapping
- Mitigation Planning
- Grants
- NFIP Compliance
- Comprehensive understanding of risk in the watershed

Post-Meeting Coordination / Scope Refinement

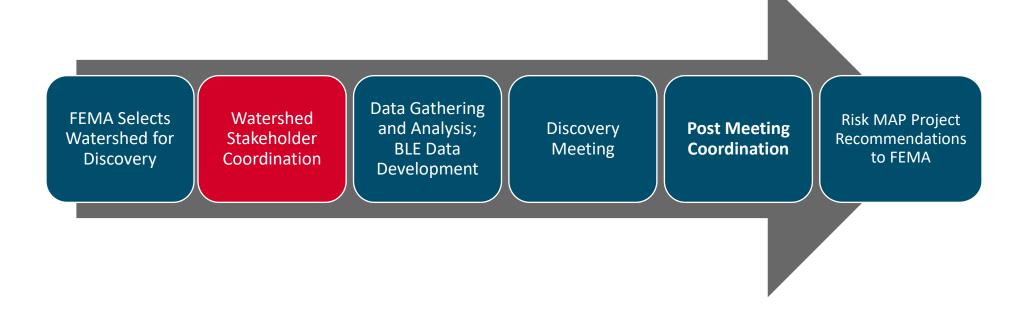
- Once data is collected
- FEMA will coordinate with State/NCTCOG on proposed scope refinement
- Selected Projects move toward Kick off meeting
- Non-Selected Projects –
 engaged for potential
 mitigation actions, mitigation
 plan updates, and/or
 mitigation technical
 assistance







DISCOVERY | DISCOVERY PROCESS





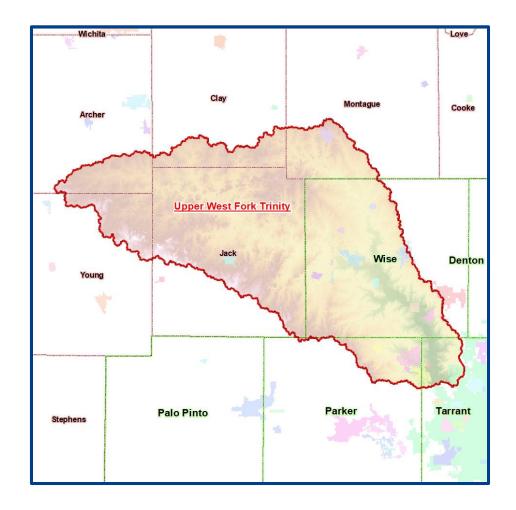




DISCOVERY | GOALS

NCTCOG LEADING UPPER WEST FORK TRINITY DISCOVERY

- Gather Information
 - Local flood risks and hazards
 - Current mitigation efforts
- Provide Information
 - Mitigation planning and actions
 - Risk communication








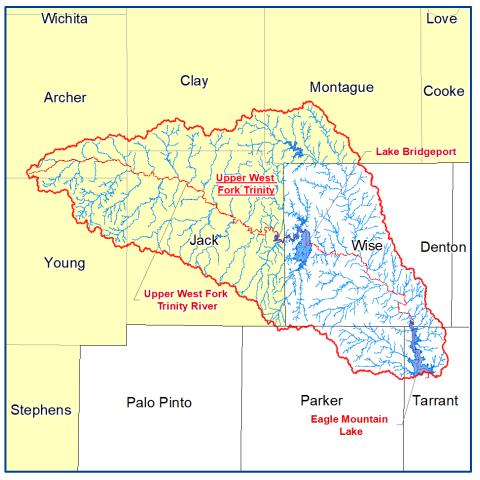


BASE LEVEL ENGINEERING (BLE) | OVERVIEW

LARGE SCALE AUTOMATED ENGINEERING (LSAE) PROCESS

- BLE is best used at a larger scale (HUC8)
- LiDAR must be available
- Model review and adjustments
- Gage review included in hydrology



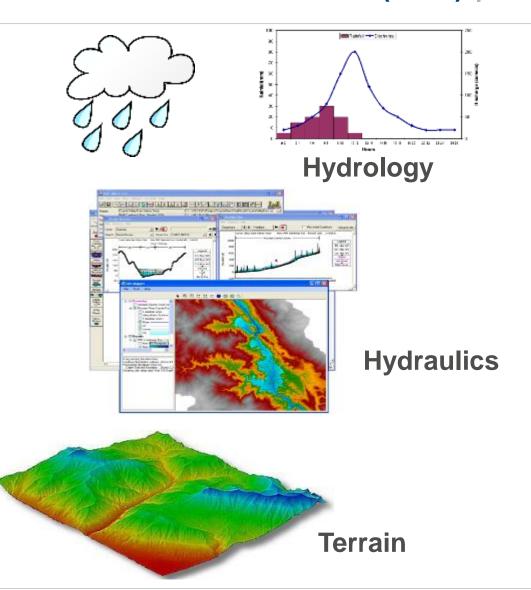


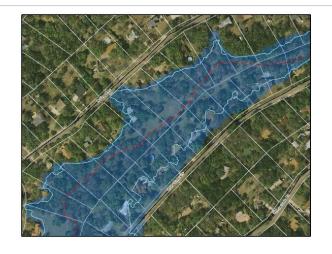






BASE LEVEL ENGINEERING (BLE) | OVERVIEW





Mapping

OUTPUTS

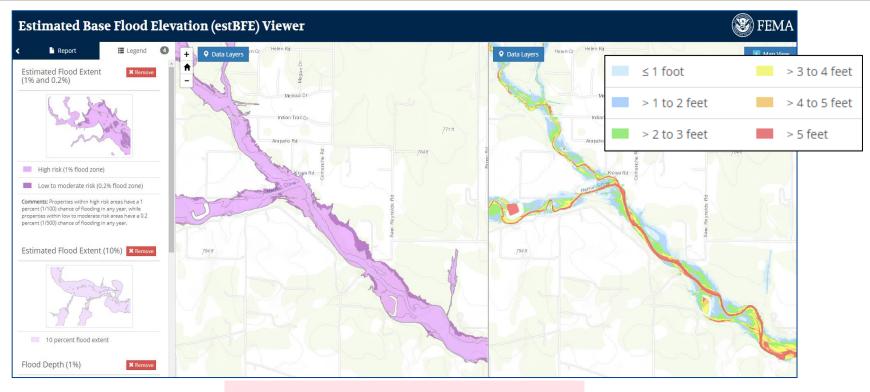
- Hydrology modeling (Regression) flows w/gage analysis
- Hydraulic modeling (HEC-RAS) for 10%, 4%, 2%, 1% and 0.2% storm events
- 10%, 1% and 0.2% floodplain boundaries







BASE LEVEL ENGINEERING (BLE)



Non-Regulatory

- Areas of Expanded Flood Risk
- Depth and Analysis Grids
- Flood Risk Assessment







BASE LEVEL ENGINEERING (BLE) | OVERVIEW

■Building Block for Future Model Refinement

■Creates a data-based starting point for conversations about existing flood risk











FASTER





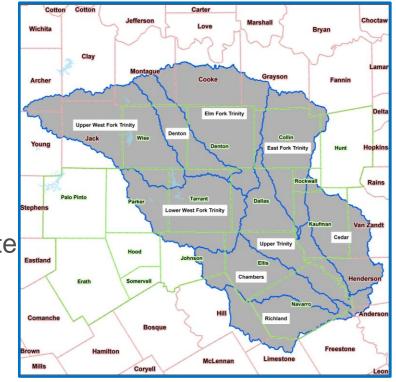





NCTCOG DISCOVERY ACTIVITIES

2012 2004-2008 2009 **Partnered** 2013 2018 2019 2021 **FEMA Map** Map Needs with FEMA for Discovery Discovery Discovery Discovery Discovery Modernization **Assessment CTP Grant**

- 2009 TWDB/NCTCOG Map Needs Assessment (MNA) documented...
 - 1, 291 new mapping needs
 - 2,370 miles of stream
 - \$44 Million in Flood Mapping Needs
- ■2013 Discovery utilized MNA data and update results. 2021 Discovery will do the same.













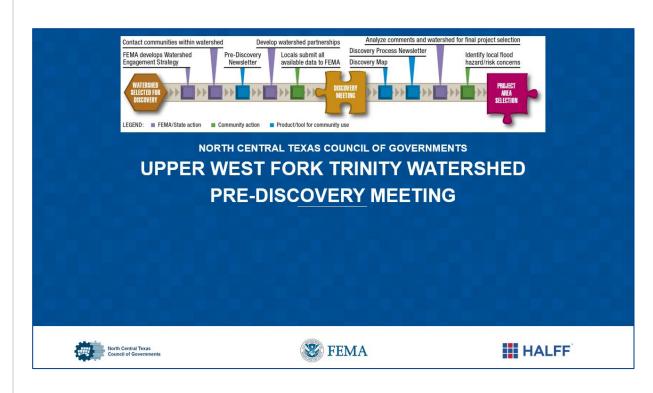
DISCOVERY | ACTIVITIES

PRE-DISCOVERY MEETING

■ Inform communities of process and timeline









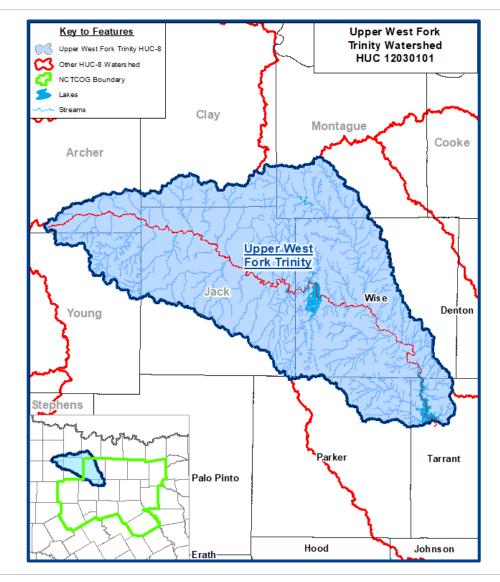




DISCOVER THE DATA | PRE-DISCOVERY ACTIVITIES

SUBMITTING INFORMATION

- Record flooding issues concerns on our website
- Demonstrate later in presentation









DISCOVERY COMMUNITY ENGAGEMENT | OVERVIEW

What information are we interested in?

FEMA ENGAGEMENT WITH STAKEHOLDERS AND DATA COLLECTION Review of all available data begins the process...

Risk Identification and Communication Low water crossings?

• Large areas of fill placement?

Capital improvement projects?

Large reservoirs? 0&M plan?

Flood risk reduction projects?

Future development areas?

. Channelization projects?

Digital stream inventory?

Digital building stock?


• Elevation data? LiDAR?

Local flood studies?

U.S. Geological Service

Engage:

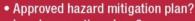
- U.S. Army Corps of Engineers
- U.S. Environmental Protection Agency
- State NFIP coordinator
- State Hazard Mitigation Officer
- State floodplain management associations
- State emergency management associations
- Local elected officials
- Regional authorities
- Local floodplain administrators
- Local emergency management officials
- Local levee districts
- Watershed groups
- Special interest groups
- Local business and commerce entities



NFIP Community Actions

- Participating in the NFIP?
- · Community assistance meetings?
- Community Rating System (CRS)?
- Repetitive loss properties? · Areas of insurance claims?
- Community assistance visits?
- . Community assistance calls?
- Active Letters of Map Change (LOMCs)?
- Recent disaster? Declared?
- Data from PDAs?

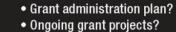
Mitigation Planning and Mitigation Actions



• High water marks from recent flooding event?

- Local evacuation plans?
- Current land use plan?
- . Future land use plan?
- Drainage master plan(s)?
- Flood reduction projects?
- Culvert enlargement projects?
- Areas of evacuation during high water?
- Local HAZUS runs?
- . Digital parcel boundaries?

Community Benefits and Grant **Opportunities**



- Ongoing grant projects?
- Hard projects? (infrastructure)
- Soft projects? (outreach/education)
- Targeted buy-out areas?
- Elevation projects planned?
- Pre-Disaster Mitigation (PDM) grants?
- Severe Repetitive Loss (SRL) grants?
- Grants in need of engineering info?
- Post-disaster 404 projects?
- Post-disaster 406 projects?



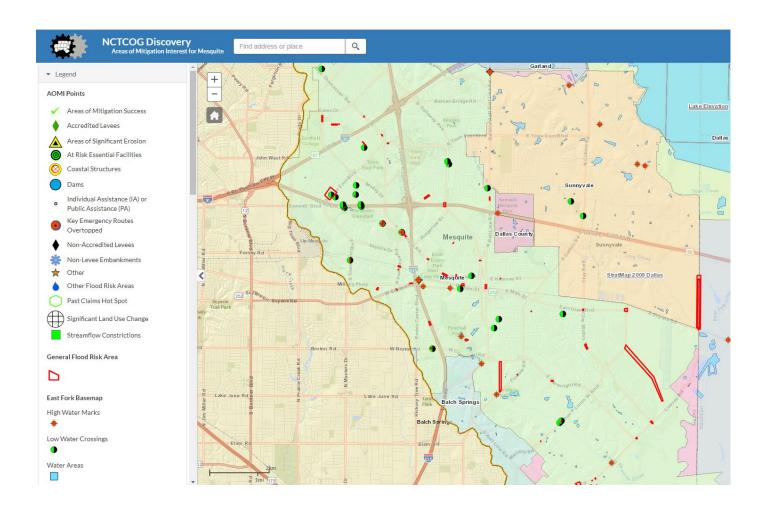




DISCOVERY MEETINGS COMING... | PRE-DISCOVERY ACTIVITIES

SUBMITTING INFORMATION

- Enter your data online before the meeting
- Discovery meetings early 2023
- All community stakeholders are encouraged to attend





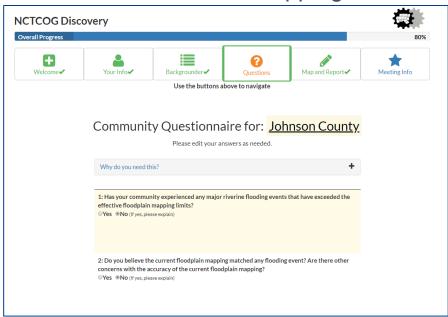


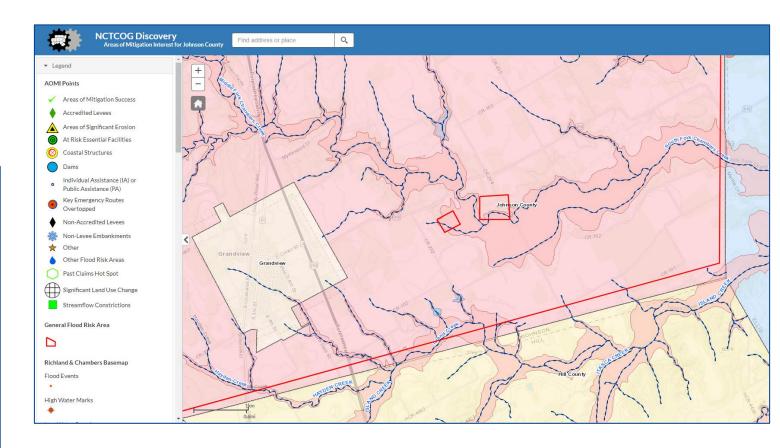


DISCOVERY | ACTIVITIES

COMMUNITIES SUBMITTED FLOOD RISKS ONLINE

- Low Water Crossings
- Flooding Concerns
- Significant Land Use Change
- Issues with Effective Mapping











DISCOVERY MEETINGS – OPEN HOUSE | DISCOVERY ACTIVITIES

TWDB

USACE

FEMA

Open House Style Meetings

– Come and Go

Discovery Map and Changes Since Last FIRM Maps

Check-in



NCTCOG Programs

Data Collection







DISCOVERY | ACTIVITIES

North Texas Discovery Journey – Guide/Amb	assador Ch	ecklist	
Community Name:			
Community Contact: Role:			_
Knowledge Scale (1-10; 1 = very little knowledge, 10 = very good understandin	ıg):		
Discovery Meeting Guide:			
One of the primary sources to collect data for the Areas of Mitigation Interest is study process. To accomplish this, establish a dialogue with the community repr the meeting stations to ensure we collect data about their mitigation needs and	resentative and	guide them	to each of
Grey – Handled at Laptop Booth Blue – Info	ormational Boo	ths	
Data Item		Completed <u>Pre-</u> <u>Meeting</u> ?	Completed/ Updated <u>At</u> <u>Meeting</u> ?
		0	
Backgrounder (Website) – basic information, i.e. NFIP policies/claims, floo stream miles, LiDAR availability, hazard mitigation plan, CRS status, etc. Questionnaire (Website) – comments on mapping, any mitigation project unmapped areas that flood, high water mark data, do you use GIS, master plan, etc.	'S,	0	0
tream miles, LiDAR availability, hazard mitigation plan, CRS status, etc. Questionnaire (Website) – comments on mapping, any mitigation project.	'S,		
tream miles, LiDAR availability, hazard mitigation plan, CRS status, etc. Questionnaire (Website) – comments on mapping, any mitigation project.	'S,		
tream miles, LiDAR availability, hazard mitigation plan, CRS status, etc. Questionnaire (Website) – comments on mapping, any mitigation project.	'S,		
Questionnaire (Website) — comments on mapping, any mitigation projects unmapped areas that flood, high water mark data, do you use GIS, master plan, etc.	s, drainage		
tream miles, LiDAR availability, hazard mitigation plan, CRS status, etc. Questionnaire (Website) – comments on mapping, any mitigation project.	s, drainage	0	0

DISCOVERY MEETING – JANUARY 2023

- Receive flooding issues
- Facilitate discussion among stakeholders









DISCOVERY MEETINGS – WHAT TO EXPECT | DISCOVERY ACTIVITIES









DISCOVERY MEETINGS – WHAT TO EXPECT | DISCOVERY ACTIVITIES

WHO SHOULD ATTEND MEETINGS:

- Community Officials Including:
 - Leaders, Floodplain Administrators, City Engineers, Watershed Organizations, Planners,
 Emergency Managers, and GIS Specialists
- Federal, State, and Regional Agencies
- Other locally identified stakeholders concerned with flood risks or hazard mitigation





DISCOVERY MEETINGS – WHAT TO EXPECT | DISCOVERY ACTIVITIES

WHAT SHOULD BE BROUGHT TO MEETINGS:

- Knowledge of Flood Risks and Past Flooding in your community
- Hazard Mitigation Projects Identified, In Progress, or Complete?
- Master Drainage Plan(s), floodplain studies completed or identified as needs
- Questions or Concerns regarding your current Digital Flood Insurance Rate Maps Flood Study Needs
- Current Flood Risk Communication Process
- Dams and Levees Questions or Concerns
- GIS data

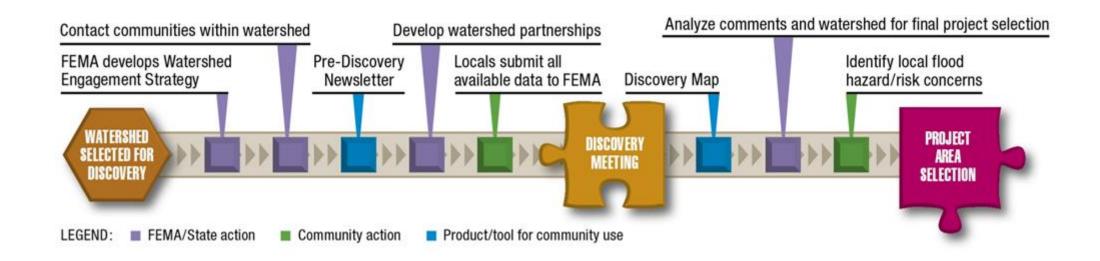






POST-DISCOVERY ACTIONS:

- Analyze data collected
- Review findings with NCTCOG



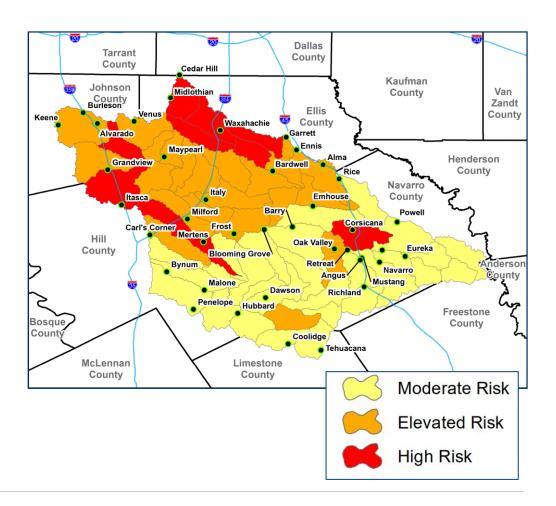






HUC-12 WATERSHED PRIORITIZATION

Criteria No.	Description	Max Weight
1	Population density	10
2	Population change	10
3	Predicted population growth	10
4	History of flood claims	10
5	History of flood events	10
6	Number of Letters of Map Change (LOMR/LOMA)	5
7	Available current topography (Y/N)	10
8	Age of technical data – hydrology (num. of years)	5
9	Age of technical data – hydraulics (num. of years)	5
10	Ability to leverage current studies (Y/N)	5
11	Potential for local funding (Y/N)	5
12	Potential for local "work in kind" (Y/N)	3
13	Previous contribution to a FEMA study (Y/N)	2
14	Stakeholder mapping request	10










BLE DATASET AND REVIEW



FLOOD RISK REPORT



Flood Risk Report

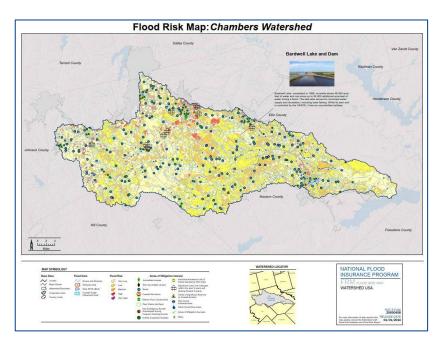
Richland Watershed and Chambers Watershed

HUC8s 12030108 and 12030109

June 2020



FLOOD RISK MAP










- Preliminary project selections provided to communities
- Evaluate community input
- Findings Meeting Spring 2023
- Discovery Report Late Summer 2023







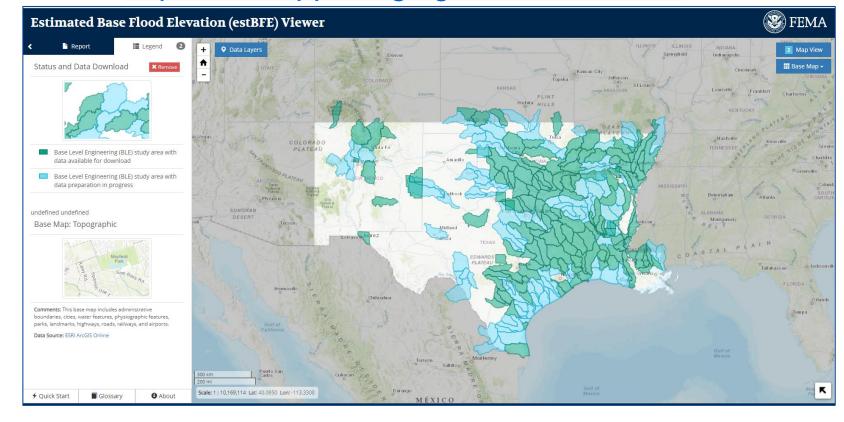


BLE OVERVIEW | BFE VIEWER

FEMA BFE VIEWER

- View and download completed BLE data
- Useful for determining BFEs for development
- Demonstrated during Pre-Discovery Meeting
- Watch recording here:
 https://youtu.be/PWt3epwHo
 fU
 - BFE Viewer Tutorial starts at minute 52:50

https://webapps.usgs.gov/infrm/estBFE/





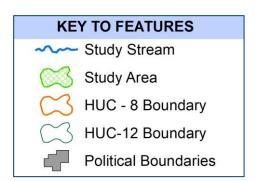


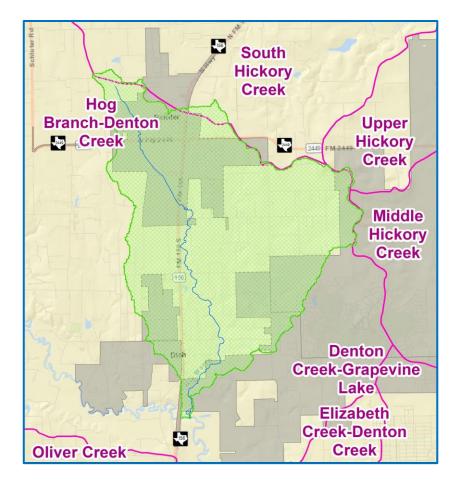


RECENT POST-DISCOVERY PROJECTS | 2021

2021 HOG BRANCH STUDY – DENTON COUNTY

- New H&H and Mapping
- Flood Risk Products including Flood Risk Assessment
- Result of Denton Creek Discovery











ENTER YOUR FLOOD RISK INFORMATION ON OUR WEBSITE

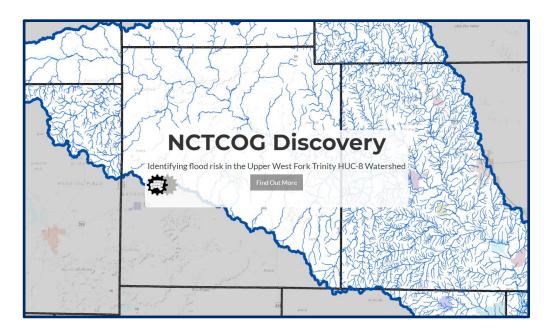
https://nctcogdiscovery.halff.com

Login: EMAIL ADDRESS

Password: NCTCOG_2022!













DISCOVERY | OVERVIEW

QUESTIONS?







DISCOVERY | CONTACT

NCTCOG:

- Edith Marvin EMarvin@nctcog.org
- Jai-W Hayes-Jackson JHayes-Jackson@nctcog.org
- Kate Zielke KZielke@nctcog.org



TWDB:

- Manuel Razo Manuel.Razo@twdb.texas.gov
- Paul Gutierrez Paul.Gutierrez@twdb.texas.gov



Halff Associates:

- Jarred Overbey jOverbey@halff.com
- Samuel Amoako-Atta sAmoako-Atta@halff.com
- Alison Hanson aHanson@halff.com
- Katy Overbey kOverbey@halff.com



FEMA:

■ Cameron Cornett – Cameron.Cornett@fema.dhs.gov







