AGENDA

Regional Transportation Council Thursday, October 13, 2016 North Central Texas Council of Governments

1:00 pm **Full RTC Business Agenda** (NCTCOG Guest Secured Wireless Connection Password: rangers!)

1:00 - 1:05 1. Approval of September 8, 2016, Minutes ☑ Action Possible Action □ Information Minutes: 5 Presenter: Ron Jensen, RTC Chair Item Summary: Approval of the September 8, 2016, minutes contained in Reference Item 1 will be requested. Background: N/A

1:05 - 1:05 2. **Consent Agenda** 0

☑ Action □ Possible Action □ Information Minutes:

2.1. **Transportation Improvement Program Modifications**

| Presenter: | Ken Bunkley, NCTCOG |
|---------------|---|
| Item Summary: | Regional Transportation Council (RTC) approval of |
| | revisions to the 2017-2020 Transportation Improvement |
| | Program (TIP) will be requested. |
| Background: | November 2016 revisions to the 2017-2020 TIP are |
| - | provided as Reference Item 2.1 for the Council's |
| | consideration. These modifications have been reviewed |
| | for consistency with the Mobility Plan, the air quality |
| | conformity determination, and financial constraint of the |
| | TIP. |

2.2. **Unified Planning Work Program Modifications**

| ••••••• | · · · · · · · · · · · · · · · · · · · |
|---------------|---|
| Presenter: | Dan Kessler, NCTCOG |
| Item Summary: | Regional Transportation Council (RTC) approval of |
| - | modifications to the FY2016 and FY2017 Unified Planning |
| | Work Program (UPWP) will be requested. |
| Background: | The Unified Planning Work Program is required by federal |
| U U | and State transportation planning regulations and |
| | provides a summary of the transportation and |
| | transportation-related air quality planning tasks to be |
| | conducted by Metropolitan Planning Organization staff. |
| | The FY2016 and FY2017 UPWP identifies the activities |
| | to be carried out between October 1, 2015, and |
| | September 30, 2017. Amendments to this document are |
| | being proposed to reflect new projects, project |
| | modifications, and funding adjustments. The proposed |
| | amendments have been presented to the public during |
| | the September 12, 14, and 20, 2016, public meetings and |
| | are posted on the North Central Texas Council of |
| | Governments' Website. The proposed modifications are |
| | also included as <u>Reference Item 2.2.1</u> . A presentation |
| | · |

summarizing the modifications is provided in <u>Electronic</u> <u>Item 2.2.2</u>. The Surface Transportation Technical Committee has recommended RTC approval.

Minutes:

15

1:05 – 1:20 3. Orientation to Agenda/Director of Transportation Report

□ Action □ Possible Action ☑ Information Presenter: Michael Morris, NCTCOG

- 1. Regional Transportation Council (RTC) Member Representation at Events
 - Councilmember Mike Taylor-Participation in National Drive Electric Week (<u>Electronic Item 3.1</u>)
 - Councilmember Lee M. Kleinman, David Laney, Gary Thomas, and Michael Morris-Kansas City Transportation Forum in Dallas
 - Councilmember Lee M. Kleinman-Dallas Streetcar
 - RTC Chair Mayor Ron Jensen-Texas Department of Transportation IH 35E Lowest Stemmons Event on October 18
- 2. North Central Texas Council of Governments 50th Anniversary Chocolates
- 3. AirCheckTexas Communication Materials
- National Association of Metropolitan Planning Organizations Conference in Fort Worth, October 25-28, 2016, Reception on October 27 from 6-8 pm (See Amanda Wilson)
- 5. Federal Highway Administration Inactive Project List (<u>Electronic Item 3.2</u>) and 10-Year Preliminary Engineering Audit (<u>Electronic Item 3.3</u>)
- 6. Transportation Department Testimony at Texas Legislative Subcommittee Meeting (<u>Electronic Item 3.4</u>)
- 7. Air Quality Funding Opportunities for Vehicles (Electronic Item 3.5)
- 8. North Central Texas Energy Forum, October 26 (Electronic Item 3.6)
- 9. Ozone Season Update (<u>Electronic Item 3.7</u>)
- 10. September Public Meeting Minutes (Electronic Item 3.8)
- 11. Automated Vehicles Fact Sheet (<u>Electronic Item 3.9</u>)
- 12. Traffic Incident Management Executive Level Course Announcement (Electronic Item 3.10)
- 13. Hemphill/Lamar Funding Swap with Tarrant County: Proposed Action in November
- 14. Recent Correspondence (Electronic Item 3.11)
- 15. Recent News Articles (Electronic Item 3.12)
- 16. Recent Press Releases (Electronic Item 3.13)
- 17. Transportation Partners Progress Reports

1:20 – 1:30 4. BigX Events

| • | | | | |
|---------------|----------------------|------------------------|------------------|-----------|
| Action | Possible Action | Information | Minutes: | 10 |
| Presenters: | Molly McFadden, NO | CTCOG and Lissa S | mith, NCTCOG | 3 |
| | Executive Board P | President, and Mayo | r Pro Tem, City | of Plano |
| Item Summary: | Molly McFadden, Di | rector, North Centra | I Texas Counci | l of |
| | Governments (NCT) | COG) Emergency P | reparedness | |
| | Department, will pre | sent information abo | out the upcomir | ng |
| | BigX events. | | | - |
| Background: | BigX 2016 is a 16-co | ounty regional trainir | ng exercise spo | onsored |
| - | by the NCTCOG. Th | ne multi-day, full-sca | le training exer | cise will |
| | take place Novembe | er 11-13, 2016, at m | ore than 40 diff | erent |

venues and emergency operations centers throughout the region with the goal of helping the region's first responders, emergency managers, public health personnel, hospitals, and volunteer organizations better prepare for, respond to, and recover from the effects of natural and man-made emergencies and disasters. Transportation for elected officials will be provided to events on Friday, November 11 and Saturday, November 12. The event on Friday, November 11 will be in Fort Worth. The events on Saturday, November 12 will be in Dallas, Grand Prairie, Fort Worth, and Plano. NCTCOG Executive Board President Lissa Smith, Mayor Pro Tem, City of Plano is raising private funds. Regional Transportation Council funding will be used as a contingency.

1:30 – 1:40 5. Traffic Signal Data Sharing Agreements

☑ Action □ Possible Action □ Information 10 Minutes: Presenter: Tom Bamonte, NCTCOG Item Summary: Staff will request approval to work with partner agencies that operate traffic signals on agreements to share traffic signal information with third-party technology companies. Background: Traffic signal data (e.g., signal phase and timing) is being used for emerging vehicle-to-infrastructure (V2I) applications such as Audi's Traffic Light program, Electronic Item 5.1. Such programs tell drivers and vehicles when and for how long stoplights will be green. This allows for smoother travel, improved roadway efficiency, and air quality benefits. Partner agencies that want to offer such V2I applications to residents and travelers in their communities will enter into agreements with third-party technology companies. Partner agencies will keep control of their traffic signal data and can share such data with other parties. Via a Master Agreement with technology companies, the North Central Texas Council of Governments will have access to traffic signal performance reports generated by thirdparty entities for the partner agencies at no cost. If approved, a Master Agreement and participation by partner agencies in the region via their traffic signal data sharing agreements will position North Texas as one of the early adopters of V2I technology. This will aid in the region attracting the interest of developers, auto companies, and research institutions as a place to test and deploy new transportation technologies. Reference Item 5.2 provides additional information.

| 1:40 – 1:50 | 6. | Collin County | Funding Partnership and Roadway Action Plan Update |
|-------------|----|---------------|--|
| | | Action | □ Possible Action □ Information Minutes: 10 |
| | | Presenter: | Michael Morris, NCTCOG |
| | | Item Summary: | Staff will request Regional Transportation Council approval to |
| | | | continue a funding partnership with Collin County and provide |
| | | | an update on the Roadway Action Plan. |
| | | Background: | Collin County took measures to opt out of the Low-Income |
| | | | Repair and Replacement Assistance Program/Local Initiative |
| | | | Projects (LIRAP/LIP) when program funding was severely |

restricted. The County suspended those efforts when full funding was restored and the Council entered into a funding partnership with the County last year to exchange LIRAP/LIP funds for Congestion Mitigation and Air Quality Improvement Program (CMAQ) funds so the nonattainment area was able to fully utilize all available revenue to the region. Collin County used the CMAQ funds for various air quality projects and the LIRAP/LIP funds was shared among other participating counties for eligible air quality initiatives. Staff will brief the Council on the progress of that partnership and recommend a continuation of the funding partnership. In addition to the funding partnership, staff will also brief the Council on recent updates to the Roadway Action Plan for Collin County. Reference Item 6.1 is a copy of recent correspondence related to the action being requested. Electronic Item 6.2 provides an insight into upcoming work activities in Collin County.

1:50 – 2:00 7. Development of Regional 10-Year Plan Project Map

- □ Action
 □ Possible Action
 □ Information
 Minutes: 10
 Adam Beckom and Dan Lamers, NCTCOG
 Item Summary:
 Staff will update the Council regarding regional priorities covering FY2017-FY2026, as the Dallas-Fort Worth region's response to the House Bill (HB) 20 10-year planning requirement.
- Background: In August 2016, the Texas Transportation Commission (TTC) approved the allocation of Category 2 (MPO selection), Category 4 (TxDOT district selection), and Category 12 (Commission selection) funding for FY2017 to FY2026. In order to allocate the new funding to projects, North Central Texas Council of Governments (NCTCOG) staff is coordinating with the Dallas, Hunt, and Fort Worth Texas Department of Transportation districts in assessing the region's priorities over the next 10 years. NCTCOG staff is using performance measures consistent with those used to develop Mobility 2040 along with a review of project timing, environmental status, and estimated construction costs. This effort will also fulfill the legislative HB 20 10-year planning requirement.

With the availability of new Category 2 funding, staff proposes to take this opportunity to address the east/west equity within the region. Additional details regarding the performance measures, overall process, and timeline will be presented and are also provided in <u>Electronic Item 7</u>.

2:00 – 2:10 8. **Draft Legislative Program**

| □ Action | Possible Action | ☑ Information | Minutes: | 10 |
|---------------|-----------------------|--------------------------|----------------|--------|
| Presenter: | Amanda Wilson, NC | TCOG | | |
| Item Summary: | The Regional Transp | portation Council (RTC |) will receive | e a |
| | federal and State leg | gislative update. | | |
| Background: | Transportation issue | es continue to be a focu | is for both th | ie |
| | United States Congr | ess and the Texas Leg | jislature. Co | ngress |

recently approved a continuing resolution to keep the federal government open through December 9, 2016, and stands adjourned until after the November elections. The Texas Legislature continues to hold interim committee hearings as it prepares for the legislative session beginning January 10, 2017. Efforts to develop the RTC Legislative Program for the 85th Texas Legislature are underway. The RTC Legislative and Funding Subcommittee met in May 2016 and discussed topics and draft language to include on the RTC Legislative Program for the 85th Texas Legislature. A draft RTC Legislative Program can be found in <u>Electronic Item 8</u>.

2:10 – 2:20 9. High-Speed Rail Update

| □ Action | Possible Action | ☑ Information | Minutes: | 10 |
|-------------|---------------------|---------------------------------------|------------------|----------|
| Presenters: | Michael Morris, NCT | COG, and Rob Fra | nke, RTC | |
| | Multimodal/Intermo | dal/High-Speed Ra | ail/Freight Subc | ommittee |
| | Chair, and Mayor, (| City of Cedar Hill | | |
| | | · · · · · · · · · · · · · · · · · · · | | |

- Item Summary: Staff will provide an update on recent progress regarding highspeed rail initiatives for the Dallas-Fort Worth region, including staff efforts to advance the initiatives. Staff will discuss the recently issued Requests for Proposals and the Request for Information regarding the Dallas-Fort Worth Core Express Service project.
- Background: The Regional Transportation Council (RTC) has adopted regional policies guiding the development of high-speed rail implementation within the Dallas-Fort Worth region. Currently, three separate projects designed to serve the region are ongoing. North Central Texas Council of Governments (NCTCOG) staff continues to coordinate with project partners to ensure the efforts are consistent with the adopted RTC highspeed rail policies and with all transportation partners, consultants, and the public to ensure successful high-speed rail service implementation. <u>Electronic Item 9</u> contains an inventory of high-speed rail tasks led by NCTCOG this fall. The status of discussions with Irving will be also be presented.

2:20 – 2:30 10. Metropolitan Transportation Plan Policy Bundle Voluntary Measures

☑ Information □ Action □ Possible Action Minutes: 10 Presenter: Dan Lamers, NCTCOG Item Summary: Staff will brief the Regional Transportation Council (RTC) on the Metropolitan Transportation Plan (MTP) Policy Bundle voluntary measures survey and schedule. Background: Mobility 2040, the region's current Metropolitan Transportation Plan, recommendations consist of policies, programs, and projects that reflect regional priorities and support Mobility 2040 goals. However, the construction of infrastructure projects alone cannot achieve the goals of Mobility 2040. To encourage the development of alternative, strategic solutions, Mobility 2040 includes a voluntary list of policies that local governments and transportation agencies can choose to adopt. These policies aim to address issues that affect transportation in the region and

cover a wide range of topics. By voluntarily adopting 50 percent of these policies, participating agencies will receive an offset of local funds for federal transportation projects in the form of Transportation Development Credits. Additional information is provided in <u>Electronic Item 10</u>.

11. Progress Reports

□ Action □ Possible Action ☑ Information Item Summary: Progress Reports are provided in the items below.

- RTC Attendance (<u>Reference Item 11.1</u>)
- STTC Minutes and Attendance (Electronic Item 11.2)
- Local Motion (<u>Electronic Item 11.3</u>)
- 12. <u>Other Business (Old or New)</u>: This item provides an opportunity for members to bring items of interest before the group.
- 13. **Future Agenda Items**: This item provides an opportunity for members to bring items of future interest before the Council.
- 14. <u>Next Meeting</u>: The next meeting of the Regional Transportation Council is scheduled for 1:00 pm, Thursday, November 10, 2016, at the North Central Texas Council of Governments.

MINUTES

REGIONAL TRANSPORTATION COUNCIL September 8, 2016

The Regional Transportation Council (RTC) met on Thursday, September 8, 2016, at 1 pm in the Transportation Council Room of the North Central Texas Council of Governments (NCTCOG). The following members or representatives were present: Monica R. Alonzo, Bruce Arfsten, Douglas Athas, Brian Barth, Mike Cantrell, David L. Cook, Charlotte Wilcox (representing Rudy Durham), Andy Eads, Charles Emery, Gary Fickes, Sandy Greyson, Mojy Haddad, Roger Harmon, Clay Lewis Jenkins, Ron Jensen, Jungus Jordan, Lee M. Kleinman, Brian Loughmiller, David Magness, Scott Mahaffey, Maher Maso, Cary Moon, Greg Noschese (representing Stan Pickett), Mark Riley, Sara Bagheri (representing Kevin Roden), Kelly Selman, Gary Slagel, Lissa Smith, Mike Taylor, Joey Herald (representing Stephen Terrell), T. Oscar Trevino Jr., Oscar Ward, Bernice J. Washington, Duncan Webb, B. Glen Whitley, Kathryn Wilemon, W. Jeff Williams, and W.B. "Zim" Zimmerman.

Others present at the meeting were: Vickie Alexander, Gustavo Baez, Melissa Baker, Tom Bamonte, Berrien Barks, Bryan Beck, Adam Beckom, Natalie Bettger, Brandi Bird, Jesse Brown, Ron Brown, John Brunk, Ken Bunkley, Mo Bur, David Cain, Marrk Callier, Jack Carr, Angie Carson, Dave Carter, Dixie Cawthorne, Sarah Chadderdon, Ying Cheng, Michael Copeland, John Crew, Mike Curtis, Gordon Dickson, Kim Diederich, Jory Dille, Jerry Dittman, Nathan Drozd, Chris Dyser, Mike Eastland, Chad Edwards, Traci Enna, Brittney Farr, Kevin Feldt, Keineth Fuller, Bob Golden, Rick Grady, Christine Graygor, Clifton Hall, Laura Hanna, Tony Hartzel, Jeff Hathcock, Rebekah Hernandez, Jesse Herrera, Axel Herrmann, Jodi Hodges, Dan Kessler, Karen Khan, Tony Kimmey, Ken Kirkpatrick, Chris Klaus, Paul Knippel, Dan Lamers, Michael Leavitt, Tom LeBeau, April Leger, Eron Linn, Sonny Loper, Stanford Lynch, Barbara Maley, Chad McKeown, Keith Melton, Michael Morris, Jenny Narvaez, Jeff Neal, Mark Nelson, Than Nguyen, Brinton Payne, John Polster, James Powell, Jeff Price, Vercie Pruitt-Jenkins, Chris Reed, Molly Rendon, Bill Riley, Tito Rodriguez, Kyle Roy, Moosa Saghian, Steve Sanders, Russell Schaffner, Lori Shelton, Walter Shumac, Randy Skinner, Rick Stopfer, Jahnae Stout, Dean Stuller, Gerald Sturdivant, Vic Suhm, Gary Thomas, Christopher Tolar, Mitzi Ward, Sandy Wesch, Elizabeth Whitaker, Gregory White, Amanda Wilson, Brian Wilson, Bruce Wood, Mykol Woodruff, Ed Wueste, Scott Young, and Ann Zadeh.

During the meeting, Michael Morris introduced Gary Thomas, President/Executive Director, Dallas Area Rapid Transit. Gary Slagel noted that Mr. Thomas was named Outstanding Public Transportation Manager of the Year by the American Public Transportation Association (APTA). Mr. Thomas will be honored by APTA at a September 13 award ceremony and luncheon in Los Angeles.

- <u>Approval of August 11, 2016, Minutes</u>: The minutes of the August 11, 2016, meeting were approved as submitted in Reference Item 1. Glen Whitley (M); Mike Cantrell (S). The motion passed unanimously.
- 2. **Consent Agenda:** The following items were included on the Consent Agenda.
 - 2.1. <u>Advertising for Transportation Initiatives</u>: A motion was made to approve up to \$1,400,000 in new funding for Fiscal Year 2017 advertising for transportation initiatives, detailed in Reference Item 2.1.2. Electronic Item 2.1.1 provided additional information.

2.2. <u>\$50,000 Smart State Grant</u>: A motion was made to approve the expenditure of up to \$50,000 in Regional Transportation Council Local funds to support Smart State transportation technology initiatives.

Douglas Athas (M); Charles Emery (S). The motion passed unanimously.

- 3. Orientation to Agenda/Director of Transportation Report: Chris Klaus noted since Regional Transportation Council (RTC) approval of Mobility 2040 and subsequent air quality conformity in March 2016, staff has been working with interagency consultation partners to secure a United States Department of Transportation (US DOT) conformity determination. On September 7, the US DOT provided correspondence approving the 2016 Transportation Conformity. A copy of the correspondence was distributed at the meeting in Reference Item 3.13. Mr. Morris noted Molly McFadden, Director of Emergency Preparedness, will present information about the upcoming BigX events at the October 13, 2016, RTC meeting. He also noted that the City of McKinney has decided to move ahead with efforts to become the direct recipient to receive Federal Transit Administration funds for the McKinney Urbanized Area. Brian Loughmiller added that once direct recipient status is received, the City will begin negotiating with providers to determine what types of services can be provided and who would provide those services. Mr. Morris also discussed the potential lapse of Transportation Alternative Program (TAP) funding. The Federal Highway Administration has extended the deadline for projects to be obligated to December 2016. Staff is working with the Texas Department of Transportation to advance the projects to letting by December. A list of the impacted TAP projects was available in Electronic Item 3.1. The National Association of Metropolitan Planning Organizations conference will be held in Fort Worth October 25-28. Details were provided in Electronic Item 3.2. Members interested in presenting at the conference were asked to contact staff. Information regarding Clean Air Action Day results and the current ozone season was available in Electronic Item 3.3, and details about the upcoming Compressed Natural Gas Fuel System Inspector Training on October 4-5 was provided in Electronic Item 3.4. Air quality funding opportunities for vehicles was provided in Electronic Item 3.5. An electronic survey on regional idling efforts was provided in Electronic Item 3.6, and Fleets for the Future Cooperative Procurement Grant information was provided in Electronic Item 3.7. National Drive Electric Week begins September 17 and additional information was provided in Electronic Item 3.8. A September public meeting notice was provided in Electronic Item 3.9, recent correspondence in Electronic Item 3.10, recent new articles in Electronic Item 3.11, and recent press releases in Electronic Item 3.12. Transportation partners progress reports were distributed at the meeting.
- 4. <u>Hemphill/Lamar Connector Project and Partnership with the Texas Department of Transportation and Tarrant County</u>: Michael Morris presented a partnership with the City of Fort Worth, the Texas Department of Transportation (TxDOT), and Tarrant County regarding the Hemphill/Lamar Connector project in Downtown Fort Worth. The project is a thoroughfare street in the western side of the region from IH 20 north, and currently terminates just before downtown. The proposed partnership will allow the City of Fort Worth to move forward to connect Hemphill to Lamar in downtown. Electronic Item 4.3 contained a photo of the future connection, reviewed at the meeting. He discussed the history of the project, including the reconstruction of IH 30 through Downtown Fort Worth. As part of the IH 30 project in Downtown near the historic warehouse west of the post office. The connection was restricted due to the Union Pacific Railroad, so the roadway makes a fishhook-type turn. TxDOT built three bridges over Hemphill/Lamar to enable the future Hemphill/Lamar Connector to be built. At the time, the Regional Transportation Council

(RTC) funded the connection and the railroad built a temporary "shoo fly" so the thoroughfare street could be built over to Lancaster and connect at Lamar. Reference Item 4.2 included a funding table outlining each agency's commitment to the Hemphill/Lamar Connector project. The project cost has risen to a total of \$50 million, but staff believes this cost estimate may be high. The Union Pacific Railroad has been asked to review its related portion of the project cost to see if it can be lowered, and utility costs are also being reviewed. The proposed partnership includes \$3 million from Tarrant County, approximately \$16.6 million in Surface Transportation Block Grant Program (formerly known as Surface Transportation Program-Metropolitan Mobility) funding from the RTC, approximately \$4 million in State match, and approximately \$26 million in Fort Worth local funds. The partnership also includes discussions with Tarrant County to participate in a local/federal funding exchange with the RTC. In addition, Tarrant County has requested improvements at the intersection of SH 199 and IH 280, shown in Electronic Item 4.1. Staff is supportive, but believes that a series of intersection improvements may be needed. This effort will be discussed as part of a future agenda item. Jungus Jordan asked about the transit funding for a pilot transit project in Everman, Crowley, and Forest Hill and whether action at the meeting included approval of this pilot project. Mr. Morris noted this partnership will be brought back as part of a separate proposal. A motion was made to approve the funding partnership with the City of Fort Worth, the Texas Department of Transportation, and Tarrant County regarding the Hemphill/Lamar Connector project as outlined in Reference Item 4.2. Glen Whitley (M); Mike Cantrell (S). The motion passed unanimously.

5. Section 214/United States Army Corps of Engineers Update: Sandy Wesch provided an update on efforts to expedite environmental permitting for regionally significant transportation projects through the Section 214 program with the United States Army Corps of Engineers (USACE). The Section 214 program allows the USACE to receive funds from nonfederal public entities to give priority to the evaluation of Section 404 and Section 408 permits. A Section 404 permit is required for projects impacting the waters of the United States, and a Section 408 permit is required for projects that alter flood control structures. The timeframe to obtain these permits varies by type, magnitude of impacts, and complexity of the project. In 2008, the North Central Texas Council of Governments (NCTCOG) signed a Memorandum of Agreement (MOA) with the USACE for a three-year pilot program using approximately \$500,000 in Regional Transportation Council (RTC) Local funds to help expedite projects. Due to its success, another MOA was signed in 2011 to extend the program until December 2016 and the RTC allocated another \$1.2 million. Additionally, in August 2015 another \$500,000 was allocated by the RTC for the program. Allocated funds pay a USACE staff person dedicated to reviewing permits for regionally significant transportation projects. Ms. Wesch highlighted the success of the program. Site visits and coordination with external agencies has greatly increased due to the additional time a dedicated USACE staff person has to review projects. One of the most notable successes is completion timeframes for processing project permits, which takes about 36.8 days for the branch but only 2.3 days through the USACE dedicated staff person who can be brought into the process early and who is familiar with large and complex projects. A map was highlighted showing projects that have benefited from the program. Program successes have occurred in several areas. Partner agencies have expressed a high level of satisfaction with the program and performance measures under the MOA have exceeded expectations. From a permitting perspective, unnecessary permits have been withdrawn and there has been a reduction in permitting type and processing time for permitting decisions. In addition, a Regional General Permit has been developed that merges the Section 404 and Section 408 permit process so they are not occurring independently. Related to mitigation, there has been a reduction in mitigation requirements which leads to cost savings and

reduces impacts to the natural environment. Based on the remaining \$500,000 allocated for the program, staff is moving forward with an extension of the existing MOA into FY2018, and hope to include an option to extend to FY2021 if funding becomes available.

- 6. High-Occupancy Vehicle/Managed Lane Report: Dan Lamers presented the latest managed lane high-occupancy vehicle (HOV) subsidy and performance status. A map of the near-term managed lane system was highlighted showing currently opened facilities, as well as those expected to open in the next five years. The current Regional Transportation Council (RTC) Managed Lane Policy allows for HOV users to travel on tolled managed lanes at a 50 percent discount during the peak periods. As part of the policy, staff reports to the RTC on a quarterly basis regarding the subsidy. The RTC originally allocated \$17 million dollars to cover the subsidy for approximately 15 years. As of June 2016, the HOV subsidy is approximately \$700,000. In addition, the policy also allows for RTC-sponsored vanpool users to receive a 50 percent discount during the peak periods through a reimbursement request. Approximately \$1,600 in requests for reimbursement have been received since June 2016. As a result, staff believes there is no need to make occupancy adjustments at this time. The North Texas Tollway Authority continues to be the billing agent for all tolled managed lanes in the region and has not reported any customer service impacts or concerns to date. Lastly, the RTC policy indicates rebates may be issued to users when average minimum corridor speeds drop below 35 miles per hour (mph). To date, there have been no qualifying instances in which the speeds dropped below 35 mph due to the fault of the operator. A slide showing the subsidy cost by corridor was shown. Mr. Lamers noted that last month a workshop was held to discuss an initiative to increase TollTag penetration rates in the DFW Connector corridor. Staff continues to work with the North Texas Tollway Authority and Texas Department of Transportation on the marketing efforts for this initiative. In addition, efforts continue regarding occupancy verification technology procurement that will prevent users from being required to pre-declare when they wish to use a facility and take advantage of the occupancy subsidy. Staff will continue to provide updates on a quarterly basis.
- 7. Unified Transportation Program Action by the Texas Transportation Commission: Michael Morris highlighted recent action taken by the Texas Transportation Commission (TTC) on the 2017 Unified Transportation Program. Regional Transportation Council (RTC) Chair Ron Jensen, Secretary Gary Fickes, Michael Morris, and others attended the TTC meeting on August 25, 2016, where the Chair presented the RTC position to the Commission. The Texas Transportation Commission approved \$21.2 billion over the next 10 years for mobility improvements. Staff will be working with the State to remind everyone that not all of this money will go to additional mobility because when a major corridor is built the payements are rehabilitated as well, so some funds are actually used for maintenance. Commissioner Victor Vandergriff has included in the TxDOT minute order that allocations will be tested through performance measures to determine if the allocations are correct. He believes the urban mobility portion should be higher and other allocations lower. As a result, \$21.2 billion may be the minimum as evaluation of allocations continue. The allocation for Metropolitan Planning Organization Partnerships (Category 2) is formula allocated and selected by the RTC in partnership with TxDOT district engineers. The TTC agrees that the region should not be penalized for its use of toll projects, and has decided to formula allocate Connectivity Corridor Congestion (Category 4) funds, and TxDOT districts engineers will select projects. Strategic Congestion Initiative (Category 12) funds will be selected by the Texas Transportation Commission. Staff and the TxDOT district engineers will be busy over the next three months determining the best method to assign a project to either Category 2 or Category 4. Mr. Morris also highlighted the structure of future project selection which was the source of the 10 questions asked of the Commission during the

public comment period. Category 2, Category 4, and Category 12 funding options were discussed for both statewide connectivity and urban congestion, as well as options for selecting tolled or non-tolled projects for each type of funding. Coordination with the TxDOT districts, who will coordinate with TxDOT Austin, will occur to develop a system of projects. Some refinement may be necessary regarding which category to use for which project. Staff has begun reviewing data for the selection of projects, and Mr. Morris highlighted a map showing RTC priorities from 2004, 2008, 2010, and 2012. Staff will review where RTC commitments have been in the past and the next set of projects for selection. He noted that a letter will be prepared thanking the Texas Transportation Commission for its action on the 2017 Unified Transportation Program.

8. Performance Measures Related to HB 20: Regional 10-Year Plan Process for

Informing the Unified Transportation Program: Michael Morris discussed the Dallas-Fort Worth region's response to the House Bill (HB) 20 10-year planning requirement. A map showing unrestrained traffic patterns for the Dallas-Fort Worth region in the year 2040 was reviewed and provided in Electronic Item 8. He noted this map is an example of the type of performance measures proposed in project identification. Data shows what is referred to as "all or nothing" and is helpful in ensuring that project efforts are not being placed on corridors that are the user's second, third, or fourth choices because their first choice is not an option. An example is increased usage of Matlock in the city of Arlington because SH 360 has not been fully constructed. Mr. Morris discussed the magnitude of traffic on various roadways, noting this type of tool will be instrumental in meetings with the Texas Department of Transportation (TxDOT) and is one of four or five performance measures staff will review to determine demand. Others include observed traffic today, volume-tocapacity ratio in the future, and safety and bridge conditions. Many of these performance measures are included in Mobility 2040. Staff will begin with what entities have requested in the last 10 years and work with TxDOT district engineers to develop a system of projects. Performance data will guide the process for the selection of projects over the next 60 days. Mr. Morris noted Representative Ron Simmons of Carrollton authored HB 20. His hope is that TxDOT Austin and metropolitan planning organizations across the State have a transparent process and can explain why they are building the system of transportation projects they have chosen.

9. High-Speed Rail Status: Executive Summary: Kevin Feldt discussed recent progress regarding high-speed rail initiatives for the Dallas-Fort Worth region. He noted coordination efforts with local governments regarding a governance entity and project planning efforts, as well as coordination with the Texas Department of Transportation (TxDOT) as it works through the environmental process for the DFW Core Express Service and the Texas-Oklahoma Passenger Rail Study. In addition, staff is coordinating with Texas Central Partners on its project from Dallas to Houston and working with consultants to refine ridership estimates. Mr. Feldt also noted the development of a Request for Information and Requests for Proposals, and recent meetings with prospective implementers. He highlighted the two potential alignments of the DFW Core Express Service. Staff is focused on the hybrid alignment that goes from Fort Worth through Arlington, Grand Prairie, and Irving to Downtown Dallas. TxDOT staff and its consultants are revising their alternative analysis report, completing ridership estimates, and developing cost estimates. Mr. Feldt provided additional details regarding the Request for Proposals for alignment refinement and stationarea planning. There will be three distinct projects, one for each segment. Multidisciplinary teams are desired that can focus on planning, architecture, and engineering. Project components include alignment refinement, station design, and station-area planning. The Fort Worth segment extends from downtown Fort Worth to IH 820, the Arlington segment from IH 820 to Loop 12, and the Dallas segment east of Loop 12. The Dallas segment poses

a different strategy because of the station location and land uses that are in the control of Texas Central Partners and the City of Dallas. The issue for the Dallas segment is related to exiting the proposed station and going westward due to topography and other transportation infrastructure that must be navigated. Members discussed stations in both Dallas and Fort Worth, the potential requirements if another high-speed rail train provider comes to the station, proprietary equipment and the ability for other providers to work with their equipment, and the impact to costs for the connection. Kevin Feldt discussed the Memorandum of Understanding (MOU) with Texas Central Partners in which Texas Central Partners agreed to provide access to the Dallas station so other trains could extend to the western side of the region. Mr. Morris added the MOU discusses full coordination of activities. This is necessary to ensure the ability of high-speed rail to the west, as well as from the Fort Worth station south. Glen Whitley discussed the operation of the high-speed rail line in the Trinity Railway Express (TRE) corridor. Mr. Morris noted since high-speed rail is grade separated, it is proposed to be operated above the TRE corridor in order to remain in public sector right-of-way. In the west, it is proposed to operate in the IH 30 corridor which must already be reconstructed west of the proposed Arlington station. The local high-speed rail initiative is based on a public sector right-of-way which is why the region's project is different from others in the State, and it is a critical component. Oscar Ward noted that the City of Irving will likely pass a resolution at its upcoming Council meeting in opposition of the 40 ft elevated track going through a historical area in the city above the TRE corridor. Mr. Whitley stated the Regional Transportation Council (RTC) should insist upon the ability for other types of trains to come into the station, and if it does not he believes the RTC should be opposed to anything not allowing the flexibility to occur. Mr. Morris noted staff remains hopeful the RTC's vision of a one-seat ride can be implemented and will review the applications to see what has been submitted to the federal government. In the agreement, if a one-seat ride is not possible, a train would come into the same station on a parallel platform. He added that staff was unaware the City of Irving planned to pass a resolution, which would have significant implications since high-speed rail must be grade separated, and staff will need to discuss such a position with Irving so there is full understanding. Jeff Williams noted it is important that the region move forward with the engineering on the section between Dallas and Fort Worth to ensure there are no physical impediments that would make it financially impossible for high-speed rail. Mr. Morris added the region is potentially within months of having the first environmental clearance of high-speed rail in the United States and discussed the economic benefits if high-speed rail is implemented in the region. The region must remain focused and positive, and many questions remain to be answered.

- <u>Progress Reports</u>: Regional Transportation Council attendance was provided in Reference Item 10.1, Surface Transportation Technical Committee meeting attendance and minutes in Electronic Item 10.2, and the current Local Motion in Electronic Item 10.3.
- 11. <u>Other Business (Old or New)</u>: Andy Eads, on behalf of members representing entities in Denton County, thanked the Regional Transportation Council (RTC) for support of the IH 35E project. He noted the bridge over Lake Lewisville has been completed and that this effort would not have been possible without the regionalism promoted by the RTC.
- 12. <u>Future Agenda Items</u>: There was no discussion on this item.
- 13. <u>Next Meeting</u>: The next meeting of the Regional Transportation Council is scheduled for Thursday, October 13, 2016, 1:00 pm, at the North Central Texas Council of Governments.

The meeting adjourned at 2:25 pm.

How to Read the Project Modification Listings - Roadway Section

The project listing includes all projects for which Regional Transportation Council action will be requested during this Transportation Improvement Program (TIP) modification cycle. Below is a **sample** TIP modification project listing. The fields are described below.

| TIP Code: 11461 | Facility: SH | 289 Location/Limits From: | AT INTERSECTION OF PLANO PARKWAY | Modification #: 2017-0004 |
|----------------------|--------------|---|--|-------------------------------------|
| Implementing Agency: | PLANO | | | |
| County: COLLIN | CSJ: 0091 | 1-05-053 | | |
| City: PLANO | Desc: | INTERSECTION IMPROVEMENTS TO REMOVE DOUE APPROACH; INTERSECTION WILL BE NORMALIZED | BLE INTERSECTION, INCLUDING ADDING DUAL LEFT TURN LAN AND SOUTHERN SIGNAL WILL BE REMOVED | ES AND A RIGHT TURN LANE ON EACH |
| | Request: | REVISE LIMITS TO SH 289 FROM VENTURA DR TO | 500 FEET WEST OF BURNHAM DRIVE AND ON PRESTON ROAD I | FROM ALLIANCE BLVD TO DEXTER DRIVE; |

REVISE SCOPE TO INTERSECTION IMPROVEMENTS TO REMOVE DOUBLE INTERSECTION, INCLUDING ADDING DUAL LEFT TURN LANES AND A RIGHT TURN LANE ON EACH APPROACH; RECONSTRUCT ALLIANCE BLVD INTERSECTION; ADD SIDEWALKS; INCREASE ENGINEERING FUNDING IN FY2015 AND DELAY TO FY2017; INCREASE CONSTRUCTION FUNDING IN FY2017

CURRENTLY APPROVED:

| FY | Phase | CSJ | | Funding Source | Federal | State | | Regional | Local | Local Cont. | Total |
|------|-------|-------------|--------|-----------------|--------------------|---------------|---|------------|------------------|-------------|--------------------|
| 2007 | ENG | 0091-05-053 | Cat 7: | | \$144,000 | \$18,000 | | \$0 | \$18,000 | \$0 | \$180,000 |
| 2015 | ENG | 0091-05-053 | Cat 7: | | \$256,000 | \$32,000 | | \$0 | \$32,000 | \$0 | \$320,000 |
| 2017 | CON | 0091-05-053 | Cat 5: | | \$1,280,000 | \$160,000 | | \$0 | \$160,000 | \$0 | \$1,600,000 |
| 2017 | CON | 0091-05-053 | Cat 7: | | \$1,200,000 | \$150,000 | - | \$0 | \$150,000 | \$0 | \$1,500,000 |
| | | | | Phase Subtotal: | \$2,480,000 | \$310,000 | | \$0 | \$310,000 | \$0 | \$3,100,000 |
| | | | | Grand Total: | <u>\$2,880,000</u> | \$360,000 | | <u>\$0</u> | <u>\$360,000</u> | <u>\$0</u> | <u>\$3,600,000</u> |

| FY | Phase | CSJ | Funding S | ource | Federal | State | Regional | Local | Local Cont. | Total |
|------|-------|-------------|-----------|-----------------|--------------------|-----------|------------|-----------|-------------|-------------|
| 2007 | ENG | 0091-05-053 | Cat 7: | | \$144.000 | \$18,000 | \$0 | \$18,000 | \$0 | \$180,000 |
| 2016 | ENG | 0091-05-053 | Cat 7: | | \$496,000 | \$62,000 | \$0 | \$62,000 | \$0 | \$620,000 |
| 2017 | CON | 0091-05-053 | Cat 5: | | \$2,050,000 | \$260,000 | \$0 | \$260,000 | \$0 | \$2,570,000 |
| 2017 | CON | 0091-05-053 | Cat 7: | | \$1,950,000 | \$240,000 | \$0 | \$240,000 | \$0 | \$2,430,000 |
| | | | | Phase Subtotal: | \$4,000,000 | \$500,000 | \$0 | \$500,000 | \$0 | \$5,000,000 |
| | | | | Grand Total: | <u>\$4,640,000</u> | \$580,000 | <u>\$0</u> | \$580,000 | <u>\$0</u> | \$5,800,000 |

| TIP CODE: | The number assigned to a TIP project, which is how NCTCOG identifies a project. |
|--------------------------------------|---|
| FACILITY: | Project or facility name or location (i.e., highway number); some HWY labels used for non-highway projects in the TIP are: VA (various), CS (city street), MH (municipal highway), and SL (state loop). |
| LOCATION/LIMITS FROM: | Cross-street or location identifying the ends limits of a project. |
| LOCATION/LIMITS TO: | Identifies the ending point of the project. |
| MODIFICATION #: | The number assigned to the modification request by North Central Texas Council of Governments (NCTCOG) staff. |
| IMPLEMENTING AGENCY: | Identifies the lead public agency or municipality responsible for the project. |
| COUNTY: | County in which project is located. |
| CONT-SECT-JOB (CSJ): | The Control Section Job Number is a TxDOT-assigned number given to track projects. |
| CITY: | City in which project is located. |
| DESCRIPTION (DESC): | Brief description of work to be performed on the project. |
| REQUEST: | As projects are modified through subsequent TIP/STIP modification cycles, the requested change will be noted. |
| CURRENTLY APPROVED FUNDING TABLE: | Provides the total funding currently approved for a project; incorporates total funding for all fiscal years and phases. This table will not appear for a modification that is adding a new project to the TIP/STIP. |
| FY: | Identifies the fiscal year in which the project occurs. |
| PHASE: | Identifies the phases approved for funding. ENG is Engineering, ENV is Environmental, ROW is Right-of-Way Acquisition, UTIL is Utility Relocation, CON is construction, CON ENG is Construction Engineering, IMP is Implementation, and TRANS is a Transit Transfer. |
| FUNDING SOURCE: | Identifies the sources that are used to fund the project. Chapter III of the TIP/Statewide Transportation Improvement Plan (STIP) provides description of the different funding categories and outlines abbreviations commonly used for the categories: <u>http://www.nctcog.org/trans/tip/17-20/index.asp</u> |
| REVISION REQUESTED FUNDING TABLE: | Provides the total proposed funding for a project as a result of the requested change; incorporates total funding for all fiscal years and phases. |
| | |

| TIP Code: 11899.1 | Facility: VA | Location/Limits From: | MIDLOTHIAN PARKWAY AT HAWKINS SPRING PARK | Modification #: 2017-0002 |
|--------------------------|--------------------|---|--|-------------------------------|
| Impementing Agency: | NCTCOG | Location/Limits To: | EXISTING WAXAHACHIE CITY TRAIL IN GETZENDANER PARK EAST OF IH 35E | |
| County: ELLIS | CSJ: 0918-2 | 22-924 | | |
| City: VARIOUS | Desc: | PRELIMINARY ENGINEERING FOR MIDLOTHIAN | – WAXAHACHIE SHARED-USE PATH | |
| | Request: | ADD PROJECT TO THE 2017-2020 TRANSPORTA (STIP) | FION IMPROVEMENT PROGRAM (TIP) AND THE STATEWIDE TRANS | PORTATION IMPROVEMENT PROGRAM |

STTC APPROVED:

| FY | Phase | CSJ | Funding Source | Federal | State | Regional | Local | Local Cont. | Total |
|------|-------|-----|----------------|------------------|------------|------------|-----------------|-------------|------------------|
| 2017 | ENG | N/A | Cat 5: | \$200,000 | \$0 | \$0 | \$50,000 | \$0 | \$250,000 |
| | | | Grand Total: | <u>\$200,000</u> | <u>\$0</u> | <u>\$0</u> | <u>\$50,000</u> | <u>\$0</u> | <u>\$250,000</u> |

REVISION REQUESTED:

| FY | Phase | CSJ | Funding Source | Federal | State | Regional | Local | Local Cont. | Total |
|------|-------|-------------|----------------|------------------|------------|------------|-----------------|-------------|------------------|
| 2017 | ENG | 0918-22-924 | Cat 5: | \$200,000 | \$0 | \$0 | \$50,000 | \$0 | \$250,000 |
| | | | Grand Total: | <u>\$200,000</u> | <u>\$0</u> | <u>\$0</u> | <u>\$50,000</u> | <u>\$0</u> | <u>\$250,000</u> |

Revisions since STTC Meeting: UPDATED CSJ TO 0918-22-924

| TIP Code: 11461 | Facility: SH 2 | 289 Location/Limits From: | AT INTERSECTION OF PLANO PARKWAY | Modification #: 2017-0004 |
|------------------------|-------------------|--|---|----------------------------------|
| Impementing Agency: | PLANO | | | |
| County: COLLIN | CSJ: 0091- | 05-053 | | |
| City: PLANO | Desc: | INTERSECTION IMPROVEMENTS TO REMOVE DO APPROACH; INTERSECTION WILL BE NORMALIZE | UBLE INTERSECTION, INCLUDING ADDING DUAL LEFT TURN LAN D AND SOUTHERN SIGNAL WILL BE REMOVED | ES AND A RIGHT TURN LANE ON EACH |
| | Request: | SCOPE TO INTERSECTION IMPROVEMENTS TO R | O WEST OF BURNHAM DRIVE AND ON PRESTON ROAD FROM ALL EMOVE DOUBLE INTERSECTION, INCLUDING ADDING DUAL LEFT BLVD INTERSECTION: ADD SIDEWALKS: INCREASE ENGINEERING | TURN LANES AND A RIGHT TURN LANE |

FY2017; INCREASE CONSTRUCTION FUNDING AND DELAY TO FY2018

CURRENTLY APPROVED:

| FY | Phase | CSJ | Funding Source | Federal | State | Regional | Local | Local Cont. | Total |
|------|-------|-------------|---------------------|--------------------|------------------|------------|------------------|-------------|--------------------|
| 2007 | ENG | 0091-05-053 | Cat 7: | \$144,000 | \$18,000 | \$0 | \$18,000 | \$0 | \$180,000 |
| 2015 | ENG | 0091-05-053 | Cat 7: | \$256,000 | \$32,000 | \$0 | \$32,000 | \$0 | \$320,000 |
| 2017 | CON | 0091-05-053 | Cat 5: | \$1,280,000 | \$160,000 | \$0 | \$160,000 | \$0 | \$1,600,000 |
| 2017 | CON | 0091-05-053 | Cat 7: | \$1,200,000 | \$150,000 | \$0 | \$150,000 | \$0 | \$1,500,000 |
| | | | Phase Subtotal: | \$2,480,000 | \$310,000 | \$0 | \$310,000 | \$0 | \$3,100,000 |
| | | | <u>Grand Total:</u> | <u>\$2,880,000</u> | <u>\$360,000</u> | <u>\$0</u> | <u>\$360,000</u> | <u>\$0</u> | <u>\$3,600,000</u> |

| FY | Phase | CSJ | Funding Source | Federal | State | Regional | Local | Local Cont. | Total |
|------|-------|-------------|----------------|------------------------|------------------|------------|------------------|-------------|--------------------|
| 2007 | ENG | 0091-05-053 | Cat 7: | \$144,000 | \$18,000 | \$0 | \$18,000 | \$0 | \$180,000 |
| 2017 | ENG | 0091-05-053 | Cat 7: | \$496,000 | \$62,000 | \$0 | \$62,000 | \$0 | \$620,000 |
| 2018 | CON | 0091-05-053 | Cat 5: | \$2,056,000 | \$257,000 | \$0 | \$257,000 | \$0 | \$2,570,000 |
| 2018 | CON | 0091-05-053 | Cat 7: | \$1,944,000 | \$243,000 | \$0 | \$243,000 | \$0 | \$2,430,000 |
| | | | Phase Subtota | al: \$4,000,000 | \$500,000 | \$0 | \$500,000 | \$0 | \$5,000,000 |
| | | | Grand Tota | al: <u>\$4,640,000</u> | <u>\$580,000</u> | <u>\$0</u> | <u>\$580,000</u> | <u>\$0</u> | <u>\$5,800,000</u> |

| TIP Code: 20113 | Facility: CS | Location/Limits From: | ON CORPORATE DRIVE; FM 544 | Modification #: 2017-0009 |
|------------------------|--------------------|--|--|------------------------------------|
| Impementing Agency: | LEWISVILLE | Location/Limits To: | JOSEY LANE | |
| County: DENTON | CSJ: 0918-4 | 6-240 | | |
| City: LEWISVILLE | Desc: | CONSTRUCT FOUR LANE DIVIDED ROADWAY SE | GMENT 6 | |
| | Request: | DECREASE ROW FUNDING; ADD UTILITIES FUND A DECREASE IN FUNDING ON TIP 20110/CSJ 091 | DING IN FY2016; INCREASE CONSTRUCTION FUNDING; INCREAS 8-46-241 | E IN RTR 121-DE1 FUNDING OFFSET BY |
| | Comment: | LOCAL MATCH TO REGIONAL RTR FUNDS WILL E | BE FULFILLED THROUGH RELATED PROJECT TIP 20110/CSJ 0918 | -46-270 |

CURRENTLY APPROVED:

| FY | Phase | CSJ | Funding Source | Federal | State | Regional | Local | Local Cont. | Total |
|------|-------|-------------|------------------------|-------------------|------------|---------------------|--------------------|-------------|---------------------|
| 2014 | ENG | 0918-46-240 | Cat 3 - RTR 121 - DE1: | \$0 | \$0 | \$855,762 | \$213,940 | \$0 | \$1,069,702 |
| 2015 | ROW | 0918-46-240 | Cat 3 - RTR 121 - DE1: | \$0 | \$0 | \$2,273,125 | \$568,281 | \$0 | \$2,841,406 |
| 2017 | CON | 0918-46-240 | Cat 3 - RTR 121 - DE1: | \$0 | \$0 | \$11,137,989 | \$2,784,497 | \$0 | \$13,922,486 |
| | | | Grand T | <u>fotal:</u> \$0 | <u>\$0</u> | <u>\$14,266,876</u> | <u>\$3,566,718</u> | <u>\$0</u> | <u>\$17,833,594</u> |

| FY | Phase | CSJ | Funding Source | Federal | State | Regional | Local | Local Cont. | Total |
|------|-------|-------------|------------------------|----------------|------------|---------------------|--------------------|-------------|---------------------|
| 2014 | ENG | 0918-46-240 | Cat 3 - RTR 121 - DE1: | \$0 | \$0 | \$855,762 | \$213,940 | \$0 | \$1,069,702 |
| 2015 | ROW | 0918-46-240 | Cat 3 - RTR 121 - DE1: | \$0 | \$0 | \$100,000 | \$0 | \$0 | \$100,000 |
| 2016 | UTIL | 0918-46-240 | Cat 3 - RTR 121 - DE1: | \$0 | \$0 | \$1,900,000 | \$0 | \$0 | \$1,900,000 |
| 2017 | CON | 0918-46-240 | Cat 3 - RTR 121 - DE1: | \$0 | \$0 | \$14,475,798 | \$3,352,778 | \$0 | \$17,828,576 |
| | | | Grand Tota | <u>al: \$0</u> | <u>\$0</u> | <u>\$17,331,560</u> | <u>\$3,566,718</u> | <u>\$0</u> | <u>\$20,898,278</u> |

| TIP Code: 20239 | Facility: CS | Location/Limits From: | BECKLEY & COLORADO SIDEWALK ENHANCEMENT PROJECT; BOUNDED BY COLORADO BLVD, GREENBRIAR ST, OAKENWALD ST TO THE NORTH, | Modification #: 2017-0011 |
|------------------------|-------------------|---|---|---------------------------|
| Impementing Agency: | DALLAS | Location/Limits To: | ZANG BLVD TO THE SOUTHEAST, BALLARD AVE AND BECKLEY AVE TO THE WEST | |
| County: DALLAS | CSJ: 0918- | -47-026 | | |
| City: DALLAS | Desc: | PEDESTRIAN AMENITIES, LANDSCAPING, AND TR | RANSIT CONNECTION | |
| | Request: | | WALK ENHANCEMENT PROJECT BOUNDED BY COLORADO BLVD TO O THE WEST; ADD PROJECT TO THE 2017-2020 TRANSPORTATION ENT PROGRAM (STIP) | |

CURRENTLY APPROVED:

| FY | Phase | CSJ | Funding Source | Federal | State | Regional | Local | Local Cont. | Total |
|-----------|--------|-------------|---|------------|------------|--------------------|------------------|-------------|--------------------|
| 2016 | CON | 0918-47-026 | Cat 3 - RTR 121 - East Sustainable Dev: | \$0 | \$0 | \$1,750,000 | \$437,500 | \$0 | \$2,187,500 |
| | | | <u>Grand Total:</u> | <u>\$0</u> | <u>\$0</u> | <u>\$1,750,000</u> | <u>\$437,500</u> | <u>\$0</u> | <u>\$2,187,500</u> |
| STTC APPR | ROVED: | | | | | | | | |
| FY | Phase | CSJ | Funding Source | Federal | State | Regional | Local | Local Cont. | Total |
| 2016 | CON | 0918-47-026 | Cat 3 - RTR 121 - East Sustainable Dev: | \$0 | \$0 | \$1,750,000 | \$437,500 | \$0 | \$2,187,500 |
| | | | Grand Total: | <u>\$0</u> | <u>\$0</u> | \$1,750,000 | \$437,500 | <u>\$0</u> | \$2,187,500 |

REVISION REQUESTED:

| FY | Phase | CSJ | Funding Source | Federal | State | Regional | Local | Local Cont. | Total |
|------|-------|-------------|---|------------|------------|--------------------|------------------|-------------|--------------------|
| 2017 | CON | 0918-47-026 | Cat 3 - RTR 121 - East Sustainable Dev: | \$0 | \$0 | \$1,750,000 | \$437,500 | \$0 | \$2,187,500 |
| | | | <u>Grand Total:</u> | <u>\$0</u> | <u>\$0</u> | <u>\$1,750,000</u> | <u>\$437,500</u> | <u>\$0</u> | <u>\$2,187,500</u> |

Revisions since STTC Meeting:

DELAYED CONSTRUCTION FROM FY2016 TO FY2017; REVISED REQUEST TO INCLUDE "ADD PROJECT TO THE 2017-2020 TRANSPORTATION IMPROVEMENT PROGRAM (STIP)"

| TIP Code: 54005 | Facility: FM 2478 | Location/Limits From: | US 380 | Modification #: 2017-0012 |
|------------------------|-------------------------|---------------------------------|---|----------------------------------|
| Impementing Agency: | MCKINNEY | Location/Limits To: | NORTH OF FM 1461 | |
| County: COLLIN | CSJ: 2351-01-017 | | | |
| City: MCKINNEY | Desc: WIDEN TWO | LANE RURAL HIGHWAY TO FOUR LA | ANE DIVIDED; REALIGN INTERSECTION AT FM 1461; SIX | LANE ULTIMATE |
| | Request: CHANGE LIM | ITS TO FM 2478 FROM US 380 TO F | M 1461; ADD ROW FUNDING IN FY2017; INCREASE ENGI | NEERING FUNDING IN FY2015 |

CURRENTLY APPROVED:

| FY | Phase | CSJ | Funding Source | Federal | State | Regional | Local | Local Cont. | Total |
|------|-------|-------------|-----------------------------|------------|------------|------------|------------|--------------------|--------------------|
| 2015 | ENG | 2351-01-017 | Cat 3 - Local Contribution: | \$0 | \$0 | \$0 | \$0 | \$2,725,748 | \$2,725,748 |
| | | | <u>Grand Total:</u> | <u>\$0</u> | <u>\$0</u> | <u>\$0</u> | <u>\$0</u> | <u>\$2,725,748</u> | <u>\$2,725,748</u> |

REVISION REQUESTED:

| FY | Phase | CSJ | Funding Source | Federal | State | Regional | Local | Local Cont. | Total |
|------|-------|-------------|-----------------------------|---------------------|--------------------|------------|--------------------|--------------------|---------------------|
| 2015 | ENG | 2351-01-017 | Cat 3 - Local Contribution: | \$0 | \$0 | \$0 | \$0 | \$3,750,000 | \$3,750,000 |
| 2017 | ROW | 2351-01-017 | S102: | \$10,400,000 | \$1,300,000 | \$0 | \$1,300,000 | \$0 | \$13,000,000 |
| | | | Grand Total: | <u>\$10,400,000</u> | <u>\$1,300,000</u> | <u>\$0</u> | <u>\$1,300,000</u> | <u>\$3,750,000</u> | <u>\$16,750,000</u> |

Revisions since STTC Meeting: REVISED REQUEST FROM "ADD ROW FUNDING IN FY2017; INCREASE ENGINEERING IN FY2015" TO "CHANGE LIMITS TO FM 2478 FROM US 380 TO FM 1461; ADD ROW FUNDING IN FY2017; INCREASE ENGINEERING FUNDING IN FY2015"

| TIP Code: 55171 | Facility: SH 12 | 21 Location/Limits | From: WEST OF HANDLEY-EDERVILLE ROAD | Modification #: 2017-0015 |
|------------------------|--------------------|------------------------------------|--|--------------------------------------|
| Impementing Agency: | TXDOT-FORT W | /ORTH Location/Limits | 5 To: IH 820 | |
| County: TARRANT | CSJ: 0363-0 |)3-054 | | |
| City: RICHLAND HILLS | Desc: | | FROM EASTBOUND SH 121 TO SOUTHBOUND IH 820 AND F SP LANES TO 6 GP LANES ON SH 121 FROM HANDLEY-EDER | |
| | Request: | ADD PROJECT TO APPENDIX D OF THE 2 | 2017-2020 TRANSPORTATION IMPROVEMENT PROGRAM (T | IP) AND THE STATEWIDE TRANSPORTATION |

IMPROVEMENT PROGRAM (STIP)

| FY | Phase | CSJ | Funding Source | Federal | State | Regional | Local | Local Cont. | Total |
|------|-------|-------------|-----------------------------|------------|------------|------------|------------|---------------------|---------------------|
| 2021 | CON | 0363-03-054 | Cat 3 - Local Contribution: | \$0 | \$0 | \$0 | \$0 | \$43,364,835 | \$43,364,835 |
| | | | <u>Grand Total:</u> | <u>\$0</u> | <u>\$0</u> | <u>\$0</u> | <u>\$0</u> | <u>\$43,364,835</u> | <u>\$43,364,835</u> |

| TIP Code: 55172 | Facility: SH 12 | 1 Location/Limits From: | DALLAS COUNTY LINE | Modification #: 2017-0016 |
|------------------------|--------------------|---|---|---------------------------|
| Impementing Agency: | TXDOT-FORT W | ORTH Location/Limits To: | SH 114 | |
| County: TARRANT | CSJ: 0364-0 | 1-147 | | |
| City: GRAPEVINE | Desc: | RECONSTRUCT IH 635 & FM 2499 INTERCHANG | ES | |
| | Request: | ADD PROJECT TO APPENDIX D OF THE 2017-202 IMPROVEMENT PROGRAM (STIP) | 20 TRANSPORTATION IMPROVEMENT PROGRAM (TIP) AND THE STA | TEWIDE TRANSPORTATION |

STTC APPROVED:

| FY | Phase | CSJ | Funding Source | Federal | State | Regional | Local | Local Cont. | Total |
|------------|------------|-------------|-----------------------------|------------|------------|------------|------------|----------------------|----------------------|
| 2021 | CON | 0364-01-147 | Cat 3 - Local Contribution: | \$0 | \$0 | \$0 | \$0 | \$320,000,000 | \$320,000,000 |
| | | | <u>Grand Total:</u> | <u>\$0</u> | <u>\$0</u> | <u>\$0</u> | <u>\$(</u> | \$320,000,000 | <u>\$320,000,000</u> |
| REVISION I | REQUESTED: | | | | | | | | |
| FY | Phase | CSJ | Funding Source | Federal | State | Regional | Local | Local Cont. | Total |
| 2021 | CON | 0364-01-147 | Cat 3 - Local Contribution: | \$0 | \$0 | \$0 | \$(| \$480,000,000 | \$480,000,000 |
| | | | Grand Total: | <u>\$0</u> | <u>\$0</u> | <u>\$0</u> | <u>\$(</u> | <u>\$480,000,000</u> | <u>\$480,000,000</u> |

Revisions since STTC Meeting: INCREASED LOCAL CONTRIBUTION FOR CONSTRUCTION FUNDING FROM \$320,000,000 TOTAL TO \$480,000,000 TOTAL IN FY2021

| TIP Code: 55173 | Facility: SH 19 | 9 Location/Limits From: | SOUTH END OF LAKE WORTH BRIDGE | Modification #: 2017-0017 |
|------------------------|--------------------|---|--|---------------------------|
| Impementing Agency: | TXDOT-FORT W | ORTH Location/Limits To: | AZLE AVE | |
| County: TARRANT | CSJ: 0171-0 | 5-097 | | |
| City: LAKE WORTH | Desc: | WIDEN ROADWAY FROM 4 LANES TO 6 LANES, A | ND RECONSTRUCT 4 LANE TO 6 LANE FRONTAGE ROADS | |
| | Request: | ADD PROJECT TO APPENDIX D OF THE 2017-202 IMPROVEMENT PROGRAM (STIP) | 0 TRANSPORTATION IMPROVEMENT PROGRAM (TIP) AND THE STA | TEWIDE TRANSPORTATION |

STTC APPROVED:

| FY | Phase | CSJ | Funding Source | Federal | State | Regional | Local | Local Cont. | Total |
|------------|------------|-------------|-----------------------------|------------|------------|------------|------------|---------------------|---------------------|
| 2021 | CON | 0171-05-097 | Cat 3 - Local Contribution: | \$0 | \$0 | \$0 | \$0 | \$20,000,000 | \$20,000,000 |
| | | | Grand Total: | <u>\$0</u> | <u>\$0</u> | <u>\$0</u> | <u>\$0</u> | <u>\$20,000,000</u> | <u>\$20,000,000</u> |
| REVISION I | REQUESTED: | | | | | | | | |
| FY | Phase | CSJ | Funding Source | Federal | State | Regional | Local | Local Cont. | Total |
| 2021 | CON | 0171-05-097 | Cat 3 - Local Contribution: | \$0 | \$0 | \$0 | \$0 | \$29,700,000 | \$29,700,000 |
| | | | Grand Total: | <u>\$0</u> | <u>\$0</u> | <u>\$0</u> | <u>\$0</u> | <u>\$29,700,000</u> | <u>\$29,700,000</u> |

Revisions since STTC Meeting: REVISED DESCRIPTION FROM "WIDEN ROADWAY FROM 4 LANES TO 8 LANES, AND RECONSTRUCT 4 LANE TO 4 LANE FRONTAGE ROADS" TO "WIDEN ROADWAY FROM 4 LANES TO 6 LANES, AND RECONSTRUCT 4 LANE TO 6 LANE FRONTAGE ROADS"; INCREASE FUNDING TO \$29,700,000 LOCAL CONTRIBUTION

| TIP Code: 11754.2 | Facility: IH 20 | Location/Limits From: | ON IH 20 FRONTAGE ROADS FROM CENTERPOINT ROAD | Modification #: 2017-0024 |
|--------------------------|--------------------|--|---|--------------------------------|
| Impementing Agency: | TXDOT-FORT W | VORTH Location/Limits To: | LAKESHORE DRIVE | |
| County: PARKER | CSJ: 0314-0 | 07-046 | | |
| City: HUDSON OAKS | Desc: | CONSTRUCT NEW EASTBOUND 2/3 LANE FRON LANE FRONTAGE ROAD WEST OF LAKESHORE E | TAGE ROAD AND RECONSTRUCT EXISTING 2 LANE PORTION OF E DRIVE (PHASE 1B OF 3) | EASTBOUND FRONTAGE ROAD TO 2/3 |
| | Request: | DELAY CONSTRUCTION FUNDING TO FY2017 A (TIP) AND THE STATEWIDE TRANSPORTATION | ND INCREASE FUNDING; ADD PROJECT TO THE 2017-2020 TRAN: IMPROVEMENT PROGRAM (STIP) | SPORTATION IMPROVEMENT PROGRAM |

CURRENTLY APPROVED:

| FY | Phase | CSJ | Funding Source | Federal | State | Regional | Local | Local Cont. | Total |
|------|-------|-------------|-----------------------------|-----------------|---------------------|------------|------------|------------------|---------------------|
| 2015 | ENG | 0314-07-046 | Cat 3 - Local Contribution: | \$0 | \$0 | \$0 | \$0 | \$720,000 | \$720,000 |
| 2015 | ROW | 0314-07-046 | Cat 3 - Local Contribution: | \$0 | \$0 | \$0 | \$0 | \$190,000 | \$190,000 |
| 2015 | UTIL | 0314-07-046 | S102: | \$90,000 | \$10,000 | \$0 | \$0 | \$0 | \$100,000 |
| 2016 | CON | 0314-07-046 | Cat 1 - Prop 1: | \$0 | \$3,280,498 | \$0 | \$0 | \$0 | \$3,280,498 |
| 2016 | CON | 0314-07-046 | Cat 11 - Prop 1: | \$0 | \$2,370,000 | \$0 | \$0 | \$0 | \$2,370,000 |
| 2016 | CON | 0314-07-046 | Cat 2M - Prop 1: | \$0 | \$3,500,000 | \$0 | \$0 | \$0 | \$3,500,000 |
| 2016 | CON | 0314-07-046 | Cat 4 - Prop 1: | \$0 | \$2,500,000 | \$0 | \$0 | \$0 | \$2,500,000 |
| | | | Phase Subtotal: | \$0 | \$11,650,498 | \$0 | \$0 | \$0 | \$11,650,498 |
| | | | <u>Grand Total:</u> | <u>\$90,000</u> | <u>\$11,660,498</u> | <u>\$0</u> | <u>\$0</u> | <u>\$910,000</u> | <u>\$12,660,498</u> |

| FY | Phase | CSJ | Funding Source | Federal | State | Regional | Local | Local Cont. | Total |
|------|-------|-------------|-----------------------------|-----------|---------------------|------------|------------|------------------|---------------------|
| 2015 | ENG | 0314-07-046 | Cat 3 - Local Contribution: | \$0 | \$0 | \$0 | \$0 | \$720,000 | \$720,000 |
| 2015 | ROW | 0314-07-046 | Cat 3 - Local Contribution: | \$0 | \$0 | \$0 | \$0 | \$190,000 | \$190,000 |
| 2015 | UTIL | 0314-07-046 | S102: | \$90,000 | \$10,000 | \$0 | \$0 | \$0 | \$100,000 |
| 2017 | CON | 0314-07-046 | Cat 1 - Prop 1: | \$0 | \$3,280,498 | \$0 | \$0 | \$0 | \$3,280,498 |
| 2017 | CON | 0314-07-046 | Cat 1: | \$800,000 | \$200,000 | \$0 | \$0 | \$0 | \$1,000,000 |
| 2017 | CON | 0314-07-046 | Cat 11 - Prop 1: | \$0 | \$2,370,000 | \$0 | \$0 | \$0 | \$2,370,000 |
| 2017 | CON | 0314-07-046 | Cat 2M - Prop 1: | \$0 | \$3,500,000 | \$0 | \$0 | \$0 | \$3,500,000 |
| 2017 | CON | 0314-07-046 | Cat 4 - Prop 1: | \$0 | \$2,500,000 | \$0 | \$0 | \$0 | \$2,500,000 |
| | | | Phase Subtotal: | \$800,000 | \$11,850,498 | \$0 | \$0 | \$0 | \$12,650,498 |
| | | | <u>Grand Total:</u> | \$890,000 | <u>\$11,860,498</u> | <u>\$0</u> | <u>\$0</u> | <u>\$910,000</u> | <u>\$13,660,498</u> |

| TIP Code: 55114 | Facility: BU 28 | 7P Location/Limits From: | AT W. BAILEY BOSWELL RD. |
|------------------------|--------------------|--|--------------------------|
| Impementing Agency: | TXDOT-FORT W | ORTH | |
| County: TARRANT | CSJ: 0013-1 | 0-082 | |
| City: SAGINAW | Desc: | CONSTRUCT NEW 0 TO 4 LANE OVERPASS BRIDO | θE |
| | Request: | CANCEL PROJECT-DUPLICATE PROJECT | |

CURRENTLY APPROVED:

| FY | Phase | CSJ | Funding Source | Federal | State | Regional | Local | Local Cont. | Total |
|------|-------|-------------|-----------------------------|------------|------------|------------|------------|---------------------|---------------------|
| 2017 | ENV | 0013-10-082 | Cat 3 - Local Contribution: | \$0 | \$0 | \$0 | \$0 | \$11,000 | \$11,000 |
| 2017 | ENG | 0013-10-082 | Cat 3 - Local Contribution: | \$0 | \$0 | \$0 | \$0 | \$548,000 | \$548,000 |
| 2018 | CON | 0013-10-082 | Cat 3 - Local Contribution: | \$0 | \$0 | \$0 | \$0 | \$11,000,000 | \$11,000,000 |
| | | | <u>Grand Total:</u> | <u>\$0</u> | <u>\$0</u> | <u>\$0</u> | <u>\$0</u> | <u>\$11,559,000</u> | <u>\$11,559,000</u> |

REVISION REQUESTED:

| FY | Phase | CSJ | Funding Source | Federal | State | Regional | Local | Local Cont. | Total |
|------|-------|-------------|-----------------------------|------------|------------|------------|------------|-------------|------------|
| 2017 | ENV | 0013-10-082 | Cat 3 - Local Contribution: | \$0 | \$0 | \$0 | \$0 | \$0 | \$0 |
| 2017 | ENG | 0013-10-082 | Cat 3 - Local Contribution: | \$0 | \$0 | \$0 | \$0 | \$0 | \$0 |
| 2018 | CON | 0013-10-082 | Cat 3 - Local Contribution: | \$0 | \$0 | \$0 | \$0 | \$0 | \$0 |
| | | | <u>Grand Total:</u> | <u>\$0</u> | <u>\$0</u> | <u>\$0</u> | <u>\$0</u> | <u>\$0</u> | <u>\$0</u> |

Revisions since STTC Meeting:

| TIP Code: 55175 | Facility: SH 36 | 50 Location/Limits From: | NORTH OF E RANDOL MILL RD | Modification #: 2017-0026 |
|------------------------|---------------------|--|--|---------------------------|
| Impementing Agency: | TXDOT-FORT W | /ORTH Location/Limits To: | SOUTH OF E RANDOL MILL RD | |
| County: TARRANT | CSJ: 2266-02 | 02-148 | | |
| City: ARLINGTON | Desc: | WIDEN 6 TO 8 LANES AND RECONSTRUCT RAILR | OAD THROUGH GIRDER BRIDGE | |
| | Request: | ADD PROJECT TO APPENDIX D OF THE 2017-2020 IMPROVEMENT PROGRAM (STIP) | D TRANSPORTATION IMPROVEMENT PROGRAM (TIP) AND THE STA | TEWIDE TRANSPORTATION |

REVISION REQUESTED:

| FY | Phase | CSJ | Funding Source | Federal | State | Regional | Local | Local Cont. | Total |
|------|-------|-------------|-----------------------------|------------|------------|------------|------------|---------------------|---------------------|
| 2021 | CON | 2266-02-148 | Cat 3 - Local Contribution: | \$0 | \$0 | \$0 | \$0 | \$43,572,000 | \$43,572,000 |
| | | | <u>Grand Total:</u> | <u>\$0</u> | <u>\$0</u> | <u>\$0</u> | <u>\$0</u> | <u>\$43,572,000</u> | <u>\$43,572,000</u> |

Modification #: 2017-0025

| TIP Code: 20230 | Facility: VA | Location/Limits From: | HISTORIC FLOUR MILL CATALYST TOD PROJECT, ON LOUISIANA FROM SH 5 (MCDONALD) APP. 520 FT E. OF MURRAY | Modification #: 2017-0029 |
|------------------------|--------------------|---|--|----------------------------------|
| Impementing Agency: | MCKINNEY | Location/Limits To: | ON THROCKMORTON FROM LOUISIANA TO VIRGINIA, ON VIRGINIA FROM THROCKMORTON TO MAIN, & ON GREENVILLE FROM DUNGAN TO MURRAY | |
| County: COLLIN | CSJ: 0918-2 | 4-181 | | |
| City: MCKINNEY | Desc: | PEDESTRIAN AMENITIES, INTERSECTION IMPRO THROCKMORTON ST TO RETROFIT TWO-WAY T | VEMENTS, BIKE CONNECTION, AND STREET IMPROVEMENTS C RAVEL LANES AND PARKING LANES | DN LOUISIANA ST FROM SH 5 TO |
| | _ | | | |

Request: CANCEL PROJECT PER CORRESPONDENCE FROM CITY

CURRENTLY APPROVED:

| FY | Phase | CSJ | Funding Source | Federal | State | Regional | Local | Local Cont. | Total |
|------|-----------|-------------|---|------------|------------|--------------------|------------------|-------------|--------------------|
| 2011 | ENG | 0918-24-181 | Cat 3 - RTR 121 - East Sustainable Dev: | \$0 | \$0 | \$174,400 | \$43,600 | \$0 | \$218,000 |
| 2013 | ROW | 0918-24-181 | Cat 3 - RTR 121 - East Sustainable Dev: | \$0 | \$0 | \$24,000 | \$6,000 | \$0 | \$30,000 |
| 2017 | CON | 0918-24-181 | Cat 3 - RTR 121 - East Sustainable Dev: | \$0 | \$0 | \$1,561,600 | \$390,400 | \$0 | \$1,952,000 |
| | | | Grand Total: | <u>\$0</u> | <u>\$0</u> | <u>\$1,760,000</u> | <u>\$440,000</u> | <u>\$0</u> | <u>\$2,200,000</u> |
| | DEQUESTED | | | | | | | | |

| FY | Phase | CSJ | Funding Source | Federal | State | Regional | Local | Local Cont. | Total |
|------|-------|-------------|---|------------|------------|------------|------------|-------------|------------|
| 2011 | ENG | 0918-24-181 | Cat 3 - RTR 121 - East Sustainable Dev: | \$0 | \$0 | \$0 | \$0 | \$0 | \$0 |
| 2013 | ROW | 0918-24-181 | Cat 3 - RTR 121 - East Sustainable Dev: | \$0 | \$0 | \$0 | \$0 | \$0 | \$0 |
| 2017 | CON | 0918-24-181 | Cat 3 - RTR 121 - East Sustainable Dev: | \$0 | \$0 | \$0 | \$0 | \$0 | \$0 |
| | | | Grand Total: | <u>\$0</u> | <u>\$0</u> | <u>\$0</u> | <u>\$0</u> | <u>\$0</u> | <u>\$0</u> |

| TIP Code: 84144 | Facility: TRE | Location/Limits From: | DALWORTH JUNCTION EAST OF IH 35W | Modification #: 2017-0034 |
|------------------------|--------------------|--|--|----------------------------------|
| Impementing Agency: | FWTA | Location/Limits To: | EAST OF SYLVANIA AVENUE SOUTH OF EXISTING TRACK | |
| County: TARRANT | CSJ: 0902-9 | 90-943 | | |
| City: FORT WORTH | Desc: | CONSTRUCT A SECOND TRACK AND REHABILITA | TE EXISTING TRACK AND BRIDGES; INCLUDES 4 BRIDGES | |
| | Request: | ADD PROJECT TO THE 2017-2020 TRANSPORTAT (STIP) | ION IMPROVEMENT PROGRAM (TIP) AND THE STATEWIDE TRANSP | ORTATION IMPROVEMENT PROGRAM |

REVISION REQUESTED:

| FY | Phase | CSJ | Funding Source | Federal | State | Regional | Local | Local Cont. | Total |
|------|--------|-------------|-----------------------------|------------|------------|------------|------------|---------------------|---------------------|
| 2016 | ENV | 0902-90-943 | Cat 3 - Local Contribution: | \$0 | \$0 | \$0 | \$0 | \$820,000 | \$820,000 |
| 2017 | ENG | 0902-90-943 | Cat 3 - Local Contribution: | \$0 | \$0 | \$0 | \$0 | \$2,200,000 | \$2,200,000 |
| 2018 | CON | 0902-90-943 | Cat 3 - Local Contribution: | \$0 | \$0 | \$0 | \$0 | \$28,000,000 | \$28,000,000 |
| 2018 | CONENG | 0902-90-943 | Cat 3 - Local Contribution: | \$0 | \$0 | \$0 | \$0 | \$2,300,000 | \$2,300,000 |
| | | | <u>Grand Total:</u> | <u>\$0</u> | <u>\$0</u> | <u>\$0</u> | <u>\$0</u> | <u>\$33,320,000</u> | <u>\$33,320,000</u> |

| TIP Code: 55176 | Facility: SH 19 | 9 Location/Limits From: | SOUTH OF FM 1886 | Modification #: 2017 | 7-0037 |
|------------------------|--------------------|---|--|-----------------------|------------|
| Impementing Agency: | TXDOT-FORT W | ORTH Location/Limits To: | SOUTH END OF LAKE WORTH BRIDGE | | |
| County: TARRANT | CSJ: 0171-0 | 4-050 | | | |
| City: LAKE WORTH | Desc: | WIDEN 4 LANE TO 6 LANE FREEWAY, RECONSTR SYSTEM | UCT 4 LANE TO 6 LANE FRONTAGE ROADS, CONSTRUCT BRIDGES (| OVER LAKE WORTH & TRA | AFFIC MGMT |
| | Request: | ADD PROJECT TO APPENDIX D OF THE 2017-202 IMPROVEMENT PROGRAM (STIP) | 0 TRANSPORTATION IMPROVEMENT PROGRAM (TIP) AND THE STA | TEWIDE TRANSPORTATIO | NC |

STTC APPROVED:

| FY | Phase | CSJ | Funding Source | Federal | State | Regional | Local | Local Cont. | Total |
|------|-------|-------------|-----------------------------|------------|------------|------------|------------|---------------------|---------------------|
| 2021 | CON | 0171-04-050 | Cat 3 - Local Contribution: | \$0 | \$0 | \$0 | \$0 | \$40,000,000 | \$40,000,000 |
| | | | <u>Grand Total:</u> | <u>\$0</u> | <u>\$0</u> | <u>\$0</u> | <u>\$0</u> | <u>\$40,000,000</u> | <u>\$40,000,000</u> |

REVISION REQUESTED:

| FY | Phase | CSJ | Funding Source | Federal | State | Regional | Local | Local Cont. | Total |
|------|-------|-------------|-----------------------------|------------|------------|------------|------------|---------------------|---------------------|
| 2021 | CON | 0171-04-050 | Cat 3 - Local Contribution: | \$0 | \$0 | \$0 | \$0 | \$85,300,000 | \$85,300,000 |
| | | | <u>Grand Total:</u> | <u>\$0</u> | <u>\$0</u> | <u>\$0</u> | <u>\$0</u> | <u>\$85,300,000</u> | <u>\$85,300,000</u> |

Revisions since STTC Meeting:

eting: REVISED DESCRIPTION FROM "WIDEN 4 LANE TO 8 LANE FREEWAY, RECONSTRUCT 4 LANE TO 4 LANE FRONTAGE ROADS, CONSTRUCT BRIDGES OVER LAKE WORTH & TRAFFIC MGMT SYSTEM" TO "WIDEN 4 LANE TO 6 LANE FREEWAY, RECONSTRUCT 4 LANE TO 6 LANE FRONTAGE ROADS, CONSTRUCT BRIDGES OVER LAKE WORTH & TRAFFIC MGMT SYSTEM"; INCREASED FUNDING TO \$85,300,000 LOCAL CONTRIBUTION

| TIP Code: 25027 | Facility: VARIO | US Location/Limits From: | SIGNAL COMMUNICATION | Modification #: 2017-0039 |
|------------------------|---------------------|--|--|------------------------------|
| Impementing Agency: | FORT WORTH | Location/Limits To: | AT 33 LOCATIONS CITYWIDE | |
| County: TARRANT | CSJ: 0902-90 | 0-945 | | |
| City: FORT WORTH | Desc: | INSTALL COMMUNICATION EQUIPMENT AT 33 LC | DCATIONS | |
| | Request: | ADD PROJECT TO THE 2017-2020 TRANSPORTAT (STIP) | ION IMPROVEMENT PROGRAM (TIP) AND THE STATEWIDE TRANSP | ORTATION IMPROVEMENT PROGRAM |

| FY | Phase | CSJ | Funding Source | Federal | State | Regional | Local | Local Cont. | Total |
|------|-------|-------------|----------------|-----------------|------------|------------|-----------------|-------------|------------------|
| 2017 | ENV | 0902-90-945 | Cat 5: | \$800 | \$0 | \$0 | \$200 | \$0 | \$1,000 |
| 2017 | ENG | 0902-90-945 | Cat 5: | \$9,600 | \$0 | \$0 | \$2,400 | \$0 | \$12,000 |
| 2017 | IMP | 0902-90-945 | Cat 5: | \$106,400 | \$0 | \$0 | \$26,600 | \$0 | \$133,000 |
| | | | Grand Te | otal: \$116,800 | <u>\$0</u> | <u>\$0</u> | <u>\$29,200</u> | <u>\$0</u> | <u>\$146,000</u> |

| TIP Code: 11979.6 | Facility: VA | Location/Limits From: | ALTERNATIVE FUEL VEHICLE (AFV) DEPLOYMENT INITIATIVES | Modification #: 2017-0041 |
|--------------------------|--------------------|--|---|-----------------------------------|
| Impementing Agency: | NCTCOG | Location/Limits To: | INCLUDING INCENTIVES TO INCREASE THE USE OF ALTERNATIVE FUEL AND ADVANCED TECHNOLOGY VEHICLES | |
| County: VARIOUS | CSJ: 0918-0 | 00-256 | | |
| City: VARIOUS | Desc: | BY ENGAGING RENTAL CAR AGENCIES, HOTELS, OTHER INDUSTRY PARTNERS TO MAKE AFV AVAIL | DEALERSHIP-BASED COLLISION CENTERS THAT PROVIDE LOANER LABLE FOR RENT/SHARE OR LOAN | R VEHICLES, LEASING COMPANIES AND |
| | Request: | | SED ADOPTION OF ALTERNATIVE FUEL AND ADVANCED TECHNOL IND-THE-WHEEL EXPERIENCES FOR BOTH FLEETS AND CONSUME IDE BEFORE AND AFTER ANALYSES | |
| | Comment: | | REDITS (CAT 3 - TDC [MPO]) UTILIZED IN LIEU OF A LOCAL MATC BE CALCULATED BASED ON EMISSION RATES OF AFVS IN OPERAT | |

CURRENTLY APPROVED:

| FY | Phase | CSJ | Funding Source | Federal | State | Regional | Local | Local Cont. | Total |
|------|-------|-------------|---------------------|------------------|------------|------------|------------|-------------|------------------|
| 2016 | IMP | 0918-00-256 | Cat 3 - TDC (MPO): | \$0 | \$0 | \$100,000 | \$0 | \$0 | \$0 |
| 2016 | IMP | 0918-00-256 | Cat 5: | \$500,000 | \$0 | \$0 | \$0 | \$0 | \$500,000 |
| | | | Phase Subtotal: | \$500,000 | \$0 | \$100,000 | \$0 | \$0 | \$500,000 |
| | | | <u>Grand Total:</u> | <u>\$500,000</u> | <u>\$0</u> | <u>\$0</u> | <u>\$0</u> | <u>\$0</u> | <u>\$500,000</u> |

REVISION REQUESTED:

| FY | Phase | CSJ | Funding Source | Federal | State | Regional | Local | Local Cont. | Total |
|------|-------|-------------|--------------------|------------------|------------|------------|------------|-------------|------------------|
| 2016 | IMP | 0918-00-256 | Cat 3 - TDC (MPO): | \$0 | \$0 | \$100,000 | \$0 | \$0 | \$0 |
| 2016 | IMP | 0918-00-256 | Cat 5: | \$500,000 | \$0 | \$0 | \$0 | \$0 | \$500,000 |
| | | | Phase Subtotal: | \$500,000 | \$0 | \$100,000 | \$0 | \$0 | \$500,000 |
| | | | Grand Total: | <u>\$500,000</u> | <u>\$0</u> | <u>\$0</u> | <u>\$0</u> | <u>\$0</u> | <u>\$500,000</u> |

Revisions since STTC Meeting: CLARIFIED REQUEST TO INCLUDE "LIMITS TO"

| TIP Code: 11979.5 | Facility: VA | Location/Limits From: | HDDV WEIGH IN-MOTION PILOT | Modification #: 2017-0043 |
|--------------------------|--------------------|---|--|---------------------------------|
| Impementing Agency: | NCTCOG | | | |
| County: VARIOUS | CSJ: 0918-0 | 00-255 | | |
| City: VARIOUS | Desc: | TO REDUCE EMISSIONS BY USING TECHNOLOGY COORDINATE WITH OTHER AREAS AS APPROPRI | TO DETERMINE HDDV COMPLIANCE GIVING TRUCKS ABILITY TO ATE AND INCLUDE BEFORE/AFTER STUDIES | BYPASS WEIGH STATIONS; WILL |
| | Request: | COMPLIANCE BY IDENTIFYING AND ASSESSING | OT TO REDUCE EMISSIONS BY USING TECHNOLOGY TO DETERMIN ASSOCIATED EMISSIONS, WHICH MAY IMPACT FUTURE MODEL DE PRIATE AND INCLUDE BEFORE/AFTER STUDIES; DELAY IMPLEMENT | VELOPMENT; WILL COORDINATE WITH |
| | Comment: | 100,000 OF TRANSPORTATION DEVELOPMENT C IN FUNDING TOTAL | REDITS (CAT 3 - TDC [MPO]) CREDITS UTILIZED IN LIEU OF A LOC | AL MATCH AND ARE NOT CALCULATED |

CURRENTLY APPROVED:

| FY | Phase | CSJ | Funding Source | Federal | State | Regional | Local | Local Cont. | Total |
|------|-------|-------------|--------------------|------------------|------------|------------|------------|-------------|------------------|
| 2016 | IMP | 0918-00-255 | Cat 3 - TDC (MPO): | \$0 | \$0 | \$100,000 | \$0 | \$0 | \$0 |
| 2016 | IMP | 0918-00-255 | Cat 5: | \$500,000 | \$0 | \$0 | \$0 | \$0 | \$500,000 |
| | | | Phase Subtotal: | \$500,000 | \$0 | \$100,000 | \$0 | \$0 | \$500,000 |
| | | | Grand Total: | <u>\$500,000</u> | <u>\$0</u> | <u>\$0</u> | <u>\$0</u> | <u>\$0</u> | <u>\$500,000</u> |

REVISION REQUESTED:

| FY | Phase | CSJ | Funding Source | Federal | State | Regional | Local | Local Cont. | Total |
|------|-------|-------------|---------------------|------------------|------------|------------|------------|-------------|------------------|
| 2017 | IMP | 0918-00-255 | Cat 3 - TDC (MPO): | \$0 | \$0 | \$100,000 | \$0 | \$0 | \$0 |
| 2017 | IMP | 0918-00-255 | Cat 5: | \$500,000 | \$0 | \$0 | \$0 | \$0 | \$500,000 |
| | | | Phase Subtotal: | \$500,000 | \$0 | \$100,000 | \$0 | \$0 | \$500,000 |
| | | | <u>Grand Total:</u> | <u>\$500,000</u> | <u>\$0</u> | <u>\$0</u> | <u>\$0</u> | <u>\$0</u> | <u>\$500,000</u> |

| TIP Code: 11667 | Facility: VARIO | OUS Location/Limits From: | TECHNICAL ASSISTANCE & PROFESSIONAL SERVICES FOR TRANSIT PROGRAMS | Modification #: 2017-0044 |
|------------------------|-----------------|---|--|----------------------------------|
| Impementing Agency: | NCTCOG | | | |
| County: VARIOUS | CSJ: N/A | | | |
| City: OTHER | Desc: | ASSIST WITH TRIENNIAL REVIEW, IMPLEMENTAT AND TECHNICAL ASSISTANCE FOR TRANSIT PRO | FION OF FIXING AMERICA'S SURFACE TRANSPORTATION (FAST) A GRAMS | CT, TRANSIT FUNDING, OPERATIONS, |
| | Request: | ADD PROJECT TO THE 2017-2020 TRANSPORTAT | ION IMPROVEMENT PROGRAM (TIP) | |

| FY | Phase | CSJ | Funding Source | Federal | State | Regional | Local | Local Cont. | Total |
|------|-------|-----|---------------------|------------|------------|-----------------|------------|-------------|-----------------|
| 2017 | IMP | N/A | Cat 3 - RTC/Local: | \$0 | \$0 | \$60,000 | \$0 | \$0 | \$60,000 |
| | | | <u>Grand Total:</u> | <u>\$0</u> | <u>\$0</u> | <u>\$60,000</u> | <u>\$0</u> | <u>\$0</u> | <u>\$60,000</u> |

| TIP Code: 54062 | Facility: IH 82 | 20 Location/Limits From: | NORTH OF SH 121 | Modification #: | 2017-0045 |
|------------------------|--------------------|---|--|---------------------|---------------|
| Impementing Agency: | TXDOT-FORT W | VORTH Location/Limits To: | RANDOL MILL ROAD | | |
| County: TARRANT | CSJ: 0008-1 | 13-221 | | | |
| City: FORT WORTH | Desc: | WIDEN 4 TO 6 MAIN LANES, REPLACE TRINITY R CONNECTORS, AND ADD NORTHBOUND IH 820 T | IVER BRIDGES, RE-BEAM IH 820 BRIDGES, ADD EASTBOUND SH 12 TO WESTBOUND SH 121 DIRECT CONNECTORS | 21 TO SOUTHBOUND | IH 820 DIRECT |
| | Request: | AUXILIARY FROM RANDOL MILL RD TO TRINITY | INTERCHANGE TO RANDOL MILL ROAD; REVISE SCOPE TO RECON BLVD, REPLACE TRINITY RIVER RELIEF STRUCTURE, & CONSTRUC CHANGE WITH SH 121/SH 183, WIDEN TO 9 TO 11 LANES & 4/6 LA 17 | T IH 820/SH 121 DIR | RECT |
| | . . | | | | |

Comment: CAT 11 AND CAT 12 ARE CONGESTION RELIEF PROGRAM FUNDING

CURRENTLY APPROVED:

| FY | Phase | CSJ | Funding Source | Federal | State | Regional | Local | Local Cont. | Total |
|------|-------|-------------|-----------------|----------------------|---------------------|------------|------------|-------------|----------------------|
| 2016 | ENV | 0008-13-221 | SBPE: | \$80,000 | \$20,000 | \$0 | \$0 | \$0 | \$100,000 |
| 2016 | ENG | 0008-13-221 | SBPE: | \$400,000 | \$100,000 | \$0 | \$0 | \$0 | \$500,000 |
| 2017 | CON | 0008-13-221 | Cat 11: | \$41,670,000 | \$4,630,000 | \$0 | \$0 | \$0 | \$46,300,000 |
| 2017 | CON | 0008-13-221 | Cat 12: | \$72,000,000 | \$18,000,000 | \$0 | \$0 | \$0 | \$90,000,000 |
| 2017 | CON | 0008-13-221 | Cat 6: | \$0 | \$11,500,000 | \$0 | \$0 | \$0 | \$11,500,000 |
| | | | Phase Subtotal: | \$113,670,000 | \$34,130,000 | \$0 | \$0 | \$0 | \$147,800,000 |
| | | | Grand Total: | <u>\$114,150,000</u> | <u>\$34,250,000</u> | <u>\$0</u> | <u>\$0</u> | <u>\$0</u> | <u>\$148,400,000</u> |

STTC APPROVED:

| FY | Phase | CSJ | Funding Source | Federal | State | Regional | Local | Local Cont. | Total |
|------|-------|-------------|----------------|-------------------------|---------------------|------------|------------|-------------|----------------------|
| 2016 | ENV | 0008-13-221 | SBPE: | \$80,000 | \$20,000 | \$0 | \$0 | \$0 | \$100,000 |
| 2016 | ENG | 0008-13-221 | SBPE: | \$400,000 | \$100,000 | \$0 | \$0 | \$0 | \$500,000 |
| 2017 | CON | 0008-13-221 | Cat 11: | \$41,670,000 | \$4,630,000 | \$0 | \$0 | \$0 | \$46,300,000 |
| 2017 | CON | 0008-13-221 | Cat 12: | \$97,760,000 | \$24,440,000 | \$0 | \$0 | \$0 | \$122,200,000 |
| 2017 | CON | 0008-13-221 | Cat 6: | \$9,200,000 | \$2,300,000 | \$0 | \$0 | \$0 | \$11,500,000 |
| | | | Phase Subtota | l: \$148,630,000 | \$31,370,000 | \$0 | \$0 | \$0 | \$180,000,000 |
| | | | Grand Tota | l: <u>\$149,110,000</u> | <u>\$31,490,000</u> | <u>\$0</u> | <u>\$0</u> | <u>\$0</u> | <u>\$180,600,000</u> |

REVISION REQUESTED:

| FY | Phase | CSJ | Funding Sou | irce | Federal | State | Regional | Local | Local Cont. | Total |
|------|--------|-------------|-------------|---------------------|----------------------|---------------------|------------|------------|-------------|----------------------|
| 2016 | ENV | 0008-13-221 | SBPE: | | \$80,000 | \$20,000 | \$0 | \$0 | \$0 | \$100,000 |
| 2016 | ENG | 0008-13-221 | SBPE: | | \$400,000 | \$100,000 | \$0 | \$0 | \$0 | \$500,000 |
| 2017 | CON | 0008-13-221 | Cat 11: | | \$37,170,000 | \$4,130,000 | \$0 | \$0 | \$0 | \$41,300,000 |
| 2017 | CON | 0008-13-221 | Cat 12: | | \$97,760,000 | \$24,440,000 | \$0 | \$0 | \$0 | \$122,200,000 |
| 2017 | CON | 0008-13-221 | Cat 6: | | \$9,200,000 | \$2,300,000 | \$0 | \$0 | \$0 | \$11,500,000 |
| | | | | Phase Subtotal: | \$144,130,000 | \$30,870,000 | \$0 | \$0 | \$0 | \$175,000,000 |
| 2017 | CONENG | 0008-13-221 | Cat 11: | | \$4,500,000 | \$500,000 | \$0 | \$0 | \$0 | \$5,000,000 |
| | | | | <u>Grand Total:</u> | <u>\$149,110,000</u> | <u>\$31,490,000</u> | <u>\$0</u> | <u>\$0</u> | <u>\$0</u> | <u>\$180,600,000</u> |

Revisions since STTC Meeting: DECREASED CAT 11 CONSTRUCTION FUNDING TO \$41,300,000 TOTAL IN FY2017; ADDED \$5,000,000 TOTAL OF CAT 11 CONSTRUCTION ENGINEERING FUNDING IN FY2017; REVISED REQUESTED SCOPE CHANGE FROM "RECONSTRUCT TO 4 TO 6 LANE PLUS AUXILIARY FROM RANDOL MILL RD TO TRINITY BLVD, REPLACE TRINITY RIVER RELIEF STRUCTURE, & CONSTRUCT IH 820/SH 121 DIRECT CONNECTORS FROM TRINITY BLVD TO N INTERCHANGE WITH SH 121/SH 183, WIDEN TO 9 TO 11 LANES & 2/3 LANE DISCONTINUOUS FRONTAGE RD TO 1/3 LANES NB CONTINUOUS FRONTAGE RD"TO "RECONST FROM 4 TO 6 LN PLUS AUX FROM RANDOL MILL RD TO TRINITY BLVD, REPLACE TRINITY RIVER RELIEF STRUCTURE, & CONST IH 820/SH 121 DIRECT CONNECTORS FROM TRINITY BLVD TO N INTER WITH SH 121/SH 183, WIDEN FROM 9 TO 11 LN & 4/6 DISC TO 2/6 CONT FRONTAGE RDS"

| TIP Code: 55169 | Facility: IH 30 | Location/Limits From: | BASS PRO DRIVE | Modification #: 2017-0047 |
|------------------------|--------------------|---|--|---------------------------|
| Impementing Agency: | TXDOT-DALLAS | Location/Limits To: | DALROCK RD | |
| County: DALLAS | CSJ: 0009-1 | 1-241 | | |
| City: ROCKWALL | Desc: | CONSTRUCT 0 TO 6 LANE FRONTAGE ROADS, BA | YSIDE INTERCHANGE, AND RAMP MODIFICATIONS; RECONSTRUCT | DALROCK INTERCHANGE |
| | Request: | ADD PROJECT TO APPENDIX D THE 2017-2020 T IMPROVEMENT PROGRAM (STIP) | RANSPORTATION IMPROVEMENT PROGRAM (TIP) AND THE STATEV | VIDE TRANSPORTATION |

| FY | Phase | CSJ | Funding Source | Federal | State | Regional | Local | Local Cont. | Total |
|------|-------|-------------|----------------|--------------------|--------------------|------------|------------|-------------|--------------------|
| 2040 | ENG | 0009-11-241 | SBPE: | \$0 | \$1,000,000 | \$0 | \$0 | \$0 | \$1,000,000 |
| 2040 | ROW | 0009-11-241 | S102: | \$2,520,000 | \$280,000 | \$0 | \$0 | \$0 | \$2,800,000 |
| | | | Grand Total: | <u>\$2,520,000</u> | <u>\$1,280,000</u> | <u>\$0</u> | <u>\$0</u> | <u>\$0</u> | <u>\$3,800,000</u> |

| TIP Code: 11996.4 | Facility: US 75 | Location/Limits From: | US 380 | Modification #: 2017-0048 |
|--------------------------|--------------------|---|---|---------------------------|
| Impementing Agency: | TXDOT-DALLAS | Location/Limits To: | GRAYSON COUNTY LINE | |
| County: COLLIN | CSJ: 0047-1 | 4-080 | | |
| City: VARIOUS | Desc: | INSTALLATION OF WIRELESS ITS | | |
| | Request: | REVISE LIMITS TO US 75 FROM SOUTH OF US 3 | 80 TO NORTH OF FM 455; INCREASE CONSTRUCTION FUNDING AN | D ADVANCE TO FY2017 |

CURRENTLY APPROVED:

| FY | Phase | CSJ | Funding Source | Federal | State | Regional | Local | Local Cont. | Total |
|----------|------------|-------------|---------------------|------------------|------------------|------------|------------|-------------|--------------------|
| 2018 | CON | 0047-14-080 | Cat 5: | \$972,400 | \$243,100 | \$0 | \$0 | \$0 | \$1,215,500 |
| | | | <u>Grand Total:</u> | <u>\$972,400</u> | <u>\$243,100</u> | <u>\$0</u> | <u>\$0</u> | <u>\$0</u> | <u>\$1,215,500</u> |
| REVISION | REQUESTED: | | | | | | | | |
| FY | Phase | CSJ | Funding Source | Federal | State | Regional | Local | Local Cont. | Total |
| 2017 | CON | 0047-14-080 | Cat 5: | \$1,016,516 | \$254,129 | \$0 | \$0 | \$0 | \$1,270,645 |

| 2011 0011 | 0017 11 000 000 | | · // | ÷ =) = | * 0 | + 0 | ΨŪ | \$ 1/2 <i>1</i> 0/010 |
|--------------------------|---------------------|----------------------------------|---------------------|--------------------|-------------------|-------------|-------------|-----------------------|
| | | Grand Total: | <u>\$1,016,516</u> | <u>\$254,129</u> | <u>\$0</u> | <u>\$0</u> | <u>\$0</u> | <u>\$1,270,645</u> |
| TIP Code: 11996.8 | Facility: US 80 | Location/Lin | mits From: EAST OF | FM 548 | | Modif | fication #: | 2017-0052 |
| Impementing Agency: | TXDOT-DALLAS | Location/Lin | nits To: EAST OF | FM 148 | | | | |
| County: KAUFMAN | CSJ: 0095-04 | -068 | | | | | | |
| City: VARIOUS | Desc: | INSTALLATION OF WIRELESS ITS | | | | | | |
| | Request: | REVISE LIMITS TO US 80 FROM EAST | T OF FM 548 TO WEST | OF SS 557; ADVANCE | CONSTRUCTION PHAS | E TO FY2017 | | |
| | Comment: | ASSOCIATED WITH TIP 25029/CSJ 04 | 495-01-075 | | | | | |

CURRENTLY APPROVED:

| FY | Phase | CSJ | Funding Source | Federal | State | Regional | Local | Local Cont. | Total |
|------|-------|-------------|---------------------|------------------|------------------|------------|------------|-------------|------------------|
| 2016 | ENG | 0095-04-068 | SBPE: | \$0 | \$31,950 | \$0 | \$0 | \$0 | \$31,950 |
| 2018 | CON | 0095-04-068 | Cat 5: | \$521,634 | \$130,409 | \$0 | \$0 | \$0 | \$652,043 |
| | | | <u>Grand Total:</u> | <u>\$521,634</u> | <u>\$162,359</u> | <u>\$0</u> | <u>\$0</u> | <u>\$0</u> | <u>\$683,993</u> |

| FY | Phase | CSJ | Funding Source | Federal | State | Regional | Local | Local Cont. | Total |
|------|-------|-------------|---------------------|------------------|------------------|------------|------------|-------------|------------------|
| 2016 | ENG | 0095-04-068 | SBPE: | \$0 | \$31,950 | \$0 | \$0 | \$0 | \$31,950 |
| 2017 | CON | 0095-04-068 | Cat 5: | \$521,634 | \$130,409 | \$0 | \$0 | \$0 | \$652,043 |
| | | | <u>Grand Total:</u> | <u>\$521,634</u> | <u>\$162,359</u> | <u>\$0</u> | <u>\$0</u> | <u>\$0</u> | <u>\$683,993</u> |

| TIP Code: 55090 | Facility: IH 35 | E Location/Limits From: | IH 30 | Modification #: | 2017-0055 |
|------------------------|--------------------|---|--|--------------------|----------------|
| Impementing Agency: | TXDOT-DALLAS | Location/Limits To: | NORTH OF OAK LAWN AVE | | |
| County: DALLAS | CSJ: 0196-0 | 03-268 | | | |
| City: DALLAS | Desc: | CONSTRUCT 3/4 LANE COLLECTOR DISTRIBUTO | R ROADS, RECONSTRUCT 2 LANE FRONTAGE ROADS, AND INTERCH | HANGE AT UPRR/SP 3 | 366/DNT |
| | Request: | REVISE LIMITS TO IH 35E FROM IH 30 TO OAK I SB FRONTAGE ROADS AND RAMP MODIFICATIO | LAWN AVE; REVISE SCOPE TO CONSTRUCT 0 TO 3/4 COLLECTOR DI NS FOR OPERATIONAL IMPROVEMENTS | ISTRIBUTOR, RECON | ISTRUCT 1/3 LN |
| | Comment: | CAT 11 AND CAT 12 ARE CONGESTION RELIEF P | ROGRAM FUNDING | | |

CURRENTLY APPROVED:

| FY | Phase | CSJ | Funding Source | Federal | State | Regional | Local | Local Cont. | Total |
|------|-------|-------------|---------------------|----------------------|---------------------|------------|------------|-------------|----------------------|
| 2017 | ENG | 0196-03-268 | SBPE: | \$0 | \$10,000,000 | \$0 | \$0 | \$0 | \$10,000,000 |
| 2017 | UTIL | 0196-03-268 | S102: | \$18,000,000 | \$2,000,000 | \$0 | \$0 | \$0 | \$20,000,000 |
| 2017 | CON | 0196-03-268 | Cat 1: | \$5,117,301 | \$568,589 | \$0 | \$0 | \$0 | \$5,685,890 |
| 2017 | CON | 0196-03-268 | Cat 11: | \$18,000,000 | \$2,000,000 | \$0 | \$0 | \$0 | \$20,000,000 |
| 2017 | CON | 0196-03-268 | Cat 12: | \$72,000,000 | \$8,000,000 | \$0 | \$0 | \$0 | \$80,000,000 |
| | | | Phase Subtotal: | \$95,117,301 | \$10,568,589 | \$0 | \$0 | \$0 | \$105,685,890 |
| | | | <u>Grand Total:</u> | <u>\$113,117,301</u> | <u>\$22,568,589</u> | <u>\$0</u> | <u>\$0</u> | <u>\$0</u> | <u>\$135,685,890</u> |

| FY | Phase | CSJ | Funding Source | Federal | State | Regional | Local | Local Cont. | Total |
|------|-------|-------------|---------------------|----------------------|---------------------|------------|------------|-------------|----------------------|
| 2017 | ENG | 0196-03-268 | SBPE: | \$0 | \$10,000,000 | \$0 | \$0 | \$0 | \$10,000,000 |
| 2017 | UTIL | 0196-03-268 | S102: | \$18,000,000 | \$2,000,000 | \$0 | \$0 | \$0 | \$20,000,000 |
| 2017 | CON | 0196-03-268 | Cat 1: | \$5,117,301 | \$568,589 | \$0 | \$0 | \$0 | \$5,685,890 |
| 2017 | CON | 0196-03-268 | Cat 11: | \$18,000,000 | \$2,000,000 | \$0 | \$0 | \$0 | \$20,000,000 |
| 2017 | CON | 0196-03-268 | Cat 12: | \$72,000,000 | \$8,000,000 | \$0 | \$0 | \$0 | \$80,000,000 |
| | | | Phase Subtotal: | \$95,117,301 | \$10,568,589 | \$0 | \$0 | \$0 | \$105,685,890 |
| | | | <u>Grand Total:</u> | <u>\$113,117,301</u> | <u>\$22,568,589</u> | <u>\$0</u> | <u>\$0</u> | <u>\$0</u> | <u>\$135,685,890</u> |

| TIP Code: 55177 | Facility: SH 114 | Location/Limits From: | WEST OF US 377 | Modification #: 2017-0058 |
|------------------------|-------------------------|--|--|----------------------------------|
| Impementing Agency: | TXDOT-DALLAS | Location/Limits To: | EAST OF US 377 | |
| County: DENTON | CSJ: 0353-09-002 | | | |
| City: ROANOKE | Desc: CONSTR | UCT 0 TO 6 LANE GRADE SEPARATION | OVER US 377 | |
| | • | DJECT TO APPENDIX D OF THE 2017-20 EMENT PROGRAM (STIP) | 20 TRANSPORTATION IMPROVEMENT PROGRAM (TIP) AND THE ST | ATEWIDE TRANSPORTATION |

REVISION REQUESTED:

| FY | Phase | CSJ | Funding Source | Federa | al | State | Regional | Local | Local Cont. | Total |
|------------|------------|------------------|----------------|---|------------|--------------------|------------|------------------|--------------------|--------------------|
| 2040 | ENG | 0353-09-002 | SBPE: | | \$0 | \$2,500,000 | \$0 | \$0 | \$0 | \$2,500,000 |
| | | | 9 | Grand Total: | <u>\$0</u> | <u>\$2,500,000</u> | <u>\$0</u> | <u>\$0</u> | <u>\$0</u> | <u>\$2,500,000</u> |
| TIP Code: | 54008 | Facility: IH : | 35E | Location/Limits From: | US 67 | | | | Modification #: | 2017-0059 |
| Impementin | ng Agency: | TXDOT-DALL/ | IS | Location/Limits To: | IH 30 | | | | | |
| County: D | ALLAS | CSJ: 0442 | -02-088 | | | | | | | |
| City: DALL | AS | Desc: | | DEN 8 TO 10 GP LN FROM L T FR RD FROM MARSALIS 1 | | | | | | |
| | | Request: | | NVT 2 REV HOV TO 2 REV ADO TO US 67; RECONST 4 | | | - 1 | | | |
| | | Comment: | | ARE CONGESTION RELIEF P RELIEF PROGRAM, AND \$3 | | | | DS FROM IH 345 C | OST SAVINGS, \$4,0 | 000,000 FROM |

CURRENTLY APPROVED:

| FY | Phase | CSJ | Funding Source | Federal | State | Regional | Local | Local Cont. | Total |
|------|-------|-------------|------------------------|----------------------|----------------------|---------------------|--------------------|-------------|----------------------|
| 2017 | ENG | 0442-02-088 | Cat 12: | \$52,569,170 | \$13,142,292 | \$0 | \$0 | \$0 | \$65,711,462 |
| 2017 | ROW | 0442-02-088 | S102: | \$32,000,000 | \$4,000,000 | \$0 | \$4,000,000 | \$0 | \$40,000,000 |
| 2017 | UTIL | 0442-02-088 | Cat 12: | \$7,853,180 | \$1,963,295 | \$0 | \$0 | \$0 | \$9,816,475 |
| 2017 | CON | 0442-02-088 | Cat 11: | \$208,000,000 | \$52,000,000 | \$0 | \$0 | \$0 | \$260,000,000 |
| 2017 | CON | 0442-02-088 | Cat 12: | \$2,726,400 | \$681,600 | \$0 | \$0 | \$0 | \$3,408,000 |
| 2017 | CON | 0442-02-088 | Cat 12: | \$49,441,650 | \$12,360,413 | \$0 | \$0 | \$0 | \$61,802,063 |
| 2017 | CON | 0442-02-088 | Cat 2M: | \$32,000,000 | \$8,000,000 | \$0 | \$0 | \$0 | \$40,000,000 |
| 2017 | CON | 0442-02-088 | Cat 3 - RTR 121 - DA1: | \$0 | \$0 | \$20,000,000 | \$0 | \$0 | \$20,000,000 |
| 2017 | CON | 0442-02-088 | Cat 5: | \$38,647,738 | \$9,661,935 | \$0 | \$0 | \$0 | \$48,309,673 |
| 2017 | CON | 0442-02-088 | Cat 7: | \$10,551,818 | \$2,637,955 | \$0 | \$0 | \$0 | \$13,189,773 |
| | | | Phase Subtotal: | \$341,367,606 | \$85,341,903 | \$20,000,000 | \$0 | \$0 | \$446,709,509 |
| | | | <u>Grand Total:</u> | <u>\$433,789,956</u> | <u>\$104,447,490</u> | <u>\$20,000,000</u> | <u>\$4,000,000</u> | <u>\$0</u> | <u>\$562,237,446</u> |

STTC APPROVED:

| FY | Phase | CSJ | Funding Source | Federal | State | Regional | Local | Local Cont. | Total |
|--|--|---|---|--|--|--|--|--|---|
| 2017 | ENG | 0442-02-088 | Cat 12: | \$52,569,170 | \$13,142,292 | \$0 | \$0 | \$0 | \$65,711,462 |
| 2017 | ROW | 0442-02-088 | S102: | \$32,000,000 | \$4,000,000 | \$0 | \$4,000,000 | \$0 | \$40,000,000 |
| 2017 | UTIL | 0442-02-088 | Cat 12: | \$7,853,180 | \$1,963,295 | \$0 | \$0 | \$0 | \$9,816,475 |
| 2017 | CON | 0442-02-088 | Cat 11: | \$208,000,000 | \$52,000,000 | \$0 | \$0 | \$0 | \$260,000,000 |
| 2017 | CON | 0442-02-088 | Cat 12: | \$114,200,000 | \$28,550,000 | \$0 | \$0 | \$0 | \$142,750,000 |
| 2017 | CON | 0442-02-088 | Cat 3 - RTR 121 - DA1: | \$0 | \$0 | \$20,000,000 | \$0 | \$0 | \$20,000,000 |
| 2017 | CON | 0442-02-088 | Cat 5: | \$38,647,738 | \$9,661,935 | \$0 | \$0 | \$0 | \$48,309,673 |
| 2017 | CON | 0442-02-088 | Cat 7: | \$10,551,818 | \$2,637,955 | \$0 | \$0 | \$0 | \$13,189,773 |
| | | | Phase Subtotal: | \$371,399,556 | \$92,849,890 | \$20,000,000 | \$0 | \$0 | \$484,249,446 |
| 2020 | CON | 0442-02-088 | Cat 2M: | \$32,000,000 | \$8,000,000 | \$0 | \$0 | \$0 | \$40,000,000 |
| | | | Grand Total: | <u>\$495,821,906</u> | <u>\$119,955,477</u> | <u>\$20,000,000</u> | <u>\$4,000,000</u> | <u>\$0</u> | <u>\$639,777,383</u> |
| REVISION | REQUESTED: | <u>.</u> | | | | | | | |
| FY | Phase | CSJ | Funding Source | Federal | State | Regional | Local | Local Cont. | Total |
| 2017 | ENG | 0442-02-088 | Cat 12: | \$52,569,170 | \$13,142,292 | \$0 | \$0 | \$0 | \$65,711,462 |
| 2017 | ROW | | | | | | | | |
| | | 0442-02-088 | S102: | \$32,000,000 | \$4,000,000 | \$0 | \$4,000,000 | \$0 | \$40,000,000 |
| 2017 | UTIL | 0442-02-088 0442-02-088 | S102: Cat 12: | \$32,000,000 \$7,853,180 | \$4,000,000 \$1,963,295 | \$0 \$0 | \$4,000,000 \$0 | \$0 \$0 | |
| 2017 2017 | UTIL | | | | | | | | \$40,000,000 |
| | | 0442-02-088 | Cat 12: | \$7,853,180 | \$1,963,295 | \$0 | \$0 | \$0 | \$40,000,000 \$9,816,475 |
| 2017 | CON | 0442-02-088 0442-02-088 | Cat 12: Cat 11: | \$7,853,180 \$208,000,000 | \$1,963,295 \$52,000,000 | \$0 \$0 | \$0 \$0 | \$0 \$0 | \$40,000,000 \$9,816,475 \$260,000,000 |
| 2017 2017 | CON CON | 0442-02-088 0442-02-088 0442-02-088 | Cat 12: Cat 11: Cat 12: | \$7,853,180 \$208,000,000 \$53,777,650 | \$1,963,295 \$52,000,000 \$13,444,413 | \$0 \$0 \$0 | \$0 \$0 \$0 | \$0 \$0 \$0 | \$40,000,000 \$9,816,475 \$260,000,000 \$67,222,063 |
| 2017 2017 2017 | CON CON CON | 0442-02-088 0442-02-088 0442-02-088 0442-02-088 | Cat 12: Cat 11: Cat 12: Cat 2M: | \$7,853,180 \$208,000,000 \$53,777,650 \$3,600,000 | \$1,963,295 \$52,000,000 \$13,444,413 \$900,000 | \$0 \$0 \$0 \$0 | \$0 \$0 \$0 \$0 | \$0 \$0 \$0 \$0 | \$40,000,000 \$9,816,475 \$260,000,000 \$67,222,063 \$4,500,000 |
| 2017 2017 2017 2017 2017 | CON CON CON CON | 0442-02-088 0442-02-088 0442-02-088 0442-02-088 0442-02-088 | Cat 12: Cat 11: Cat 12: Cat 2M: Cat 3 - RTR 121 - DA1: | \$7,853,180 \$208,000,000 \$53,777,650 \$3,600,000 \$0 | \$1,963,295 \$52,000,000 \$13,444,413 \$900,000 \$0 | \$0 \$0 \$0 \$0 \$20,000,000 | \$0 \$0 \$0 \$0 \$0 | \$0 \$0 \$0 \$0 \$0 \$0 | \$40,000,000 \$9,816,475 \$260,000,000 \$67,222,063 \$4,500,000 \$20,000,000 |
| 2017 2017 2017 2017 2017 2017 | CON CON CON CON CON | 0442-02-088 0442-02-088 0442-02-088 0442-02-088 0442-02-088 0442-02-088 | Cat 12: Cat 11: Cat 12: Cat 2M: Cat 3 - RTR 121 - DA1: Cat 5: | \$7,853,180 \$208,000,000 \$53,777,650 \$3,600,000 \$0 \$38,647,738 | \$1,963,295 \$52,000,000 \$13,444,413 \$900,000 \$0 \$9,661,935 | \$0 \$0 \$0 \$0 \$20,000,000 \$0 | \$0 \$0 \$0 \$0 \$0 \$0 | \$0 \$0 \$0 \$0 \$0 \$0 | \$40,000,000 \$9,816,475 \$260,000,000 \$67,222,063 \$4,500,000 \$20,000,000 \$48,309,673 |
| 2017 2017 2017 2017 2017 2017 | CON CON CON CON CON | 0442-02-088 0442-02-088 0442-02-088 0442-02-088 0442-02-088 0442-02-088 | Cat 12: Cat 11: Cat 12: Cat 2M: Cat 3 - RTR 121 - DA1: Cat 5: Cat 7: | \$7,853,180 \$208,000,000 \$53,777,650 \$3,600,000 \$0 \$38,647,738 \$10,551,818 | \$1,963,295 \$52,000,000 \$13,444,413 \$900,000 \$0 \$9,661,935 \$2,637,955 | \$0 \$0 \$0 \$0 \$0 \$20,000,000 \$0 \$0 | \$0 \$0 \$0 \$0 \$0 \$0 \$0 \$0 | \$0 \$0 \$0 \$0 \$0 \$0 \$0 \$0 | \$40,000,000 \$9,816,475 \$260,000,000 \$67,222,063 \$4,500,000 \$20,000,000 \$48,309,673 \$13,189,773 |
| 2017 2017 2017 2017 2017 2017 2017 | CON CON CON CON CON CON | 0442-02-088 0442-02-088 0442-02-088 0442-02-088 0442-02-088 0442-02-088 0442-02-088 | Cat 12: Cat 11: Cat 12: Cat 2M: Cat 3 - RTR 121 - DA1: Cat 5: Cat 7: Phase Subtotal: | \$7,853,180 \$208,000,000 \$53,777,650 \$3,600,000 \$0 \$38,647,738 \$10,551,818 \$314,577,206 | \$1,963,295 \$52,000,000 \$13,444,413 \$900,000 \$0 \$9,661,935 \$2,637,955 \$78,644,303 | \$0 \$0 \$0 \$0 \$0 \$20,000,000 \$0 \$0 \$20,000,000 | \$0 \$0 \$0 \$0 \$0 \$0 \$0 \$0 \$0 | \$0 \$0 \$0 \$0 \$0 \$0 \$0 \$0 \$0 | \$40,000,000 \$9,816,475 \$260,000,000 \$67,222,063 \$4,500,000 \$20,000,000 \$48,309,673 \$13,189,773 \$413,221,509 |

Revisions since STTC Meeting:

TTC Meeting: DECREASED CONSTRUCTION CAT 12 FUNDING TO \$67,222,063 IN FY2017; ADDED CONSTRUCTION CAT 2M FUNDING AMOUNT OF \$4,500,000 IN FY2017; ADDED CONSTRUCTION CAT 2M FUNDING AMOUNT OF \$18,520,000 IN FY2018; DECREASED CONSTRUCTION CAT 2M FUNDING TO \$16,980,000 IN FY2020; REVISED COMMENT TO CLARIFY SOURCES OF CAT 12 FUNDING

| TIP Code: 25029 | Facility: SS 55 | 7 Location/Limits From: | WEST OF US 80 | Modification #: 2017-0060 |
|------------------------|--------------------|--|---|-------------------------------|
| Impementing Agency: | TXDOT-DALLAS | Location/Limits To: | IH 20 | |
| County: KAUFMAN | CSJ: 0495-0 | 1-075 | | |
| City: TERRELL | Desc: | INSTALLATION OF WIRELESS ITS | | |
| | Request: | ADD PROJECT TO THE 2017-2020 TRANSPORTAT (STIP) | TION INFORMATION PROGRAM (TIP) AND THE STATEWIDE TRANSF | PORTATION IMPROVEMENT PROGRAM |
| | Comment: | ASSOCIATED WITH TIP 11996.8/CSJ 0095-04-068 | 8 | |

REVISION REQUESTED:

| FY | Phase | CSJ | Funding Source | Federal | State | Regional | Local | Local Cont. | Total |
|------|-------|-------------|----------------|---------------------|-----------------|------------|------------|-------------|------------------|
| 2017 | ENG | 0495-01-075 | SBPE: | \$0 | \$10,000 | \$0 | \$0 | \$0 | \$10,000 |
| 2017 | CON | 0495-01-075 | Cat 5: | \$141,978 | \$35,495 | \$0 | \$0 | \$0 | \$177,473 |
| | | | Grand Tota | l: <u>\$141,978</u> | <u>\$45,495</u> | <u>\$0</u> | <u>\$0</u> | <u>\$0</u> | <u>\$187,473</u> |

| TIP Code: 20076 | Facility: SH 12 | 1 Location/Limits From: | NORTH OF FM 455 | Modification #: 2017-0061 |
|------------------------|--------------------|---|---|-------------------------------|
| Impementing Agency: | TXDOT-DALLAS | Location/Limits To: | CR 635 (FANNIN COUNTY LINE) | |
| County: COLLIN | CSJ: 0549-0 | 3-021 | | |
| City: MELISSA | Desc: | RECONSTRUCT AND WIDEN FROM TWO LANE TO INTERCHANGES AT FM 455, FM 2862 AND SH 16 | D FOUR LANE RURAL DIVIDED; CONSTRUCT 0 TO 2 LANE DISCONT 0 | INUOUS FRONTAGE ROADS AND |
| | Request: | REVISE SCOPE TO RECONSTRUCT AND WIDEN F ROADS AND FM 2862 INTERCHANGE | ROM TWO LANE TO FOUR LANE RURAL DIVIDED; CONSTRUCT 0 TO | 2 LANE DISCONTINUOUS FRONTAGE |

CURRENTLY APPROVED:

| FY | Phase | CSJ | Funding Source | Federal | State | Regional | Local | Local Cont. | Total |
|------|-------|-------------|------------------------|-----------------|-------------|-------------|-------------|-------------|--------------|
| 2019 | ENG | 0549-03-021 | Cat 3 - RTR 121 - CC1: | \$0 | \$0 | \$5,000,000 | \$1,250,000 | \$0 | \$6,250,000 |
| 2019 | ROW | 0549-03-021 | S102: | \$8,000,000 | \$1,000,000 | \$0 | \$1,000,000 | \$0 | \$10,000,000 |
| | | | Grand Tot | al: \$8,000,000 | \$1,000,000 | \$5,000,000 | \$2,250,000 | \$0 | \$16,250,000 |

| FY | Phase | CSJ | Funding Source | Federal | State | Regional | Local | Local Cont. | Total |
|------|-------|-------------|------------------------|--------------------|--------------------|--------------------|--------------------|-------------|---------------------|
| 2019 | ENG | 0549-03-021 | Cat 3 - RTR 121 - CC1: | \$0 | \$0 | \$5,000,000 | \$1,250,000 | \$0 | \$6,250,000 |
| 2019 | ROW | 0549-03-021 | S102: | \$8,000,000 | \$1,000,000 | \$0 | \$1,000,000 | \$0 | \$10,000,000 |
| | | | <u>Grand Total:</u> | <u>\$8,000,000</u> | <u>\$1,000,000</u> | <u>\$5,000,000</u> | <u>\$2,250,000</u> | <u>\$0</u> | <u>\$16,250,000</u> |

| TIP Code: 54005.1 | Facility: FM 2478 | Location/Limits From: | FM 1461 | Modification #: 2017-0063 |
|--------------------------|-------------------------|---|--|---------------------------|
| Impementing Agency: | TXDOT-DALLAS | Location/Limits To: | NORTH OF FM 1461 | |
| County: COLLIN | CSJ: 2351-02-014 | | | |
| City: MCKINNEY | Desc: WIDE | N TWO LANE RURAL HIGHWAY TO FOUR LA | ANE DIVIDED; SIX LANE ULTIMATE; REALIGN INTERSECTION OF FM | и 1461 |
| | - | PROJECT TO APPENDIX D OF THE 2017-202 DVEMENT PROGRAM (STIP); RELATED TO P | 0 TRANSPORTATION IMPROVEMENT PROGRAM (TIP) AND THE STA ROJECT TIP 54005/CSJ 2351-01-017 | TEWIDE TRANSPORTATION |

| FY | Phase | CSJ | Funding Source | Federal | State | Regional | Local | Local Cont. | Total |
|------|-------|-------------|---------------------|------------|-----------------|------------|------------|-------------|-----------------|
| 2021 | ENG | 2351-02-014 | SBPE: | \$0 | \$50,000 | \$0 | \$0 | \$0 | \$50,000 |
| | | | <u>Grand Total:</u> | <u>\$0</u> | <u>\$50,000</u> | <u>\$0</u> | <u>\$0</u> | <u>\$0</u> | <u>\$50,000</u> |

| TIP Code: 54119 | Facility: SL 9 | Location/Limits From: | SL 9 (SOUTHEAST CORRIDOR) FROM IH 35E | Modification #: 2017-0066 |
|------------------------|--------------------|--------------------------------------|--|---------------------------|
| Impementing Agency: | TXDOT-DALLAS | Location/Limits To: | IH 45 | |
| County: DALLAS | CSJ: 2964-1 | 0-005 | | |
| City: VARIOUS | Desc: | CONSTRUCT 0 TO 6 LANE FRONTAGE ROADS | | |
| | Request: | | ONTAGE ROAD; RAMP AND FRONTAGE ROAD CONNECTIONS AT IH DELAY TO FY2021; DECREASE ROW PHASE AND DELAY TO FY2021 | |

CURRENTLY APPROVED:

| FY | Phase | CSJ | Funding Source | Federal | State | Regional | Local | Local Cont. | Total |
|------|-------|-------------|------------------------|---------------------|---------------------|---------------------|------------|-------------|---------------------|
| 2015 | ENG | 2964-10-005 | SBPE: | \$0 | \$5,000,000 | \$0 | \$0 | \$0 | \$5,000,000 |
| 2015 | ROW | 2964-10-005 | S102: | \$0 | \$45,000,000 | \$0 | \$0 | \$0 | \$45,000,000 |
| 2020 | CON | 2964-10-005 | Cat 2M: | \$16,800,000 | \$4,200,000 | \$0 | \$0 | \$0 | \$21,000,000 |
| 2020 | CON | 2964-10-005 | Cat 3 - RTR 121 - DA2: | \$0 | \$0 | \$18,940,000 | \$0 | \$0 | \$18,940,000 |
| 2020 | CON | 2964-10-005 | Cat 5: | \$8,000,000 | \$2,000,000 | \$0 | \$0 | \$0 | \$10,000,000 |
| | | | Phase Subtotal: | \$24,800,000 | \$6,200,000 | \$18,940,000 | \$0 | \$0 | \$49,940,000 |
| | | | Grand Total: | <u>\$24,800,000</u> | <u>\$56,200,000</u> | <u>\$18,940,000</u> | <u>\$0</u> | <u>\$0</u> | <u>\$99,940,000</u> |

| FY | Phase | CSJ | Funding Source | Federal | State | Regional | Local | Local Cont. | Total |
|------|-------|-------------|------------------------|---------------------|---------------------|---------------------|--------------------|-------------|---------------------|
| 2021 | ENG | 2964-10-005 | SBPE: | \$0 | \$8,500,000 | \$0 | \$0 | \$0 | \$8,500,000 |
| 2021 | ROW | 2964-10-005 | S102: | \$24,000,000 | \$3,000,000 | \$0 | \$3,000,000 | \$0 | \$30,000,000 |
| 2021 | CON | 2964-10-005 | Cat 2M: | \$16,800,000 | \$4,200,000 | \$0 | \$0 | \$0 | \$21,000,000 |
| 2021 | CON | 2964-10-005 | Cat 3 - RTR 121 - DA2: | \$0 | \$0 | \$18,940,000 | \$0 | \$0 | \$18,940,000 |
| 2021 | CON | 2964-10-005 | Cat 5: | \$8,000,000 | \$2,000,000 | \$0 | \$0 | \$0 | \$10,000,000 |
| | | | Phase Subtotal: | \$24,800,000 | \$6,200,000 | \$18,940,000 | \$0 | \$0 | \$49,940,000 |
| | | | Grand Total: | <u>\$48,800,000</u> | <u>\$17,700,000</u> | <u>\$18,940,000</u> | <u>\$3,000,000</u> | <u>\$0</u> | <u>\$88,440,000</u> |

| TIP Code: 53086 | Facility: US 80 | Location/Limits From: | LAWSON ROAD (DALLAS/KAUFMAN C/L) | Modification #: 2017-0067 |
|------------------------|---------------------|--|--|------------------------------|
| Impementing Agency: | TXDOT-DALLAS | Location/Limits To: | FM 460 | |
| County: KAUFMAN | CSJ: 0095-03 | 3-080 | | |
| City: DALLAS | Desc: | WIDEN 4 TO 6 LANE FREEWAY WITH 0 TO 6 LAN | IE FRONTAGE ROADS ON EACH SIDE | |
| | Request: | REVISE SCOPE TO RECONSTRUCT AND WIDEN 4 ROW FUNDING IN FY2040 | TO 6 MAINLANES AND FROM 4 LANE DISCONTINUOUS TO 6 LANE | CONTINUOUS FRONTAGE RDS; ADD |

CURRENTLY APPROVED:

| FY | Phase | CSJ | Funding Source | Federal | State | Regional | Local | Local Cont. | Total |
|------|-------|-------------|---------------------|------------|--------------------|------------|------------|-------------|--------------------|
| 2040 | ENG | 0095-03-080 | SBPE: | \$0 | \$7,000,000 | \$0 | \$0 | \$0 | \$7,000,000 |
| | | | <u>Grand Total:</u> | <u>\$0</u> | <u>\$7,000,000</u> | <u>\$0</u> | <u>\$0</u> | <u>\$0</u> | <u>\$7,000,000</u> |

| FY | Phase | CSJ | Funding Source | Federal | State | Regional | Local | Local Cont. | Total |
|------|-------|-------------|----------------|---------------------|---------------------|------------|--------------------|-------------|---------------------|
| 2040 | ENG | 0095-03-080 | SBPE: | \$0 | \$7,000,000 | \$0 | \$0 | \$0 | \$7,000,000 |
| 2040 | ROW | 0095-03-080 | S102: | \$24,000,000 | \$3,000,000 | \$0 | \$3,000,000 | \$0 | \$30,000,000 |
| | | | Grand Total: | <u>\$24,000,000</u> | <u>\$10,000,000</u> | <u>\$0</u> | <u>\$3,000,000</u> | <u>\$0</u> | <u>\$37,000,000</u> |

| TIP Code: 20062 | Facility: US 17 | 5 Location/Limits From: | ON SM WRIGHT PHASE 2 (EXISTING SM WRIGHT RECONSTRUCTION) FROM US 175/SH 310 | Modification #: 2017-0068 |
|------------------------|--------------------|---|---|----------------------------------|
| Impementing Agency: | TXDOT-DALLAS | Location/Limits To: | IH 45 | |
| County: DALLAS | CSJ: 0092-0 | 1-052 | | |
| City: DALLAS | Desc: | RECONSTRUCT FREEWAY TO 6 LANE ARTERIAL | WITH TRANSITIONS TO SH 310 (NORTH OF BUDD ST.) | |
| | Request: | REVISE LIMITS TO US 175/SH 310 ON SM WRIG DIVIDED ARTERIAL | HT PHASE 2A SOUTH OF BUDD ST TO IH 45; REVISE SCOPE TO RE | CONSTRUCT FREEWAY TO 6 LANE |

CURRENTLY APPROVED:

| FY | Phase | CSJ | Funding Source | Federal | State | Regional | Local | Local Cont. | Total |
|------|-------|-------------|-----------------------------|---------------------|---------------------|------------|------------|------------------|---------------------|
| 2009 | ENG | 0092-01-052 | Cat 3 - Local Contribution: | \$0 | \$0 | \$0 | \$0 | \$250,000 | \$250,000 |
| 2009 | ENG | 0092-01-052 | SBPE: | \$0 | \$750,000 | \$0 | \$0 | \$0 | \$750,000 |
| | | | Phase Subtotal: | \$0 | \$750,000 | \$0 | \$0 | \$250,000 | \$1,000,000 |
| 2017 | ENG | 0092-01-052 | SBPE: | \$0 | \$2,000,000 | \$0 | \$0 | \$0 | \$2,000,000 |
| 2017 | UTIL | 0092-01-052 | Cat 3 - Prop 12 V2: | \$0 | \$5,900,000 | \$0 | \$0 | \$0 | \$5,900,000 |
| 2019 | CON | 0092-01-052 | Cat 2M: | \$33,350,400 | \$8,337,600 | \$0 | \$0 | \$0 | \$41,688,000 |
| | | | Grand Total: | <u>\$33,350,400</u> | <u>\$16,987,600</u> | <u>\$0</u> | <u>\$0</u> | <u>\$250,000</u> | <u>\$50,588,000</u> |

| FY | Phase | CSJ | Funding Source | Federal | State | Regional | Local | Local Cont. | Total |
|------|-------|-------------|-----------------------------|---------------------|---------------------|------------|------------|------------------|---------------------|
| 2009 | ENG | 0092-01-052 | Cat 3 - Local Contribution: | \$0 | \$0 | \$0 | \$0 | \$250,000 | \$250,000 |
| 2009 | ENG | 0092-01-052 | SBPE: | \$0 | \$750,000 | \$0 | \$0 | \$0 | \$750,000 |
| | | | Phase Subtotal: | \$0 | \$750,000 | \$0 | \$0 | \$250,000 | \$1,000,000 |
| 2017 | ENG | 0092-01-052 | SBPE: | \$0 | \$2,000,000 | \$0 | \$0 | \$0 | \$2,000,000 |
| 2017 | UTIL | 0092-01-052 | Cat 3 - Prop 12 V2: | \$0 | \$5,900,000 | \$0 | \$0 | \$0 | \$5,900,000 |
| 2019 | CON | 0092-01-052 | Cat 2M: | \$33,350,400 | \$8,337,600 | \$0 | \$0 | \$0 | \$41,688,000 |
| | | | <u>Grand Total:</u> | <u>\$33,350,400</u> | <u>\$16,987,600</u> | <u>\$0</u> | <u>\$0</u> | <u>\$250,000</u> | <u>\$50,588,000</u> |

| TIP Code: 53110 | Facility: US 80 | Location/Limits From: | BELT LINE RD | Modification #: 2017-0069 |
|------------------------|--------------------|---|---|-------------------------------------|
| Impementing Agency: | TXDOT-DALLAS | Location/Limits To: | LAWSON RD | |
| County: DALLAS | CSJ: 0095-0 | 2-096 | | |
| City: SUNNYVALE | Desc: | RECONSTRUCT AND WIDEN 4 TO 6 GENERAL PU ROADS | RPOSE LANES, RECONSTRUCT AND WIDEN 2/4 CONTINUC | OUS TO 4/6 LANE CONTINUOUS FRONTAGE |
| | Request: | REVISE SCOPE TO RECONSTRUCT AND WIDEN 4 FUNDING DELAY TO FY2040; INCREASE ROW FU | TO 6 MAINLANES AND 4 TO 6 LANE CONTINUOUS FRONT. NDING AND DELAY TO FY2040 | AGE ROADS; INCREASE ENGINEERING |

CURRENTLY APPROVED:

| FY | Phase | CSJ | Funding Source | Federal | State | Regional | Local | Local Cont. | Total |
|------|-------|-------------|---------------------|---------------------|---------------------|------------|--------------------|-------------|---------------------|
| 2027 | ENG | 0095-02-096 | SBPE: | \$0 | \$9,500,000 | \$0 | \$0 | \$0 | \$9,500,000 |
| 2027 | ROW | 0095-02-096 | SBPE: | \$24,800,000 | \$3,100,000 | \$0 | \$3,100,000 | \$0 | \$31,000,000 |
| | | | <u>Grand Total:</u> | <u>\$24,800,000</u> | <u>\$12,600,000</u> | <u>\$0</u> | <u>\$3,100,000</u> | <u>\$0</u> | <u>\$40,500,000</u> |

| FY | Phase | CSJ | Funding Source | Federal | State | Regional | Local | Local Cont. | Total |
|------|-------|-------------|----------------|---------------------|---------------------|------------|--------------------|-------------|---------------------|
| 2040 | ENG | 0095-02-096 | SBPE: | \$0 | \$10,000,000 | \$0 | \$0 | \$0 | \$10,000,000 |
| 2040 | ROW | 0095-02-096 | S102: | \$32,000,000 | \$4,000,000 | \$0 | \$4,000,000 | \$0 | \$40,000,000 |
| | | | Grand Total: | <u>\$32,000,000</u> | <u>\$14,000,000</u> | <u>\$0</u> | <u>\$4,000,000</u> | <u>\$0</u> | <u>\$50,000,000</u> |

| TIP Code: 53081 | Facility: SH 66 | Location/Limits From: | SH 205 (ROCKWALL SQUARE) | Modification #: 2017-0070 |
|------------------------|--------------------|---|---|------------------------------------|
| Impementing Agency: | TXDOT-DALLAS | Location/Limits To: | FM 3549 | |
| County: ROCKWALL | CSJ: 0009-0 | 4-060 | | |
| City: ROCKWALL | Desc: | WIDEN FROM 2 LANE RURAL UNDIVIDED TO 4/6 | LANE URBAN DIVIDED WITH 2/2 COUPLET | |
| | Request: | REVISE SCOPE TO WIDEN AND RECONSTRUCT F TO JOHN KING BLVD; ADD ROW PHASE IN FY20 | ROM 2 LANE RURAL UNDIVIDED TO 4 LANE URBAN DIVIDED WITH 19 | H 2/2 COUPLET FROM EXISTING SH 205 |
| | Comment: | LOCAL CONTRIBUTION PAID BY ROCKWALL COU | INTY | |

CURRENTLY APPROVED:

| FY | Phase | CSJ | Funding Source | Federal | State | Regional | Local | Local Cont. | Total |
|------|-------|-------------|-----------------------------|------------------|------------|------------|------------|------------------|------------------|
| 2017 | ENG | 0009-04-060 | Cat 10 - Cong Earmark: | \$245,000 | \$0 | \$0 | \$0 | \$0 | \$245,000 |
| 2017 | ENG | 0009-04-060 | Cat 3 - Local Contribution: | \$0 | \$0 | \$0 | \$0 | \$500,000 | \$500,000 |
| | | | Phase Subtotal: | \$245,000 | \$0 | \$0 | \$0 | \$500,000 | \$745,000 |
| | | | <u>Grand Total:</u> | <u>\$245,000</u> | <u>\$0</u> | <u>\$0</u> | <u>\$0</u> | <u>\$500,000</u> | <u>\$745,000</u> |

REVISION REQUESTED:

| FY | Phase | CSJ | Funding Source | Federal | State | Regional | Local | Local Cont. | Total |
|------|-------|-------------|-----------------------------|--------------------|------------------|------------|------------------|------------------|--------------------|
| 2017 | ENG | 0009-04-060 | Cat 10 - Cong Earmark: | \$245,000 | \$0 | \$0 | \$0 | \$0 | \$245,000 |
| 2017 | ENG | 0009-04-060 | Cat 3 - Local Contribution: | \$0 | \$0 | \$0 | \$0 | \$500,000 | \$500,000 |
| | | | Phase Subtotal: | \$245,000 | \$0 | \$0 | \$0 | \$500,000 | \$745,000 |
| 2019 | ROW | 0009-04-060 | S102: | \$5,600,000 | \$700,000 | \$0 | \$700,000 | \$0 | \$7,000,000 |
| | | | Grand Total: | <u>\$5,845,000</u> | <u>\$700,000</u> | <u>\$0</u> | <u>\$700,000</u> | <u>\$500,000</u> | <u>\$7,745,000</u> |

Revisions since STTC Meeting: INCLUDED LOCAL CONTRIBUTION COMMENT

| TIP Code: 54131 | Facility: SH 66 | Location/Limits From: | FM 3549 | Modification #: 2017-0071 |
|------------------------|--------------------|--|--|---------------------------------|
| Impementing Agency: | TXDOT-DALLAS | Location/Limits To: | EAST OF ERBY CAMPBELL | |
| County: ROCKWALL | CSJ: 0009-0 | 4-064 | | |
| City: VARIOUS | Desc: | WIDEN FROM 2 LANE RURAL UNDIVIDED TO 4/6 | 5 LANE URBAN DIVIDED | |
| | Request: | REVISE SCOPE TO WIDEN AND RECONSTRUCT F ADD ROW PHASE IN FY2019 | ROM 2 LANE RURAL UNDIVIDED TO 4 LANE URBAN DIVIDED; DELA | AY ENGINEERING PHASE TO FY2019; |

CURRENTLY APPROVED:

| FY | Phase | CSJ | Funding Source | Federal | State | Regional | Local | Local Cont. | Total |
|------|-------|-------------|---------------------|------------|--------------------|------------|------------|-------------|--------------------|
| 2017 | ENG | 0009-04-064 | SBPE: | \$0 | \$3,281,530 | \$0 | \$0 | \$0 | \$3,281,530 |
| | | | <u>Grand Total:</u> | <u>\$0</u> | <u>\$3,281,530</u> | <u>\$0</u> | <u>\$0</u> | <u>\$0</u> | <u>\$3,281,530</u> |

REVISION REQUESTED:

| FY | Phase | CSJ | Funding Source | Federal | State | Regional | Local | Local Cont. | Total |
|------|-------|-------------|----------------|---------------------|--------------------|------------|--------------------|-------------|---------------------|
| 2019 | ENG | 0009-04-064 | SBPE: | \$0 | \$3,281,530 | \$0 | \$0 | \$0 | \$3,281,530 |
| 2019 | ROW | 0009-04-064 | S102: | \$11,200,000 | \$1,400,000 | \$0 | \$1,400,000 | \$0 | \$14,000,000 |
| | | | Grand Total: | <u>\$11,200,000</u> | <u>\$4,681,530</u> | <u>\$0</u> | <u>\$1,400,000</u> | <u>\$0</u> | <u>\$17,281,530</u> |

| TIP Code: 54132 | Facility: SH 66 | Location/Limits From: | EAST OF ERBY CAMPBELL | Modification #: 2017-0072 |
|------------------------|--------------------|--|--|-------------------------------|
| Impementing Agency: | TXDOT-DALLAS | Location/Limits To: | FM 1777 | |
| County: ROCKWALL | CSJ: 0009-0 | 5-012 | | |
| City: VARIOUS | Desc: | WIDEN AND RECONSTRUCT FROM 2 LANES RUR | AL UNDIVIDED TO 4 LANE URBAN DIVIDED | |
| | Request: | REVISE SCOPE TO WIDEN AND RECONSTRUCT F ST TO JOSEPHINE ST; DELAY ENGINEERING PHA | ROM 2 LANE RURAL UNDIVIDED TO 4 LANE URBAN DIVIDED WITH SE TO FY2019; ADD ROW PHASE IN FY2019 | 2/2 COUPLET FROM W OF HOUSTON |

CURRENTLY APPROVED:

| FY | Phase | CSJ | Funding Source | Federal | State | Regional | Local | Local Cont. | Total |
|----------------|--------------|---------------------------|----------------|------------------|-----------|-----------------|------------------|--------------------|---------------------------|
| 2017 | ENG | 0009-05-012 | SBPE: | \$0 | \$500,000 | \$0 | \$0 | \$0 | \$500,000 |
| | | | | Grand Total: \$0 | \$500,000 | <u>\$0</u> | <u>\$0</u> | <u>\$0</u> | <u>\$500,000</u> |
| REVISION | REQUESTED: | <u>.</u> | | | | | | | |
| | | | | | | | | | |
| FY | Phase | CSJ | Funding Source | Federal | State | Regional | Local | Local Cont. | Total |
| FY 2019 | Phase ENG | CSJ 0009-05-012 | Funding Source | Federal | | Regional \$0 | Local \$0 | Local Cont. \$0 | Total \$500,000 |
| | | | | | \$500,000 | | | | |

| TIP Code: 55170 | Facility: IH 30 | Location/Limits From: | HORIZON DRIVE | Modification #: 2017-0073 |
|------------------------|--------------------|--|---|------------------------------|
| Impementing Agency: | TXDOT-DALLAS | Location/Limits To: | FM 740 | |
| County: ROCKWALL | CSJ: 0009-1 | 2-217 | | |
| City: ROCKWALL | Desc: | CONSTRUCT NEW WESTBOUND ENTRANCE RAM | D | |
| | Request: | ADD PROJECT TO THE 2017-2020 TRANSPORTAT (STIP) | TION IMPROVEMENT PROGRAM (TIP) AND THE STATEWIDE TRANSF | ORTATION IMPROVEMENT PROGRAM |

REVISION REQUESTED:

| FY | Phase | CSJ | Funding Source | Federal | | State | Regional | Local | Local Cont. | Total |
|-----------|--------------|---------------------|--------------------------------|--------------|------------|------------------|------------------|----------------|-----------------|------------------|
| 2018 | ENG | 0009-12-217 SB | PE: | | \$0 | \$100,000 | \$0 | \$0 | \$0 | \$100,000 |
| | | | Grand Total: | | <u>\$0</u> | <u>\$100,000</u> | <u>\$0</u> | <u>\$0</u> | <u>\$0</u> | <u>\$100,000</u> |
| | | | | | | | | | | |
| TIP Code: | 20085 | Facility: SH 5 | Location/Lim | its From: | SH 121 | | | | Modification #: | 2017-0074 |
| Impement | ting Agency: | TXDOT-DALLAS | Location/Lim | its To: | CR 375 | | | | | |
| County: | COLLIN | CSJ: 0047-04 | 4-022 | | | | | | | |
| City: ME | LISSA | Desc: | ENGINEERING TO RECONSTRUCT AND | D WIDEN 2 LA | ANE RURAI | _ TO 4 LANE URB | AN | | | |
| | | Request: | REVISE SCOPE TO RECONSTRUCT AN | D WIDEN 2 L | ANE RURA | L HIGHWAY TO 4 | LANE URBAN HIGHW | AY (6 ULTIMATE | ; ADD ROW PHASE | IN FY2040 |

CURRENTLY APPROVED:

| FY | Phase | CSJ | Funding Source | Federal | State | Regional | Local | Local Cont. | Total |
|------|-------|-------------|------------------------|------------|------------|--------------------|------------------|-------------|--------------------|
| 2040 | ENG | 0047-04-022 | Cat 3 - RTR 121 - CC1: | \$0 | \$0 | \$2,000,000 | \$500,000 | \$0 | \$2,500,000 |
| 2040 | ENG | 0047-04-022 | Cat 3 - RTR 121 - CC2: | \$0 | \$0 | \$240,000 | \$60,000 | \$0 | \$300,000 |
| | | | Phase Subtotal: | \$0 | \$0 | \$2,240,000 | \$560,000 | \$0 | \$2,800,000 |
| | | | <u>Grand Total:</u> | <u>\$0</u> | <u>\$0</u> | <u>\$2,240,000</u> | <u>\$560,000</u> | <u>\$0</u> | <u>\$2,800,000</u> |

| FY | Phase | CSJ | Funding Source | Federal | State | Regional | Local | Local Cont. | Total |
|------|-------|-------------|------------------------|---------------------|--------------------|--------------------|--------------------|-------------|---------------------|
| 2040 | ENG | 0047-04-022 | Cat 3 - RTR 121 - CC1: | \$0 | \$0 | \$2,000,000 | \$500,000 | \$0 | \$2,500,000 |
| 2040 | ENG | 0047-04-022 | Cat 3 - RTR 121 - CC2: | \$0 | \$0 | \$240,000 | \$60,000 | \$0 | \$300,000 |
| | | | Phase Subtotal: | \$0 | \$0 | \$2,240,000 | \$560,000 | \$0 | \$2,800,000 |
| 2040 | ROW | 0047-04-022 | S102: | \$11,200,000 | \$1,400,000 | \$0 | \$1,400,000 | \$0 | \$14,000,000 |
| | | | Grand Total: | <u>\$11,200,000</u> | <u>\$1,400,000</u> | <u>\$2,240,000</u> | <u>\$1,960,000</u> | <u>\$0</u> | <u>\$16,800,000</u> |

| TIP Code: 55035 | Facility: SH 183 | Location/Limits From: | SH 10 | Modification #: 2017-0075 |
|------------------------|-------------------------|-----------------------|--|-----------------------------------|
| Impementing Agency: | TXDOT-FORT WORTH | Location/Limits To: | WEST OF SH 161 | |
| County: TARRANT | CSJ: 0094-02-977 | | | |
| City: VARIOUS | | | T MANAGED LANES; CONSTRUCT 4/6/8 LANE DISCONTINUOUS ⁻ FROM SH 360 TO INTERNATIONAL PKWY (ULTIMATE) | TO 4/6/8 LANE CONTINUOUS FRONTAGE |
| | • WIDEN 6 TO | | LLAS; REVISE SCOPE TO SH 183 FROM WEST OF SH 360 TO DAL 6 HOV/MANAGED-C, RECONSTRUCT 2/6 DISC TO 2/6 CONTINUC FO INTL PKWY | |

CURRENTLY APPROVED:

| FY | Phase | CSJ | Funding Source | Federal | State | Regional | Local | Local Cont. | Total |
|------|--------|-------------|-----------------------------|------------|------------|------------|------------|----------------------|----------------------|
| 2035 | ENG | 0094-02-977 | Cat 3 - Local Contribution: | \$0 | \$0 | \$0 | \$0 | \$6,812,683 | \$6,812,683 |
| 2035 | ROW | 0094-02-977 | Cat 3 - Local Contribution: | \$0 | \$0 | \$0 | \$0 | \$227,089 | \$227,089 |
| 2035 | CON | 0094-02-977 | Cat 3 - Local Contribution: | \$0 | \$0 | \$0 | \$0 | \$215,734,948 | \$215,734,948 |
| 2035 | CONENG | 0094-02-977 | Cat 3 - Local Contribution: | \$0 | \$0 | \$0 | \$0 | \$4,314,699 | \$4,314,699 |
| | | | <u>Grand Total:</u> | <u>\$0</u> | <u>\$0</u> | <u>\$0</u> | <u>\$0</u> | <u>\$227,089,419</u> | <u>\$227,089,419</u> |

| FY | Phase | CSJ | Funding Source | Federal | State | Regional | Local | Local Cont. | Total |
|------|-------|-------------|----------------|-------------------------|---------------------|------------|--------------------|-------------|---------------------|
| 2040 | ENG | 0094-02-977 | SBPE: | \$0 | \$13,100,000 | \$0 | \$0 | \$0 | \$13,100,000 |
| 2040 | ROW | 0094-02-977 | S102: | \$40,000,000 | \$5,000,000 | \$0 | \$5,000,000 | \$0 | \$50,000,000 |
| | | | Grand Tot | <u>al: \$40,000,000</u> | <u>\$18,100,000</u> | <u>\$0</u> | <u>\$5,000,000</u> | <u>\$0</u> | <u>\$63,100,000</u> |

| TIP Code: 53198 | Facility: SH 183 | 3 Location/Limits From: | 1.0 MILE EAST OF SL 12 | Modification #: 2017-0076 |
|------------------------|---------------------|---|--|----------------------------------|
| Impementing Agency: | TXDOT-DALLAS | Location/Limits To: | WEST END OF ELM FORK TRINITY RIVER BRIDGE | |
| County: DALLAS | CSJ: 0094-07 | 7-938 | | |
| City: IRVING | Desc: | WIDEN 6 TO 8 GENERAL PURPOSE LANES, 2 TO CONTINUOUS FRONTAGE ROADS (ULTIMATE) | 6 CONCURRENT HOV/MANAGED LANES, AND RECONSTRUCT 4/6 [| DISCONTINUOUS TO 4/8 LANE |
| | Request: | | P LANES, 2 TO 6 CONCURRENT HOV/MANAGED LANES, AND 4/6 D NEERING FUNDING IN FY2040; INCREASE ROW FUNDING IN FY20 | |

CURRENTLY APPROVED:

| FY | Phase | CSJ | Funding Source | Federal | State | Regional | Local | Local Cont. | Total |
|------|-------|-------------|---------------------|------------------|--------------------|------------|------------|-------------|--------------------|
| 2040 | ENG | 0094-07-938 | SBPE: | \$0 | \$1,000,000 | \$0 | \$0 | \$0 | \$1,000,000 |
| 2040 | ROW | 0094-07-938 | S102: | \$800,000 | \$200,000 | \$0 | \$0 | \$0 | \$1,000,000 |
| | | | <u>Grand Total:</u> | <u>\$800,000</u> | <u>\$1,200,000</u> | <u>\$0</u> | <u>\$0</u> | <u>\$0</u> | <u>\$2,000,000</u> |

STTC APPROVED:

| FY | Phase | CSJ | Funding Source | Federal | State | Regional | Local | Local Cont. | Total |
|------|-------|-------------|----------------|----------------------|--------------------|------------|--------------------|-------------|---------------------|
| 2040 | ENG | 0094-07-938 | SBPE: | \$0 | \$4,175,000 | \$0 | \$0 | \$0 | \$4,175,000 |
| 2040 | ROW | 0094-07-938 | S102: | \$14,000,000 | \$1,750,000 | \$0 | \$1,750,000 | \$0 | \$17,500,000 |
| | | | Grand Total | <u> \$14,000,000</u> | <u>\$5,925,000</u> | <u>\$0</u> | <u>\$1,750,000</u> | <u>\$0</u> | <u>\$21,675,000</u> |

REVISION REQUESTED:

| FY | Phase | CSJ | Funding Source | Federal | State | Regional | Local | Local Cont. | Total |
|------|-------|-------------|---------------------|---------------------|--------------------|------------|--------------------|-------------|---------------------|
| 2040 | ENG | 0094-07-044 | SBPE: | \$0 | \$4,175,000 | \$0 | \$0 | \$0 | \$4,175,000 |
| 2040 | ROW | 0094-07-044 | S102: | \$14,000,000 | \$1,750,000 | \$0 | \$1,750,000 | \$0 | \$17,500,000 |
| | | | <u>Grand Total:</u> | <u>\$14,000,000</u> | <u>\$5,925,000</u> | <u>\$0</u> | <u>\$1,750,000</u> | <u>\$0</u> | <u>\$21,675,000</u> |

Revisions since STTC Meeting: REVISED REQUEST FROM "REVISE SCOPE TO WIDEN 6 TO 8 GP LANES, 2 TO 6 CONCURRENT HOV/MANAGED LANES, AND 4/6 DISCONTINUOUS TO 6/8 LANE CONTINUOUS FRONTAGE ROADS (ULTIMATE); INCREASE ENGINEERING FUNDING IN FY2014; INCREASE ROW FUNDING IN FY2040" TO "REVISE SCOPE TO RECONSTRUCT EXISTING 8 GP LANES, 2 TO 6 CONCURRENT HOV/MANAGED LANES, AND 4/6 DISCONTINUOUS TO 6/8 CONTINUOUS FRONTAGE ROADS (ULTIMATE); INCREASE ENGINEERING FUNDING IN FY2040; INCREASE ROW FUNDING IN FY2040; UPDATE CSJ TO 0094-07-044"

| TIP Code: 54072 | Facility: SH 183 | Location/Limits From: | WEST END OF ELM FORK TRINITY RIVER BRIDGE | Modification #: 2017-0077 |
|------------------------|----------------------|---|---|--|
| Impementing Agency: | TXDOT-DALLAS | Location/Limits To: | IH 35E WITH A 1600' OPERATIONAL TRANSITION | |
| County: DALLAS | CSJ: 0094-07- | 939 | | |
| City: IRVING | | WIDEN 6 TO 6/8 MAINLANES, 2 TO 4/6 HOV/MAP OPERATIONAL IMPROVEMENTS (ULTIMATE) | NAGED LANES, RECONSTRUCT 4/6 DISCONTINUOUS TO | 4/8 LANE CONTINUOUS FRONTAGE ROADS AND |
| | • | | TO 4/6 HOV/MANAGED LANES & RECONSTRUCT 4/6 DIS TO SH 183 FROM WEST END OF ELM FORK TRINITY RIV IN FY2040; UPDATE CSJ TO 0094-07-045 | |

CURRENTLY APPROVED:

| FY | Phase | CSJ | Funding Source | Federal | State | Regional | Local | Local Cont. | Total |
|------|-------|-------------|----------------|------------------|-------------|----------|-------|-------------|-------------|
| 2040 | ENG | 0094-07-939 | SBPE: | \$0 | \$1,000,000 | \$0 | \$0 | \$0 | \$1,000,000 |
| 2040 | ROW | 0094-07-939 | S102: | \$800,000 | \$200,000 | \$0 | \$0 | \$0 | \$1,000,000 |
| | | | Grand | Total: \$800,000 | \$1,200,000 | \$0 | \$0 | \$0 | \$2,000,000 |

STTC APPROVED:

| FY | Phase | CSJ | Funding Source | Federal | State | Regional | Local | Local Cont. | Total |
|------|-------|-------------|----------------|--------------------------|---------------------|------------|--------------------|-------------|---------------------|
| 2040 | ENG | 0094-07-939 | SBPE: | \$0 | \$8,000,000 | \$0 | \$0 | \$0 | \$8,000,000 |
| 2040 | ROW | 0094-07-939 | S102: | \$25,600,000 | \$3,200,000 | \$0 | \$3,200,000 | \$0 | \$32,000,000 |
| | | | Grand Tot | tal: <u>\$25,600,000</u> | <u>\$11,200,000</u> | <u>\$0</u> | <u>\$3,200,000</u> | <u>\$0</u> | <u>\$40,000,000</u> |

REVISION REQUESTED:

| FY | Phase | CSJ | Funding Source | Federal | State | Regional | Local | Local Cont. | Total |
|------|-------|-------------|---------------------|---------------------|---------------------|------------|--------------------|-------------|---------------------|
| 2040 | ENG | 0094-07-045 | SBPE: | \$0 | \$8,000,000 | \$0 | \$0 | \$0 | \$8,000,000 |
| 2040 | ROW | 0094-07-045 | S102: | \$25,600,000 | \$3,200,000 | \$0 | \$3,200,000 | \$0 | \$32,000,000 |
| | | | <u>Grand Total:</u> | <u>\$25,600,000</u> | <u>\$11,200,000</u> | <u>\$0</u> | <u>\$3,200,000</u> | <u>\$0</u> | <u>\$40,000,000</u> |

Revisions since STTC Meeting: REVISED REQUEST TO INCLUDE "REVISE LIMITS TO SH 183 FROM WEST END OF ELM FORK TRINITY RIVER BRIDGE TO IH 35"; UPDATED CSJ TO 0094-07-045

| TIP Code: 20096 | Facility: US 380 | Location/Limits From: | US 377 | Modification #: 2017-0078 |
|------------------------|-----------------------|--|---|----------------------------------|
| Impementing Agency: | TXDOT-DALLAS | Location/Limits To: | CR 26 (COLLIN COUNTY LINE) | |
| County: DENTON | CSJ: 0135-10-0 | 050 | | |
| City: VARIOUS | Desc: | WIDEN 4 TO 6 LANE DIVIDED URBAN WITH INT | ERSECTION IMPROVEMENTS AT FM 423, FM 720, AND FM 1385 | |
| | • | | ST OF CR 26 (COLLIN COUNTY LINE); REVISE SCOPE TO WIDEN 4 T 720, NAVO RD, TEEL PKWY, AND LEGACY DR; REVISE FUNDING ANI | |

CURRENTLY APPROVED:

| FY | Phase | CSJ | Funding Source | Federal | State | Regional | Local | Local Cont. | Total |
|------|-------|-------------|----------------|---------------------|---------------------|------------|------------|-------------|---------------------|
| 2017 | ENG | 0135-10-050 | SBPE: | \$0 | \$4,500,000 | \$0 | \$0 | \$0 | \$4,500,000 |
| 2017 | ROW | 0135-10-050 | S102: | \$12,800,000 | \$3,200,000 | \$0 | \$0 | \$0 | \$16,000,000 |
| 2019 | CON | 0135-10-050 | Cat 7: | \$11,421,696 | \$2,855,424 | \$0 | \$0 | \$0 | \$14,277,120 |
| | | | Grand Total: | <u>\$24,221,696</u> | <u>\$10,555,424</u> | <u>\$0</u> | <u>\$0</u> | <u>\$0</u> | <u>\$34,777,120</u> |

| FY | Phase | CSJ | Funding Source | Federal | State | Regional | Local | Local Cont. | Total |
|------|-------|-------------|----------------|--------------------------|--------------------|------------|-------------|-------------|--------------|
| 2021 | ENG | 0135-10-050 | SBPE: | \$0 | \$4,500,000 | \$0 | \$0 | \$0 | \$4,500,000 |
| 2021 | ROW | 0135-10-050 | S102: | \$12,800,000 | \$1,600,000 | \$0 | \$1,600,000 | \$0 | \$16,000,000 |
| 2021 | CON | 0135-10-050 | Cat 7: | \$11,421,696 | \$2,855,424 | \$0 | \$0 | \$0 | \$14,277,120 |
| | | | G | rand Total: \$24,221,696 | <u>\$8,955,424</u> | <u>\$0</u> | \$1,600,000 | <u>\$0</u> | \$34,777,120 |

| TIP Code: 54085 | Facility: US 67 | Location/Limits From: | SOUTH OF IH 20 | Modification #: 2017-0079 |
|------------------------|---------------------|--|--|---|
| Impementing Agency: | TXDOT-DALLAS | Location/Limits To: | IH 35E | |
| County: DALLAS | CSJ: 0261-03 | 3-030 | | |
| City: DALLAS | Desc: | WIDEN 4 TO 6 MAINLANES, RECONSTRUCT EXIS | TING 2 LANE CONCURENT TO 1 REVERSIBLE EX | (PRESS LANE |
| | Request: | REVISE LIMITS TO US 67 FROM IH 20 TO IH 35E TO 1 REVERSIBLE EXPRESS LANES | CLARIFY SCOPE TO WIDEN 4 TO 6 MAINLANE | S, RECONSTRUCT EXISTING 2 LANE CONCURRENT HOV |
| | Comment: | LOCAL CONTRIBUTION REPRESENTS AND ADVAN CONVERTED TO STP-MM FUNDS IN FY2018 AND | | MM FUNDS, THE LOCAL CONTRIBUTION WILL BE |

CURRENTLY APPROVED:

| FY | Phase | CSJ | Funding Source | Federal | State | Regional | Local | Local Cont. | Total |
|-----------|-------|-------------|-----------------------------|---------------------|---------------------|---------------------|------------|---------------------|----------------------|
| 2017 | ENG | 0261-03-030 | Cat 7: | \$10,329,161 | \$2,582,290 | \$0 | \$0 | \$0 | \$12,911,451 |
| 2017 | UTIL | 0261-03-030 | Cat 7: | \$5,203,040 | \$1,300,760 | \$0 | \$0 | \$0 | \$6,503,800 |
| 2017 | CON | 0261-03-030 | Cat 12: | \$20,200,000 | \$5,050,000 | \$0 | \$0 | \$0 | \$25,250,000 |
| 2017 | CON | 0261-03-030 | Cat 2M: | \$8,000,000 | \$2,000,000 | \$0 | \$0 | \$0 | \$10,000,000 |
| 2017 | CON | 0261-03-030 | Cat 3 - RTR 121 - DA1: | \$0 | \$0 | \$19,580,000 | \$0 | \$0 | \$19,580,000 |
| 2017 | CON | 0261-03-030 | Cat 5: | \$4,550,662 | \$1,137,665 | \$0 | \$0 | \$0 | \$5,688,327 |
| 2017 | CON | 0261-03-030 | Cat 7: | \$15,243,373 | \$3,810,843 | \$0 | \$0 | \$0 | \$19,054,216 |
| | | | Phase Subtotal: | \$47,994,035 | \$11,998,508 | \$19,580,000 | \$0 | \$0 | \$79,572,543 |
| | | | <u>Grand Total:</u> | <u>\$63,526,236</u> | <u>\$15,881,558</u> | <u>\$19,580,000</u> | <u>\$0</u> | <u>\$0</u> | <u>\$98,987,794</u> |
| STTC APPR | OVED: | | | | | | | | |
| FY | Phase | CSJ | Funding Source | Federal | State | Regional | Local | Local Cont. | Total |
| 2017 | ENG | 0261-03-030 | Cat 7: | \$8,287,574 | \$2,071,893 | \$0 | \$0 | \$0 | \$10,359,467 |
| 2017 | CON | 0261-03-030 | Cat 3 - Local Contribution: | \$0 | \$0 | \$0 | \$0 | \$28,110,000 | \$28,110,000 |
| 2017 | CON | 0261-03-030 | Cat 3 - RTR 121 - DA1: | \$0 | \$0 | \$19,580,000 | \$0 | \$0 | \$19,580,000 |
| 2017 | CON | 0261-03-030 | Cat 5: | \$4,550,662 | \$1,137,665 | \$0 | \$0 | \$0 | \$5,688,327 |
| 2017 | CON | 0261-03-030 | Cat 7: | \$8,287,574 | \$2,071,893 | \$0 | \$0 | \$0 | \$10,359,467 |
| | | | Phase Subtotal: | \$12,838,236 | \$3,209,558 | \$19,580,000 | \$0 | \$28,110,000 | \$63,737,794 |
| 2018 | ENG | 0261-03-030 | Cat 7: | \$2,041,587 | \$510,397 | \$0 | \$0 | \$0 | \$2,551,984 |
| 2018 | UTIL | 0261-03-030 | Cat 7: | \$5,203,040 | \$1,300,760 | \$0 | \$0 | \$0 | \$6,503,800 |
| 2018 | CON | 0261-03-030 | Cat 7: | \$12,000,000 | \$3,000,000 | \$0 | \$0 | \$0 | \$15,000,000 |
| 2019 | CON | 0261-03-030 | Cat 7: | \$10,488,000 | \$2,622,000 | \$0 | \$0 | \$0 | \$13,110,000 |
| 2020 | CON | 0261-03-030 | Cat 12: | \$20,200,000 | \$5,050,000 | \$0 | \$0 | \$0 | \$25,250,000 |
| 2020 | CON | 0261-03-030 | Cat 2M: | \$8,000,000 | \$2,000,000 | \$0 | \$0 | \$0 | \$10,000,000 |
| | | | Phase Subtotal: | \$28,200,000 | \$7,050,000 | \$0 | \$0 | \$0 | \$35,250,000 |
| | | | Grand Total: | <u>\$79,058,437</u> | <u>\$19,764,608</u> | <u>\$19,580,000</u> | <u>\$0</u> | <u>\$28,110,000</u> | <u>\$146,513,045</u> |

REVISION REQUESTED:

| FY | Phase | CSJ | Funding Source | Federal | State | Regional | Local | Local Cont. | Total |
|------|-------|-------------|------------------------|---------------------|---------------------|---------------------|------------|-------------|---------------------|
| 2017 | ENG | 0261-03-030 | Cat 7: | \$8,287,574 | \$2,071,893 | \$0 | \$0 | \$0 | \$10,359,467 |
| 2017 | CON | 0261-03-030 | Cat 3 - RTR 121 - DA1: | \$0 | \$0 | \$19,580,000 | \$0 | \$0 | \$19,580,000 |
| 2017 | CON | 0261-03-030 | Cat 5: | \$4,550,662 | \$1,137,665 | \$0 | \$0 | \$0 | \$5,688,327 |
| | | | Phase Subtotal: | \$4,550,662 | \$1,137,665 | \$19,580,000 | \$0 | \$0 | \$25,268,327 |
| 2018 | ENG | 0261-03-030 | Cat 7: | \$2,041,587 | \$510,397 | \$0 | \$0 | \$0 | \$2,551,984 |
| 2018 | UTIL | 0261-03-030 | Cat 7: | \$5,203,040 | \$1,300,760 | \$0 | \$0 | \$0 | \$6,503,800 |
| 2018 | CON | 0261-03-030 | Cat 2M: | \$8,000,000 | \$2,000,000 | \$0 | \$0 | \$0 | \$10,000,000 |
| 2018 | CON | 0261-03-030 | Cat 7: | \$4,755,373 | \$1,188,843 | \$0 | \$0 | \$0 | \$5,944,216 |
| | | | Phase Subtotal: | \$12,755,373 | \$3,188,843 | \$0 | \$0 | \$0 | \$15,944,216 |
| 2019 | CON | 0261-03-030 | Cat 7: | \$10,488,000 | \$2,622,000 | \$0 | \$0 | \$0 | \$13,110,000 |
| 2020 | CON | 0261-03-030 | Cat 12: | \$20,200,000 | \$5,050,000 | \$0 | \$0 | \$0 | \$25,250,000 |
| | | | <u>Grand Total:</u> | <u>\$63,526,236</u> | <u>\$15,881,558</u> | <u>\$19,580,000</u> | <u>\$0</u> | <u>\$0</u> | <u>\$98,987,794</u> |

Revisions since STTC Meeting:

REMOVED LOCAL CONTRIBUTION AND STP-MM FUNDING FOR CONSTRUCTION IN FY2017; ADVANCED \$10,000,000 CAT 2M FUNDING FOR CONSTRUCTION FROM FY2020 TO FY2018; DECREASED STP-MM FUNDING FOR CONSTRUCTION TO \$5,944,216 TOTAL IN FY2018

| TIP Code: 55034 | Facility: SH 18 | Location/Limits From: | SH 121 | Modification #: 2017-0080 |
|------------------------|--------------------|--|---|---------------------------|
| Impementing Agency: | TXDOT-FORT W | VORTH Location/Limits To: | SH 10 | |
| County: TARRANT | CSJ: 0364-0 | 05-925 | | |
| City: EULESS | Desc: | WIDEN 2 TO 6 CONCURRENT MANAGED LANES A (ULTIMATE) | AND RECONSTRUCT AND WIDEN 2/6 DISCONTINUOUS TO 4/6 LANE | CONTINUOUS FRONTAGE ROADS |
| | Request: | | LLAS; REVISE LIMITS TO SH 183 FROM FM 157 TO SH 10; REVISE S NSTRUCT EXISTING 2/6 LANE CONTINUOUS FRONTAGE ROADS (UL | |

CURRENTLY APPROVED:

| FY | Phase | CSJ | Funding Source | Federal | State | Regional | Local | Local Cont. | Total |
|------|--------|-------------|-----------------------------|------------|------------|------------|------------|----------------------|----------------------|
| 2035 | ENG | 0364-05-925 | Cat 3 - Local Contribution: | \$0 | \$0 | \$0 | \$0 | \$8,670,687 | \$8,670,687 |
| 2035 | ROW | 0364-05-925 | Cat 3 - Local Contribution: | \$0 | \$0 | \$0 | \$0 | \$289,023 | \$289,023 |
| 2035 | CON | 0364-05-925 | Cat 3 - Local Contribution: | \$0 | \$0 | \$0 | \$0 | \$274,571,751 | \$274,571,751 |
| 2035 | CONENG | 0364-05-925 | Cat 3 - Local Contribution: | \$0 | \$0 | \$0 | \$0 | \$5,491,435 | \$5,491,435 |
| | | | <u>Grand Total:</u> | <u>\$0</u> | <u>\$0</u> | <u>\$0</u> | <u>\$0</u> | <u>\$289,022,896</u> | <u>\$289,022,896</u> |

REVISION REQUESTED:

| FY | Phase | CSJ | Funding Source | Federal | State | Regional | Local | Local Cont. | Total |
|------|-------|-------------|----------------|---------------------|---------------------|------------|--------------------|-------------|---------------------|
| 2040 | ENG | 0364-05-925 | SBPE: | \$0 | \$16,500,000 | \$0 | \$0 | \$0 | \$16,500,000 |
| 2040 | ROW | 0364-05-925 | S102: | \$54,000,000 | \$6,750,000 | \$0 | \$6,750,000 | \$0 | \$67,500,000 |
| | | | Grand Total | <u>\$54,000,000</u> | <u>\$23,250,000</u> | <u>\$0</u> | <u>\$6,750,000</u> | <u>\$0</u> | <u>\$84,000,000</u> |

Revisions since STTC Meeting:

ng: REVISED REQUEST FROM "CHANGE IMPLEMENTING AGENCY TO TXDOT-DALLAS; REVISE LIMITS TO SH 183 FROM FM 157 TO SH 10; REVISE SCOPE TO WIDEN 2/3 TO 6 HOV/CONCURRENT MANAGED LANES AND RECONSTRUCT EXISTING 4/8 LANE CONTINUOUS FRONTAGE ROADS (ULTIMATE); REVISE FUNDING" TO "CHANGE IMPLEMENTING AGENCY TO TXDOT-DALLAS; REVISE LIMITS TO SH 183 FROM FM 157 TO SH 10; REVISE SCOPE TO WIDEN 2/3 TO 6 HOV/CONCURRENT MANAGED LANES AND RECONSTRUCT EXISTING 2/6 LANE CONTINUOUS FRONTAGE ROADS (ULTIMATE); REVISE FUNDING"

| TIP Code: 55167 | Facility: SH 121 | Location/Limits From: | NORTH OF FM 455 | Modification #: 2017-0082 |
|------------------------|---------------------|--|--|-----------------------------|
| Impementing Agency: | TXDOT-DALLAS | Location/Limits To: | CR 635 (FANNIN COUNTY LINE) | |
| County: COLLIN | CSJ: 0549-02 | -028 | | |
| City: MELISSA | Desc: | RECONSTRUCT AND WIDEN TWO LANE RURAL T | O FOUR LANE RURAL DIVIDED | |
| | Request: | REVISE LIMITS TO SH 121 FROM CR 635 (FANNI UNDIVIDED TO FOUR LANE DIVIDED RURAL ROA | N COUNTY LINE) TO NORTH OF CR 635; REVISE SCOPE TO RECON ADWAY; ADD ROW PHASE IN FY2021 | STRUCT AND WIDEN THREE LANE |

CURRENTLY APPROVED:

| FY | Phase | CSJ | Funding Source | Federal | State | Regional | Local | Local Cont. | Total |
|------|-------|-------------|----------------|------------|------------------|------------|------------|-------------|------------------|
| 2021 | ENG | 0549-02-028 | SBPE: | \$0 | \$250,000 | \$0 | \$0 | \$0 | \$250,000 |
| | | | Grand Total: | <u>\$0</u> | <u>\$250,000</u> | <u>\$0</u> | <u>\$0</u> | <u>\$0</u> | <u>\$250,000</u> |

REVISION REQUESTED:

| FY | Phase | CSJ | Funding Source | Federal | State | Regional | Local | Local Cont. | Total |
|------|-------|-------------|---------------------|------------------|------------------|------------|-----------------|-------------|------------------|
| 2021 | ENG | 0549-02-028 | SBPE: | \$0 | \$250,000 | \$0 | \$0 | \$0 | \$250,000 |
| 2021 | ROW | 0549-02-028 | S102: | \$400,000 | \$50,000 | \$0 | \$50,000 | \$0 | \$500,000 |
| | | | <u>Grand Total:</u> | <u>\$400,000</u> | <u>\$300,000</u> | <u>\$0</u> | <u>\$50,000</u> | <u>\$0</u> | <u>\$750,000</u> |

Revisions since STTC Meeting:

REVISED REQUEST FROM "REVISE LIMITS TO SH 121 FROM CR 635 (FANNIN COUNTY LINE) TO NORTH OF CR 635 (FANNIN COUNTY LINE); REVISE SCOPE TO RECONSTRUCT AND WIDEN THREE LANE RURAL TO FOUR LANE RURAL DIVIDED; ADD ROW PHASE IN FY 2021" TO "REVISE LIMITS TO SH 121 FROM CR 635 (FANNIN COUNTY LINE) TO NORTH OF CR 635; REVISE SCOPE TO RECONSTRUCT AND WIDEN THREE LANE UNDIVIDED TO FOUR LANE DIVIDED RURAL ROADWAY; ADD ROW PHASE IN FY2021"

| TIP Code: 55166 | Facility: US 67 | Location/Limits From: | EWING AVENUE | Modification #: | 2017-0083 |
|------------------------|---------------------|---|---|-----------------|-----------|
| Impementing Agency: | TXDOT-DALLAS | Location/Limits To: | 400 FEET NORTH OF EWING AVENUE | | |
| County: DALLAS | CSJ: 0918-47 | 7-965 | | | |
| City: DALLAS | Desc: | CONSTRUCT LOCAL ENHANCEMENTS | | | |
| | Request: | REVISE LIMITS TO US 67 FROM MARSALIS AVEN | UE TO EWING AVENUE; CHANGE CSJ TO 0918-47-177 | | |

CURRENTLY APPROVED:

| FY | Phase | CSJ | Funding Source | Federal | State | Regional | Local | Local Cont. | Total |
|------|-------|-------------|-----------------------------|---------------------|------------|--------------------|--------------------|---------------------|---------------------|
| 2017 | CON | 0918-47-965 | Cat 3 - Local Contribution: | \$0 | \$0 | \$0 | \$0 | \$10,000,000 | \$10,000,000 |
| 2017 | CON | 0918-47-965 | Cat 3 - RTR 121 - DA1: | \$0 | \$0 | \$4,000,000 | \$0 | \$0 | \$4,000,000 |
| 2017 | CON | 0918-47-965 | Cat 9 TAP: | \$12,000,000 | \$0 | \$0 | \$4,000,000 | \$0 | \$16,000,000 |
| | | | Phase Subtotal: | \$12,000,000 | \$0 | \$4,000,000 | \$4,000,000 | \$10,000,000 | \$30,000,000 |
| | | | Grand Total: | <u>\$12,000,000</u> | <u>\$0</u> | <u>\$4,000,000</u> | <u>\$4,000,000</u> | <u>\$10,000,000</u> | <u>\$30,000,000</u> |

| FY | Phase | CSJ | Funding Source | Federal | State | Regional | Local | Local Cont. | Total |
|------|-------|-------------|-----------------------------|---------------------|------------|--------------------|--------------------|---------------------|---------------------|
| 2017 | CON | 0918-47-177 | Cat 3 - Local Contribution: | \$0 | \$0 | \$0 | \$0 | \$10,000,000 | \$10,000,000 |
| 2017 | CON | 0918-47-177 | Cat 3 - RTR 121 - DA1: | \$0 | \$0 | \$4,000,000 | \$0 | \$0 | \$4,000,000 |
| 2017 | CON | 0918-47-177 | Cat 9 TAP: | \$12,000,000 | \$0 | \$0 | \$4,000,000 | \$0 | \$16,000,000 |
| | | | Phase Subtotal: | \$12,000,000 | \$0 | \$4,000,000 | \$4,000,000 | \$10,000,000 | \$30,000,000 |
| | | | Grand Total: | <u>\$12,000,000</u> | <u>\$0</u> | <u>\$4,000,000</u> | <u>\$4,000,000</u> | <u>\$10,000,000</u> | <u>\$30,000,000</u> |

| TIP Code: 20216 | Facility: FM 218 | 1 Location/Limits From: LILLIAN MILLER IN DENTON |
|------------------------|---------------------|---|
| Impementing Agency: | TXDOT-DALLAS | Location/Limits To: WEST OF FM 2499 (BARREL STRAP RD) |
| County: DENTON | CSJ: 2054-02 | 015, 2054-02-017 |
| City: DENTON | Desc: | WIDEN 2 LANE RURAL ROADWAY TO 6 LANES DIVIDED URBAN |
| | Request: | INCREASE CONSTRUCTION FUNDING IN FY2017 |

CURRENTLY APPROVED:

| FY | Phase | CSJ | Funding Source | Federal | State | Regional | Local | Local Cont. | Total |
|------|-------|-------------|-----------------------------|--------------------|---------------------|--------------------|------------------|--------------------|---------------------|
| 2008 | ENG | 2054-02-015 | Cat 3 - Local Contribution: | \$0 | \$0 | \$0 | \$0 | \$1,100,000 | \$1,100,000 |
| 2008 | ENG | 2054-02-015 | SBPE: | \$0 | \$120,000 | \$0 | \$0 | \$0 | \$120,000 |
| | | | Phase Subtotal: | \$0 | \$120,000 | \$0 | \$0 | \$1,100,000 | \$1,220,000 |
| 2015 | ROW | 2054-02-017 | Cat 3 - RTR 121 - DE1: | \$0 | \$0 | \$7,000,000 | \$700,000 | \$0 | \$7,700,000 |
| 2017 | CON | 2054-02-015 | Cat 1 - Prop 1: | \$0 | \$3,809,222 | \$0 | \$0 | \$0 | \$3,809,222 |
| 2017 | CON | 2054-02-015 | Cat 1: | \$1,227,438 | \$306,860 | \$0 | \$0 | \$0 | \$1,534,298 |
| 2017 | CON | 2054-02-015 | Cat 11 - Prop 1: | \$0 | \$2,150,000 | \$0 | \$0 | \$0 | \$2,150,000 |
| 2017 | CON | 2054-02-015 | Cat 2M - Prop 1: | \$0 | \$18,040,778 | \$0 | \$0 | \$0 | \$18,040,778 |
| | | | Phase Subtotal: | \$1,227,438 | \$24,306,860 | \$0 | \$0 | \$0 | \$25,534,298 |
| | | | <u>Grand Total:</u> | <u>\$1,227,438</u> | <u>\$24,426,860</u> | <u>\$7,000,000</u> | <u>\$700,000</u> | <u>\$1,100,000</u> | <u>\$34,454,298</u> |

REVISION REQUESTED:

| FY | Phase | CSJ | Funding Source | Federal | State | Regional | Local | Local Cont. | Total |
|------|-------|-------------|-----------------------------|--------------------|---------------------|--------------------|------------------|--------------------|---------------------|
| 2008 | ENG | 2054-02-015 | Cat 3 - Local Contribution: | \$0 | \$0 | \$0 | \$0 | \$1,100,000 | \$1,100,000 |
| 2008 | ENG | 2054-02-015 | SBPE: | \$0 | \$120,000 | \$0 | \$0 | \$0 | \$120,000 |
| | | | Phase Subtotal: | \$0 | \$120,000 | \$0 | \$0 | \$1,100,000 | \$1,220,000 |
| 2015 | ROW | 2054-02-017 | Cat 3 - RTR 121 - DE1: | \$0 | \$0 | \$7,000,000 | \$700,000 | \$0 | \$7,700,000 |
| 2017 | CON | 2054-02-015 | Cat 1 - Prop 1: | \$0 | \$3,809,222 | \$0 | \$0 | \$0 | \$3,809,222 |
| 2017 | CON | 2054-02-015 | Cat 1: | \$4,690,606 | \$1,172,651 | \$0 | \$0 | \$0 | \$5,863,257 |
| 2017 | CON | 2054-02-015 | Cat 11 - Prop 1: | \$0 | \$2,150,000 | \$0 | \$0 | \$0 | \$2,150,000 |
| 2017 | CON | 2054-02-015 | Cat 2M - Prop 1: | \$0 | \$18,040,778 | \$0 | \$0 | \$0 | \$18,040,778 |
| | | | Phase Subtotal: | \$4,690,606 | \$25,172,651 | \$0 | \$0 | \$0 | \$29,863,257 |
| | | | Grand Total: | <u>\$4,690,606</u> | <u>\$25,292,651</u> | <u>\$7,000,000</u> | <u>\$700,000</u> | <u>\$1,100,000</u> | <u>\$38,783,257</u> |

Modification #: 2017-0084

| TIP Code: | 55111 | Facility: FM 5 | 548 Location/ | Limits From: NO | RTH OF US 80 | | | Modification #: | 017-0085 |
|------------|------------|-------------------|---|-----------------------|-----------------------|--------------------|------------------|-------------------|---------------------|
| Impementi | ng Agency: | TXDOT-DALLAS | S Location/ | Limits To: SOL | JTH OF SH 205 | | | | |
| County: K | AUFMAN | CSJ: 2588- | 01-017 | | | | | | |
| City: FORI | NEY | Desc: | WIDEN 2 TO 4 LANE URBAN ARTE | RIAL | | | | | |
| - | | Request: | REVISE SCOPE TO WIDEN AND R | ECONSTRUCT 2 LANE | E RURAL TO 4/6 LANE U | RBAN DIVIDED; REVI | ISE FUNDING | | |
| | | - | | | | | | | |
| | APPROVED: | | | | . | | | | |
| FY | Phase | CSJ | Funding Source | Federal | State | Regional | Local | Local Cont. | Total |
| 2040 | ENG | | SBPE: | \$ | , | \$0 | \$0 | \$0 | \$750,000 |
| 2040 | ROW | 2588-01-017 S | \$102: | \$2,250,00 | | \$0 | \$0 | \$0 | \$2,500,000 |
| | | | <u>Grand Tota</u> | <u>1: \$2,250,000</u> | <u>0 \$1,000,000</u> | <u>\$0</u> | <u>\$0</u> | <u>\$0</u> | <u>\$3,250,000</u> |
| EVISION RE | EQUESTED: | | | | | | | | |
| FY | Phase | CSJ | Funding Source | Federal | State | Regional | Local | Local Cont. | Total |
| 2040 | ENG | 2588-01-017 S | SBPE: | \$ | 0 \$2,000,000 | \$0 | \$0 | \$0 | \$2,000,000 |
| 2040 | ROW | 2588-01-017 S | \$102: | \$6,800,00 | 0 \$850,000 | \$0 | \$850,000 | \$0 | \$8,500,000 |
| | | | Grand Tota | <u>1: \$6,800,000</u> | <u>0 \$2,850,000</u> | <u>\$0</u> | <u>\$850,000</u> | <u>\$0</u> | <u>\$10,500,000</u> |
| | | | | | | | | | |
| TIP Code: | 35001 | Facility: US 2 | Location/ | Limits From: AT | WALNUT GROVE ROAD | | | Modification #: 2 | 2017-0086 |
| Impementi | ng Agency: | TXDOT-DALLAS | S | | | | | | |
| County: E | LLIS | CSJ: 0172- | 05-115 | | | | | | |
| City: WAX | AHACHIE | Desc: | CONSTRUCT INTERCHANGE | | | | | | |
| | | Request: | REVISE SCOPE TO RECONSTRUCT FY2040; ADD ROW PHASE FY2040 | | DIAMOND INTERCHANG | E WITH 4 LANE FRO | NTAGE ROADS; IN | CREASE ENGINEERIN | G FUNDING IN |
| | | | | | | | | | |

| FY | Phase | CSJ | Funding Source | Federal | State | Regional | Local | Local Cont. | Total |
|----------|------------|-------------|----------------|-----------------------|--------------------|------------|------------|-------------|------------------|
| 2040 | ENG | 0172-05-115 | SBPE: | \$0 | \$750,000 | \$0 | \$0 | \$0 | \$750,000 |
| | | | Grand Tota | <u>l: \$0</u> | <u>\$750,000</u> | <u>\$0</u> | <u>\$0</u> | <u>\$0</u> | <u>\$750,000</u> |
| REVISION | REQUESTED: | <u>.</u> | | | | | | | |
| FY | Phase | CSJ | Funding Source | Federal | State | Regional | Local | Local Cont. | Total |
| 2040 | ENG | 0172-05-115 | SBPE: | \$0 | \$1,500,000 | \$0 | \$0 | \$0 | \$1,500,000 |
| 2040 | ROW | 0172-05-115 | S102: | \$4,000,000 | \$500,000 | \$0 | \$500,000 | \$0 | \$5,000,000 |
| | | | Grand Tota | l: <u>\$4,000,000</u> | <u>\$2,000,000</u> | <u>\$0</u> | \$500,000 | <u>\$0</u> | \$6,500,000 |

| TIP Code: 40005 | Facility: VA | Location/Limits From: | LYNN CREEK LINEAR PARK TRAIL EXTENSION FROM CURRENT EASTERN ENDPOINT | Modification #: 2017-0087 |
|------------------------|--------------------|--|---|----------------------------------|
| Impementing Agency: | ARLINGTON | Location/Limits To: | WINTER PASS TRAIL | |
| County: TARRANT | CSJ: 0902-9 | 0-025 | | |
| City: ARLINGTON | Desc: | CONSTRUCT APPROX 1.7 MILE BIKE/PEDESTRIAM | N TRAIL | |
| | Request: | REVISE LIMITS TO LYNN CREEK LINEAR PARK TR | RAIL EXTENSION FROM CURRENT EASTERN ENDPOINT TO NEW YO | IRK AVENUE |

CURRENTLY APPROVED:

| FY | Phase | CSJ | Funding Source | Federal | State | Regional | Local | Local Cont. | Total |
|------|--------|-------------|---------------------|--------------------|------------|------------|--------------------|-------------|--------------------|
| 2016 | ENG | 0902-90-025 | Cat 9 TAP: | \$158,135 | \$0 | \$0 | \$158,135 | \$0 | \$316,270 |
| 2018 | CON | 0902-90-025 | Cat 9 TAP: | \$779,337 | \$0 | \$0 | \$779,337 | \$0 | \$1,558,674 |
| 2018 | CONENG | 0902-90-025 | Cat 9 TAP: | \$65,405 | \$0 | \$0 | \$65,405 | \$0 | \$130,810 |
| | | | <u>Grand Total:</u> | <u>\$1,002,877</u> | <u>\$0</u> | <u>\$0</u> | <u>\$1,002,877</u> | <u>\$0</u> | <u>\$2,005,754</u> |

REVISION REQUESTED:

| FY | Phase | CSJ | Funding Source | Federal | State | Regional | Local | Local Cont. | Total |
|------|--------|-------------|----------------|--------------------|------------|------------|--------------------|-------------|--------------------|
| 2016 | ENG | 0902-90-025 | Cat 9 TAP: | \$158,135 | \$0 | \$0 | \$158,135 | \$0 | \$316,270 |
| 2018 | CON | 0902-90-025 | Cat 9 TAP: | \$779,337 | \$0 | \$0 | \$779,337 | \$0 | \$1,558,674 |
| 2018 | CONENG | 0902-90-025 | Cat 9 TAP: | \$65,405 | \$0 | \$0 | \$65,405 | \$0 | \$130,810 |
| | | | Grand Total | <u>\$1,002,877</u> | <u>\$0</u> | <u>\$0</u> | <u>\$1,002,877</u> | <u>\$0</u> | <u>\$2,005,754</u> |

Revisions since STTC Meeting:

| TIP Code: 350 | 002 Facility | IH 30 | Location/L | imits From: | FM 35 | | | | Modification #: | 2017-0088 |
|----------------------|-----------------------|-----------|---|-------------|------------|--------------------|-------------------|----------------|--------------------|---------------|
| Impementing A | gency: TXDOT | -DALLAS | Location/Li | mits To: | HUNT COU | NTY LINE | | | | |
| County: ROCK | WALL CSJ: | 0009-12-2 | 18 | | | | | | | |
| City: ROYSE CI | TY Desc | : 0 | CONVERT FRONTAGE ROADS TO O | NE WAY | | | | | | |
| REVISION REQUI | Requ <u>:STED:</u> | (| DD PROJECT TO THE 2017-2020 T STIP) ELATED TO CSJ 0009-13-159 | RANSPORTAT | TON IMPRO | VEMENT PROGRA | M (TIP) AND THE S | STATEWIDE TRAN | NSPORTATION IMPROV | EMENT PROGRAM |
| FY Ph | ase CSJ | V | Funding Source | Federa | | State | Regional | Local | Local Cont. | Total |
| 2016 C | ON 0009-12- | 218 Cat 2 | M - Prop 1: | | \$0 | \$2,275,545 | \$0 | | \$0 \$0 | \$2,275,545 |
| | | | Grand Total: | | <u>\$0</u> | <u>\$2,275,545</u> | <u>\$0</u> | \$ | <u>\$0</u> | \$2,275,545 |

Revisions since STTC Meeting: ADDED COMMENT "RELATED TO CSJ 0009-13-159"; MODIFICATION REQUEST WITHDRAWN FROM NOVEMBER 2016 CYCLE

| TIP Code: 54094.1 | Facility: VA | Location/Limits From: | DCTA BICYCLE/PEDESTRIAN FACILITY FROM HEBRON STATION NORTH | Modification #: 2017-0089 |
|--------------------------|--------------------|---|---|----------------------------------|
| Impementing Agency: | DCTA | Location/Limits To: | INTERSECTION OF MILL STREET AND JONES ST. (NEAR OLD TOWN STATION) | |
| County: DENTON | CSJ: 0918-4 | 46-259 | | |
| City: LEWISVILLE | Desc: | CONSTRUCTION OF HIKE & BIKE TRAIL ALONG T | HE DCTA RIGHT-OF-WAY FOR ~ 3.5 MILES | |
| | Request: | REVISE FUNDING BASED ON ACTUAL COSTS DET | ERMINED AT PROJECT COMPLETION | |

CURRENTLY APPROVED:

| FY | Phase | CSJ | Funding Source | Federal | State | Regional | Local | Local Cont. | Total |
|------|--------|-------------|----------------|--------------------------|------------|------------|------------------|-------------|--------------------|
| 2015 | ENV | 0918-46-259 | Cat 9 TE: | \$23,040 | \$0 | \$0 | \$5,760 | \$0 | \$28,800 |
| 2015 | ENG | 0918-46-259 | Cat 9 TE: | \$152,800 | \$0 | \$0 | \$38,200 | \$0 | \$191,000 |
| 2015 | CON | 0918-46-259 | Cat 9 TE: | \$1,062,809 | \$0 | \$0 | \$265,702 | \$0 | \$1,328,511 |
| 2015 | CONENG | 0918-46-259 | Cat 9 TE: | \$364,110 | \$0 | \$0 | \$91,028 | \$0 | \$455,138 |
| | | | (| Grand Total: \$1,602,759 | <u>\$0</u> | <u>\$0</u> | <u>\$400,690</u> | <u>\$0</u> | <u>\$2,003,449</u> |

STTC APPROVED:

| FY | Phase | CSJ | Funding Source | Federal | State | Regional | Local | Local Cont. | Total |
|------|-------|-------------|----------------|--------------------|------------|------------|------------------|-------------|-------------|
| 2015 | ENV | 0918-46-259 | Cat 9 TE: | \$24,320 | \$0 | \$0 | \$6,080 | \$0 | \$30,400 |
| 2015 | ENG | 0918-46-259 | Cat 9 TE: | \$1,125,826 | \$0 | \$0 | \$281,456 | \$0 | \$1,407,282 |
| 2015 | CON | 0918-46-259 | Cat 9 TE: | \$1,641,370 | \$0 | \$0 | \$410,343 | \$0 | \$2,051,713 |
| | | | Grand Total: | <u>\$2,791,516</u> | <u>\$0</u> | <u>\$0</u> | <u>\$697,879</u> | <u>\$0</u> | \$3,489,395 |

REVISION REQUESTED:

| FY | Phase | CSJ | Funding Source | Federal | State | Regional | Local | Local Cont. | Total |
|------|--------|-------------|----------------|------------------------|------------|------------|------------------|-------------|--------------------|
| 2015 | ENV | 0918-46-259 | Cat 9 TE: | \$24,320 | \$0 | \$0 | \$6,080 | \$0 | \$30,400 |
| 2015 | ENG | 0918-46-259 | Cat 9 TE: | \$795,626 | \$0 | \$0 | \$198,906 | \$0 | \$994,532 |
| 2015 | CON | 0918-46-259 | Cat 9 TE: | \$1,062,809 | \$0 | \$0 | \$265,702 | \$0 | \$1,328,511 |
| 2015 | CONENG | 0918-46-259 | Cat 9 TE: | \$86,387 | \$0 | \$0 | \$21,599 | \$0 | \$107,986 |
| | | | Grand Tota | al: <u>\$1,969,142</u> | <u>\$0</u> | <u>\$0</u> | <u>\$492,287</u> | <u>\$0</u> | <u>\$2,461,429</u> |

Revisions since STTC Meeting:

g: REVISED REQUEST FROM "RECOMBINE 54094.1 AND 54094.2 INTO ONE PROJECT 54094.1; REVISE LIMITS TO DCTA BICYCLE/PEDESTRIAN FACILITY FROM HEBRON STATION NORTH TO LAKE PARK ROAD (FM 407); REVISE SCOPE TO ENGINEERING/DESIGN FOR 6.6 MILES OF HIKE AND BIKE TRAIL FROM HEBRON STATION NORTH TO HIGHLAND VILLAGE STATION, CONSTRUCTION OF 3.1 MILES OF TRAIL FROM HEBRON STATION NORTH TO OLD TOWN STATION; INCREASING FUNDING; INCREASE OFFSET BY A DECREASE ON TIP ON TIP 54094.2/CSJ 0918-46-963" TO "REVISE FUNDING BASED ON ACTUAL COSTS DETERMINED AT PROJECT COMPLETION"; DECREASED CAT 9 TE FUNDING FOR ENGINEERING TO \$994,532 TOTAL IN FY2015; DECREASED CAT 9 TE FOR CONSTRUCTION FUNDING TO \$1,328,511 TOTAL IN FY2015; ADDED \$107,986 OF CAT 9 TE TOTAL FOR CONSTRUCTION ENGINEERING IN FY2015

| TIP Code: 54094.2 | Facility: VA | Location/Limits From: | DCTA BICYCLE/PEDESTRIAN FACILITY FROM THE INTERSECTION OF MILL STREET AND JONES ST | Modification #: 2017-0090 |
|--------------------------|-------------------|---|---|----------------------------------|
| Impementing Agency: | DCTA | Location/Limits To: | LAKE PARK ROAD (FM 407) | |
| County: DENTON | CSJ: 0918- | 46-963 | | |
| City: LEWISVILLE | Desc: | CONSTRUCT TRAIL ALONG THE A-TRAIN CORRID | OOR | |
| | Request: | CANCEL PROJECT | | |
| | Comment: | RELATED TO TIP 40036/CSJ 0918-46-292 AND 54 | 094.1/CSJ 0918-46-259 | |

CURRENTLY APPROVED:

| FY | Phase | CSJ | Funding Source | Federal | State | Regional | Local | Local Cont. | Total |
|------|--------|-------------|---------------------|--------------------|------------|------------|------------------|-------------|--------------------|
| 2017 | ENG | 0918-46-963 | Cat 9 TE: | \$89,157 | \$0 | \$0 | \$22,289 | \$0 | \$111,446 |
| 2017 | CON | 0918-46-963 | Cat 9 TE: | \$1,010,443 | \$0 | \$0 | \$252,611 | \$0 | \$1,263,054 |
| 2017 | CONENG | 0918-46-963 | Cat 9 TE: | \$89,157 | \$0 | \$0 | \$22,289 | \$0 | \$111,446 |
| | | | <u>Grand Total:</u> | <u>\$1,188,757</u> | <u>\$0</u> | <u>\$0</u> | <u>\$297,189</u> | <u>\$0</u> | <u>\$1,485,946</u> |

REVISION REQUESTED:

| FY | Phase | CSJ | Funding Source | Federal | State | Regional | Local | Local Cont. | Total |
|------|--------|-------------|---------------------|------------|------------|------------|------------|-------------|------------|
| 2017 | ENG | 0918-46-963 | Cat 9 TE: | \$0 | \$0 | \$0 | \$0 | \$0 | \$0 |
| 2017 | CON | 0918-46-963 | Cat 9 TE: | \$0 | \$0 | \$0 | \$0 | \$0 | \$0 |
| 2017 | CONENG | 0918-46-963 | Cat 9 TE: | \$0 | \$0 | \$0 | \$0 | \$0 | \$0 |
| | | | <u>Grand Total:</u> | <u>\$0</u> | <u>\$0</u> | <u>\$0</u> | <u>\$0</u> | <u>\$0</u> | <u>\$0</u> |

Revisions since STTC Meeting: REVISED REQUEST FROM "CANCEL AND RECOMBINE INTO 54094/CSJ 0918-46-259" TO "CANCEL PROJECT"; REVISED COMMENTS FROM "RELATED TO TIP 40036/CSJ 0918-46-292" TO "RELATED TO TIP 40040" TO

| TIP Code: 11244.1 | Facility: FM 150 | 6 Location/Limits From: | US 81/287 |
|--------------------------|---------------------|---|------------------------|
| Impementing Agency: | TXDOT-FORT W | ORTH Location/Limits To: | WATAUGA ROAD (MCELROY) |
| County: TARRANT | CSJ: 0718-02 | 2-045 | |
| City: FORT WORTH | Desc: | WIDEN 2 TO 4 LANE DIVIDED | |
| | Request: | INCREASE CONSTRUCTION FUNDING IN FY2018 | |

CURRENTLY APPROVED:

| FY | Phase | CSJ | Funding Source | Federal | State | Regional | Local | Local Cont. | Total |
|-----------|-------|-------------|---------------------|---------------------|--------------------|------------|------------|-------------|---------------------|
| 2015 | ENG | 0718-02-045 | SBPE: | \$579,923 | \$139,481 | \$0 | \$0 | \$0 | \$719,404 |
| 2017 | ROW | 0718-02-045 | S102: | \$464,077 | \$111,619 | \$0 | \$0 | \$0 | \$575,696 |
| 2018 | CON | 0718-02-045 | Cat 7: | \$10,044,000 | \$2,511,000 | \$0 | \$0 | \$0 | \$12,555,000 |
| | | | <u>Grand Total:</u> | <u>\$11,088,000</u> | <u>\$2,762,100</u> | <u>\$0</u> | <u>\$0</u> | <u>\$0</u> | <u>\$13,850,100</u> |
| STTC APPR | OVED: | | | | | | | | |

| FY | Phase | CSJ | Funding Source | Federal | State | Regional | Local | Local Cont. | Total |
|------|-------|-------------|-----------------------------|---------------------|--------------------|------------|------------|---------------------|---------------------|
| 2015 | ENG | 0718-02-045 | SBPE: | \$579,923 | \$139,481 | \$0 | \$0 | \$0 | \$719,404 |
| 2017 | ROW | 0718-02-045 | S102: | \$464,077 | \$111,619 | \$0 | \$0 | \$0 | \$575,696 |
| 2018 | CON | 0718-02-045 | Cat 7: | \$10,044,000 | \$2,511,000 | \$0 | \$0 | \$0 | \$12,555,000 |
| 2018 | CON | 0918-02-045 | Cat 3 - Local Contribution: | \$0 | \$0 | \$0 | \$0 | \$19,445,000 | \$19,445,000 |
| | | | Phase Subtotal: | \$10,044,000 | \$2,511,000 | \$0 | \$0 | \$19,445,000 | \$32,000,000 |
| | | | <u>Grand Total:</u> | <u>\$11,088,000</u> | <u>\$2,762,100</u> | <u>\$0</u> | <u>\$0</u> | <u>\$19,445,000</u> | <u>\$33,295,100</u> |

REVISION REQUESTED:

| FY | Phase | CSJ | Funding Source | Federal | State | Regional | Local | Local Cont. | Total |
|------|-------|-------------|-----------------------------|---------------------|--------------------|------------|------------|---------------------|---------------------|
| 2015 | ENG | 0718-02-045 | SBPE: | \$579,923 | \$139,481 | \$0 | \$0 | \$0 | \$719,404 |
| 2017 | ROW | 0718-02-045 | S102: | \$464,077 | \$111,619 | \$0 | \$0 | \$0 | \$575,696 |
| 2018 | CON | 0718-02-045 | Cat 3 - Local Contribution: | \$0 | \$0 | \$0 | \$0 | \$19,445,000 | \$19,445,000 |
| 2018 | CON | 0718-02-045 | Cat 7: | \$10,044,000 | \$2,511,000 | \$0 | \$0 | \$0 | \$12,555,000 |
| | | | Phase Subtotal: | \$10,044,000 | \$2,511,000 | \$0 | \$0 | \$19,445,000 | \$32,000,000 |
| | | | Grand Total: | <u>\$11,088,000</u> | <u>\$2,762,100</u> | <u>\$0</u> | <u>\$0</u> | <u>\$19,445,000</u> | <u>\$33,295,100</u> |

Revisions since STTC Meeting: UPDATED LOCAL CONTRIBUTION FOR CONSTRUCTION CSJ FROM 0918-02-045 TO 0718-02-045

Modification #: 2017-0114

How to Read the Project Modification Listings – Transit Section

The project listing includes all projects for which Regional Transportation Council action will be requested during this Transportation Improvement Program (TIP) modification cycle. Below is a **sample** TIP modification project listing for transit projects. The fields are described below.

Implementing Agency: NORTH CENTRAL TEXAS COUNCIL OF GOVERNMENTS

Apportionment Year: FY2015 PROGRAM OF PROJECTS Modification #: 2015-0695

Request: REFINE FY2015 PROGRAM OF PROJECTS

Comment: 20,000 OF TRANSPORTATION DEVELOPMENT CREDITS (CAT 3 - TDC [MPO]) UTILIZED IN LIEU OF LOCAL MATCH AND ARE NOT CALCULATED IN FUNDING TOTAL Funding Source: TRANSIT SECTION 5310 FUNDS

UZA: DALLAS-FORT WORTH-ARLINGTON

| Currently | Approved: | | | FUNDING TA | ABLE: | | | | | |
|-----------|--|------|--------------|------------|--------------|----------|----------|--------|-----------|--------------------|
| TIP Code | DESCRIPTION | FY | PROJECT TYPE | FEDERAL | STATE | REGIONAL | LOCAL | TDC | TOTAL | |
| 12644.15 | SUPPORT TRANSIT FOR SENIORS AND INDIVIDUALS WITH DISABILITIES | 2015 | CAPITAL | \$105,426 | \$0 | \$0 | \$26,357 | 0 | \$131,783 | |
| 12678.15 | PROGRAM ADMINISTRATION | 2015 | CAPITAL | \$321,885 | \$0 | \$0 | \$0 | 0 | \$321,885 | |
| 12752.15 | MOBILITY MANAGEMENT | 2015 | CAPITAL | \$100,000 | \$0 | \$0 | \$0 | 20,000 | \$100,000 | |
| 12765.15 | OPERATING ASSISTANCE | 2015 | OPERATING | \$72,000 | \$0 | \$0 | \$72,000 | 0 | \$144,000 | _ |
| | | | TOTAL: | \$599,311 | \$0 | \$0 | \$98,357 | 20,000 | \$697,668 | _ |
| Revision | <u>Requested:</u> | | | FUNDING TA | BLE: | | | | | REVISION REQUESTED |
| TIP Code | DESCRIPTION | FY | PROJECT TYPE | FEDERAL | <u>STATE</u> | REGIONAL | LOCAL | TDC | TOTAL | BY PROJECT |
| 12644.15 | SUPPORT TRANSIT FOR SENIORS AND INDIVIDUALS WITH DISABILITIES | 2016 | CAPITAL | \$105,426 | \$0 | \$0 | \$26,357 | 0 | \$131,783 | NO CHANGE |
| 12678.15 | PROGRAM ADMINISTRATION | 2016 | CAPITAL | \$321,885 | \$0 | \$0 | \$0 | 0 | \$321,885 | NO CHANGE |
| 12752.15 | MOBILITY MANAGEMENT | 2016 | CAPITAL | \$100,000 | \$0 | \$0 | \$0 | 20,000 | \$100,000 | NO CHANGE |
| 12765.15 | OPERATING ASSISTANCE | 2016 | OPERATING | \$0 | \$0 | \$0 | \$0 | 0 | \$0 | DELETE PROJECT |
| | | | TOTAL: | \$527,311 | \$0 | \$0 | \$26,357 | 20,000 | \$553,668 | |

| IMPLEMENTING AGENCY: | Identifies the lead public agency or municipality responsible for the project. |
|--------------------------------------|---|
| APPORTIONMENT YEAR: | Identifies the apportionment year in which funds were committed to the project. |
| MODIFICATION #: | The number assigned to the modification request by North Central Texas Council of Governments (NCTCOG) staff. |
| REQUEST: | Describes the action being requested through the modification. |
| UZA: | Identifies the Urbanized Area in which the project is located. |
| COMMENT: | States any comments related to the project. |
| FUNDING SOURCE: | Identifies the sources that are used to fund the project. Chapter III of the TIP/Statewide Transportation Improvement Plan (STIP) provides descriptions of the different funding categories and outlines abbreviations commonly used for the categories: <u>http://www.nctcog.org/trans/tip/17-20/index.asp</u> |
| CURRENTLY APPROVED FUNDING TABLE: | Provides the total funding currently approved for a program of projects; incorporates total funding for projects in the program. This table will not appear for a modification that is adding a new program of projects to the TIP/STIP. |
| REVISION REQUESTED FUNDING TABLE: | Provides the total proposed funding for a program of projects as a result of the requested change; incorporates total funding for all projects in the program. |

| TIP CODE: | The number assigned to a TIP project, which is how NCTCOG identifies a project. |
|-----------------------------------|---|
| DESCRIPTION: | Identifies the scope of work that will be completed in the project. |
| FY: | Identifies the fiscal years in which the project occurs. |
| PROJECT TYPE: | Identifies if the project is a capital, operating, or planning project. |
| FUNDING TABLE: | Provides funding breakdown for funds associated with that program of projects. |
| REQUESTED REVISION BY PROJECT: | Identifies the request at the TIP Code level. |

Implementing Agency: CITY/COUNTY TRANSPORTATION

Apportionment Year FY2016 PROGRAM OF PROJECTS Modification #: 2017-0093

Request: REFINE FY2016 PROGRAM OF PROJECTS AND ADD PROJECT TO THE 2017-2020 TRANSPORTATION IMPROVEMENT PROGRAM (TIP)/STATEWIDE TRANSPORTATION IMPROVEMENT PROGRAM (STIP)

Comment: 16,920 OF TRANSPORTATION DEVELOPMENT CREDITS (CAT 3 - TDC [MPO]) UTILIZED IN LIEU OF A LOCAL MATCH AND ARE NOT CALCULATED IN FUNDING TOTAL

Funding Source: TRANSIT SECTION 5307 FUNDS

Funding Source: TRANSIT SECTION 5307 FUNDS

UZA: DALLAS-FORT WORTH-ARLINGTON

| | | | | | BLE: | FUNDING TA | | | <u>Approved:</u> | urrently |
|------------------------------|----------------------------------|------------|-----------------|-----------------|--------------|----------------------|----------------------|--------------|--|----------------------|
| | <u>TOTAL</u> | <u>TDC</u> | LOCAL | REGIONAL | <u>STATE</u> | FEDERAL | PROJECT TYPE | <u>FY</u> | DESCRIPTION | TIP Code |
|) | \$50,000 | 10,000 | \$0 | \$0 | \$0 | \$50,000 | CAPITAL | 2016 | PROJECT ADMINISTRATION | 12750.16 |
|) | \$9,600 | 1,920 | \$0 | \$0 | \$0 | \$9,600 | CAPITAL | 2016 | ACQUISITION OF SIGNAGE | 12781.16 |
|) | \$25,000 | 5,000 | \$0 | \$0 | \$0 | \$25,000 | CAPITAL | 2016 | PREVENTIVE MAINTENANCE | 12782.16 |
|) | \$84,600 | 16,920 | \$0 | \$0 | \$0 | \$84,600 | TOTAL: | | | |
| REVISION REQUESTED | | | | | BLE: | FUNDING TA | | | <u>Requested:</u> | evision |
| | TOTAL | TDC | LOCAL | REGIONAL | <u>STATE</u> | FEDERAL | PROJECT TYPE | <u>FY</u> | DESCRIPTION | TIP Code |
| <u>BY PROJECT</u> | | | | | | | | | | |
| 2 ADD PROJECT | | 0 | \$85,271 | \$0 | \$0 | \$85,271 | OPERATING | 2017 | OPERATING ASSISTANCE | 12154.16 |
| | \$170,542 | | | | \$0 \$0 | \$85,271 \$50,000 | OPERATING CAPITAL | 2017 2016 | OPERATING ASSISTANCE PROJECT ADMINISTRATION | |
| 2 ADD PROJECT | \$170,542 \$50,000 | 0 | \$85,271 | \$0 | | . , | | | | 12750.16 |
| 2 ADD PROJECT D NO CHANGE | \$170,542 \$50,000 \$9,600 | 0 | \$85,271 \$0 | \$0 \$0 | \$0 | \$50,000 | CAPITAL | 2016 | PROJECT ADMINISTRATION | 12750.16 12781.16 |

Implementing Agency: DALLAS AREA RAPID TRANSIT

Apportionment Year FY2016 PROGRAM OF PROJECTS Modification #: 2017-0094

Request: REFINE FY2016 PROGRAM OF PROJECTS

UZA: DALLAS-FORT WORTH-ARLINGTON

Comment: 202,697 OF TRANSPORTATION DEVELOPMENT CREDITS (CAT 3 - TDC [MPO]) UTILIZED IN LIEU OF A LOCAL MATCH AND ARE NOT CALCULATED IN FUNDING TOTAL

Currently Approved: FUNDING TABLE: TIP Code DESCRIPTION FY PROJECT TYPE FEDERAL STATE REGIONAL LOCAL TDC TOTAL 12028.16 SYSTEM PREVENTIVE MAINTENANCE 2016 CAPITAL \$47,499,661 \$O \$0 \$11,621,544 202,697 \$59,121,205 \$0 12415.16 ASSOCIATED TRANSIT IMPROVEMENTS 2016 CAPITAL \$563,601 \$O \$140.901 0 \$704,502 12515.16 ACQUISITION OF 2016 CAPITAL \$563,601 \$0 \$0 \$140,901 0 \$704,502 SURVEILLANCE/SECURITY EQUIPMENT **ŚO** TOTAL: \$48,626,863 \$0 \$11.903.346 202.697 \$60.530.209 **Revision Requested:** FUNDING TABLE: **REVISION REQUESTED** BY PROJECT TIP Code DESCRIPTION FY PROJECT TYPE FEDERAL STATE REGIONAL LOCAL TDC TOTAL 12028.16 SYSTEM PREVENTIVE MAINTENANCE 2016 CAPITAL \$49,566,122 \$O \$O \$12,138,160 202.697 \$61.704.282 INCREASE FUNDING 12415.16 ASSOCIATED TRANSIT IMPROVEMENTS 2016 CAPITAL \$0 \$O \$0 \$O 0 **\$0 DELETE PROJECT** 12515.16 ACQUISITION OF 2016 CAPITAL \$565.669 \$0 \$0 \$141.418 0 \$707,087 INCREASE FUNDING SURVEILLANCE/SECURITY EQUIPMENT \$0 \$12,279,578 TOTAL: \$50,131,791 **ŚO** 202.697 \$62.411.369 Revisions since STTC Meeting: REVISE FISCAL YEAR FOR 12028.16 AND 12515.16 FROM FY2017 TO FY2016

Implementing Agency: DENTON COUNTY TRANSPORTATION AUTHORITY

Apportionment Year FY2016 PROGRAM OF PROJECTS Modification #: 2017-0096

Request: REFINE FY2016 PROGRAM OF PROJECTS AND ADD PROJECTS TO THE 2017-2020 TRANSPORTATION IMPROVEMENT PROGRAM (TIP)/STATEWIDE TRANSPORTATION IMPROVEMENT PROGRAM (STIP)

UZA: DENTON-LEWISVILLE

Funding Source: TRANSIT SECTION 5307 FUNDS

| Currently | <u>Approved:</u> | | | FUNDING TA | BLE: | | | | | |
|--|---|----------------------|---------------------------------|-------------------------|-------------------|-------------------|-------------------------|-------------|--------------------------------------|---|
| <u>TIP Code</u> | DESCRIPTION | <u>FY</u> | PROJECT TYPE | FEDERAL | <u>STATE</u> | REGIONAL | LOCAL | <u>TDC</u> | <u>TOTAL</u> | |
| 12104.16 | ASSOCIATED TRANSIT IMPROVEMENTS | 2016 | CAPITAL | \$56,124 | \$0 | \$0 | \$14,031 | 0 | \$70,155 | |
| 12354.16 | ACQUISITION OF SURVEILLANCE/SECURITY EQUIPMENT | 2016 | CAPITAL | \$56,124 | \$0 | \$0 | \$14,031 | 0 | \$70,155 | |
| 12356.16 | ADA PARATRANSIT SERVICE | 2016 | CAPITAL | \$561,234 | \$0 | \$0 | \$140,309 | 0 | \$701,543 | |
| 12465.16 | OPERATING ASSISTANCE | 2016 | OPERATING | \$462,000 | \$0 | \$0 | \$462,000 | 0 | \$924,000 | |
| 12534.16 | BUS PREVENTIVE MAINTENANCE | 2016 | CAPITAL | \$1,160,834 | \$0 | \$0 | \$290,209 | 0 | \$1,451,043 | |
| 12535.16 | RAIL PREVENTIVE MAINTENANCE | 2016 | CAPITAL | \$2,750,000 | \$0 | \$0 | \$687,500 | 0 | \$3,437,500 | |
| 12558.16 | PURCHASE REPLACEMENT VEHICLES | 2016 | CAPITAL | \$453,779 | \$0 | \$0 | \$80,079 | 0 | \$533,858 | |
| | | | TOTAL | \$5,500,095 | \$0 | \$0 | \$1,688,159 | 0 | \$7,188,254 | |
| Revision | Requested: | | | FUNDING TA | <u>BLE:</u> | | | | | REVISION REQUESTED |
| TIP Code | DESCRIPTION | <u>FY</u> | PROJECT TYPE | FEDERAL | <u>STATE</u> | REGIONAL | LOCAL | <u>TDC</u> | <u>TOTAL</u> | BY PROJECT |
| 12104.16 | ASSOCIATED TRANSIT IMPROVEMENTS | 2016 | CAPITAL | \$56,124 | \$0 | \$0 | \$14,031 | 0 | \$70,155 | NO CHANGE |
| 12354.16 | ACQUISITION OF SURVEILLANCE/SECURITY EQUIPMENT | 2016 | CAPITAL | \$56,124 | \$0 | \$0 | \$14,031 | 0 | \$70,155 | NO CHANGE |
| 12256 16 | ADA PARATRANSIT SERVICE | 204.0 | CADITAL | 6564 004 | 4 - | | | _ | 4 | |
| 12550.10 | ADA PARATRANSIT SERVICE | 2016 | CAPITAL | \$561,234 | \$0 | \$0 | \$140,309 | 0 | Ş701,543 | NO CHANGE |
| | OPERATING ASSISTANCE | 2016 | OPERATING | \$561,234 \$462,000 | \$0 \$0 | \$0 \$0 | \$140,309 \$462,000 | 0 | . , | NO CHANGE |
| 12465.16 | | | | . , | 1 - | | . , | | \$924,000 | |
| 12465.16 12534.16 | OPERATING ASSISTANCE | 2016 | OPERATING | \$462,000 | \$0 | \$0 | \$462,000 | 0 | \$924,000 \$0 | NO CHANGE |
| 12465.16 12534.16 12535.16 | OPERATING ASSISTANCE BUS PREVENTIVE MAINTENANCE | 2016 2016 | OPERATING CAPITAL | \$462,000 \$0 | \$0 \$0 | \$0 \$0 | \$462,000 \$0 | 0 | \$924,000 \$0 \$0 | NO CHANGE DELETE PROJECT |
| 12465.16 12534.16 12535.16 12558.16 | OPERATING ASSISTANCE BUS PREVENTIVE MAINTENANCE RAIL PREVENTIVE MAINTENANCE | 2016 2016 2016 | OPERATING CAPITAL CAPITAL | \$462,000 \$0 \$0 | \$0 \$0 \$0 | \$0 \$0 \$0 | \$462,000 \$0 \$0 | 0 0 0 | \$924,000 \$0 \$0 \$586,992 | NO CHANGE DELETE PROJECT DELETE PROJECT |

Revisions since STTC Meeting: REVISE FISCAL YEAR FOR 12558.16 FROM FY2017 TO FY2016

Implementing Agency: NORTH CENTRAL TEXAS COUNCIL OF GOVERNMENTS

Apportionment Year FY2016 PROGRAM OF PROJECTS Modification #: 2017-0097

Request: REFINE FY2016 PROGRAM OF PROJECTS

UZA: DALLAS-FORT WORTH-ARLINGTON

Comment: 399,918 OF TRANSPORTATION DEVELOPMENT CREDITS (CAT 3 - TDC [MPO]) UTILIZED IN LIEU OF A LOCAL MATCH AND ARE NOT CALCULATED IN FUNDING TOTAL

Funding Source: TRANSIT SECTION 5307 FUNDS

| Currently | Approved: | | | FUNDING TA | BLE: | | | | | |
|-----------------|-------------------------------|-----------|--------------|----------------|--------------|-----------------|--------------|------------|--------------|---------------------------|
| <u>TIP Code</u> | DESCRIPTION | <u>FY</u> | PROJECT TYPE | FEDERAL | <u>STATE</u> | REGIONAL | <u>LOCAL</u> | <u>TDC</u> | <u>TOTAL</u> | |
| 12206.16 | PROJECT ADMINISTRATION | 2016 | CAPITAL | \$751,472 | \$0 | \$0 | \$0 | 150,295 | \$751,472 | |
| 12575.16 | OPERATING ASSISTANCE | 2016 | OPERATING | \$375,000 | \$0 | \$0 | \$375,000 | 0 | \$750,000 | |
| 12576.16 | PURCHASE REPLACEMENT VEHICLES | 2016 | CAPITAL | \$1,208,546 | \$0 | \$0 | \$0 | 181,282 | \$1,208,546 | |
| 12783.16 | PURCHASE EXPANSION VEHICLES | 2016 | CAPITAL | \$441,209 | \$0 | \$0 | \$0 | 66,182 | \$441,209 | |
| | | | TOTAL | : \$2,776,227 | \$0 | \$0 | \$375,000 | 397,759 | \$3,151,227 | |
| Revision | <u>Requested:</u> | | | FUNDING TA | <u>BLE:</u> | | | | | REVISION REQUESTED |
| <u>TIP Code</u> | DESCRIPTION | <u>FY</u> | PROJECT TYPE | FEDERAL | <u>STATE</u> | REGIONAL | LOCAL | <u>TDC</u> | <u>TOTAL</u> | BY PROJECT |
| 12206.16 | PROJECT ADMINISTRATION | 2016 | CAPITAL | \$762,268 | \$0 | \$0 | \$0 | 152,454 | \$762,268 | INCREASE FUNDING |
| 12575.16 | OPERATING ASSISTANCE | 2016 | OPERATING | \$0 | \$0 | \$0 | \$0 | 0 | \$0 | DELETE PROJECT |
| 12576.16 | PURCHASE REPLACEMENT VEHICLES | 2016 | CAPITAL | \$1,208,546 | \$0 | \$0 | \$0 | 181,282 | \$1,208,546 | NO CHANGE |
| 12783.16 | PURCHASE EXPANSION VEHICLES | 2016 | CAPITAL | \$441,209 | \$0 | \$0 | \$0 | 66,182 | \$441,209 | NO CHANGE |
| | | | TOTAL: | \$2,412,023 | \$0 | \$0 | \$0 | 399,918 | \$2,412,023 | |

Revisions since STTC Meeting: REVISE FISCAL YEAR FOR 12206.16 FROM FY2017 TO FY2016

Implementing Agency: PUBLIC TRANSIT SERVICES

Apportionment Year FY2016 PROGRAM OF PROJECTS Modification #: 2017-0098

Request: ADD PROJECT TO THE 2017-2020 TRANSPORTATION IMPROVEMENT PROGRAM (TIP)/STATEWIDE TRANSPORTATION IMPROVEMENT PROGRAM (STIP)

UZA: DALLAS-FORT WORTH-ARLINGTON

Comment: 193,280 OF TRANSPORTATION DEVELOPMENT CREDITS (CAT 3 - TDC [MPO]) UTILIZED IN LIEU OF A LOCAL MATCH AND ARE NOT CALCULATED IN FUNDING TOTAL

Funding Source: TRANSIT SECTION 5307 FUNDS

| Currently | Approved: | | | FUNDING TA | BLE: | | | | | |
|-----------|---|-----------|--------------|----------------|--------------|-----------------|--------------|------------|--------------|---------------------------|
| TIP Code | DESCRIPTION | <u>FY</u> | PROJECT TYPE | FEDERAL | <u>STATE</u> | REGIONAL | <u>LOCAL</u> | <u>TDC</u> | <u>TOTAL</u> | |
| 12247.16 | PROJECT ADMINISTRATION | 2016 | CAPITAL | \$70,000 | \$0 | \$0 | \$0 | 14,000 | \$70,000 | |
| 12567.16 | ACQUISITION OF SOFTWARE | 2016 | CAPITAL | \$500,000 | \$0 | \$0 | \$0 | 100,000 | \$500,000 | |
| 12666.16 | MOBILITY MANAGEMENT | 2016 | CAPITAL | \$30,000 | \$0 | \$0 | \$0 | 6,000 | \$30,000 | |
| 12696.16 | PREVENTIVE MAINTENANCE | 2016 | CAPITAL | \$252,000 | \$0 | \$0 | \$0 | 50,400 | \$252,000 | |
| 12710.16 | ACQUISITION OF SIGNAGE | 2016 | CAPITAL | \$14,400 | \$0 | \$0 | \$0 | 2,880 | \$14,400 | |
| 12789.16 | ACQUISITION OF FARE COLLECTION EQUIPMENT | 2016 | CAPITAL | \$100,000 | \$0 | \$0 | \$0 | 20,000 | \$100,000 | |
| | | | TOTAL: | \$966,400 | \$0 | \$0 | \$0 | 193,280 | \$966,400 | |
| Revision | Requested: | | | FUNDING TA | BLE: | | | | | REVISION REQUESTED |
| TIP Code | DESCRIPTION | <u>FY</u> | PROJECT TYPE | FEDERAL | STATE | REGIONAL | LOCAL | <u>TDC</u> | TOTAL | BY PROJECT |
| 12246.16 | OPERATING ASSISTANCE | 2017 | OPERATING | \$53,666 | \$0 | \$0 | \$53,666 | 0 | \$107,332 | ADD PROJECT |
| 12247.16 | PROJECT ADMINISTRATION | 2016 | CAPITAL | \$70,000 | \$0 | \$0 | \$0 | 14,000 | \$70,000 | NO CHANGE |
| 12567.16 | ACQUISITION OF SOFTWARE | 2016 | CAPITAL | \$500,000 | \$0 | \$0 | \$0 | 100,000 | \$500,000 | NO CHANGE |
| 12666.16 | MOBILITY MANAGEMENT | 2016 | CAPITAL | \$30,000 | \$0 | \$0 | \$0 | 6,000 | \$30,000 | NO CHANGE |
| 12696.16 | PREVENTIVE MAINTENANCE | 2016 | CAPITAL | \$252,000 | \$0 | \$0 | \$0 | 50,400 | \$252,000 | NO CHANGE |
| 12710.16 | ACQUISITION OF SIGNAGE | 2016 | CAPITAL | \$14,400 | \$0 | \$0 | \$0 | 2,880 | \$14,400 | NO CHANGE |
| 12789.16 | ACQUISITION OF FARE COLLECTION EQUIPMENT | 2016 | CAPITAL | \$100,000 | \$0 | \$0 | \$0 | 20,000 | \$100,000 | NO CHANGE |
| | | | TOTAL: | \$1,020,066 | \$0 | \$0 | \$53,666 | 193,280 | \$1,073,732 | |

Implementing Agency: STAR TRANSIT

Apportionment Year FY2016 PROGRAM OF PROJECTS Modification #: 2017-0100

Request: REFINE FY2016 PROGRAM OF PROJECTS AND ADD PROJECTS TO THE 2017-2020 TRANSPORTATION IMPROVEMENT PROGRAM (TIP)/STATEWIDE TRANSPORTATION IMPROVEMENT PROGRAM (STIP)

UZA: DALLAS-FORT WORTH-ARLINGTON

Funding Source: TRANSIT SECTION 5307 FUNDS

Comment: 204,200 OF TRANSPORTATION DEVELOPMENT CREDITS (CAT 3 - TDC [MPO]) UTILIZED IN LIEU OF A LOCAL MATCH AND ARE NOT CALCULATED IN FUNDING TOTAL

| Currently | Approved: | | | FUNDING TA | BLE: | | | | | |
|-----------------|--|------------|------------------|----------------|--------------|-----------------|--------------|------------|---------------|-----------------------------|
| <u>TIP Code</u> | DESCRIPTION | <u>FY</u> | PROJECT TYPE | FEDERAL | <u>STATE</u> | REGIONAL | LOCAL | <u>TDC</u> | <u>TOTAL</u> | |
| 12241.16 | PROJECT ADMINISTRATION | 2016 | CAPITAL | \$288,000 | \$0 | \$0 | \$0 | 57,600 | \$288,000 | |
| 12627.16 | PREVENTIVE MAINTENANCE | 2016 | CAPITAL | \$468,000 | \$0 | \$0 | \$0 | 93,600 | \$468,000 | |
| 12716.16 | ACQUISITION OF SIGNAGE | 2016 | CAPITAL | \$40,000 | \$0 | \$0 | \$0 | 8,000 | \$40,000 | |
| 12717.16 | MOBILITY MANAGEMENT | 2016 | CAPITAL | \$75,000 | \$0 | \$0 | \$0 | 15,000 | \$75,000 | |
| 12741.16 | OPERATING ASSISTANCE-JARC | 2016 | OPERATING | \$350,000 | \$0 | \$0 | \$350,000 | 0 | \$700,000 | |
| 12790.16 | ACQUISITION OF MISCELLANEOUS EQUIPMENT | 2016 | CAPITAL | \$150,000 | \$0 | \$0 | \$0 | 30,000 | \$150,000 | |
| | | | TOTA | : \$1,371,000 | \$0 | \$0 | \$350,000 | 204,200 | \$1,721,000 | |
| Revision | Requested: | | | FUNDING TAE | <u>BLE:</u> | | | | | REVISION REQUESTED |
| TIP Code | DESCRIPTION | <u>FY</u> | PROJECT TYPE | FEDERAL | <u>STATE</u> | REGIONAL | LOCAL | <u>TDC</u> | TOTAL | BY PROJECT |
| 12151.16 | OPERATING ASSISTANCE | 2017 | OPERATING | \$349,352 | \$0 | \$0 | \$349,352 | 0 | \$698,704 | ADD PROJECT |
| 12241.16 | PROJECT ADMINISTRATION | 2016 | CAPITAL | \$308,000 | \$0 | \$0 | \$0 | 61,600 | \$308,000 | INCREASE FUNDING |
| 12484.16 | ACQUISITION OF SOFTWARE | 2017 | CAPITAL | \$25,000 | \$0 | \$0 | \$0 | 5,000 | \$25,000 | ADD PROJECT |
| 12627.16 | PREVENTIVE MAINTENANCE | 2016 | CAPITAL | \$573,000 | \$0 | \$0 | \$0 | 114,600 | \$573,000 | INCREASE FUNDING |
| 12716.16 | ACQUISITION OF SIGNAGE | 2016 | CAPITAL | \$40,000 | \$0 | \$0 | \$0 | 8,000 | \$40,000 | NO CHANGE |
| 12717.16 | MOBILITY MANAGEMENT | 2016 | CAPITAL | \$75,000 | \$0 | \$0 | \$0 | 15,000 | \$75,000 | NO CHANGE |
| 12741.16 | OPERATING ASSISTANCE-JARC | 2016 | OPERATING | \$350,000 | \$0 | \$0 | \$350,000 | 0 | \$700,000 | NO CHANGE |
| 12790.16 | ACQUISITION OF MISCELLANEOUS EQUIPMENT | 2016 | CAPITAL | \$0 | \$0 | \$0 | \$0 | 0 | \$0 | DELETE PROJECT |
| | | | TOTAL | \$1,720,352 | \$0 | \$0 | \$699,352 | 204,200 | \$2,419,704 | |
| Revisions si | nce STTC Meeting: REVISE FISCAL YEA | R FOR 1224 | 1.16 AND 12627.1 | 6 FROM FY2017 | TO FY2016 | | | | | |
| | | | | | _ | | | | | |
| Implement | ing Agency: DALLAS AREA RAPID TRAN | SIT | | | Apportionm | ent Year FY201 | L6 PROGRAM O | F PROJECTS | ivioairicatio | n #: 2017-0101 |
| Request: | ADD PROJECT TO THE 2017-2020 TRA PROGRAM (STIP) | ANSPORTAT | ION IMPROVEMEN | T PROGRAM (TIP |)/STATEWIDE | TRANSPORTAT | ION IMPROVEN | 1ENT | UZA: DALLAS | -FORT WORTH-ARLINGTON |
| | | | | | | | | | Funding Sourc | e: TRANSIT SECTION 5309 FUN |

| Revision Requested: | | | FUNDING TA | BLE: | | REVISION REQUESTED | | | |
|---|-----------|--------------|----------------|--------------|-----------------|---------------------------|------------|--------------------------|------------|
| TIP Code DESCRIPTION | <u>FY</u> | PROJECT TYPE | FEDERAL | <u>STATE</u> | REGIONAL | LOCAL | <u>TDC</u> | <u>TOTAL</u> | BY PROJECT |
| 12802.16 RED & BLUE LINE PLATFORM EXTENSIONS | 2017 | CAPITAL | \$9,590,381 | \$0 | \$0 | \$9,590,381 | 0 | \$19,180,762 ADD PROJECT | |
| | | TOTAL: | \$9,590,381 | \$0 | \$0 | \$9,590,381 | 0 | \$19,180,762 | |

Implementing Agency: FORT WORTH TRANSPORTATION AUTHORITY

Apportionment Year FY2015 PROGRAM OF PROJECTS Modification #: 2017-0102

Request: ADD PROJECT TO THE 2017-2020 TRANSPORTATION IMPROVEMENT PROGRAM (TIP) /STATEWIDE TRANSPORTATION IMPROVEMENT PROGRAM (STIP)

UZA: DALLAS-FORT WORTH-ARLINGTON

Funding Source: TRANSIT SECTION 5309 FUNDS

| | | | | | | | | | • | |
|-----------------|---|-----------|--------------------|-----------------------|--------------|-----------------|----------------|------------|---------------|-------------------------------|
| Revision | Requested: | | | FUNDING TAE | <u>BLE:</u> | | | | | REVISION REQUESTED |
| TIP Code | DESCRIPTION | <u>FY</u> | PROJECT TYPE | FEDERAL | <u>STATE</u> | REGIONAL | LOCAL | <u>TDC</u> | <u>TOTAL</u> | BY PROJECT |
| 12804.15 | TEXRAIL COMMUTER RAIL | 2017 | CAPITAL | \$50,000,000 | \$0 | \$0 | \$20,000,000 | 0 | \$70,000,000 | ADD PROJECT |
| | | | TOTAL | \$50,000,000 | \$0 | \$0 | \$20,000,000 | 0 | \$70,000,000 | |
| Implement | ting Agency: FORT WORTH TRANSPORTA | TION AUT | HORITY | | Apportionm | ent Year FY20 | 16 PROGRAM OF | PROJECTS | Modificatio | n #: 2017-0105 |
| Request: | ADD PROJECT TO THE 2017-2020 TRAN PROGRAM (STIP) | ISPORTAT | ION IMPROVEMEN | T PROGRAM (TIP |)/STATEWIDE | TRANSPORTA | TION IMPROVEM | ENT | UZA: DALLAS | FORT WORTH-ARLINGTON |
| Comment: | 100,309 OF TRANSPORTATION DEVELC CALCULATED IN FUNDING TOTAL | PMENT C | REDITS (CAT 3 - TD | C [MPO]) UTILIZE | D IN LIEU OF | A LOCAL MATC | CH AND ARE NOT | | Funding Sourc | e: TRANSIT SECTION 5310 FUNDS |
| Currently | Approved: | | | FUNDING TA | BLE: | | | | | |
| TIP Code | DESCRIPTION | FY | PROJECT TYPE | FEDERAL | STATE | REGIONAL | LOCAL | <u>TDC</u> | TOTAL | |
| 12649.16 | PURCHASE OF SERVICE | 2016 | CAPITAL | \$200,000 | \$0 | \$0 | \$0 | 40,000 | \$200,000 | |
| | | | TOTAL | .: \$20 0, 000 | \$0 | \$0 | \$0 | 40,000 | \$200,000 | |
| Revision | Requested: | | | FUNDING TAE | BLE: | | | | | REVISION REQUESTED |
| TIP Code | DESCRIPTION | <u>FY</u> | PROJECT TYPE | FEDERAL | <u>STATE</u> | REGIONAL | LOCAL | <u>TDC</u> | <u>TOTAL</u> | BY PROJECT |
| 12649.16 | PURCHASE OF SERVICE | 2016 | CAPITAL | \$200,000 | \$0 | \$0 | \$0 | 40,000 | \$200,000 | NO CHANGE |
| 12806.16 | RIDES TO WELLNESS | 2017 | CAPITAL | \$429,045 | \$0 | \$0 | \$127,500 | 60,309 | \$556,545 | ADD PROJECT |
| | | | TOTAL | \$629,045 | \$0 | \$0 | \$127,500 | 100,309 | \$756,545 | |
| Dovisions si | nee STTC Meeting: DECUEST TO ADD A | | | | | | | | | |

Revisions since STTC Meeting: REQUEST TO ADD A NEW PROJCT HAS BEEN WITHDRAWN

Implementing Agency: NORTH CENTRAL TEXAS COUNCIL OF GOVERNMENTS

Apportionment Year FY2014 PROGRAM OF PROJECTS Modification #: 2017-0106

Request: REFINE FY2014 PROGRAM OF PROJECTS AND ADD PROJECT TO THE 2017-2020 TRANSPORTATION IMPROVEMENT PROGRAM (TIP)/STATEWIDE TRANSPORTATION IMPROVEMENT PROGRAM (STIP)

UZA: DENTON-LEWISVILLE

| Funding Source: | TRANSIT SECTION 5310 FUN | DS |
|-----------------|--|----------|
| runung source. | THE REAL PROPERTY AND A DECEMPTION OF A DECEMP | <u> </u> |

| Currently | <u>Approved:</u> | | | FUNDING TA | <u>BLE:</u> | | | | | |
|---|--|---|---|--|---|---|--|---------------------------|--|---|
| TIP Code | DESCRIPTION | <u>FY</u> | PROJECT TYPE | FEDERAL | <u>STATE</u> | REGIONAL | LOCAL | <u>TDC</u> | <u>TOTAL</u> | |
| 12646.14 | SUPPORT TRANSIT FOR SENIORS AND INDIVIDUALS WITH DISABILITIES | 2016 | CAPITAL | \$105,130 | \$0 | \$0 | \$26,283 | 0 | \$131,413 | |
| 12677.14 | PROGRAM ADMINISTRATION | 2016 | CAPITAL | \$19,114 | \$0 | \$0 | \$0 | 0 | \$19,114 | |
| | | | TOTAL: | \$124,244 | \$0 | \$0 | \$26,283 | 0 | \$150,527 | |
| Revision | <u>Requested:</u> | | | FUNDING TAI | <u>BLE:</u> | | | | | REVISION REQUESTED |
| TIP Code | DESCRIPTION | <u>FY</u> | PROJECT TYPE | FEDERAL | <u>STATE</u> | REGIONAL | LOCAL | <u>TDC</u> | <u>TOTAL</u> | BY PROJECT |
| 12646.14 | SUPPORT TRANSIT FOR SENIORS AND INDIVIDUALS WITH DISABILITIES | 2016 | CAPITAL | \$0 | \$0 | \$0 | \$0 | 0 | \$0 | DELETE PROJECT |
| 12677.14 | PROGRAM ADMINISTRATION | 2016 | CAPITAL | \$19,114 | \$0 | \$0 | \$0 | 0 | \$19,114 | NO CHANGE |
| 12808.14 | MOBILITY MANAGEMENT | 2017 | CAPITAL | \$105,130 | \$0 | \$0 | \$26,283 | 0 | \$131,413 | ADD PROJECT |
| | | | TOTAL: | \$124,244 | \$0 | \$0 | \$26,283 | 0 | \$150,527 | |
| Request: | | TS | | MPO]) UTILIZEE | | | l6 program of AND ARE NOT | I NOVEOID | UZA: DALLAS- | n #: 2017-0107 FORT WORTH-ARLINGTON e: TRANSIT SECTION 5310 FUN |
| Request: Comment: | REFINE FY2016 PROGRAM OF PROJECT 35,000 OF TRANSPORTATION DEVELO CALCULATED IN FUNDING TOTAL | TS | | |) IN LIEU OF A | | | I NOVEOID | UZA: DALLAS- | FORT WORTH-ARLINGTON |
| Request: Comment: Currently | REFINE FY2016 PROGRAM OF PROJECT 35,000 OF TRANSPORTATION DEVELO CALCULATED IN FUNDING TOTAL | TS PMENT CR | EDITS (CAT 3 - TDC [| FUNDING TA |) IN LIEU OF A | LOCAL MATCH | AND ARE NOT | | UZA: DALLAS | FORT WORTH-ARLINGTON |
| Request: Comment: Currently <u>TIP Code</u> | REFINE FY2016 PROGRAM OF PROJECT 35,000 OF TRANSPORTATION DEVELO CALCULATED IN FUNDING TOTAL Approved: DESCRIPTION | TS PMENT CR <u>FY</u> | EDITS (CAT 3 - TDC [PROJECT TYPE | FUNDING TA | D IN LIEU OF A BLE: STATE | LOCAL MATCH <u>REGIONAL</u> | AND ARE NOT | <u>TDC</u> | UZA: DALLAS: Funding Source | FORT WORTH-ARLINGTON |
| Request: Comment: Currently <u>TIP Code</u> | REFINE FY2016 PROGRAM OF PROJECT 35,000 OF TRANSPORTATION DEVELO CALCULATED IN FUNDING TOTAL | TS PMENT CR | EDITS (CAT 3 - TDC [| FUNDING TA |) IN LIEU OF A | LOCAL MATCH | AND ARE NOT | | UZA: DALLAS | |
| Request: Comment: Currently <u>TIP Code</u> 12644.16 | REFINE FY2016 PROGRAM OF PROJECT 35,000 OF TRANSPORTATION DEVELO CALCULATED IN FUNDING TOTAL Approved: <u>DESCRIPTION</u> SUPPORT TRANSIT FOR SENIORS AND | TS PMENT CR <u>FY</u> | EDITS (CAT 3 - TDC [PROJECT TYPE | FUNDING TA | D IN LIEU OF A BLE: STATE | LOCAL MATCH <u>REGIONAL</u> | AND ARE NOT | <u>TDC</u> | UZA: DALLAS: Funding Source | FORT WORTH-ARLINGTON |
| Request: Comment: Currently <u>TIP Code</u> 12644.16 | REFINE FY2016 PROGRAM OF PROJECT 35,000 OF TRANSPORTATION DEVELO CALCULATED IN FUNDING TOTAL Approved: DESCRIPTION SUPPORT TRANSIT FOR SENIORS AND INDIVIDUALS WITH DISABILITIES | TS PMENT CR <u>FY</u> 2016 | REDITS (CAT 3 - TDC [PROJECT TYPE CAPITAL CAPITAL | FUNDING TA FEDERAL \$879,078 | D IN LIEU OF A BLE: STATE \$0 | LOCAL MATCH REGIONAL \$0 | AND ARE NOT <u>LOCAL</u> \$219,770 | <u>TDC</u> 0 | UZA: DALLAS- Funding Sourc <u>TOTAL</u> \$1,098,848 | FORT WORTH-ARLINGTON |
| Request: Comment: Currently <u>TIP Code</u> 12644.16 12678.16 | REFINE FY2016 PROGRAM OF PROJECT 35,000 OF TRANSPORTATION DEVELO CALCULATED IN FUNDING TOTAL Approved: DESCRIPTION SUPPORT TRANSIT FOR SENIORS AND INDIVIDUALS WITH DISABILITIES | TS PMENT CR <u>FY</u> 2016 | REDITS (CAT 3 - TDC [PROJECT TYPE CAPITAL CAPITAL | FUNDING TA FEDERAL \$879,078 \$321,885 | D IN LIEU OF A BLE: \$0 \$0 \$0 \$0 | LOCAL MATCH REGIONAL \$0 \$0 | AND ARE NOT <u>LOCAL</u> \$219,770 \$0 | <u>TDC</u> 0 0 | UZA: DALLAS- Funding Sourc <u>TOTAL</u> \$1,098,848 \$321,885 | FORT WORTH-ARLINGTON |
| Request: Comment: Currently <u>TIP Code</u> 12644.16 12678.16 Revision | REFINE FY2016 PROGRAM OF PROJECT 35,000 OF TRANSPORTATION DEVELO CALCULATED IN FUNDING TOTAL Approved: <u>DESCRIPTION</u> SUPPORT TRANSIT FOR SENIORS AND INDIVIDUALS WITH DISABILITIES PROGRAM ADMINISTRATION | TS PMENT CR <u>FY</u> 2016 | REDITS (CAT 3 - TDC [PROJECT TYPE CAPITAL CAPITAL | FUNDING TA FEDERAL \$879,078 \$321,885 \$1,200,963 | D IN LIEU OF A BLE: \$0 \$0 \$0 \$0 | LOCAL MATCH REGIONAL \$0 \$0 | AND ARE NOT <u>LOCAL</u> \$219,770 \$0 | <u>TDC</u> 0 0 | UZA: DALLAS- Funding Sourc <u>TOTAL</u> \$1,098,848 \$321,885 | FORT WORTH-ARLINGTON P: TRANSIT SECTION 5310 FUN |
| Request: Comment: Currently <u>TIP Code</u> 12644.16 12678.16 Revision <u>TIP Code</u> | REFINE FY2016 PROGRAM OF PROJECT 35,000 OF TRANSPORTATION DEVELO CALCULATED IN FUNDING TOTAL Approved: DESCRIPTION SUPPORT TRANSIT FOR SENIORS AND INDIVIDUALS WITH DISABILITIES PROGRAM ADMINISTRATION Requested: | TS PMENT CR <u>FY</u> 2016 2016 | PROJECT TYPE CAPITAL CAPITAL TOTAL | FUNDING TA FEDERAL \$879,078 \$321,885 \$1,200,963 FUNDING TAI | D IN LIEU OF A BLE: \$0 \$0 \$0 \$0 \$0 BLE: \$0 \$0 \$0 \$0 \$0 \$0 \$0 \$0 \$0 \$0 \$0 \$0 \$0 | LOCAL MATCH REGIONAL \$0 \$0 \$0 | AND ARE NOT <u>LOCAL</u> \$219,770 \$0 \$219,770 | <u>TDC</u> 0 0 0 | UZA: DALLAS- Funding Source <u>TOTAL</u> \$1,098,848 \$321,885 \$1,420,733 <u>TOTAL</u> | FORT WORTH-ARLINGTON TRANSIT SECTION 5310 FUN REVISION REQUESTED |
| Request: Comment: Currently <u>TIP Code</u> 12644.16 12678.16 Revision <u>TIP Code</u> 12644.16 | REFINE FY2016 PROGRAM OF PROJECT 35,000 OF TRANSPORTATION DEVELO CALCULATED IN FUNDING TOTAL Approved: DESCRIPTION SUPPORT TRANSIT FOR SENIORS AND INDIVIDUALS WITH DISABILITIES PROGRAM ADMINISTRATION Requested: DESCRIPTION SUPPORT TRANSIT FOR SENIORS AND | TS PMENT CR 2016 2016 <u>FY</u> | PROJECT TYPE CAPITAL CAPITAL CAPITAL TOTAL: | FUNDING TA FEDERAL \$879,078 \$321,885 \$1,200,963 FUNDING TAI FEDERAL | D IN LIEU OF A BLE: \$0 \$0 \$0 BLE: STATE | LOCAL MATCH REGIONAL \$0 \$0 REGIONAL | AND ARE NOT LOCAL \$219,770 \$0 \$219,770 LOCAL | TDC 0 0 0 TDC | UZA: DALLAS- Funding Source <u>TOTAL</u> \$1,098,848 <u>\$321,885</u> \$1,420,733 <u>TOTAL</u> \$1,252,478 | FORT WORTH-ARLINGTON TRANSIT SECTION 5310 FUN REVISION REQUESTED BY PROJECT |

Implementing Agency: DALLAS AREA RAPID TRANSIT

Apportionment Year FY2016 PROGRAM OF PROJECTS Modification #: 2017-0109

Request: INCREASE FUNDING BY \$2,902,041 SECTION 5337 (\$2,321,633 FEDERAL AND \$580,408 LOCAL) FOR A REVISED AUTHORIZED FUNDED AMOUNT OF \$25,857,614 (\$20,686,091 FEDERAL AND \$5,171,523 LOCAL)

UZA: DALLAS-FORT WORTH-ARLINGTON

Funding Source: TRANSIT SECTION 5337 FUNDS

| Currently | Approved: | | | FUNDING TA | BLE: | | | | | |
|-----------|-----------------------------|-----------|--------------|-----------------|--------------|-----------------|-------------|------------|--------------|---------------------------|
| TIP Code | DESCRIPTION | <u>FY</u> | PROJECT TYPE | FEDERAL | <u>STATE</u> | REGIONAL | LOCAL | <u>TDC</u> | <u>TOTAL</u> | |
| 12471.16 | RAIL PREVENTIVE MAINTENANCE | 2016 | CAPITAL | \$18,364,458 | \$0 | \$0 | \$4,591,115 | 0 | \$22,955,573 | |
| | | | ΤΟΤΑ | L: \$18,364,458 | \$0 | \$0 | \$4,591,115 | 0 | \$22,955,573 | |
| Revision | Requested: | | | FUNDING TA | <u>BLE:</u> | | | | | REVISION REQUESTED |
| TIP Code | DESCRIPTION | <u>FY</u> | PROJECT TYPE | FEDERAL | <u>STATE</u> | REGIONAL | LOCAL | <u>TDC</u> | <u>TOTAL</u> | BY PROJECT |
| 12471.16 | RAIL PREVENTIVE MAINTENANCE | 2017 | CAPITAL | \$20,686,091 | \$0 | \$0 | \$5,171,523 | 0 | \$25,857,614 | INCREASE FUNDING |
| | | | TOTAL | : \$20,686,091 | \$0 | \$0 | \$5,171,523 | 0 | \$25,857,614 | |

Implementing Agency: FORT WORTH TRANSPORTATION AUTHORITY

Modification #: 2017-0110 Apportionment Year FY2016 PROGRAM OF PROJECTS

INCREASE FUNDING BY \$466,587 SECTION 5337 (\$373,269 FEDERAL AND \$93,318 LOCAL) FOR A REVISED AUTHORIZED FUNDING AMOUNT Request: **UZA:** DALLAS-FORT WORTH-ARLINGTON OF \$3,645,762 (\$2,916,609 FEDERAL AND \$729,153 LOCAL)

Funding Source: TRANSIT SECTION 5337 FUNDS

| Currently | Approved: | | | FUNDING TA | BLE: | | | | | |
|-----------|-----------------------------|-----------|--------------|----------------|--------------|-----------------|-----------|------------|--------------|---------------------------|
| TIP Code | DESCRIPTION | <u>FY</u> | PROJECT TYPE | FEDERAL | <u>STATE</u> | REGIONAL | LOCAL | <u>TDC</u> | <u>TOTAL</u> | |
| 12462.16 | RAIL PREVENTIVE MAINTENANCE | 2016 | CAPITAL | \$2,543,340 | \$0 | \$0 | \$635,835 | 0 | \$3,179,175 | |
| | | | TOTAL | : \$2,543,340 | \$0 | \$0 | \$635,835 | 0 | \$3,179,175 | |
| Revision | Requested: | | | FUNDING TA | <u>BLE:</u> | | | | | REVISION REQUESTED |
| TIP Code | DESCRIPTION | <u>FY</u> | PROJECT TYPE | FEDERAL | <u>STATE</u> | REGIONAL | LOCAL | <u>TDC</u> | TOTAL | BY PROJECT |
| 12462.16 | RAIL PREVENTIVE MAINTENANCE | 2016 | CAPITAL | \$2,916,609 | \$0 | \$0 | \$729,153 | 0 | \$3,645,762 | INCREASE FUNDING |
| | | | TOTAL: | \$2,916,609 | \$0 | \$0 | \$729,153 | 0 | \$3,645,762 | |

Revisions since STTC Meeting: REVISE FISCAL YEAR FROM FY2017 TO FY2016

Implementing Agency: FORT WORTH TRANSPORTATION AUTHORITY

Apportionment Year FY2016 PROGRAM OF PROJECTS Modification #: 2017-0129

Request: ADD PROJECT TO THE 2017-2020 TRANSPORTATION IMPROVEMENT PROGRAM (TIP) /STATEWIDE TRANSPORTATION IMPROVEMENT PROGRAM (STIP)

UZA: DALLAS-FORT WORTH-ARLINGTON

Funding Source: TRANSIT SECTION 5309 FUNDS

| Revision Requested: | | | | ABLE: | REVISION REQUESTED | | | | |
|--------------------------------|-----------|--------------|----------------|--------------|---------------------------|--------------|------------|---------------|-------------|
| TIP Code DESCRIPTION | <u>FY</u> | PROJECT TYPE | FEDERAL | <u>STATE</u> | <u>REGIONAL</u> | LOCAL | <u>TDC</u> | <u>TOTAL</u> | BY PROJECT |
| 12804.16 TEXRAIL COMMUTER RAIL | 2017 | CAPITAL | 100,000,000 | \$72,908,796 | \$0 | \$25,400,000 | 0 | \$198,308,796 | ADD PROJECT |
| | | TOTAL | : 100,000,000 | \$72,908,796 | \$0 | \$25,400,000 | 0 | \$198,308,796 | |



The Transportation Policy Body for the North Central Texas Council of Governments (Metropolitan Planning Organization for the Dallas-Fort Worth Region)

TO: Regional Transportation Council

DATE: October 7, 2016

- FROM: Dan Kessler Assistant Director of Transportation
- SUBJECT: Modifications to the <u>FY2016 and FY2017 Unified Planning Work Program</u> for Regional Transportation Planning

The <u>Unified Planning Work Program for Regional Transportation Planning</u> (UPWP) is required by federal and State transportation planning regulations and provides a summary of the transportation and related air quality planning tasks to be conducted by Metropolitan Planning Organization (MPO) staff. The FY2016 and FY2017 UPWP identifies the activities to be carried out between October 1, 2015, and September 30, 2017.

Listed below, and in the following attachment, are proposed modifications to the FY2016 and FY2017 UPWP. Included in these amendments are new initiatives, project modifications, and funding adjustments. The proposed modifications were presented to the public during the September 12, 14 and 20 public meetings. The Surface Transportation Technical Committee took action at its September 23, 2016, meeting to recommend Regional Transportation Council approval.

Transportation Planning Funds (TPF) Budget Modifications

As a result of NCTCOG's FY2017 budget development, funding adjustments to Transportation Planning Fund projects are being proposed to reflect a reallocation of resources for FY2017. These changes are highlighted in the table below.

| | | | 2-Year Totals | | | | |
|---------|--|-------------|------------------|-----------|--|--|--|
| Subtask | Subtask Title | Current | Current Proposed | | | | |
| 1.01 | Community Outreach | \$1,897,000 | \$1,943,000 | \$46,000 | | | |
| 1.02 | Program Administration | \$4,249,000 | \$4,260,000 | \$11,000 | | | |
| 1.03 | Advanced Fiscal Management and Information Systems | \$0 | \$0 | \$0 | | | |
| 1.04 | Computer System Administration and Application Coordination | \$1,451,000 | \$1,541,000 | \$90,000 | | | |
| 1.05 | Quality Control and Field Operations | \$0 | \$0 | \$0 | | | |
| | Subtask 1 - Administration and Management | \$7,597,000 | \$7,744,000 | \$147,000 | | | |

FY2016 and FY2017 Allocation of Transportation Planning Funds

| O la facada | | | 2-Year Totals | |
|-------------|--|-------------|---------------|-------------|
| Subtask | Subtask Title | Current | Proposed | Variance |
| 2.01 | Travel Forecasting Support | \$1,994,000 | \$1,892,000 | (\$102,000) |
| 2.02 | Transportation Data Management | \$332,000 | \$334,000 | \$2,000 |
| 2.03 | Demographic Data and Forecasts Subtask 2 - Transportation Data Development | \$1,007,000 | \$1,011,000 | \$4,000 |
| | and Maintenance | \$3,333,000 | \$3,237,000 | (\$96,000) |
| 3.01 | Transportation Project Programming | \$1,448,000 | \$1,673,000 | \$225,000 |
| 3.02 | Regional Air Quality Planning | \$825,000 | \$823,000 | (\$2,000) |
| 3.03 | Air Quality Management and Operations | \$0 | \$0 | \$0 |
| 3.04 | Transportation and Air Quality Communications | \$0 | \$0 | \$0 |
| 3.05 | Public Transportation Planning and Management Studies | \$1,860,000 | \$1,859,000 | (\$1,000) |
| 3.06 | Transit Operations | \$0 | \$0 | \$0 |
| | Subtask 3 - Short-range Planning and Programming, and Air Quality and Transit Operations | \$4,133,000 | \$4,355,000 | \$222,000 |
| 4.01 | Metropolitan Transportation Planning | \$1,846,000 | \$1,771,000 | (\$75,000) |
| 4.02 | Financial Forecasting and Strategies | \$204,000 | \$217,000 | \$13,000 |
| 4.03 | Coordination of Transportation and Environmental Planning Processes | \$163,000 | \$207,000 | \$44,000 |
| 4.04 | Ensuring Nondiscrimination and Environmental Justice in MPO Planning/Program Activities | \$81,000 | \$104,000 | \$23,000 |
| 4.05 | Performance-Based Planning Coordination | \$0 | \$50,000 | \$50,000 |
| | Subtask 4 - Metropolitan Transportation Plan | \$2,294,000 | \$2,349,000 | \$55,000 |

FY2016 and FY2017 Allocation of Transportation Planning Funds (continued)

| Subtask | Subtask Title | 2-Year Totals | | |
|---------|--|---------------|--------------|------------|
| | | Current | Proposed | Variance |
| 5.01 | Regional Transportation Studies | \$742,000 | \$709,000 | (\$33,000) |
| 5.02 | Subarea Studies and Local Government Assistance | \$988,000 | \$935,000 | (\$53,000) |
| 5.03 | Land-Use/Transportation Initiatives | \$447,000 | \$474,000 | \$27,000 |
| 5.04 | Capital and Operational Asset Management System | \$271,000 | \$280,000 | \$9,000 |
| 5.05 | Congestion Management Planning and Operations | \$562,000 | \$782,000 | \$220,000 |
| 5.06 | Regional Freight Planning | \$0 | \$0 | \$0 |
| 5.07 | Transportation System Security and Emergency Preparedness | \$66,000 | \$66,000 | \$0 |
| 5.08 | Roadway and Railroad Safety | \$374,000 | \$394,000 | \$20,000 |
| 5.09 | Regional Aviation Planning and Education | \$153,000 | \$126,000 | (\$27,000) |
| 5.10 | Regional Military and Community Coordination | \$0 | \$0 | \$0 |
| 5.11 | Regional Job Opportunity Pilot Program | \$0 | \$0 | \$0 |
| 5.12 | University Partnership Program | \$250,000 | \$250,000 | \$0 |
| | Subtask 5 - Special Studies and System Operations | \$3,853,000 | \$4,016,000 | \$163,000 |
| | Funding Totals | \$21,210,000 | \$21,701,000 | \$491,000 |

FY2016 and FY2017 Allocation of Transportation Planning Funds (continued)

Non-TPF Budget Modifications

In addition to the adjustments proposed above for Transportation Planning Funds, adjustments are also proposed to other funding sources as a result of NCTCOG's FY2017 budget process. Affected funding sources include Federal Highway Administration, Surface Transportation Block Grant Program (formerly known as Surface Transportation Program—Metropolitan Mobility), Congestion Mitigation and Air Quality Improvement Program, Texas Department of Transportation, Texas Commission on Environmental Quality, Regional Toll Revenue, NCTCOG Local, and other local funds. The resulting funding for each subtask by funding source is included in the attached funding summary tables.

TPF Modifications

- 1.02 Program Administration (Move audio/visual support to Subtask 1.04, Computer System Administration and Application Coordination)
- 1.04 Computer System Administration and Application Coordination (Include audio/visual support, moved from Subtask 1.02, and include ability to lease equipment, such as text and image scanners, in addition to the ability to purchase)
- 3.05 Public Transportation Planning and Management Studies Denton County Transportation Authority - DCTA Comprehensive Service Analysis (Update text to reflect that consultant assistance may be utilized)
- 4.03 Coordination of Transportation and Environmental Planning Processes Quantifying Benefits of Stewardship Efforts (New initiative – add project and program \$100,000 TPF to quantify quality-of-life benefits and return on investment for pursuing environmental stewardship activities, and support stewardship education.
- 4.05 Performance-based Planning Coordination (New initiative add project and program \$50,000 TPF to support the coordination of performance-based planning activities to meet federal and state regulations)
- 5.05 Congestion Management Planning and Operations Automated Vehicles: Planning (New initiative add project and program \$150,000 TPF to support planning activities associated with the arrival of automated vehicles and their impact on the transportation system)

Other Funding Source Modifications

- 2.02 Transportation Data Management Data-Supported Transportation Operations and Planning (D-STOP) in the Dallas-Fort Worth Area (Program \$75,000 RTC Local funds for the second year of a University Partnership Program project on Travel Modeling in an Era of Connected and Automated Transportation Systems)
- 3.03 Air Quality Management and Operations Technology Improvements (Update text to reflect that consultant assistance may be utilized)
- 3.03 Air Quality Management and Operations Technology Improvements (Add \$45,613 TCEQ funds to support Denton Independent School District school bus replacements awarded under the Clean Fleets North Texas 2015 Call for Projects)
- 3.03 Air Quality Management and Operations Demonstration Programs (Update text to reflect University Partnership Program assistance and inclusion of a report on technology improvement programs targeting diesel vehicles)

- 3.06 Transit Operations FTA Urban Funding Grant Administration (Update text to reflect the use of Transportation Development Credits as a source of match funds)
- 5.01 Regional Transportation Studies Corridor Studies/Environmental Study Support (Add \$50,000 TxDOT funds and update text to move US 380 and SH 190 East Branch projects from TPF-funded initiatives to Other Funding Sources, as a result of the receipt of funding from TxDOT to conduct these two studies)
- 5.03 Land-use/Transportation Initiatives Sustainable Development Initiatives (Add \$40,000 RTC Local funds to support consultant work activities on the Northwest Highway and Preston Center Area Plan)
- 5.03 Land-use/Transportation Initiatives Bicycle and Pedestrian Engineering (New initiative add project and program \$200,000 CMAQ and \$50,000 local funds for the preliminary engineering of the Midlothian-to-Waxahachie Regional Veloweb Shared-use Path and NCTCOG staff oversight activities)
- 5.05 Congestion Management Planning and Operations Value Pricing Pilot Project (Program remaining \$134,000 FHWA funds and \$33,500 local funds from grant award, and update text to include the use of consultant assistance)
- 5.05 Congestion Management Planning and Operations Automated Vehicles: Development and Deployment (New initiative – add project and program \$400,000 STBGP [formerly known as STP-MM] funds, \$50,000 RTC Local funds and Transportation Development Credits to support the development and deployment of automated vehicles)
- 5.06 Regional Freight Planning (Update text to include development of a Freight Mobility Plan, outreach and educational programs, and use of consultant assistance)

The following modifications have previously been approved by the Regional Transportation Council or NCTCOG Executive Board, or are already included in the Transportation Improvement Program:

Other Funding Source Modifications

- 1.03 Advanced Fiscal Management and Information Systems Grant Management Streamlining (Update text to reflect enhanced outreach efforts to potential bidders/consultants)
- 1.05 Quality Control and Field Operations (Program \$15,265 RTC Local funds and update text to reflect use of RTC Local funds)
- 3.01 Transportation Project Programming Regional Project Tracking, Monitoring, Assessment, and Software Development Project (Add \$244,000 RTR funds and update text to reflect use of Regional Toll Revenue funds)

- 3.04 Transportation and Air Quality Communication Air Quality Public Education and Communication (Program \$92,442 RTC Local funds and update text to reflect use of RTC Local funds)
- 4.03 Coordination of Transportation and Environmental Planning Processes Environmental Stewardship Program (New initiative add project and program \$1.25 Million RTR funds and \$312,500 local funds to implement projects that enhance the natural environment)
- 4.03 Coordination of Transportation and Environmental Planning Processes Army Corps of Engineers Section 404 and 408 Permitting (Add \$250,000 RTR funds to expedite permits)
- 5.01 Regional Transportation Studies Strategic Corridor Initiatives (Program additional \$1,177,500 STBGP [formerly known as STP-MM] funds to support efforts in the Collin County Strategic Transportation Initiative)
- 5.01 Regional Transportation Studies High-speed Rail (Program \$3 Million RTR funds and update text to reflect the conduct of station area studies and the utilization of consultant assistance)
- 5.05 Congestion Management Planning and Operations Transportation System Management and Operations (Replace CMAQ funding with \$640,000 STBGP [formerly known as STP-MM] funds, add \$160,000 TxDOT funds, and update text to include outreach activities and the use of consultant assistance)
- 5.05 Congestion Management Planning and Operations Marketing Efforts for the DFW Connector Pilot Program (New initiative add project and program \$300,000 RTR funds to test strategies to increase toll tag usage in the DFW Connector Corridor)
- 5.05 Congestion Management Planning and Operations Regional Trip Reduction Program (Update text to reflect use of consultant assistance)
- 5.11 Regional Job Opportunity Pilot Program Highway Construction Labor Preparation and DBE Contractor Mentoring (Add \$75,000 RTR, \$13,400 RTC Local funds, and \$128,600 STBGP [formerly known as STP-MM] funds and update text to include use of Regional Toll Revenue funds, RTC Local funds, and Transportation Development Credits)

Please contact Vickie Alexander or me at (817) 695-9240 if you have any questions or comments regarding these proposed modifications to the FY2016 and FY2017 UPWP prior to the Regional Transportation Council meeting. A request for approval will be made at the meeting.

jh Attachment

AMENDMENT #4 TO THE FY2016 AND FY2017 UNIFIED PLANNING WORK PROGRAM

1.02 Program Administration

Transportation Planning Funds

This subtask is ongoing throughout both FY2016 and FY2017, providing administrative and legal support to the transportation planning process. It includes preparation and revision of the Unified Planning Work Program; financial management activities; support to policy and technical committees; processing of professional development opportunities; personnel activities, including costs associated with recruitment of new staff members (e.g., advertising, travel and relocation expenses); and general office management. Oversight of the University Partnership Program (UPP) is also contained within this subtask. The UPP is a partnership between NCTCOG and select universities in Texas that utilizes faculty and students to help carry out specific transportation and air quality planning projects identified in the UPWP or to facilitate NCTCOG's participation in specific university projects that may have an application benefit to NCTCOG. In addition, this subtask also includes NCTCOG staff support for activities of the Association of Metropolitan Planning Organizations (AMPO) and Texas Metropolitan Planning Organizations (TEMPO). Anticipated products include:

- FY2016 and FY2017 Unified Planning Work Program modifications, as necessary;
- Annual performance and expenditure reports for FY2015 and FY2016;
- FY2018 and FY2019 Unified Planning Work Program;
- Assistance to the Texas Transportation Commission, as requested;
- Participation on and support for special task forces;
- Enhancement and maintenance of fiscal management information systems;
- FY2017 and FY2018 operating budgets;
- Executed contracts and/or agreements and amendments;
- Eligible and accurate billings within identified budgets;
- Leasehold improvements for staff office space or the Transportation Council Room, if necessary;
- Personnel and recruitment activities;
- Appropriate office accommodations, including provision of consumable supplies and furniture;
- Monthly meetings of the Regional Transportation Council and Surface Transportation Technical Committee, as well as periodic meetings of the RTC subcommittees and workshops;
- Appropriate audio/visual support for meetings, webcasts, teleconferences, and video conferences, including_Upgraded audio/video equipment for the Transportation Council Room (audio/video equipment is listed in Exhibit II-1 of Subtask 1.04);
- Hosting and provision of training opportunities for local government, transportation providers, and planning agency staff;
- Project topics for participation in the UPP; and

• NCTCOG representation at AMPO and TEMPO meetings.

1.03 Advanced Fiscal Management and Information Systems

Grant Management Streamlining

Other Funding Sources

This subtask is a multi-year effort ongoing throughout both FY2016 and FY2017 for the development of enhanced policies and procedures supporting the fiscal management, risk management, and administration of transportation projects. It includes development of procedures, tools, and other resources to streamline and integrate management activities for effective planning and implementation, including departmental policies and procedures for grant management, pre-award activities and development of new projects including assessing risk and determining appropriate mitigating factors to control risk, and program oversight coordination. Surface Transportation Program-Metropolitan Mobility funds, Regional Transportation Council Local funds, and other local funds, as well as Transportation Development Credits support the activities conducted under this subtask. Anticipated products include:

- Enhanced fiscal information systems for compilation and maintenance of project data;
- Procedures and tools to assess risk for NCTCOG grant applications and potential subrecipients to apply appropriate mitigating factors to minimize the risk;
- Trainings to disseminate new Uniform Guidance for staff, subrecipients and contractors;
- Enhanced outreach efforts to potential bidders/consultants;
- Reports and other tools to monitor and track project status and scheduled administrative actions; and
- Standardized format for documentation of processes and workflow.

1.04 Computer System Administration and Application Coordination

Computer Resource Management and Equipment Purchases

Transportation Planning Funds

This subtask is ongoing throughout FY2016 and FY2017. It includes various **audio/video**, computer, and computer-related system maintenance functions, as well as software and hardware purchases **or leases**. As NCTCOG continues with the production of travel forecasts using the enhanced TransCAD model in a desktop computer/file and network server environment internal to the agency and the data acquisition and storage of Intelligent Transportation System (ITS) data by wire, additional computer hardware will be required. This will consist of desktop microcomputers, application groups of new TransCAD computers, expansion of the amount of high-speed on-line data storage, network interconnection support, and additional software. Consultant assistance may be pursued to assist with this task. The list of equipment and software purchases for which Transportation Planning Funds will be utilized is provided as Exhibit II-1. Anticipated products include:

• Replacement of computers that are out of warranty;

- Extension of computer warranties to five years for computers not out of warranty; and
- Software ordered-; and
- Appropriate audio/visual support for meetings, webcasts, teleconferences, and video conferences.

EXHIBIT II-1

PLANNED COMPUTER SOFTWARE AND EQUIPMENT PURCHASES/LEASES USING TRANSPORTATION PLANNING FUNDS

| QUANTITY | DESCRIPTION | ESTIMATED PRICE |
|----------|---|--------------------|
| 40 | Microcomputer systems (desktops, portable, tablet) | \$100,000 |
| 5 | Laser printers for network group usage | \$ 20,000 |
| 4 | High-end modeling computers | \$ 60,000 |
| 2 | Expansions of network high-speed data storage | \$ 100,000 |
| 10 | Voice-over-Internet-Protocol (VoIP) phone devices, including accessories such as microphones for conference phones or hands-free devices. | \$ 5,000 |
| | Other computer hardware items, replacements, accessories, and upgrades (for example, text and image scanners, hard drives, additional RAM, monitors/televisions, video cards, digital data tapes, network cards, network cabling, warranty extensions) | \$37,500 |
| | Licenses to traffic simulation and assignment software packages (two "TransModeler" and one "DTA" dynamic) | \$ 20,000 |
| | Two years of software support by Caliper and specific renewal for 50 TransCAD licenses | \$150,000 |
| | Microsoft Structured Query Language (MS-SQL) Database software, interface and connections between the regional ITS fiber optic wide-area network and local area network (LAN) interconnections for use with the regional Intelligent Transportation System (ITS) projects to supplement the present ITS server | \$ 30,000 |
| | Software purchases/upgrades (for example, the current or higher versions of: SPSS and Adobe licenses), software/services, cable service, application subscriptions, advanced mapping/presentation software, and software support renewals - Other | \$ 60,000 |

| QUANTITY | DESCRIPTION | ESTIMATED PRICE |
|----------|--|--------------------|
| 1 | Network storage device and supporting software | \$400,000 |
| | Audio/video equipment for the Transportation Council Room (Subtask 1.02) | \$100,000 |

1.05 Quality Control and Field Operations

Other Funding Sources

As various transportation-related projects are implemented throughout the region, staff will monitor grant-funded activities to ensure compliance by conducting quality control activities and on-site inspections, as needed. The goal of this subtask is to verify information provided by a performing party to ensure grant-funded activities are carried out in accordance with the performing party agreement. Field inspections of sub-grantees will be conducted by staff to verify compliance with various grant requirements, which may include, but are not limited to, documenting retired vehicles/equipment, inspecting replacement vehicle/equipment purchases, verifying construction completion, recording digital images for documentation purposes, and reviewing sub-grantee records. If deficiencies are discovered through this process, staff will work with the sub-grantee(s) in order to bring them into compliance or recommend further enforcement if unable to resolve. This subtask is ongoing throughout FY2016 and FY2017 and will be supported through Congestion Mitigation and Air Quality Improvement Program and Regional **Transportation Council Local** funds, and Transportation Development Credits. Anticipated products include:

- Reports on grant-funded activities;
- Pictures of field inspections;
- Summaries on overall sub-grantee compliance; and
- Letters to sub-grantees regarding compliance status.

3.01 Transportation Project Programming

Regional Project Tracking, Monitoring, Assessment, and Software Development Project

Other Funding Sources

A series of improvements to the transportation project information system (TIP database) will continue. The goal of this project is to enable the tracking of projects by individual phase including the cost, funding, start date, and completion date of each project phase. This project was originally created in response to the federally mandated year of expenditure/total project cost requirements, as well as the increased complexity involved with funding, tracking, and monitoring transportation projects. Creation and expansion of this data management system will reduce administrative project review time and increase the availability of timely project information. This project is funded with STP-MM funds, Regional Toll Revenue funds, and Transportation

Development Credits. Anticipated products include work on the interactive, Web-based interfaces noted below:

- Enhancements to the TIP modification submittal interface and full deployment of the TIP modification editing module in FY2016;
- Deployment of additional TIP database modules including: development of future TIP documents, tracking of transit projects, tracking of project status, GIS mapping, and funding obligations; significant progress anticipated in FY2016 and FY2017.

3.03 Air Quality Management and Operations

Technology Improvements

Other Funding Sources

Technology improvements are achieved through programs, often implemented through regional funding opportunities, which enhance the use of cleaner, sustainable, more fuel-efficient vehicles, equipment, and technologies. Activities may be comprised of accelerated fleet replacement; vehicle emissions repairs; engine repowers, upgrades, and retrofits; alternative fuels and vehicles; advanced truck technologies; idle-reduction technologies; and other low-energy use technologies. Staff efforts under this element include not only award of funds, but also monitoring of grant-funded activities to ensure adherence to reporting and project fulfillment. Work also includes promotion of relevant funding initiatives available from other agencies who offer funding programs, such as the US Environmental Protection Agency (EPA) or the Texas Commission on Environmental Quality (TCEQ); in this case, staff works to improve awareness of such programs among local vehicle or equipment owners to ensure that the region is competitive in seeking and receiving funds. This work element will be supported through Congestion Mitigation and Air Quality Improvement Program (CMAQ) funds, Surface Transportation Program-Metropolitan Mobility (STP-MM) funds, US EPA funds, the TCEQ funds, Regional Transportation Council (RTC) Local funds, other local funds, Transportation Development Credits, and private funding sources. Consultant assistance may be used. This element is ongoing throughout FY2016 and FY2017. Anticipated products include:

- Competitive grant applications to seek additional funds to further leverage Calls for Projects (CFPs) and technology implementation efforts;
- Open competitive CFPs to select eligible technology projects for implementation, which may include vehicle or equipment repair, replacement, repower, retrofit, idle reduction technologies, refueling infrastructure, or other emissions reduction technologies;
- Development of a revolving loan program to fund emission-reduction strategies;
- Executed subgrantee agreements;
- Implemented technology projects, including installation of electrified parking space technology at trucking terminals;
- Technology project reimbursements;
- Report on funded grant activities; and
- Resources to assist vehicle/equipment owners in identifying potential technology improvements and related financial assistance.

Demonstration Programs

Other Funding Sources

These types of programs investigate methods to reduce fuel use and emissions not only through emissions testing, but also through activity and behavior modifications. Typically, these programs seek to demonstrate the benefit and feasibility of potential or conceptual measures for greater implementation. Projects may include both light- and heavy-duty vehicles, non-road equipment, and energy conservation techniques. NCTCOG may seek assistance from consultants, or **universities through the University Partnership Program**, for data collection and/or analysis. This work element will be supported through STP-MM funds, CMAQ funds, and RTC Local funds, and Transportation Development Credits. This element is ongoing throughout FY2016 and FY2017. Anticipated products include:

- Feasibility studies on existing or new programs, including enhanced inspection and maintenance (I/M) programs;
- Vehicle deployment pilot program to encourage the purchase and use of low-emitting vehicles through partnerships and opportunities for individuals to experience Alternative Fuel Vehicles (AFV) first-hand;
- Educational campaign to reduce idling at school campuses, including before and after studies utilizing remote sensing technology;
- Evaluation of emissions reductions by using technology to determine heavy-duty diesel vehicle compliance, giving heavy-duty trucks the ability to bypass weigh stations;
- Heavy-duty vehicle weigh-in-motion evaluation to reduce emissions by using technology to determine vehicle compliance;
- Reports including outcomes and follow-up related to various pilot programs or demonstration projects and technology improvement programs targeting diesel vehicles; and
- Promotion of the US Green Building Council Leadership in Energy and Environmental Design Clean Construction Pilot Credit.

3.04 Transportation and Air Quality Communications

Air Quality Public Education and Communication

Other Funding Sources

The North Central Texas Council of Governments will continue to implement a general public awareness campaign that encourages public participation and support of key elements in the State Implementation Plan and other air quality improvement strategies, as well as the reduction of energy use. This work element will be supported though Congestion Mitigation and Air Quality Improvement Program (CMAQ) funds, Surface Transportation Program—Metropolitan Mobility (STP-MM) funds, **Regional Transportation Council Local funds**, Transportation Development Credits, and other funding sources. Consultant assistance and paid media will be utilized when needed. This element is ongoing throughout FY2016 and FY2017. Anticipated products include:

• A regional general public air quality and energy conservation campaign, utilizing communication strategies including, but not limited to, Web site, paid media, social and electronic media, videos, and outreach/assemblies;

- Integrated campaign resources for use by local governments, the business community, and other interested parties;
- Regional growth of overall efforts through regular meetings and conference calls with the Air Quality Public Relations Task Force (AQPRTF) and other partners including State, federal and local air quality alliances about the campaign and other air quality education initiatives;
- AQPRTF partner recognition;
- New partners for the Air North Texas campaign;
- Purchase and use of electronic equipment and devices for outreach; and
- Communication and marketing services for local governments, as well as other NCTCOG Transportation Department programs/campaigns.

3.05 Public Transportation Planning and Management Studies

Denton County Transportation Authority (DCTA) Comprehensive Service Analysis

Transportation Planning Funds

The Denton County Transportation Authority will conduct a Comprehensive Service Analysis in FY2016 and FY2017. Staff will provide technical assistance supporting DCTA's project. **Consultant assistance may be utilized.** Anticipated products include:

• Assistance with demand modeling, ridership projections, financial modeling, and technical analysis.

3.06 Transit Operations

FTA Urban Funding Grant Administration

Other Funding Sources

This implementation activity is ongoing throughout FY2016 and FY2017, supporting all responsibilities NCTCOG assumes as the designated recipient for Federal Transit Administration (FTA) grant funds received for urbanized areas in the region. General responsibilities include program administration, project implementation, grant management and program oversight for all subgrantees who receive funds through the Bus and Bus Facilities Program, Congestion Mitigation and Air Quality (CMAQ) Improvement Program, Enhanced Mobility of Seniors and Individuals with Disabilities Program, Job Access/Reverse Commute Program, New Freedom Program and the Urbanized Area Formula Program. Federal Transit Administration funds Regional Transportation Council Local funds, and-local funds, and Transportation Development Credits will support these activities. Consultant assistance will be used. Anticipated products include:

- FY2016 and FY2017 funding allocations;
- Calls for Projects;
- Grant and agreement management;

- Funding disbursement of reimbursable project expenses to subgrantees;
- Implementation of a vehicle lease program;
- Submittal of coordinated reports on behalf of subgrantees; and
- Procurements for services and equipment, including buses, on behalf of subgrantees.

4.03 Coordination of Transportation and Environmental Planning Processes

Environmental Stewardship Program

Other Funding Sources

The Regional Transportation Council approved Regional Toll Revenue funds to implement projects that enhance the natural environment. During FY2017, the "Environmental Stewardship Program" will fund efforts to restore or conserve surface waters, including wetlands; plant trees in locations where they will provide an environmental benefit; develop an online tool to track the location of trees; and educate members of the private sector about environmental stewardship actions they can take. The Program also will seek donations from the private sector to promote additional environmental stewardship activities. Anticipated products include:

- Agreements with external partners;
- Case studies of best practices;
- Glossary of environmental stewardship terms;
- Workshops promoting private-sector environmental stewardship activities;
- GIS Tree Tracker Website;
- Mobile-device Tree Tracker application; and
- Meeting summaries and presentations.

Quantifying Benefits of Environmental Stewardship Efforts

Transportation Planning Funds

Environmental stewardship efforts can generate quality-of-life benefits for humans and a return on investment (ROI) for entities that pursue these strategies. There are existing methods to quantify these benefits of stewardship efforts. Staff will work with conservation partners to inventory environmental stewardship ROI methods and apply these calculations to sample stewardship projects in the region to describe the economic and quality-of-life benefits that were created. These findings will help support the Education Campaign that is part of the Environmental Stewardship Program. Anticipated products include:

- Presentations to municipalities;
- Recommendations for future action; and
- Draft and final reports.

4.05 Performance-Based Planning Coordination

Transportation Planning Funds

Recent federal and state regulations call for increased emphasis on performance-based planning to ensure the most beneficial transportation projects and programs are implemented. While data-driven decision making has been a cornerstone of the region's planning processes, this subtask will provide for the coordination of this commitment. Throughout FY2017, work efforts will support both short- and long-range transportation planning efforts. The focus of this subtask will be the continued coordination of data-driven planning activities between staff, regional transportation partners, elected officials, and the public. Activities will include review of evolving rules and regulations related to performance-based planning, as well as oversight of data collection, analysis, and processes to support performance-based planning efforts in the metropolitan transportation planning process. Anticipated products include:

- Documentation and presentation materials for stakeholder meetings;
- Maps and databases;
- Documentation of analysis methodologies; and
- Documentation of decision-making processes.

5.01 Regional Transportation Studies

Corridor Studies/Environmental Study Support

Transportation Planning Funds

The following is a list of roadway and rail corridor studies in the Dallas-Fort Worth area that may require environmental analysis or other feasibility assistance and would be funded with Transportation Planning Funds. These studies will be conducted based on regional priorities, schedules of partner transportation agencies, and staff and funding availability. This list is not exhaustive of all potential corridor studies, but is included as a guide for projects on which assistance is currently ongoing or is anticipated.

- IH 35W Tarrant/Denton County
- US 80 Dallas/Kaufman County
- IH 30 Tarrant County
- IH 30 Dallas/Hunt County
- IH 35E Dallas County
- Loop 9
- SH 161
- SH 190 East Branch
- US 75 Dallas/Collin County
- IH 820 West Tarrant County
- IH 30/IH 20 Parker County

- SH 199 Tarrant County (north of IH 820)
- IH 345
- IH 35E Ellis County
- IH 820/US 287 Tarrant County
- SH 170
- US 380 Collin County

Other Funding Sources

The following projects will be completed using Texas Department of Transportation funds.

- US 75 Dallas/Collin County
- US 80/IH 635
- City Map (Downtown Dallas Freeway Coordination Study)
- Southern Gateway (US 67/IH 35E)
- SH 190 East Branch
- US 380 Collin County

High Speed Rail

Other Funding Sources

NCTCOG staff will provide support to TxDOT, TxDOT consultants and private-sector teams for work activities related to high and higher speed passenger rail within the Dallas-Fort Worth Planning Area Boundary. NCTCOG work activities will be supported with STP-MM funds, Regional Toll Revenue funds, and Transportation Development Credits. Efforts may include all activities associated with planning and implementation of high or higher speed passenger rail in the Dallas-Fort Worth region, as well as activities related to connecting the Dallas-Fort Worth region to other metropolitan areas. Consultant assistance may be used. RTC Local funds will be used to support project-related travel expenses associated with the Dallas to Fort Worth corridor.

The following products will be delivered during FY2016 and FY2017 as the result of work done on this project:

- Various maps identifying Dallas-Fort Worth region alternatives and Regional Transportation Council policies; and
- Development of ridership modeling analyses for various high speed rail alignments and station locations; and
- Three final reports for station area planning and alignment refinement study efforts that will include maps and analyses indicating recommended rail alignments, station locations, station design features and land uses associated with high-speed passenger rail systems in the Dallas-Fort Worth region. Final report recommendations will be used to further the efforts in the project's Environmental Impact Statement process.

5.03 Land-use/Transportation Initiatives

Bicycle and Pedestrian Engineering

Other Funding Sources

Staff will oversee the preliminary engineering of the Midlothian-to-Waxahachie Regional Veloweb Shared-Use Path from the existing Waxahachie city trail in Getzendaner Park east of IH35E to near downtown Midlothian. Coordination efforts will include the City of Midlothian, the City of Waxahachie, Ellis County, North Central Texas Council of Governments (NCTCOG), Texas Department of Transportation (TXDOT), and the Union Pacific Railroad (UPRR). Congestion Mitigation and Air Quality Improvement Program funds and local funds will be used to support engineering activities, and Surface Transportation Program—Metropolitan Mobility funds will be used for staff oversight activities. Anticipated products include:

- 15 percent design development schematic;
- Environmental report;
- Estimate of probable construction cost; and
- Construction phasing plan by jurisdiction.

5.05 Congestion Management Planning and Operations

Transportation System Management and Operations

Other Funding Sources

This program also uses Surface Transportation Program—Metropolitan Mobility (STP-MM) funds, Federal Highway Administration (FHWA) funds, <u>Congestion Mitigation and Air Quality</u> <u>Improvement Program (CMAQ) funds</u>, Regional Transportation Council (RTC) Local funds, Texas Department of Transportation funds, and Transportation Development Credits to support activities in this area. **Consultant assistance will be utilized.** Anticipated products through the use of these dollars include:

- Agreements for regional communication, infrastructure, and information sharing, including The Memorandum of Understanding (MOU) between the Dallas-Fort Worth Regional Intelligent Transportation System (ITS) partner agencies;
- Identification and documentation of standards for interagency communication of data and video, and the implementation of Center-to-Center-related software and requirements to facilitate information sharing between agencies;
- Update of the Regional ITS Architecture and development of associated plans and documents;
- Identification of needed ITS integration;
- Collection and verification of data, ensuring that devices and systems are operated and maintained at a level to detect and report accurate information (i.e., speeds, counts, and other data items);

- Evaluation, improvement, and implementation of the 511DFW System with outreach and communications planning, and advertising and marketing services to enhance public awareness and use of 511DFW; and
- Review of statements of consistency with the Regional ITS Architecture.

Value Pricing Pilot Program

Other Funding Sources

The Value Pricing Pilot Program will establish local programs and gather information about the role that various types of value pricing methods can play in improving the efficiency of transportation systems and in dealing with congestion, pollution, energy, and other problems related to automobile use in congested areas. This pilot program will be implemented on the IH 30 test corridor, which is the region's permanent test corridor. This project will utilize funding from the Federal Highway Administration and contributions from local partners. **Consultant assistance may be utilized.** Anticipated products include:

- Implementation of a pilot to develop incentives to change travel behavior such as mode and time of travel;
- Evaluation of the effectiveness of several types of incentives encouraging drivers to seek alternatives to driving alone or during the peak periods;
- Use of technology to collect actual travel patterns to determine how managed lanes impact all users, including low-income populations; and
- Coordination with partner agencies.

Regional Trip Reduction and Vanpool Programs

Other Funding Sources

These programs are ongoing throughout FY2016 and FY2017. Both programs are designed to reduce employee commute vehicle trips. The Regional Trip Reduction Program (RTRP) is voluntary and aimed at educating private and public employers in the region, with 100 or more employees, about available Travel Demand Management (TDM) programs and strategies that reduce single-occupancy vehicle (SOV) trips for work purposes. The strategies promoted under the RTRP include rideshare (carpool and vanpool) programs, telecommuting and flexible work-hour programs, transit pass subsidies, bicycling and similar strategies. The Try Parking It website, <u>www.tryparkingit.com</u>, the region's ride-matching and commute tracking application is a major component of the RTRP. The newest addition to the RTRP offerings is <u>www.DFWConnectARide.com</u>, the region's first casual carpooling Web site. DFW Connect-A-Ride was developed as part of the Value Pricing Pilot Program along IH 30.

The Regional Vanpool Program is one of the major rideshare programs for trip reduction, providing a "shared ride" alternative to SOV travel for commuters traveling long distances or in areas with limited or no fixed-route service. The current Regional Vanpool Program is operated by Dallas Area Rapid Transit (DART), the Fort Worth Transportation Authority (The T), and the Denton County Transportation Authority (DCTA).

Surface Transportation Program—Metropolitan Mobility (STP-MM) funds, local funds, and Transportation Development Credits will be utilized for these programs. NCTCOG staff will provide management and oversight of the programs. **Consultant assistance will be utilized**. Anticipated products include:

- Direct employer outreach to educate employers on available TDM strategies and assist them in establishing and/or strengthening alternate commute programs in the workplace;
- Maintenance of the RTRP performance database;
- Updated and improved functionality of the Try Parking It Web site;
- Promotion of NCTCOG's Try Parking It Web site and DFW Connect-A-Ride Web site to increase the number of users in the programs;
- Coordination of vanpool budget and invoice activities;
- Quarterly Regional Transit Coordination meetings with Dallas Area Rapid Transit (DART), the Fort Worth Transportation Authority (FWTA), and the Denton County Transportation Authority (DCTA); and
- Monitoring and publication of ridership, VMT reduced, and emission reductions performance measures.

Automated Vehicles: Planning

Transportation Planning Funds

This program is ongoing throughout FY2017 providing planning for the arrival of automated vehicles and determining the impact of such vehicles on the transportation system. Strategies include analyzing the impact of automated vehicles and monitoring legal development relating to automated vehicles. Anticipated products include:

- Support for existing NCTCOG programs, including transportation planning and modeling;
- Monitoring of automated vehicle laws and policies;
- Establishment of information clearinghouse for region on automated vehicle issues; and
- Liaison on automated vehicle issues with public and private parties.

Automated Vehicles: Development and Deployment

Other Funding Sources

This program is ongoing throughout FY2017 providing for the development and deployment of automated vehicles. Strategies include building an open data infrastructure to support safe deployment of automated vehicles and encouraging shared mobility transportation models to deliver more mobility to more people in the region more cost-effectively. This program uses Surface Transportation Program—Metropolitan Mobility

funds, Regional Transportation Council Local funds and Transportation Development Credits to support activities in this area. Anticipated products include:

- An open data infrastructure for use by automated vehicles;
- Support for shared mobility service delivery models, especially those that increase average vehicle occupancy;
- Development and deployment of automated vehicle technologies in the region; and
- Liaison to the Smart City/Smart State program.

Marketing Efforts for the DFW Connector Pilot Program

Other Funding Sources

The DFW Connector Pilot Program will test strategies to increase TollTag usage in the DFW Connector corridor. Strategies will be tested independently to determine the relative success in increasing TollTag usage that can be applied to other corridors in the region. The strategies will be closely coordinated with the North Texas Tollway Authority, which will be responsible for implementing many of the strategies. Some strategies will be implemented only in targeted areas, which will be zip codes with a high number of ZipCash customers in low- to moderate-income areas. Anticipated strategies include TollPerks for new TollTag customers, prize giveaways, preloaded TollTag sales at car dealerships in targeted areas. This project will utilize Regional Toll Revenue funds and possible contributions from the Texas Department of Transportation. Consultant assistance and paid media may be utilized when needed. Work will begin in FY2017. Anticipated products include:

- Increased TollTag usage; and
- Report summarizing strategy results.

5.06 Regional Freight Planning

Other Funding Sources

This subtask is ongoing throughout FY2016 and FY2017, assessing the impact of truck traffic, rail freight, and other freight movement issues within and through the DFW region. This task includes the collection and analysis of data pertaining to freight mobility and safety. These tasks will include continued coordination with private-sector partners in the trucking, rail, and freight forwarding businesses. Surface Transportation Program–Metropolitan Mobility, Texas Department of Transportation, and Regional Transportation Council (RTC) Local funds will be utilized to support this project. Consultant assistance will be used. Anticipated products include:

- Bi-monthly Regional Freight Advisory Committee (RFAC) meetings;
- Regional Transportation Council Intermodal/Multimodal/High Speed Rail/Freight Subcommittee meetings, as needed;

- Support to the USDOT Federal Highway Administration for various projects as needed;
- Monitoring of truck-lane restriction corridor conditions;
- Various reports and studies regarding freight conditions in the DFW region, including a Regional Hazardous Materials Route Study; and
- Recommended follow-up studies identified in Freight North Texas: The North Central Texas Regional Freight System Inventory-;
- Freight Mobility Plan; and
- Public outreach and educational programs.

5.11 Regional Job Opportunity Pilot Program

Highway Construction Labor Preparation

Other Funding Sources

The goal of this element is to recruit disadvantaged populations, who have some prior construction experience, to perform various highway construction jobs for transportation improvement projects located within, or in proximity to their neighborhoods. NCTCOG will provide oversight of this program. Elements of this program include community outreach, job placements, and monitoring of program effectiveness, relative to job outcomes. Consultant services have been procured to assist with this task, and NCTCOG will oversee program initiatives. This task will be funded with Surface Transportation Program—Metropolitan Mobility funds, **Regional Toll Revenue funds**, **Regional Transportation Development Credits**. Anticipated products include:

- A case management database to link contractor needs with experienced worker skill sets; and
- Tracking mechanism(s) for participants.

DBE Contractor Mentoring

Other Funding Sources

The goal of this element is to enhance minority contractors' abilities to effectively compete for highway construction jobs. Mentoring opportunities will be coordinated through the TxDOT and North Texas Tollway Authority Joint Cooperative Inclusion Plan. Consultant services have been procured to assist with this task, and NCTCOG will oversee program initiatives. This task will be funded with Surface Transportation Program—Metropolitan Mobility funds, **Regional Toll Revenue funds, Regional Transportation Council Local funds** and Texas Department of Transportation funds, and Transportation Development Credits. Anticipated products include:

- A Needs Assessment identifying those professional areas where training/coaching may increase contractor bidding effectiveness;
- A Business Action Plan for each participating Disadvantaged Business Enterprise (DBE) contractor; and
- A tracking mechanism for program participants.

VIII. Overview of Work Program Funding

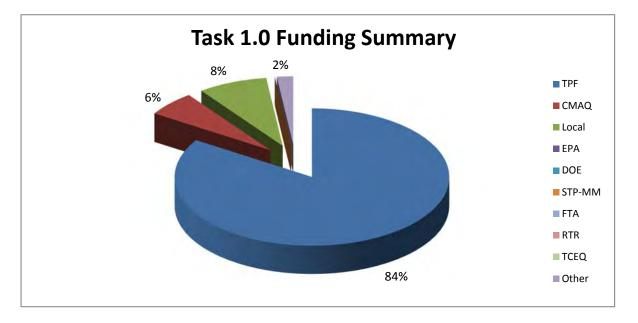
Proposed Budget

This section summarizes the budget for the FY2016 and FY2017 Unified Planning Work Program. Financial support for Fiscal Years 2016 and 2017 will be provided from a number of sources including the Federal Highway Administration (FHWA), the Federal Transit Administration (FTA), the Texas Department of Transportation (TxDOT), the Texas Commission on Environmental Quality (TCEQ), Environmental Protection Agency (EPA), Department of Energy (DOE), Federal Aviation Administration (FAA), and the North Texas Tollway Authority (NTTA). In addition, various local sources will be acquired to assist in the funding of this program.

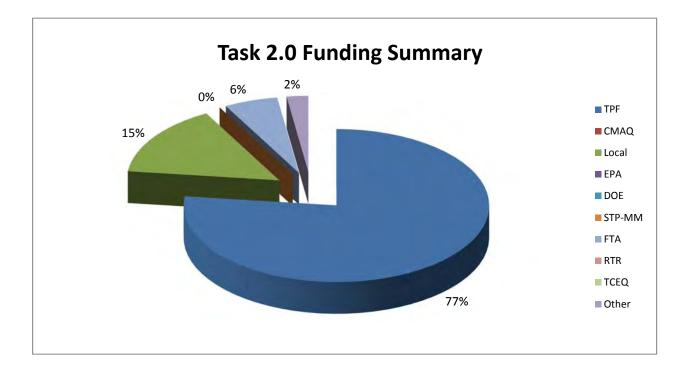
The US Department of Transportation provides funds through programs of the Federal Highway Administration and the Federal Transit Administration. Both FHWA PL 112 and FTA 5303 funds are provided annually to Metropolitan Planning Organizations to support metropolitan regional transportation planning activities based on an 80 percent federal/20 percent local match requirement. TxDOT will provide the 20 percent match for the FHWA 112 and FTA 5303 funds for FY2016 and FY2017 to the MPO to carry out the UPWP in the form of transportation development credits. These transportation development credits are provided by metropolitan areas building toll roads and are used on a statewide basis to provide the match funds needed for all metropolitan planning organizations. The FY2016 and FY2017 FHWA and FTA funding levels reflected in this program are summarized in Exhibit VIII-1. The formula-based FHWA PL 112 allocation to the Unified Planning Work Program for the Dallas-Fort Worth Metropolitan Area is \$6,897,245 in FY2016 and \$6,530,339 in FY2017 for a two-year total of \$13,427,584. The Federal Transit Administration 5303 funding is \$2,677,763 in FY2016 and \$2,691,978 in FY2017 for a two-year total of \$5,369,741. An estimated balance of \$6,214,898 in unexpended/unobligated FHWA PL 112 funding will be available from the FY2015 authorization.

Each of these funding amounts is incorporated by source agency into the Work Program by task and subtask. Total FHWA PL 112 and FTA 5303 funding for the FY2016 and FY2017 UPWP is estimated at \$25,012,223. Transportation Planning Funds in the amount of \$21,210,000 \$21,701,000 have been programmed and allocated to each of the UPWP subtasks as shown in Exhibit VIII-2. These programmed funds include the FTA 5303 allocation of \$5,369,741, the estimated FY2015 FHWA PL 112 fund balance of \$6,214,898, and \$9,625,361 \$10,116,361 of Fiscal Years 2016 and 2017 FHWA PL 112 funding. The remaining balance of Fiscal Years 2016 and 2017 FHWA PL 112 funds of \$3,802,223 \$3,311,223 is anticipated to be carried over to Fiscal Year 2018.

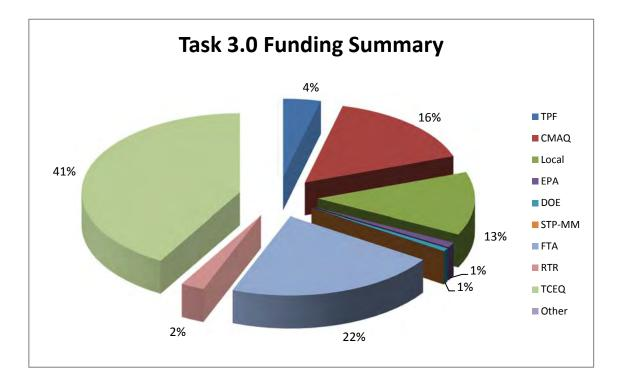
| Subtask | TPF ¹ | Additional | Funding | Total |
|----------|------------------|-------------|--------------|--------------|
| | | Amount | Source | |
| 1.01 | \$1,943,000 | | | |
| | | \$4,000 | NCTCOG Local | |
| Subtotal | | | | \$1,947,000 |
| 1.02 | \$4,260,000 | | | |
| | | \$153,000 | NCTCOG Local | |
| | | \$190,000 | Local | |
| | | \$212,500 | STBGP | |
| Subtotal | | | | \$4,815,500 |
| 1.03 | | | | |
| | | \$20,000 | NCTCOG Local | |
| | | \$1,655,000 | STBGP | |
| | | \$549,000 | Local | |
| Subtotal | | | | \$2,224,000 |
| 1.04 | \$1,541,000 | | | |
| Subtotal | | | | \$1,541,000 |
| 1.05 | | | | |
| | | \$543,000 | CMAQ | |
| | | \$15,265 | Local | |
| Subtotal | | | | \$558,265 |
| Total | \$7,744,000 | \$3,341,765 | | \$11,085,765 |



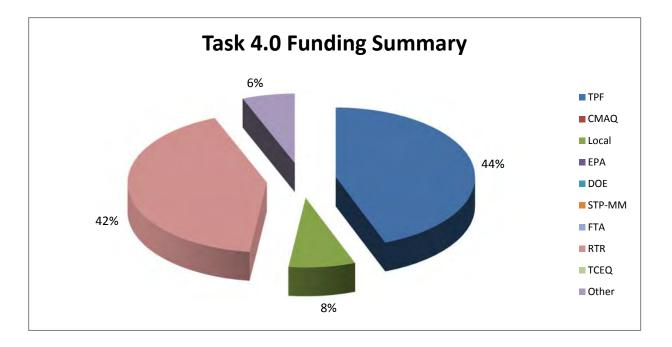
| Subtask | TPF ¹ | Additional F | unding | Total |
|----------|------------------|--------------|--------|-------------|
| | | Amount | Source | |
| 2.01 | \$1,892,000 | | | |
| | | \$96,000 | FHWA | |
| | | \$239,000 | FTA | |
| | | \$2,559,000 | STBGP | |
| | | \$487,000 | Local | |
| Subtotal | | | | \$5,273,000 |
| 2.02 | \$334,000 | | | |
| | | \$150,000 | Local | |
| Subtotal | | | | \$484,000 |
| 2.03 | \$1,011,000 | | | |
| Subtotal | | | | \$1,011,000 |
| Total | \$3,237,000 | \$3,531,000 | | \$6,768,000 |



| Subtask | TPF ¹ | Additional F | unding | Total |
|----------|--------------------|---------------|--------|---------------|
| | | Amount | Source | |
| 3.01 | \$1,673,000 | | | |
| | | \$1,409,000 | RTR | |
| | | \$885,000 | STBGP | |
| Subtotal | | | | \$3,967,000 |
| 3.02 | \$823,000 | | | |
| | | \$211,000 | TCEQ | |
| | | \$202,000 | STBGP | |
| Subtotal | | | | \$1,236,000 |
| 3.03 | | | | |
| | | \$7,834,000 | CMAQ | |
| | | \$1,185,000 | EPA | |
| | | \$163,000 | DOE | |
| | | \$3,656,000 | Local | |
| | | \$2,000,000 | STBGP | |
| | | \$46,925,613 | TCEQ | |
| Subtotal | | | | \$61,763,613 |
| 3.04 | | | | |
| | | \$1,952,000 | CMAQ | |
| | | \$618,800 | DOE | |
| | | \$641,442 | Local | |
| | | \$574,000 | STBGP | |
| Subtotal | | | | \$3,786,242 |
| 3.05 | \$1,859,000 | | | |
| | | \$282,000 | FTA | |
| | | \$128,000 | Local | |
| Subtotal | | | | \$2,269,000 |
| 3.06 | | | | |
| | | \$8,000,000 | CMAQ | |
| | | \$24,276,000 | FTA | |
| | | \$1,314,000 | RTR | |
| | | \$10,185,000 | Local | |
| | | \$8,000 | TxDOT | |
| Subtotal | | | | \$43,783,000 |
| Total | \$4,355,000 | \$112,449,855 | | \$116,804,855 |



| Subtask | TPF ¹ | Additional F | unding | Total |
|----------|------------------|--------------|--------|-------------|
| | | Amount | Source | |
| 4.01 | \$1,771,000 | | | |
| | | \$17,509 | Local | |
| | | \$200,000 | FHWA | |
| Subtotal | | | | \$1,988,509 |
| 4.02 | \$217,000 | | | |
| | | \$212,500 | RTR | |
| Subtotal | | | | \$429,500 |
| 4.03 | \$207,000 | | | |
| | | \$124,200 | FHWA | |
| | | \$393,500 | Local | |
| | | \$2,014,000 | RTR | |
| Subtotal | | | | \$2,738,700 |
| 4.04 | \$104,000 | | | |
| Subtotal | | | | \$104,000 |
| 4.05 | \$50,000 | | | |
| Subtotal | | | | \$50,000 |
| Total | \$2,349,000 | \$2,961,709 | | \$5,310,709 |



| Subtask | TPF ¹ | Additional F | unding | Total |
|----------|------------------|--------------|--------|--------------|
| | | Amount | Source | |
| 5.01 | \$709,000 | | | |
| | | \$45,000 | Local | |
| | | \$41,000 | NTTA | |
| | | \$4,465,000 | RTR | |
| | | \$3,334,500 | STBGP | |
| | | \$559,000 | TxDOT | |
| Subtotal | | | | \$9,153,500 |
| 5.02 | \$935,000 | | | |
| | | \$229,000 | RTR | |
| Subtotal | | | | \$1,164,000 |
| 5.03 | \$474,000 | | | |
| | | \$354,000 | CMAQ | |
| | | \$638,700 | FHWA | |
| | | \$4,768,400 | Local | |
| | | \$1,923,000 | STBGP | |
| Subtotal | | | | \$8,158,100 |
| 5.04 | \$280,000 | | | |
| | | \$78,000 | Local | |
| | | \$435,000 | STBGP | |
| | | \$32,000 | TXDOT | |
| Subtotal | | | | \$825,000 |
| 5.05 | \$782,000 | | | |
| | | \$12,594,000 | CMAQ | |
| | | \$526,000 | FHWA | |
| | | \$2,596,292 | Local | |
| | | \$665,000 | RTR | |
| | | \$8,503,960 | STBGP | |
| | | \$1,178,240 | TXDOT | |
| Subtotal | | | | \$26,845,492 |
| 5.06 | | | | |
| | | \$126,000 | Local | |
| | | \$1,408,000 | STBGP | |
| | | \$226,000 | TxDOT | |
| Subtotal | | | | \$1,760,000 |
| 5.07 | \$66,000 | | | |
| Subtotal | | | | \$66,000 |

| Subtask | TPF ¹ | Additional F | Additional Funding | | |
|----------|------------------|--------------|--------------------|--------------|--|
| | | Amount | Source | | |
| 5.08 | \$394,000 | | | | |
| | | \$48,000 | Local | | |
| | | \$164,000 | STBGP | | |
| Subtotal | | | | \$606,000 | |
| 5.09 | \$126,000 | | | | |
| | | \$195,000 | FAA | | |
| | | \$229,000 | Local | | |
| | | \$40,000 | STBGP | | |
| Subtotal | | | | \$590,000 | |
| 5.10 | | | | | |
| | | \$440,000 | DOD | | |
| | | \$127,000 | Local | | |
| Subtotal | | | | \$567,000 | |
| 5.11 | | \$13,400 | Local | | |
| | | \$1,428,600 | STBGP | | |
| | | \$75,000 | RTR | | |
| | | \$610,835 | TXDOT | | |
| Subtotal | | | | \$2,127,835 | |
| 5.12 | \$250,000 | | | | |
| Subtotal | | | | \$250,000 | |
| Total | \$4,016,000 | \$48,096,927 | | \$52,112,927 | |

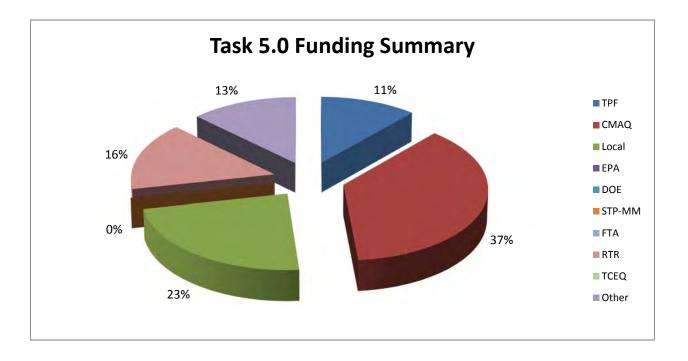
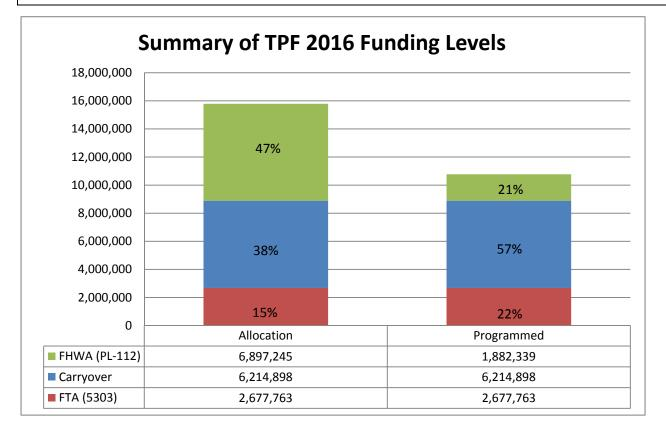


EXHIBIT VIII-1 FY2016 AND FY2017 PROGRAMMING SUMMARY

| | FY | 2016 | FY | 2017 |
|---------------------------------|-------------------------|------------|------------|------------|
| | Allocation | Programmed | Allocation | Programmed |
| FTA Section 5303 | 2,677,763 | 2,677,763 | 2,691,978 | 2,691,978 |
| FHWA (PL-112) | | | | |
| Carryover | 6,214,898 | 6,214,898 | 5,014,906 | 5,014,906 |
| New Allocation | 6,897,245 | 1,882,339 | 6,530,339 | 3,219,116 |
| Total TPF | 15,789,906 | 10,775,000 | 14,237,223 | 10,926,000 |
| Carryover | | 5,014,906 | | 3,311,223 |
| Two-Year Totals | | | | |
| FTA Section 5303 FHWA PL-112 | 5,369,741 19,642,482 | | | |
| Total | 25,012,223 | | | |
| Programmed | 21,701,000 | | | |
| Carryover | 3,311,223 | | | |



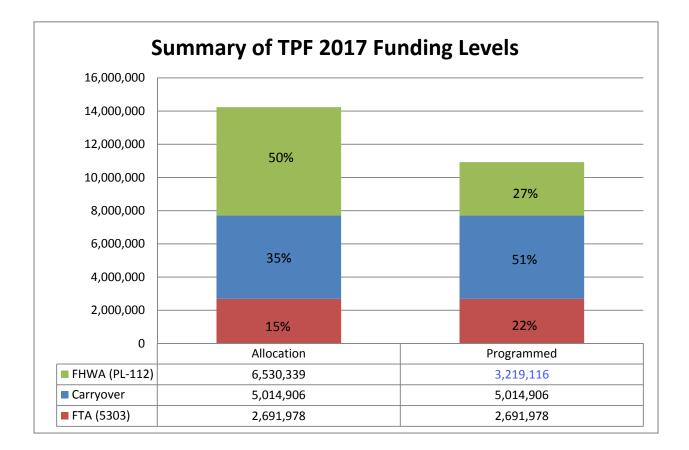


EXHIBIT VIII-2 FY2016 AND FY2017 ALLOCATION OF TRANSPORTATION PLANNING FUNDS

| Subtask | Subtask Title | | TPF | |
|---------|--|--------------|--------------|--------------|
| | | FY 2016 | FY 2017 | Total |
| 1.01 | Community Outreach | \$922,000 | \$1,021,000 | \$1,943,000 |
| 1.02 | Program Administration | \$2,182,000 | \$2,078,000 | \$4,260,000 |
| 1.03 | Advanced Fiscal Management and Information Systems | \$0 | \$0 | \$0 |
| 1.04 | Computer System Administration and Application Coordination | \$957,000 | \$584,000 | \$1,541,000 |
| 1.05 | Quality Control and Field Operations | \$0 | \$0 | \$0 |
| | Subtask 1.0 | \$4,061,000 | \$3,683,000 | \$7,744,000 |
| 2.01 | Travel Forecasting Support | \$1,013,000 | \$879,000 | \$1,892,000 |
| 2.02 | Transportation Data Management | \$134,000 | \$200,000 | \$334,000 |
| 2.03 | Demographic Data and Forecasts | \$504,000 | \$507,000 | \$1,011,000 |
| | Subtask 2.0 | \$1,651,000 | \$1,586,000 | \$3,237,000 |
| 3.01 | Transportation Project Programming | \$726,000 | \$947,000 | \$1,673,000 |
| 3.02 | Regional Air Quality Planning | \$412,000 | \$411,000 | \$823,000 |
| 3.03 | Air Quality Management and Operations | \$0 | \$0 | \$0 |
| 3.04 | Transportation and Air Quality Communications | \$0 | \$0 | \$0 |
| 3.05 | Public Transportation Planning and Management Studies | \$930,000 | \$929,000 | \$1,859,000 |
| 3.06 | Transit Operations | \$0 | \$0 | \$0 |
| | Subtask 3.0 | \$2,068,000 | \$2,287,000 | \$4,355,000 |
| 4.01 | The Metropolitan Transportation Plan | \$948,000 | \$823,000 | \$1,771,000 |
| 4.02 | Financial Forecasting and Strategies | \$152,000 | \$65,000 | \$217,000 |
| 4.02 | Coordination of Transportation and Environmental Planning | ¢E1 000 | \$4EC 000 | ¢207.000 |
| 4.03 | Processes Ensuring Nondiscrimination and Environmental Justice in MPO | \$51,000 | \$156,000 | \$207,000 |
| 4.04 | Planning/Program Activities | \$39,000 | \$65,000 | \$104,000 |
| 4.05 | Performance Based Planning Coordination | \$0 | \$50,000 | \$50,000 |
| | Subtask 4.0 | \$1,190,000 | \$1,159,000 | \$2,349,000 |
| 5.01 | Regional Transportation Corridor Studies | \$306,000 | \$403,000 | \$709,000 |
| 5.02 | Subarea Studies and Local Government Assistance | \$486,000 | \$449,000 | \$935,000 |
| 5.03 | Land-Use/Transportation Initiatives | \$223,000 | \$251,000 | \$474,000 |
| 5.04 | Capital and Operational Asset Management System | \$185,000 | \$95,000 | \$280,000 |
| 5.05 | Congestion Management Planning and Operations | \$281,000 | \$501,000 | \$782,000 |
| 5.06 | Regional Freight Planning | \$0 | \$0 | \$0 |
| 5.07 | Transportation System Security and Emergency Preparedness | \$33,000 | \$33,000 | \$66,000 |
| 5.08 | Roadway and Railroad Safety | \$187,000 | \$207,000 | \$394,000 |
| 5.09 | Regional Aviation Planning and Education | \$54,000 | \$72,000 | \$126,000 |
| 5.10 | Regional Military and Community Coordination | \$0 | \$0 | \$0 |
| 5.11 | Regional Job Opportunity Pilot Program | \$0 | \$0 | \$0 |
| 5.12 | University Partnership Program | \$50,000 | \$200,000 | \$250,000 |
| | Subtask 5.0 | \$1,805,000 | \$2,211,000 | \$4,016,000 |
| | FUNDING TOTALS | \$10,775,000 | \$10,926,000 | \$21,701,000 |

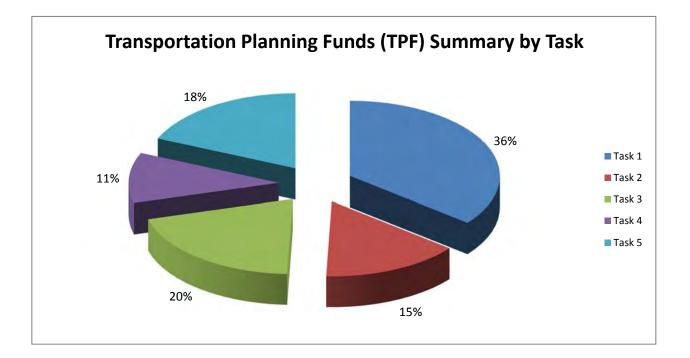
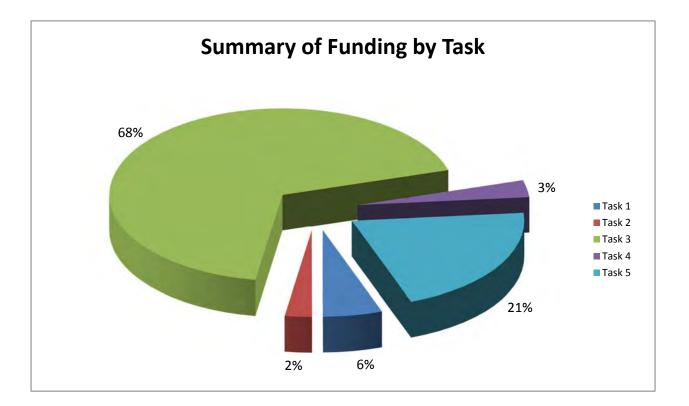
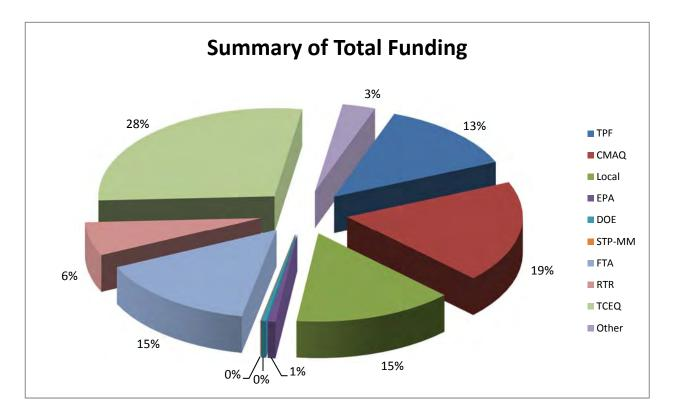


EXHIBIT VIII-3 FY2016 AND FY2017 UPWP FUNDING SUMMARY

| Funding Source | Task 1.0 Administration | Task 2.0 Data Development | Task 3.0 Short Range Planning | Task 4.0 Metropolitan Transportation Planning | Task 5.0 Special Studies | Total |
|-------------------|----------------------------|---------------------------------|-------------------------------------|--|--|------------------------------|
| FTA Activities | 1897000 | 44.22.00 | 44.24.00 44.25.00 | 44.23.01 | 44.23.02 44.24.00 44.22.00 44.27.00 | |
| | | | | | ++.21.00 | |
| TPF | \$7,744,000 | \$3,237,000 | \$4,355,000 | \$2,349,000 | \$4,016,000 | \$21,701,000 |
| CMAQ | \$543,000 | \$0 | \$17,786,000 | \$0 | \$12,948,000 | \$31,277,000 |
| DOD | \$0 | \$0 | \$0 | \$0 | \$440,000 | \$440,000 |
| DOE | \$0 | \$0 | \$781,800 | \$0 | \$0 | \$781,800 |
| EPA | \$0 | \$0 | \$1,185,000 | \$0 | \$0 | \$1,185,000 |
| FAA | \$0 | \$0 | \$0 | \$0 | \$195,000 | \$195,000 |
| FHWA | \$0 | \$96,000 | \$0 | \$324,200 | \$1,164,700 | \$1,584,900 |
| FTA | \$0 | \$239,000 | \$24,558,000 | \$0 | \$0 | \$24,797,000 |
| HUD | \$0 | \$0 | \$0 | \$0 | \$0 | \$0 |
| Local | \$754,265 | \$637,000 | \$14,610,442 | \$411,009 | \$8,031,092 | \$24,443,808 |
| NCTCOG Local | \$177,000 | \$0 | \$0 | \$0 | \$0 | \$177,000 |
| NTTA | \$0 | \$0 | \$0 | \$0 | \$41,000 | \$41,000 |
| RTR | \$0 | \$0 | \$2,723,000 | \$2,226,500 | \$5,434,000 | \$10,383,500 |
| SECO | \$0 | \$0 | \$0 | \$0 | \$0 | \$0 |
| STBGP | \$1,867,500 | \$2,559,000 | \$3,661,000 | \$0 | \$17,237,060 | \$25,324,560 |
| TBD | \$0 | \$0 | \$0 | \$0 | \$0 | \$0 |
| TCEQ | \$0 | \$0 | \$47,136,613 | \$0 | \$0 | \$47,136,613 |
| TxDOT Subtotal | \$0 \$11,085,765 | \$0 \$6,768,000 | \$8,000 \$116,804,855 | \$0 \$5,310,709 | \$2,606,075 \$52,112,927 | \$2,614,075 \$192,082,256 |






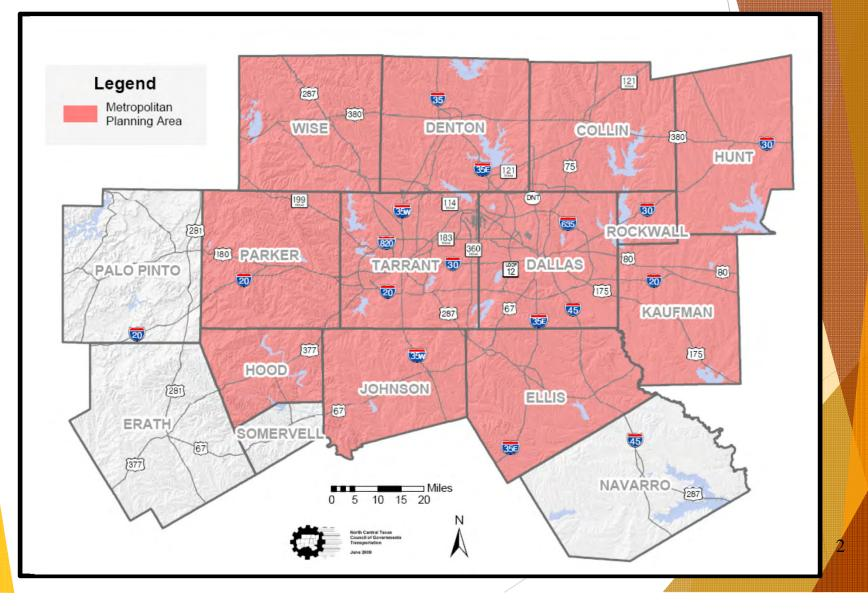
Modifications to the FY2016 and FY2017 Unified Planning Work Program

Regional Transportation Council October 13, 2016

Transportation Department North Central Texas Council of Governments



Dallas-Fort Worth Metropolitan Planning Area



Unified Planning Work Program for Regional Transportation Planning

- Task 1 Administration and Management
- Task 2 Transportation Data Development and Maintenance
- Task 3 Short-Range Planning and Programming, and Air Quality and Transit Operations
- Task 4 Metropolitan Transportation Plan
- Task 5 Special Studies and System Operations

New Initiative - TPF

| Project | Financial Action | Description |
|---|-------------------------|---|
| Coordination of Transportation and Environmental Planning Processes – Quantifying Benefits of Stewardship Efforts (4.03) | \$100,000 TPF | Add project and funding to quantify quality-of-life benefits and return on investment for pursuing environmental stewardship activities, and support stewardship education. |
| Performance-based Planning Coordination (4.05) | \$ 50,000 TPF | Add project and funding to support the coordination of performance-based planning activities to meet federal and state regulations |
| Congestion Management Planning and Operations – Automated Vehicles: Planning (5.05) | \$150,000 TPF | Add project to support planning activities associated with the arrival of automated vehicles and their impact on the transportation system. |

New Initiative – Other Funding Sources

| Project | Financial Action | Description |
|--|-------------------------------------|--|
| Congestion Management Planning and Operations – Automated Vehicles: | \$400,000 STBGP* \$ 50,000 Local | Add project and funding, including Transportation Development Credits, to support the development |
| Development and Deployment (5.05) | | and deployment of automated vehicles. |

*Surface Transportation Block Grant Program (formerly known as the Surface Transportation Program – Metropolitan Mobility (STP-MM)

Adjustments to Existing Projects – Other Funding Sources

| Project | Financial Action | Description |
|---|-------------------------|---|
| Transportation Data Management – Data- Supported Transportation Operations and Planning (D-STOP) in the Dallas- Fort Worth Area (2.02) | \$75,000 RTC Local | Add funding for year two of University Partnership Program project on Travel Modeling in an Era of Connected and Automated Transportation Systems |
| Regional Transportation Studies (5.01) | \$50,000 TxDOT | Add TxDOT funding to conduct US 380-Collin County and SH 190 East Branch projects previously programmed with TPF, and amend text to reflect that work will be carried out with other funding sources. |

Adjustments to Existing Projects – Other Funding Sources

| Project | Financial Action | Description |
|--|-----------------------------------|--|
| Land-use/Transportation Initiatives – Bicycle and Pedestrian Engineering (5.03) | \$200,000 CMAQ \$ 50,000 Local | Add project and funding for the preliminary engineering of the Midlothian-to-Waxahachie Regional Veloweb Shared-use Path and NCTCOG staff oversight activities. |

Unified Planning Work Program Project/Funding Modifications – Funding Adjustments (non TPF)

| Funding Source | Amount | UPWP Task(s) |
|----------------|-------------|--|
| Local | \$7,803,606 | 2.01, 3.04, 3.05, 3.06, 4.01, 4.03, 5.03, 5.05, 5.06, 5.08, 5.11 |
| NCTCOG Local | \$ 47,000 | 1.02 |
| CMAQ | \$3,195,000 | 3.04, 5.03, 5.05 |
| FHWA | \$ 482,900 | 4.03, 5.03, 5.05 |
| RTR | \$7,077,000 | 3.01, 3.06, 4.02, 4.03, 5.01, 5.02, 5.05, 5.11 |
| STBGP* | \$4,610,000 | 1.03, 5.01, 5.05, 5.06, 5.08, 5.11 |
| TCEQ | \$2,751,613 | 3.02, 3.03 |
| TxDOT | \$ 102,000 | 3.06, 5.01, 5.04, 5.05, 5.06, 5.11 |

*Surface Transportation Block Grant Program (formerly known as the Surface Transportation Program – Metropolitan Mobility (STP-MM)

Transportation Planning Funds Two-year Summary

| FY2016 and FY2017 US FTA (5303) | \$ 5,369,741 |
|---|--------------|
| FY2016 and FY2017 US FHWA (Estimated PL) | \$13,427,584 |
| FY2015 US FHWA (Estimated PL-Carryover) | \$ 6,214,898 |
| Total Transportation Planning Funds | \$25,012,223 |
| Anticipated Expenditures | \$21,701,000 |
| PL Balance to Carry Over to FY2018 | \$ 3,311,223 |

*More detailed information on the budget is provided as a handout in the meeting materials.

Modification Schedule

Sep 12, 14, 20 Public Meetings

- Sep 23 Action by Surface Transportation Technical Committee
- Oct 13 Action by Regional Transportation Council
- Oct 27 Action by NCTCOG Executive Board
- Oct 28 Submittal to Texas Department of Transportation

Requested RTC Action

Regional Transportation Council approval of the proposed UPWP modifications;

and

Direct staff to also administratively amend other administrative/planning documents, as appropriate, to reflect the approved modifications.

Unified Planning Work Program Modifications

Comments or Questions:

Dan Kessler Assistant Director of Transportation Phone: 817/695-9248 E-mail: <u>dkessler@nctcog.org</u>

Vickie Alexander Administrative Program Supervisor Phone: 817/695-9242 E-mail: <u>valexander@nctcog.org</u>

http://www.nctcog.org/trans/admin/upwp



Event Report

The North Texas NDEW event again beat (our own!) Texas record for EVs gathered in one place. Over 400 people registered for the event. Twelve public, non-profit, and industry exhibitors displayed their vehicles and chatted with attendees. State Representative Giovanni Capriglione and Regional Transportation Council Member Mike Taylor gave remarks about the impact of electric vehicles on the regional economy and air quality. We also had huge representation from the North Texas Tesla Owners Group, with 47 Tesla Model S's and 5 Model X's registered! Attendees had four chances to win extended experiences with EVs -- a weekend each with the Nissan LEAF, Chevy Volt, and BMW i3 and 24 hours with a Tesla Model S, thanks to our generous exhibitors, and there were games and food. The hours listed above really represent only day-of work combined from 8 staff members. This event is a MAJOR undertaking for us and involves many hours of planning and coordinating over the course of several months.



photo by: NCTCOG/DFW Clean Cities Tesla of NorthPark, Tesla Owners Group, Tesla Model S

More photos from this event.

Event Description





The big day is upon us! THIS Saturday, September 17th is the DFW National Drive Electric Week Event! Join us from 10am-2pm at Grapevine Mills Mall in the parking lot between Saks OFF 5th and Neiman Marcus -- right next to the electric vehicle charging stations!

Here's what to expect:

10:00am -- Event Opens, Registration: If you've registered online, great! You'll be in the "express lane" to just check off your name and receive the items you'll need for the day.

11:00am -- Elected Officials Remarks: State Representative Giovanni Capriglione and Regional Transportation Councilman Mike Taylor will be saying a few words about the positive impact of EVs on air quality and the Texas economy.

11:20-11:30 -- Official EV Count! Help us beat last year's record of 116 EVs in one place!

1:15 -- Raffles: By visiting our many exhibitors throughout the day and receiving the necessary number of stamps on your stampcard, you can be entered to win AMAZING prizes. Up for grabs this year? A weekend with a BMW EV, a weekend with a Chevy Volt, a weekend with a Nissan LEAF, and 24 hours with a Tesla Model S! Attendees must be present to win, so make sure you stick around!

Who will be there?

This year's exhibitors include:

AirCheckTexas Carvana Chargepoint City of Lewisville Classic Chevrolet of Grapevine Classic BMW of Plano Earth Day Texas Natural Awakenings Nissan North America North Texas Electric Auto Association North Texas Renewable Energy Group Telefonix Tesla Motors - NorthPark Center

PLUS, make sure to stop by for Pokey O's Cookies & Ice Cream!

What else will you find?

Activities for all ages, friendly and knowledgeable EV owners, a SnapChat filter especially for NDEW2016, and a Poke Stop in the mall (you never know what you'll find there)!

• Register for the event NOW!

- If you drive an EV, bring it (and register it for the event, too)!
- **Promote the event**! Whether you are an active social media user, contribute to a print or online publication, or just like to gab, help us get the word out about the event! Be sure to use the hashtags #texasEV, #NDEW2016, and #DFWCleanCities whenever relevant.

Check back here often for updated details, event calendar/agenda, and DFW EV news! Click the following links for more information about <u>Electric Vehicles North Texas</u> and <u>DFW Clean Cities Coalition</u>.

Registered Attendees

There are currently 404 attendees registered.


Expected Plug-In Vehicles

| Vehicle | Registered |
|-----------------------------|------------|
| Tesla Model S | 47 |
| Nissan LEAF | 26 |
| Chevrolet Volt | 19 |
| BMW i3 REx | 5 |
| Tesla Model X | 5 |
| BMW i3 | 4 |
| Ford Focus Electric | 4 |
| Cadillac ELR | 3 |
| Ford Fusion Energi | 2 |
| Toyota Plug-in Prius | 2 |
| Chevy Spark EV | 1 |
| Fiat 500e | 1 |
| Fisker Karma | 1 |
| Ford C-MAX Energi | 1 |
| Other Plug-In Vehicle | 1 |
| Smart fortwo electric drive | 1 |
| Tesla Roadster | 1 |
| Wheego Whip LiFe | 1 |
| 18 Models | 125 |

Registered attendees report 1,814,590 electric miles driven.

In the News...

National Drive Electric Week scheduled for September



EASTERN SUBREGION INACTIVE PROJECTS

| IMPLEMENTING AGENCY | TIP CODE | CSJ(S) | HIGHWAY NUMBER | PROJECT DESCRIPTION | FEDERAL FUNDING CATEGORY | TRANSPORTATION DEVELOPMENT CREDITS | TOTAL FEDERAL DOLLARS | UNEXPENDED BALANCE | AMOUNT TO BE RETURNED (AMOUNT EXPENDED) | NUMBER OF MONTHS INACTIVE | CURRENT LET DATES |
|------------------------|--------------------|-----------------------------|-------------------|--|-----------------------------------|--|--------------------------|-----------------------|---|---------------------------------|---|
| DALLAS | 775 | 0918-45-591 | VA | UPGRADE DALLAS CENTRALIZED TRAFFIC MANAGEMENT COMPUTER SYSTEM | CAT 5 | 0 | \$15,529,209 | \$487,738 | \$15,041,471 | 21 | 07/2007 |
| DALLAS | 11018.1 | 0918-45-587 | VA | CONSTRUCT EXTENSION TO EXISTING KATY TRAIL WITH CONNECTION TO TRINITY TRAIL CORRIDOR - (PHASE THREE)(EXCLUDES BRIDGE OVER MOCKINGBIRD LANE WHICH IS PART OF PHASE 6) | CAT 5 | 0 | \$1,600,000 | \$243,752 | \$1,356,248 | 13 | 07/2010 |
| DALLAS | 11746 | 0918-45-820 | VA | SIGNAL TIMING IMPROVEMENTS AND INSTALLATION OF ADVANCED VEHICLE DETECTION EQUIPMENT | CAT 7 | 0 | \$563,000 | \$28,891 | \$123,109 | 11 | 08/2015 11/2015 |
| DALLAS | 11435.4 11435.3 | 0918-47-092, 0918-47-093 | VA | CONSTRUCTION OF GATEWAY, DISTRICT, DESTINATION, IDENTIFICATION, PARKING, AND TRAILBLAZER SIGNS; ON-SYSTEM (PHASE 3) | CAT 7 | 0 | \$666,784 | \$154,467 | \$557,867 | 14 | 08/2015 |
| MESQUITE | 11457 | 0918-45-710, 0918-45-713 | VA | SIGNAL IMPROVEMENTS, OFF-SYSTEM | CAT 5 | 0 | \$14,000 | \$21 | NA | 21 | 06/2009 |
| NCTCOG | 11186.3 | 0918-00-175 | VA | FREEWAY INCIDENT MANAGEMENT PROGRAM | CAT 5 | 1,097,600 | \$6,392,133 | \$211,514 | \$1,305,392 | 12 | 03/2011 01/2012 12/2013 01/2016 |
| NCTCOG | 20268.2 | 0918-24-186 | VA | UPDATE HUNT CO TRANS. PLAN TO IDENTIFY IMPROVEMENTS TO IH 30, SH 66, & US 380; MAINTAIN NETEX ROW FOR BIKE/PED & COMMUTER RAIL USE; START A MULTIMODAL TRANS. PLAN IN COLLIN CO INCL. ADDED NORTH/SOUTH CAPACITY & EAST/WEST CONNECTIONS ACROSS THE LAKES | CAT 7 | 204,225 | \$1,021,126 | \$1,960,976 | (\$735,625) | 11 | 07/2013 |
| NCTCOG | 11611 | 0918-00-190 | VA | M&O - REGIONAL EMISSIONS REDUCTION PROGRAM | CAT 5 | 625,000 | \$6,659,985 | \$857 | \$4,159,128 | 11 | 7/1/2009 01/2012 12/2011 05/2013 |
| TXDOT-DALLAS | 11506.8 | 0581-02-121 | LP 12 | WIDEN FROM 6 TO 8 LANE FREEWAY; ADD 2 REVERSIBLE HOV LANES, ADD 23 LANE FRONTAGE ROADS, & ITS ELEMENTS (PHASE 1 OF LOOP 12/SH 114 INTERCHANGE) | CAT 2M CAT 3 CAT 5 CAT 7 | 0 | \$155,944,446 | \$2,722,424 | \$153,222,022 | 11 | 01/2013 10/2008 |

EASTERN SUBREGION INACTIVE PROJECTS

| IMPLEMENTING AGENCY | TIP CODE | CSJ(S) | HIGHWAY NUMBER | PROJECT DESCRIPTION | FEDERAL FUNDING CATEGORY | TRANSPORTATION DEVELOPMENT CREDITS | TOTAL FEDERAL DOLLARS | UNEXPENDED BALANCE | AMOUNT TO BE RETURNED (AMOUNT EXPENDED) | NUMBER OF MONTHS INACTIVE | CURRENT LET DATES |
|------------------------|----------|-------------|-------------------|--|--------------------------------|--|--------------------------|-----------------------|---|---------------------------------|----------------------|
| TXDOT-DALLAS | 11792 | 0918-45-821 | cs | EXTEND EXISTING GRADE SEPARATION FROM US 75 TO PALISADES BOULEVARD TO REDUCE CIRCUITY FOR TRAVELERS IN THE AREA | CAT 5 | 0 | \$3,088,000 | \$10,102 | \$1,008,905 | 12 | 09/2011 |
| TXDOT-DALLAS | 11005 | 0918-45-864 | CS | RECONSTRUCT 4 LANE UNDIVIDED TO FOUR LANE DIVIDED WITH LEFT TURNS | CAT 7 | 0 | \$1,718,710 | \$1,604,162 | \$10,468 | 11 | 07/2015 |
| TXDOT-DALLAS | 20266 | 0092-14-080 | IH 345 | REHABILITATE JULIUS SCHEPPS OVERHEAD BRIDGE; REPAIR AND | CAT 12 | 0 | \$5,936,000 | \$8,356,266 | (\$8,356,266) | 10 | 09/2015 |
| | | | | | TOTALS | 1,926,825 | \$199,133,393 | \$15,781,171 | \$167,692,718 | | |

WESTERN SUBREGION INACTIVE PROJECTS

| IMPLEMENTING AGENCY | TIP CODE | CSJ(S) | HIGHWAY NUMBER | PROJECT DESCRIPTION | FEDERAL FUNDING CATEGORY | TRANSPORTATION DEVELOPMENT CREDITS | TOTAL FEDERAL DOLLARS | UNEXPENDED BALANCE | AMOUNT TO BE RETURNED (AMOUNT EXPENDED) | NUMBER OF MONTHS INACTIVE | CURRENT LET DATES |
|------------------------|----------|-------------|-------------------|--|--------------------------------|--|--------------------------|-----------------------|---|---------------------------------|---|
| HURST | 1646 | 0902-48-186 | CS | REALIGN OFFSET INTERSECTION AND INSTALL NEW TRAFFIC SIGNALS AT NEW FOUR WAY INTERSECTION AND REMOVE OLD SIGNALS | CAT 7 CAT 12S | 0 | \$904,877 | \$0 | \$904,877 | 13 | 08/2013 |
| HURST | 40026 | 0902-90-030 | VA | SIDEWALK IMPROVEMENTS ALONG VARIOUS ROADWAYS IN PROXIMITY TO HARRISON LANE ELEMENTARY SCHOOL AND HURST JUNIOR HIGH SCHOOL | САТ 9 ТАР | 0 | \$489,515 | \$59,200 | \$0 | 9 | 03/2016 11/2016 |
| NCTCOG | 11617.1 | 0902-48-817 | VA | MOBILITY ASSISTANCE PATROL, SUSTAINABLE DEVELOPMENT PROGRAM, ITS AND OTHER IMPLEMENTATION INITIATIVES/DEVELOP AND IMPLEMENT REGIONAL PROJECT TRACKING, MONITORING, AND ASSESSMENT SYSTEM | CAT 7 | 748419 | \$11,063,319 | \$49,613 | \$10,058,303 | 12 | 03/2014 08/2013 10/2011 08/2010 10/2010 |
| NCTCOG | 11637 | 0902-00-154 | VA | PREPARATION OF PRACTICAL EXAMPLES OF MPO MODELING & DATA PRACTICES | CAT 10 | 20000 | \$100,000 | \$100,000 | -\$80,000 | 9 | 09/2017 |
| TXDOT-FORT WORTH | NA | 0902-38-063 | CS | FOR THE RELOCATION OF FM 2552; TRAFFIC STUDIES AND PLAN | CAT 10 | 0 | \$6,545,179 | \$0 | NA | 24 | 10/2008 |

WESTERN SUBREGION INACTIVE PROJECTS

| WORTH A A LANE DIVIDED A LANE DIVIDED A LANE DIVIDED TXDOT-FORT 52544 0353-03-059, 0353-03-079, 0353-03-079, 0353-01-112, 0364-01-112, 0364-01-112, 0364-01-113, 0364-01-113, 0364-01-113, 0364-01-113, 0364-01-115 SH 14 SH 14 RECONSTRUCT 4 LANE TO 8 LANE FRONTAGE ROADS AND 7 LANE COLLECTOR DISTRIBUTOR.CONSTRUCT CAT 10 CAT 12 0 \$680,042,634 \$0 \$250,648,794 64 06/200 TXDOT-FORT WORTH 11619 0902-90-032 0902-48-784 SH 14 VA MOBILITY ASSISTANCE PATEOL THAT PROVIDES ASSISTANCE TO STRANDED TORRETS DUE TO VEHICLE PATEOL THAT PROVIDES ASSISTANCE TO STRANDED RO NON- INJURY ACCIDENTS CAT 7 0 \$12,720,300 \$2,080,000 \$0 9 09/201 | IMPLEMENTING AGENCY | TIP CODE | CSJ(S) | HIGHWAY NUMBER | PROJECT DESCRIPTION | FEDERAL FUNDING CATEGORY | TRANSPORTATION DEVELOPMENT CREDITS | TOTAL FEDERAL DOLLARS | UNEXPENDED BALANCE | AMOUNT TO BE RETURNED (AMOUNT EXPENDED) | NUMBER OF MONTHS INACTIVE | CURRENT LET DATES |
|---|------------------------|----------------|--|-------------------|---|--------------------------------|--|--------------------------|-----------------------|---|---------------------------------|----------------------|
| TXDOT-FORT WORTH 52544 53038 0353-03-059, 0353-03-079, 0364-01-112, 0364-01-112 SH 114 TO 8 LANE FREEWAY AND 0 CALLECTOR DISTRIBUTOR.CONSTRUC- CAT 10 CAT 10 S102 CAT 12 S680,042,634 \$0 \$250,648,794 64 06/200 TXDOT-FORT WORTH 53039 0902-90-032 0902-90-032 SH 114 SH 114 MOBILITY ASSISTANCE PARATE FREEWAY (MANAGED FACILITY) 0 \$680,042,634 \$0 \$250,648,794 64 06/200 TXDOT-FORT WORTH 11619 0902-90-032 0902-48-784 VA MOBILITY ASSISTANCE PAROL THAT PROVIDES ASSISTENCE TO STRANDED MOTORISTS DUE TO VENDE PROBLEMS OR NON- INJURY ACCIDENTS CAT 7 0 \$12,720,300 \$2,080,000 \$0 \$0 9 09/201 WEATHERFORD 40016 0902-38-123 VA CONSTRUCT APPROX 1 MILE BIKE/PEDESTRIAN CAT 9 TAP 0 \$1,157,887 \$168,419 -\$168,419 9 10/201 | | 52528 | 0902-48-680 | CS | | CAT 10 | 0 | \$801,180 | \$0 | \$801,180 | 12 | 07/2010 |
| TXDOT-FORT WORTH116190902-90-032 0902-48-784VAPATROL THAT PROVIDES ASSISTANCE TO STRANDED MOTORISTS DUE TO VEHICLE PROBLEMS OR NON- INJURY ACCIDENTSCAT 70\$12,720,300\$2,080,000\$0909/201WEATHERFORD400160902-38-123VACONSTRUCT APPROX 1 MILE BIKE/PEDESTRIANCAT 9 TAP0\$1,157,887\$168,419-\$168,419910/201 | | 52545 53038 | 0353-03-079, 0364-01-072, 0364-01-112, 0364-01-113, | | TO 8 LANE FREEWAY AND 0 TO 4 LANE FRONTAGE ROADS AND 7 LANE COLLECTOR DISTRIBUTOR,CONSTRUC T 4 LANE SEPARATE FREEWAY (MANAGED | S102 CAT 2M | 0 | \$680,042,634 | \$0 | \$250,648,794 | 64 | 06/2009 |
| WEATHERFORD 40016 0902-38-123 VA MILE BIKE/PEDESTRIAN CAT 9 TAP 0 \$11,157,887 \$168,419 -\$168,419 9 10/201 | | 11619 | | VA | PATROL THAT PROVIDES ASSISTANCE TO STRANDED MOTORISTS DUE TO VEHICLE PROBLEMS OR NON- | CAT 7 | 0 | \$12,720,300 | \$2,080,000 | \$0 | 9 | 09/2017 |
| | WEATHERFORD | 40016 | 0902-38-123 | VA | MILE BIKE/PEDESTRIAN | САТ 9 ТАР | 0 | \$1,157,887 | \$168,419 | -\$168,419 | 9 | 10/2016 |

EASTERN SUBREGION PE AUDIT PROJECTS

| IMPLEMENTING AGENCY | TIP CODE | CSJ | COUNTY | HWY | LIMITS FROM | LIMITS TO | PROJECT DESCRIPTION | FEDERAL PE AMOUNT REMAINING AS OF AUGUST 2016 ¹ | PE AUTHORIZATION DATE ² | LET DATE PER TXDOT DISTRICT ³ | PE OBLIGATION YEARS YEARS LAPSED SINCE AUTHORIZATION ⁴ | PE OBLIGATION YRS TO LAPSE FROM TXDOT DISTRICT LET DATE ⁵ |
|------------------------|----------|-------------|--------|-----|--|--|--|--|--|---|--|--|
| ALLEN | 40019 | 0918-24-212 | COLLIN | CS | PEDESTRIAN IMPROVEMENTS TO OLSEN | AND BEVERLY ELEMENTARY SCHOOLS | SIDEWALK IMPROVEMENT TO COMPLETE GAPS AND PROVIDE IMPROVED ACCESS TO OLSEN AND BEVERLY ELEMENTARY SCHOOLS | \$0 | 12/29/2014 | 05/2017 | 2 | 3 |
| CARROLLTON | 11428.2 | 0918-45-818 | DALLAS | CS | VARIOUS LOCATIONS IN CITY OF | CARROLLTON ON-SYSTEM | CITYWIDE SIGNAL SYSTEM UPGRADE TO SIGNAL CONTROLLERS | \$0 | 12/05/2014 | 02/2017 | 2 | 3 |
| DALLAS | 633 | 0918-45-372 | DALLAS | cs | ON HATCHER ST FROM SPRING AVE | NORTH OF HASKELL AVE/MILITARY PKWY | RECONSTRUCT EXISTING ROADWAY FROM 4 LANE UNDIVIDED TO 4 LANE DIVIDED WITH INTERSECTION IMPROVEMENTS AT HASKELL | \$799,560 | 06/15/2012 | 05/2017 | 4 | 5 |
| DALLAS COUNTY | 11727 | 0918-45-884 | DALLAS | cs | ON MEDICAL DISTRICT DR, FROM IH 35E | HARRY HINES BLVD | RECONSTRUCT AND WIDEN FROM 4-LANE TO 6-LANE DIVIDED | \$2,790,400 | 01/07/2013 | 08/2017 | 3 | 4 |
| DENTON | 11938 | 0918-46-273 | DENTON | cs | EVERS PARK BRIDGE AND TRAIL PROJECT, BOUNDED BY EVERS PKWY (EAST), HERCULES LANE (NORTH), NICOSIA STREET AND UNT (WEST) | AND ATHLETIC COMPLEX AND RINEY RD (SOUTH) | BICYCLE AND PEDESTRIAN FACILITIES, BRIDGES, AND SIGNALS ALONG MULTIPLE ROADWAYS | \$0 | 08/30/2012 | 08/2016 | 4 | 4 |
| FARMERS BRANCH | 40028 | 0918-47-140 | DALLAS | CS | BROOKHAVEN COLLEGE CAMPUS - INTERCITY CONNECTIONS | | PEDESTRIAN BRIDGE AND SIDEWALK ALONG MARSH LANE AND ON-STREET BIKEWAY IMPROVEMENTS ON ROSSER RD FROM IH 635 TO VALLEY VIEW LANE, INCLUDING SIGNAL IMPROVEMENTS AT THE ROSSER ROAD/VALLEY VIEW LANE INTERSECTION | \$85,510 | 03/02/2009 | 05/2017 | 7 | 8 |
| FERRIS | 11940 | 0918-22-152 | ELLIS | CS | YELLOW JACKET MULTIUSE TRAIN FROM IH 45 | BEAR CREEK DR | BICYCLE AND PEDESTRIAN FACILITIES AND AMENITIES ALONG FM 660 | \$0 | 11/03/2006 | 08/2016 | 10 | 10 |
| FRISCO | 11944 | 0918-24-204 | COLLIN | cs | THREE CITIES TRAIL FROM LIMESTONE QUARRY PARK | CUSTER ROAD | BICYCLE AND PEDESTRIAN FACILITY AND AMENITIES | \$0 | 05/28/2013 | 08/2016 | 3 | 3 |
| GARLAND | 11065 | 0918-45-714 | DALLAS | VA | ON WINTERS PARK/SPRING CREEK GREENBELT TRAIL; BRAND ROAD | RANGER DRIVE | CONSTRUCT NEW 12' WIDE CONCRETE TRAIL AS PART OF VELOWEB; TWO MILES | \$0 | 01/07/2013 | 08/2017 | 3 | 4 |
| IRVING | 11237.2 | 0918-45-812 | DALLAS | cs | ON CONFLANS RD FROM SH 161 | VALLEY VIEW LANE | CONSTRUCT 4-LANE DIVIDED FACILITY | \$0 | 01/07/2013 | 01/2023 | 3 | 10 |
| IRVING | 11939 | 0918-47-099 | DALLAS | CS | ROCK ISLAND BICYCLE AND PEDESTRIAN FACILITY FROM IRBY LANE | WEST IRVING TRE STATION | BICYCLE AND PEDESTRIAN AMENITIES ALONG TRE RAIL LINE | \$0 | 02/04/2013 | 08/2016 | 3 | 3 |

EASTERN SUBREGION PE AUDIT PROJECTS

| IMPLEMENTING AGENCY | TIP CODE | CSJ | COUNTY | HWY | LIMITS FROM | LIMITS TO | PROJECT DESCRIPTION | FEDERAL PE AMOUNT REMAINING AS OF AUGUST 2016 ¹ | PE AUTHORIZATION DATE ² | LET DATE PER TXDOT DISTRICT ³ | PE OBLIGATION YEARS YEARS LAPSED SINCE AUTHORIZATION ⁴ | PE OBLIGATION YRS TO LAPSE FROM TXDOT DISTRICT LET DATE ⁵ |
|------------------------|----------|-------------|---------|--------|---|--|--|--|--|---|--|--|
| KAUFMAN | 11954 | 0918-11-086 | KAUFMAN | cs | KAUFMAN DOWNTOWN TRANS. IMP. PROJECT; KAUFMAN DOWNTOWN SQUARE FROM W. GROVE ST. ON THE N. | N. JACKSON ON THE WEST, W. MULBERRY ON THE SOUTH, AND N. WASHINGTON ON THE EAST | PEDESTRIAN FACILITIES | \$0 | 07/26/2007 | 08/2016 | 9 | 9 |
| LITTLE ELM | 11935 | 0918-46-271 | DENTON | CS | TOWN OF LITTLE ELM:TOWN CENTER/ | BEARD PARK TO WITT ROAD | BICYCLE AND PEDESTRIAN FACILITIES, BRIDGES, AND AMENITIES ALONG THE NORTH SIDE OF LEWISVILLE LAKE | \$0 | 10/05/2006 | 08/2016 | 10 | 10 |
| LITTLE ELM | 40013 | 0918-46-284 | DENTON | CS | BRENT ELEMENTARY SCHOOL TRAIL CONNECTION FROM WITT ROAD | FUTURE LAKEFRONT TRAIL | CONSTRUCT APPROX 0.5 MILE SIDEWALK | \$0 | 08/19/2014 | 05/2017 | 2 | 3 |
| LITTLE ELM | 40025 | 0918-46-285 | DENTON | CS | HARTS BRANCH TRAIL FROM EAST ELDORADO PARKWAY | WALKER LANE | CONSTRUCT BIKE/PEDESTRIAN TRAIL | \$224,398 | 03/20/2015 | 05/2017 | 1 | 2 |
| MCKINNEY | 40010 | 0918-24-213 | COLLIN | CS | PED SAFETY ENHACE IN VAR LOCS IN PROX TO BURKS, CALDWELL, EDDINS, GLEN OAKS, JOHNSON, MCNEIL ELEMENTARY SCHOOLS | SCOTT ELEMENTARY, SONNTAG ELEMENTARY, & SCOGGINS MIDDLE SCHOOLS | SIDEWALK IMPROVEMENTS | \$94,802 | 10/07/2011 | 05/2017 | 5 | 6 |
| PLANO | 40001 | 0918-24-214 | COLLIN | CS | COTTONWOOD CREEK TRAIL EXTENSION FROM THE NORTH SIDE OF CHAPARRAL ROAD | OAK POINT PARK NEAR EAST PARKER ROAD | APPROX 2 MILE BIKE/PEDESTRIAN TRAIL EXTENSION ALONG COTTONWOOD CREEK | \$110,374 | 02/05/2009 | 05/2017 | 7 | 8 |
| PLANO | 11461 | 0091-05-053 | COLLIN | SH 289 | AT INTERSECTION OF PLANO PARKWAY | | INTERSECTION IMPROVEMENTS TO REMOVE DOUBLE INTERSECTION, INCLUDING ADDING DUAL LEFT TURN LANES AND A RIGHT TURN LANE ON EACH APPROACH; INTERSECTION WILL BE NORMALIZED AND SOUTHERN SIGNAL WILL BE REMOVED | \$144,000 | 01/07/2013 | 06/2017 | 3 | 4 |
| PLANO | 11318.1 | 0918-24-099 | COLLIN | VA | PLANO TRANSIT VILLAGE; FROM 12TH PL | SH 190/BUSH TURNPIKE | VELOWEB CONTINUOUS BICYCLE AND PEDESTRIAN PATH | \$120,962 | 01/07/2013 | 06/2018 | 3 | 5 |
| PLANO | 11110 | 0918-24-127 | COLLIN | CS | ON SPRING CREEK PARKWAY | AT COIT ROAD | EXPAND INTERSECTION TO ADD RIGHT AND LEFT TURN LANES | \$83,840 | 01/07/2013 | 09/2018 | 3 | 5 |
| PRINCETON | 40011 | 0918-24-215 | COLLIN | cs | ALONG N SIDE OF COLLEGE AVE FROM COMMUNITY PARK TO N 2ND ST, ALONG N SIDE OF MCKINNEY AVE FROM N 4TH ST TO N 6TH ST | ALONG WEST SIDE OF N 6TH ST (FM 1377) TO E WILLOW LN AND ALONG E PRINCETON DR (US 380) FROM N 4TH ST TO W OF FM 458 | SAFE ROUTES TO SCHOOL PROJECT; SIDEWALKS | \$136,699 | 06/26/2013 | 05/2017 | 3 | 4 |
| RICHARDSON | 40007 | 0918-24-216 | COLLIN | CS | UNIVERSITY TRAIL PHASE II ON WATERVIEW PARKWAY FROM DRIVE A | SYNERGY PARK DRIVE AND ON SOUTH SIDE OF SYNERGY PARK DRIVE FROM WATERVIEW PARKWAY TO NORTH FLOYD ROAD | CONSTRUCT BIKE/PEDESTRIAN TRAIL | \$0 | 08/18/2014 | 08/2020 | 2 | 6 |

EASTERN SUBREGION PE AUDIT PROJECTS

| TXDOT DALLAS6840918-45-374DALLASMHON VALLEY VIEW/WALNUT FROM WEST OF GREENVILLE AVEEAST OF AUDELIA RDINTERSECTION IMPROVEMENTS AT SOUTH GREENVILLE AVE\$833,00007/26/200707/2018911TXDOT DALLAS666.20918-45-381DALLASCSPARK LANE FROM US 75GREENVILLE AVECONSTRUCT RIGHT TURN FROM TAGE ROAD TO PARK\$300,00007/26/200707/2018911TXDOT DALLAS119140918-22-151ELLISCSPARK LANE FROM US 75GREENVILLE AVECONSTRUCT RIGHT TURN FROM TAGE ROAD TO PARK\$300,00007/26/200707/2018911TXDOT DALLAS119140918-22-151ELLISCSHAMPTON ROAD AT RED OAK CREEKREPLACE EXISTING 1 LANE BRIGGE WITH A 2 LANE\$3008/30/201204/201846TXDOT DALLAS550140261-01-041ELLISUS 67AT LAKE RIDGE PKWYCCONSTRUCT GRADE SEPARATION (PHASE 1)\$2.804,13001/07/201308/2025312TXDOT DALLAS550810009-04-060ROCKWALLSH 66SH 205 (ROCKWALL SQUARE)FM 3549WIDEN FROM 2 LANE RURAL UNDIVIDED TO 46 LANE URBAN DIVIDED TO 46 LANE URBAN DIVIDED TO 46 LANE VITH 25245,00002/04/201305/202239TXDOT DALLAS11428.10918-45-817DALLASCSVARIOUS LOCATIONS IN CARROLLTON - OFF- SYSTEMCITYWIDE SIGNAL SYSTEM UPRANDE INSIGAL\$3012/04/201402/201723 | IMPLEMENTING AGENCY | TIP CODE | CSJ | COUNTY | HWY | LIMITS FROM | LIMITS TO | PROJECT DESCRIPTION | FEDERAL PE AMOUNT REMAINING AS OF AUGUST 2016 ¹ | PE AUTHORIZATION DATE ² | LET DATE PER TXDOT DISTRICT ³ | PE OBLIGATION YEARS YEARS LAPSED SINCE AUTHORIZATION ⁴ | PE OBLIGATION YRS TO LAPSE FROM TXDOT DISTRICT LET DATE ⁵ |
|---|------------------------|----------|-------------|----------|-------|----------------------|--------------------|--|--|--|---|--|--|
| TXDOT DALLAS665.20918-45-381DALLASC.SPARK LANE FROM US 75GREENVILLE AVELANE ON NB US 75 FRONTAGE ROAD TO PARK LANE\$300,00007/26/200707/2018911TXDOT DALLAS119140918-22-151ELLISC.SHAMPTON ROAD AT RED OAK CREEKREPLACE EXISTING 1 LANE BRIDGE WITH A 2 LANE\$008/30/201204/201846TXDOT DALLAS550140261-01-041ELLISUS 67AT LAKE RIDGE PKWYCONSTRUCT GRADE SEPARATION (PHASE 1)\$2,804,13001/07/201308/2025312TXDOT DALLAS530810009-04-060ROCKWALLSH 66SH 205 (ROCKWALL SQUARE)FM 3549WIDEN FROM 2 LANE RURAL UNDIVIDED TO 4/8 LANE UNDIVIDED TO 4/8 LANE | TXDOT DALLAS | 684 | 0918-45-374 | DALLAS | МН | FROM WEST OF | EAST OF AUDELIA RD | IMPROVEMENTS AT SOUTH GREENVILLE AVE, ABRAMS RD, RICHLAND COLLEGE, | \$833,000 | 07/26/2007 | 07/2018 | 9 | 11 |
| TXDOT DALLAS119140918-22-151ELLISCSHAMPION ROAD AT RED OAK CREEKBRIDGE WITH A 2 LANE BRIDGE\$008/30/201204/201846TXDOT DALLAS550140261-01-041ELLISUS 67AT LAKE RIDGE PKWYCONSTRUCT GRADE SEPARATION (PHASE 1)\$2,804,13001/07/201308/2025312TXDOT DALLAS530810009-04-060ROCKWALLSH 66SH 205 (ROCKWALL SQUARE)FM 3549WIDEN FROM 2 LANE RURAL UNDIVIDED TO 4/6 LANE URBAN DIVIDED WITH 2/2 | TXDOT DALLAS | 665.2 | 0918-45-381 | DALLAS | CS | PARK LANE FROM US 75 | GREENVILLE AVE | LANE ON NB US 75 FRONTAGE ROAD TO PARK | \$300,000 | 07/26/2007 | 07/2018 | 9 | 11 |
| IXDOT DALLAS 55014 0261-01-041 ELLIS US 67 AT LAKE RIDGE PKWY SEPARATION (PHASE 1) \$2,804,130 01/07/2013 08/2025 3 12 TXDOT DALLAS 53081 0009-04-060 ROCKWALL SH 66 SH 205 (ROCKWALL SQUARE) FM 3549 WIDEN FROM 2 LANE RURAL UNDIVIDED TO 4/6 LANE URBAN DIVIDED WITH 2/2 COUPLET \$245,000 02/04/2013 05/2022 3 9 TXDOT DALLAS 11428.1 0918-45-817 DALLAS CS VARIOUS LOCATIONS IN CITY OF CARROLLTON - OFF- SYSTEM CITYWIDE SIGNAL SYSTEM UPGRADE TO SIGNAL \$0 12/04/2014 02/2017 2 3 | TXDOT DALLAS | 11914 | 0918-22-151 | ELLIS | CS | | | BRIDGE WITH A 2 LANE | \$0 | 08/30/2012 | 04/2018 | 4 | 6 |
| TXDOT DALLAS 53081 0009-04-060 ROCKWALL SH 66 SH 205 (ROCKWALL SQUARE) FM 3549 UNDIVIDED TO 4/6 LANE URBAN DIVIDED WITH 2/2 COUDE LIGAN SVICE \$245,000 02/04/2013 05/2022 3 9 TXDOT DALLAS 11428.1 0918-45-817 DALLAS CS VARIOUS LOCATIONS IN CITY OF CARROLLTON - OFF- SVSTEM CITYWIDE SIGNAL SYSTEM UPGRADE TO SIGNAL \$0 12/04/2014 02/2017 2 3 | TXDOT DALLAS | 55014 | 0261-01-041 | ELLIS | US 67 | AT LAKE RIDGE PKWY | | | \$2,804,130 | 01/07/2013 | 08/2025 | 3 | 12 |
| TXDOT DALLAS 11428.1 0918-45-817 DALLAS CS VARIOUS LOCATIONS IN CARROLLION - OFF- UPGRADE TO SIGNAL \$0 12/04/2014 02/2017 2 3 | TXDOT DALLAS | 53081 | 0009-04-060 | ROCKWALL | SH 66 | | FM 3549 | UNDIVIDED TO 4/6 LANE URBAN DIVIDED WITH 2/2 | \$245,000 | 02/04/2013 | 05/2022 | 3 | 9 |
| TOTAL SUM OF PE | TXDOT DALLAS | 11428.1 | 0918-45-817 | DALLAS | CS | | | UPGRADE TO SIGNAL CONTROLLERS | \$0 | 12/04/2014 | 02/2017 | 2 | 3 |

\$8,772,675

OBLIGATIONS

Notes: 1. Federal Preliminary Engineering Obligated Funds remaining as of August, 2016 2. PE Authorization Date: Date of obligation for Federal funding for project engineering phase 3. Let date per TXDOT District: Date of project letting as communicated by TXDOT 4. PE Obligation Years Lapsed Since Authorization: The number of years that have passed since federal funding was obligated 4. Det Obligation Years Lapsed Since Authorization: The number of years that have passed since federal funding was obligated

5. PE Obligation Years to Lapse From TXDOT District Let Date: The number of years that have passed from the date of project letting

| IMPLEMENTING AGENCY | TIP CODE | CSJ | COUNTY | HWY | LIMITS FROM | LIMITS TO | PROJECT DESCRIPTION | FEDERAL PE AMOUNT REMAINING AS OF AUGUST 2016 ¹ | PE AUTHORIZATION DATE ² | LET DATE PER TXDOT DISTRICT ³ | PE OBLIGATION YEARS YEARS LAPSED SINCE AUTHORIZATION ⁴ | PE OBLIGATION YRS TO LAPSE FROM TXDOT DISTRICT LET DATE ⁵ |
|-------------------------|----------|-------------|---------|---------|--|--|---|---|---------------------------------------|--|--|---|
| ARLINGTON | 40002 | 0747-04-073 | TARRANT | FM 157 | SOUTH COOPER ST SAFE SCHOOL CROSSING AT THE INTERSECTION OF SOUTH COOPER | SNOOTY FOX DRIVE/COOPER SQUARE CIRCLE | TRAFFIC SIGNAL AND CROSSWALKS | \$102,035 | 07/10/2015 | 08/2017 | 1 | 2 |
| ARLINGTON | 40004 | 0902-90-024 | TARRANT | VA | RIVER LEGACY PARK TRAIL EXTENSION FROM CURRENT EASTERN ENDPOINT | SH 360 | CONSTRUCT APPROX 0.5 MILE BIKE/PEDESTRIAN TRAIL EXTENSION | \$104,772 | 08/07/2015 | 03/2017 | 1 | 2 |
| ARLINGTON | 40005 | 0902-90-025 | TARRANT | VA | LYNN CREEK LINEAR PARK TRAIL EXTENSION FROM CURRENT EASTERN ENDPOINT | WINTER PASS TRAIL | CONSTRUCT APPROX 1.7 MILE BIKE/PEDESTRIAN TRAIL | \$162,879 | 08/07/2015 | 12/2017 | 1 | 2 |
| BRIDGEPORT | 40020 | 0902-20-114 | WISE | VA | PEDESTRIAN IMPROVEMENTS TO BRIDGEPORT ELEMENTARY SCHOOL ON 17TH STREET FROM EAST CATES STREET | ELEMENTARY DRIVE | PEDESTRIAN IMPROVEMENTS/SIDEWALKS TO BRIDGEPORT ELEMENTARY SCHOOL | \$28,790 | 11/04/2015 | 12/2016 | 1 | 1 |
| BURLESON | 53079 | 0902-50-104 | JOHNSON | cs | ON ALSBURY FROM HULEN ST | CR 1020 (APPROXIMATELY 0.2 MILES) | CONSTRUCTION OF AN EXTENSION OF ALSBURY BOULEVARD | \$1,287,880 | 01/14/2011 | 06/2018 | 5 | 7 |
| CLEBURNE | 11942 | 0902-50-113 | JOHNSON | VA | NOLAN RIVER ROAD SCHOOL ACCESS CORRIDOR FROM HARLIN DR | COUNTRY CLUB RD | PEDESTRIAN FACILITIES | \$0 | 09/08/2014 | 08/2016 | 2 | 2 |
| FORT WORTH | 25008 | 0172-06-092 | TARRANT | US 287 | MILLER AVE FROM KILLIAN ST TO COLLIN ST | WILBARGER ST FROM KILLIAN TO SB MARTIN LUTHER KING JR | INTERSECTION IMPROVEMENTS INCLUDING SIGNALIZATION, LIGHTING, MINOR LANDSCAPING, PEDESTRIAN AMENITIES, BUS TRANSIT IMPROVEMENTS, AND SIGNAGE | \$0 | 05/29/2015 | 05/2017 | 1 | 2 |
| FORT WORTH | 11785 | 0902-90-018 | TARRANT | CS | ON ROSEDALE ST FROM IH 30 | MILLER ROAD | ACTIVE CORRIDOR MANAGEMENT SYSTEM; REAL TIME TRAVELER INFORMATION WITH HIGH SPEED COMMUNICATIONS | \$67,200 | 01/28/2016 | 11/2016 | 0 | 0 |
| FORT WORTH | 11263.7 | 0902-48-688 | TARRANT | VA | PEACH STREET AREA FROM PEACH STREET | LIVE OAK CONNECTOR | CONSTRUCT THE LIVE OAK CONNECTOR: CLOSE PEACH STREET AND EAST 1ST STREET AT UP CROSSING: AND INSTALL FENCES TO RESTRICT PEDESTRIAN ACCESS ACROSS THE RR TRACKS | \$125,000 | 10/04/2007 | 02/2017 | 9 | 10 |
| MANSFIELD | 40015 | 0172-02-074 | TARRANT | BU 287P | MANSFIELD TRAIL CONNECTION TO CITY SPINE TRAIL FROM WEST OAK STREET | TOWN PARK | CONSTRUCT APPROX 0.4 MILE BIKE/PEDESTRIAN TRAIL ALONG BOTH SIDES OF FM 157/BUSINESS 287 | \$61,768 | 09/11/2015 | 08/2018 | 1 | 3 |
| NORTH RICHLAND HILLS | 11419 | 0902-48-576 | TARRANT | CS | FM 1938 (DAVIS BLVD) AT MID- CITIES BLVD | IN NORTH RICHLAND HILLS | ADD RIGHT AND LEFT TURN LANES ON ALL APPROACHES AND SIGNALIZATION IMPROVEMENTS | \$171,408 | 11/02/2006 | 07/2017 | 10 | 11 |
| TXDOT- FORT WORTH | 11853.2 | 0008-07-034 | TARRANT | SH 180 | DIVISION BICYCLE AND PEDESTRIAN PROJECT ON SH 180/DIVISION FROM COOPER | COLLINS | CONSTRUCT NEW BIKE TRAIL, 8- FOOT SIDEWALKS, PEDESTRIAN LIGHTING, BENCHES, LANDSCAPING, INFORMATIONAL KIOSKS, TRASH RECEPTACLES, AND BIKE RACKS WITHIN THE DISTRICT | \$0 | 06/29/2015 | 08/2017 | 1 | 2 |
| TXDOT- FORT WORTH | 52501 | 3372-01-010 | JOHNSON | FM 3391 | IH 35W | EAST OF CR 602 | WIDEN FROM 2 LANES TO 6 LANES FROM IH 35W TO HURST AVENUE AND 2 LANES TO 4 LANES FROM HURST AVENUE TO CR 602 | \$0 | 11/30/2011 | 11/2019 | 5 | 8 |

WESTERN SUBREGION PE AUDIT PROJECTS

| IMPLEMENTING AGENCY | TIP CODE | CSJ | COUNTY | HWY | LIMITS FROM | LIMITS TO | PROJECT DESCRIPTION | FEDERAL PE AMOUNT REMAINING AS OF AUGUST 2016 ¹ | PE AUTHORIZATION DATE ² | LET DATE PER TXDOT DISTRICT ³ | PE OBLIGATION YEARS YEARS LAPSED SINCE AUTHORIZATION ⁴ | PE OBLIGATION YRS TO LAPSE FROM TXDOT DISTRICT LET DATE ⁵ |
|------------------------|----------|-------------|---------|---------|--|--|---|---|---------------------------------------|--|--|---|
| TXDOT- FORT WORTH | 54019 | 0080-04-081 | HOOD | US 377 | EAST OF OLD ACTON HIGHWAY | END OF BRAZOS RIVER BRIDGE IN GRANB | WIDEN 4 LANE CONTINUOUS TWO- WAY LEFT TURN LANE TO 6 LANE DIVIDED WITH INTERCHANGE AT BU 377H | \$1,593,237 | 06/15/2012 | 08/2019 | 4 | 7 |
| TXDOT- FORT WORTH | 54104.1 | 0081-12-041 | TARRANT | IH 35W | US 81/287 SPLIT | DENTON COUNTY LINE | RECONSTRUCT FROM 4 TO 6 LANES WITH 2 TO 4 CONCURRENT HOV/MANGED TOLL LANES AND 4/8 TO 2/8 CONTINUOUS FRONTAGE ROAD LANES (SEGMENT 3C) (ULTIMATE) | \$0 | 06/15/2012 | 06/2035 | 4 | 23 |
| TXDOT- FORT WORTH | 20159 | 0094-02-121 | TARRANT | SH 183 | HANDLEY-EDERVILLE RD. | RUFE SNOW DRIVE; IN RICHLAND HILLS | CORRIDOR IMPROVEMENT ALONG BAKER BLVD/SH 183 INCLUDING SIDEWALKS AND CURB & GUTTER; REALIGN INTERSECTION AT ASH PARK AND BAKER BLVD; ADD WB RIGHT TURN LANES AT RUFE SNOW AND BAKER BLVD; ADD EB RIGHT TURN LANES AT HANDLEY EDERVILLE AND BAKER BLVD | \$331,120 | 04/09/2012 | 02/2017 | 4 | 5 |
| TXDOT- FORT WORTH | 11906 | 2418-01-012 | WISE | FM 1810 | AT US 287 | | STUDY FOR ALTERNATE ROUTE FOR FM 1810 FOR INTERSECTION WITH US 81/287; SPECIAL STUDY | \$400,000 | 05/31/2012 | 05/2016 | 4 | 4 |
| TXDOT- FORT WORTH | 11763 | 0902-48-722 | TARRANT | CS | ON CHAPEL CREEK BLVD | AT IH 30 | CONSTRUCT NEW 6 LANE BRIDGE WITH 4 THRU LANES, 2 LEFT TURN LANES, A SEPARATE U-TURN BRIDGE TO INCLUDE RIGHT-TURN LANES, APPROACHES, PEDESTRIAN IMPROVEMENTS, SIGNALIZATION, LIGHTING, AND RETAINING WALL IMPROVEMENTS | \$675,200 | 06/27/2012 | 09/2016 | 4 | 4 |
| TXDOT- FORT WORTH | 40012 | 0008-09-035 | PARKER | FM 5 | FM 5 PEDESTRIAN IMPROVEMENTS FROM AUTUMNWOOD DR | VILLAGE PARKWAY | CONSTRUCT APPROX 0.4 MILE SIDEWALK ALONG WEST SIDE OF FM 5 TO MCANULLY INTERMEDIATE SCHOOL | \$103,317 | 08/13/2015 | 04/2017 | 1 | 2 |
| WEATHERFORD | 40016 | 0902-38-123 | PARKER | VA | TOWN CREEK TRAIL PHASE II FROM HOLLAND LAKE PARK AND HOLLAND LAKE DRIVE | TEXAS DRIVE/WASHINGTON DRIVE | CONSTRUCT APPROX 1 MILE BIKE/PEDESTRIAN TRAIL EXTENSION | \$0 | 09/23/2015 | 10/2017 | 1 | 12 |
| WESTWORTH VILLAGE | 40018 | 0902-90-026 | TARRANT | VA | CITY TRAIL IMPROVEMENTS; APPROX 1.9 MILES OF W FORK TRINITY RIVER TRAILS EXTENSION | ALONG PUMPHREY DR SOUTH TO THE INTERSECTION OF SH183/TINKER DR AND ALONG ROARING SPRINGS RD TO CARB DR | SIDEWALK IMPROVEMENTS ALONG WHITE SETTLEMENT ROAD WEST OF HOLLOWAY STREET, AND SIDEWALK IMPROVEMENTS FROM BURTON HILL ROAD EAST TO THE WEST FORK, WEST TRINITY RIVER TRAIL | \$0 | 07/15/2015 | 07/2018 | 1 | 3 |
| | | | | | | ROARING SPRINGS RD TO CARB | BURTON HILL ROAD EAST TO THE | \$0 \$5,214,606 | 07/15/2015 | 07/2018 | 1 | |

Notes: 1. Federal Preliminary Engineering Obligated Funds remaining as of August, 2016 2. PE Authorization Date: Date of obligation for Federal funding for project engineering phase 3. Let date per TXDOT District: Date of project letting as communicated by TXDOT 4. PE Obligation Years Lapsed Since Authorization: The number of years that have passed since federal funding was obligated 5. PE Obligation Years to Lapse From TXDOT District Let Date: The number of years that have passed from the date of project letting

Transportation Conformity

Lowest Costs Ways to Meet Federal Air Quality Requirements So Roads Can be Built

House Transportation Planning Subcommittee

Chris Klaus North Central Texas Council of Governments September 28, 2016





SIGNIFICANCE OF TRANSPORTATION CONFORMITY

Billions of dollars in funding for a safe, efficient, and reliable multimodal transportation system...

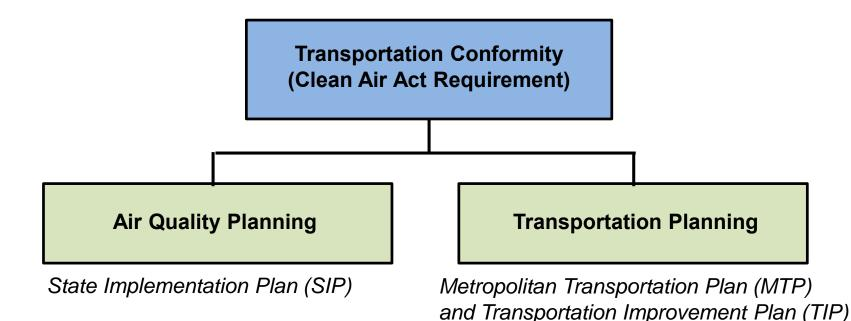
...Is based on a successful transportation conformity determination in nonattainment areas...

...which relies on local and State emission reduction solutions.

SUCCESSFUL TRANSPORTATION Priorities

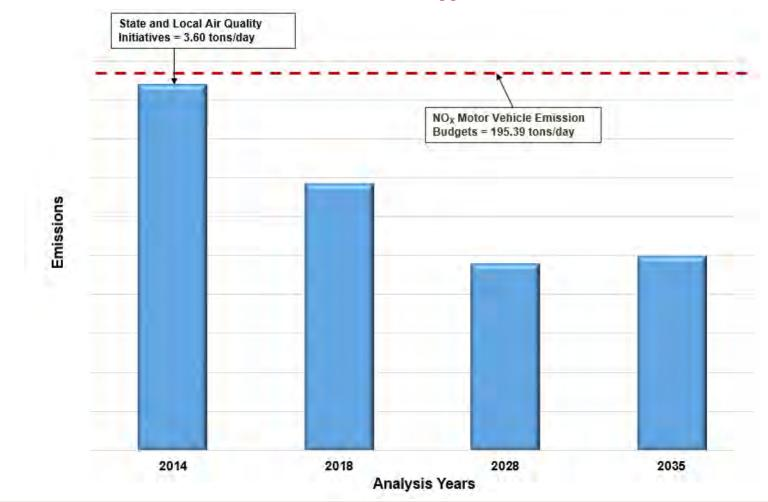
Conformity is essential in nonattainment areas Dallas-Fort Worth, Houston El Paso, San Antonio (Future)

Metropolitan Transportation Plan approval relies on successful USDOT conformity determination



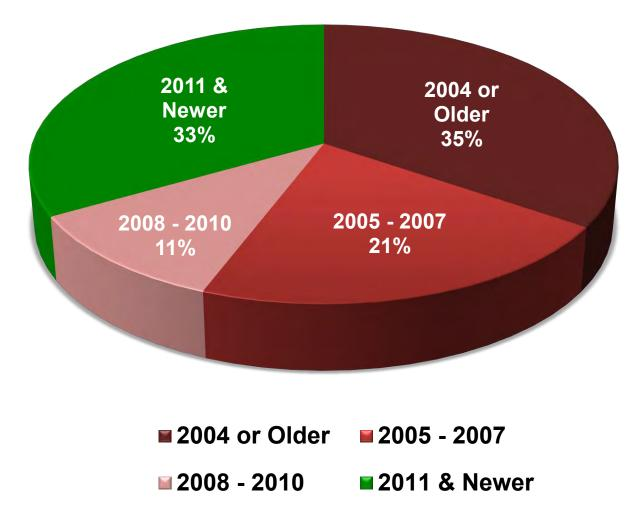
3

TRANSPORTATION CONFORMITY DFW Region NO_x Scenario



Emission limits (Motor Vehicle Emission Budgets) for conformity are predetermined, utilizing outdated assumptions

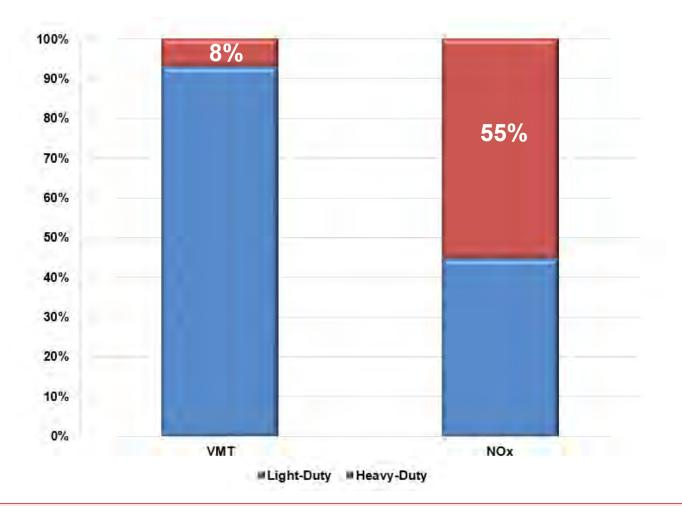
ACCELERATE FLEET TURNOVER Age Distribution of Registered Heavy-Duty Vehicles



67% of Heavy-Duty Vehicles Pre-Date Current Engine Emissions Standards

35% are 2004 or Older, with NO_X Emissions Rates 20x higher than new engines

Vehicle Miles of Travel and NO_X Heavy-Duty vs. Light-Duty Vehicles

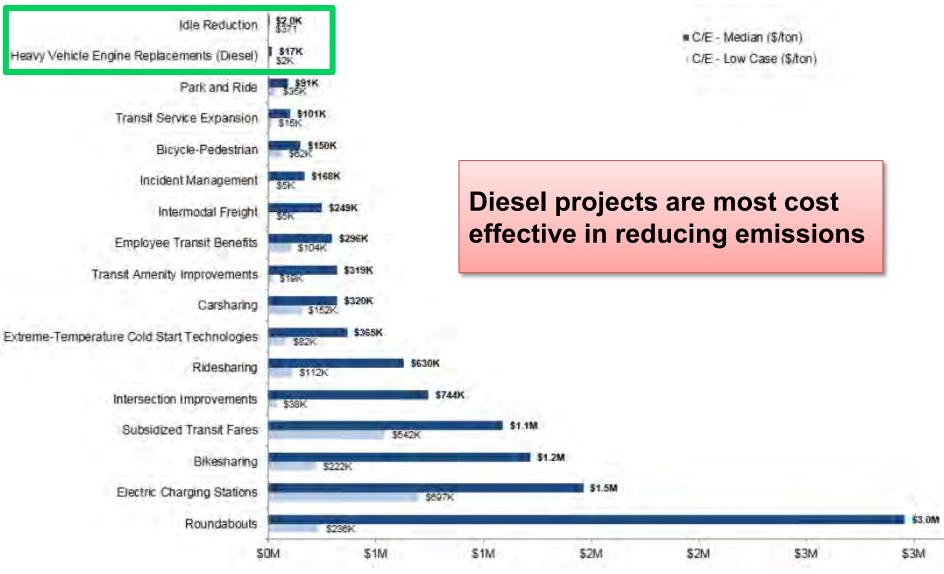


Approximately 8% of heavy-duty vehicles account for 55% of emissions

VMT = Vehicle Miles Traveled

Source: 2016 Dallas-Fort Worth Transportation Conformity, http://www.nctcog.org/trans/air/conformity/2016TransportationConformity.asp

PROGRAM COST EFFECTIVENESS¹ Cost per Ton NO_x Reduced



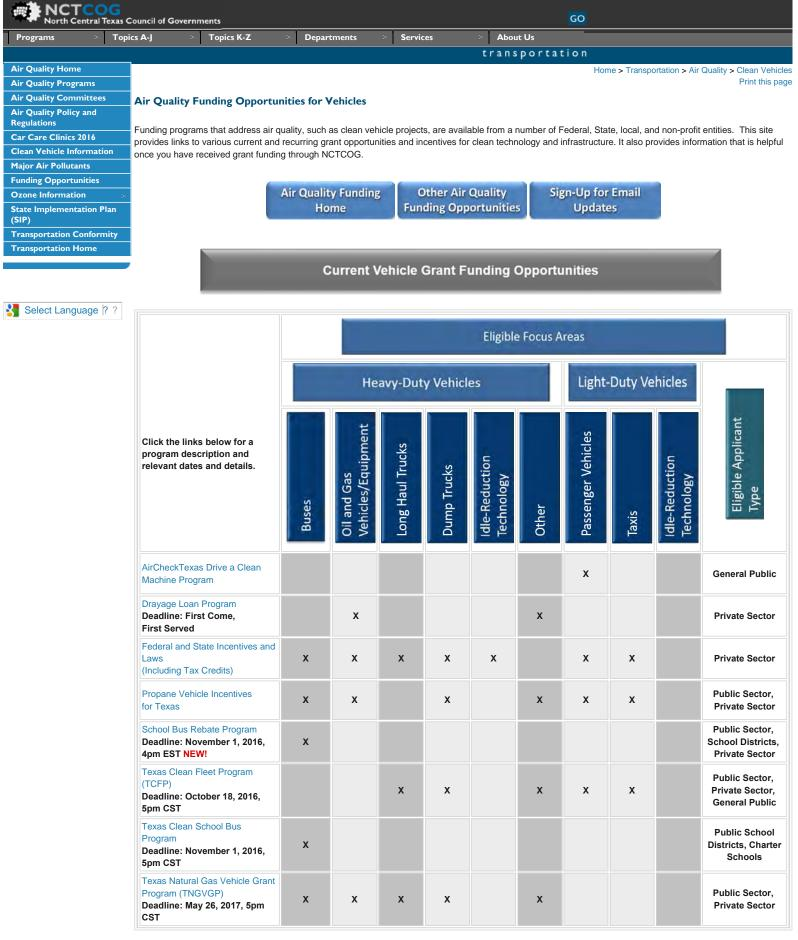
¹ Source: FHWA-Cost Effectiveness Tables Summary. <u>http://www.fhwa.dot.gov/environment/air_quality/cmaq/reference/cost_effectiveness_tables/costeffectiveness.pdf</u>, page 13.

FURTHER INFORMATION

Chris Klaus Senior Program Manager cklaus@nctcog.org 817-695-9286

Additional information on Dallas-Fort Worth Transportation Conformity: <u>http://www.nctcog.org/trans/air/conformity/</u>

ELECTRONIC ITEM 3.5



NCTCOG Funding Opportunity Archive

If you have any questions on upcoming funding opportunities, please e-mail AQgrants@nctcog.org.

10/4/2016 8/29/2016 BM/MG

CONTACT US | SITE MAP | LEGAL | SYSTEM REQUIREMENTS

North Central Texas Council of Governments | 616 Six Flags Drive P.O. Box 5888 Arlington, TX 76005-5888 Main Operator: (817) 640-3300 | Fax: (817) 640-7806 📻 😏 You 🌆 🖸

ELECTRONIC ITEM 3.6



Please join the North Central Texas Stewardship Forum as we discuss planning for our energy future in North Central Texas.

Topics include:

- Legislative Update on Energy items prior to the 85th Legislative Session
- Energy on Campus
- LED Lighting Implementation
- Innovative City and Community Partnerships
- Funding Opportunities for Energy Efficiency

A great event for: Energy managers, facility managers, local governments, independent school districts, colleges, private industry, or anyone wanting to make a sustainable impact on energy in North Central Texas!

For more information about the North Central Texas Stewardship Forum, please visit www.nctcog.org/stewardship

Date: October 26, 2016

Time: 9:30 AM - 3:30 PM

Cost: None

Space is limited to 100 people.

Location: West Irving Library, 4444 W. Rochelle Road, Irving, TX 75062

Please fill out the following form to register. * indicates required fields.

| First, Last Name* Title Address* | |
|----------------------------------|--|
| | |
| Address* | |
| | |
| City, State, Zip Code* | |
| E-Mail* | |
| Phone*, Fax | |
| | |
| | |

For further information, please contact: REvans@nctcog.org or KRonneberg@nctcog.org.

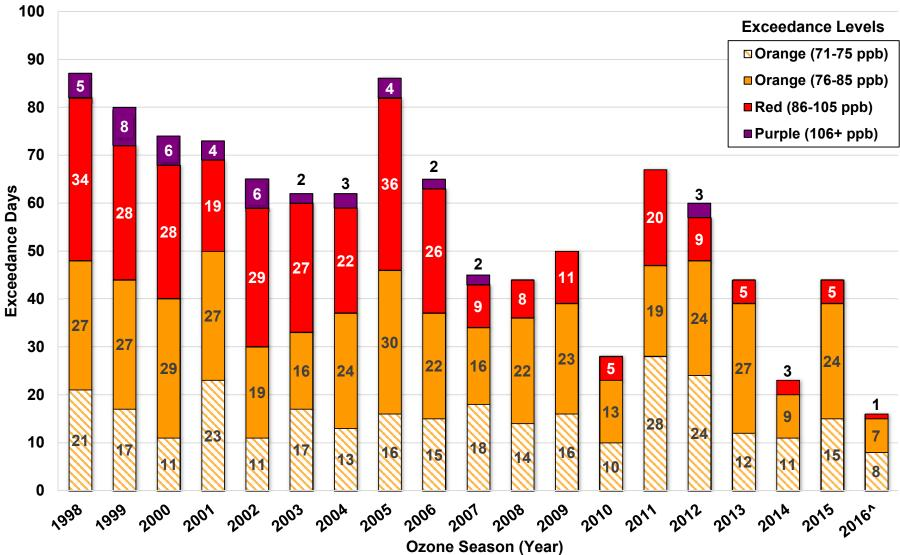
Return to the Events Page.

CONTACT US | SITE MAP | LEGAL | SYSTEM REQUIREMENTS

North Central Texas Council of Governments | 616 Six Flags Drive P.O. Box 5888 Arlington, TX 76005-5888 Main Operator: (817) 640-3300 | Fax: (817) 640-7806

2016 OZONE SEASON

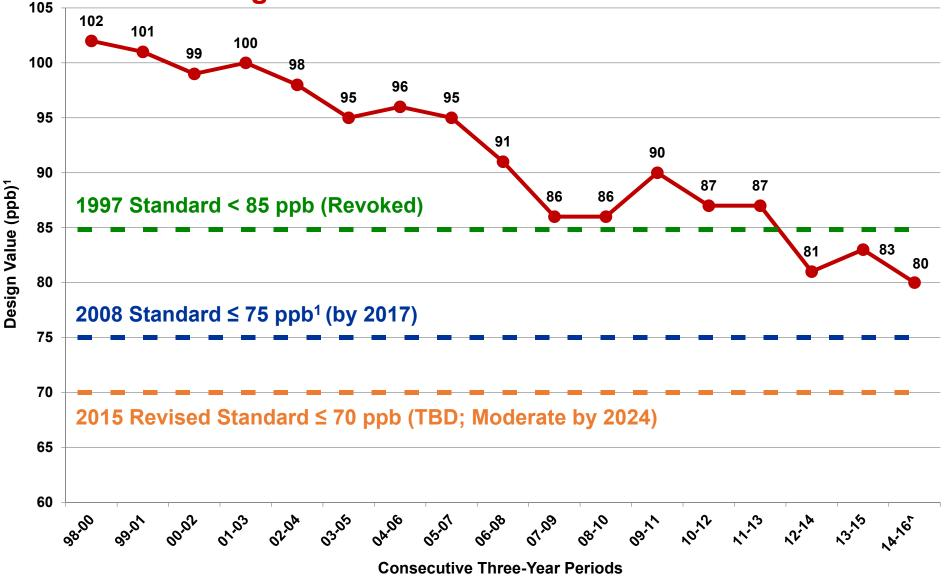
Eight-Hour Ozone Exceedance Days Based on 70 ppb Standard



Exceedance Level indicates daily maximum eight-hour average ozone concentration. Exceedance Levels are based on Air Quality Index (AQI) thresholds established by the EPA for the for the revised ozone standard of 70 ppb.

= Additional level orange exceedance days under the revised standard that were not exceedances under the previous 75 ppb standard. (AQI level orange = 71-75 ppb) ^Not a full year of data, current as of 9/28/2016 Source: TCEQ, <u>http://www.tceq.state.tx.us/cgi-bin/compliance/monops/8hr_monthly.pl</u> ppb = parts per billion

2016 OZONE SEASON Eight-Hour Ozone Historical Trends



¹Attainment Goal - According to the US EPA National Ambient Air Quality Standards, attainment is reached when, at each monitor, the *Design Value* (three-year average of the annual fourth-highest daily maximum eight-hour average ozone concentration) is less than or equal to 70 parts per billion (ppb). ^Not a full year of data, current as of 9/28/2016.

MINUTES

Regional Transportation Council PUBLIC MEETINGS

Fiscal Year 2016 and Fiscal Year 2017 Unified Planning Work Program (UPWP) Modifications

Regional 10-Year Plan and Priorities

Fleet Funding Opportunities: Fleets for the Future and Upcoming Grants

Marketing Efforts for the DFW Connector Pilot Program

Meeting Dates and Locations

The North Central Texas Council of Governments (NCTCOG) held public meetings as follows:

- 1. Monday, Sept. 12, 2016 6:30 pm Bedford Public Library (Bedford); attendance: 6; moderated by Ken Kirkpatrick, Senior Counsel for Transportation
- Wednesday, Sept. 14, 2016 2:30 pm North Central Texas Council of Governments (Arlington); attendance: 13; moderated by Dan Kessler, Assistant Director of Transportation
- Tuesday, Sept. 20, 2016 6:30 pm Meadows Conference Center (Dallas); attendance: 9; moderated by Dan Lamers, Senior Program Manager

Public Meeting Purpose and Topics

The public meetings were held in accordance with the NCTCOG Transportation Department Public Participation Process, which became effective June 1, 1994, as approved by the Regional Transportation Council (RTC), the transportation policy board for the Metropolitan Planning Organization (MPO) and amended on February 12, 2015. Staff presented information about:

- 1. Fiscal Year 2016 and Fiscal Year 2017 Unified Planning Work Program (UPWP) Modifications – presented by Dan Kessler
- 2. Regional 10-Year Plan and Priorities presented by Elizabeth Whitaker (Bedford); Adam Beckom (Arlington); Dan Lamers (Dallas)
- 3. Fleet Funding Opportunities: Fleets for the Future and Upcoming Grants presented by Amy Hodges
- 4. Marketing Efforts for the DFW Connector Pilot Program presented by Ken Kirkpatrick (Bedford); Mindy Mize (Arlington); Amanda Wilson (Dallas)

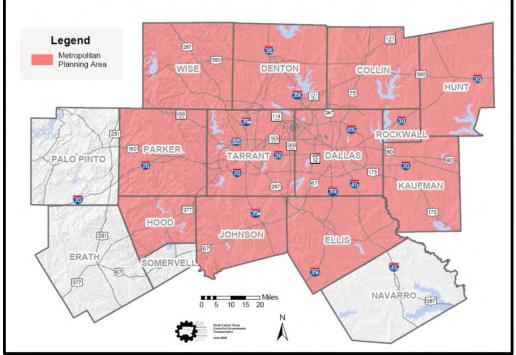
The NCTCOG public meetings were held to educate, inform and seek comments from the public. Comments were solicited from those present who wished to speak for the record. The presentations made at the meetings are available at <u>www.nctcog.org/input</u>, and a video recording of the public meeting held in Arlington Sept. 14, 2016, was posted at <u>www.nctcog.org/video</u>.

Each person who attended the public meetings received a packet with a meeting agenda, a sheet on which to submit written comments and copies of the presentations.

Summary of Presentations

A. Fiscal Year 2016 and Fiscal Year 2017 Unified Planning Work Program (UPWP) Modifications





Unified Planning Work Program for Regional Transportation Planning

- Task 1 Administration and Management
- Task 2 Transportation Data Development and Maintenance
- Task 3 Short-Range Planning and Programming, and Air Quality and Transit Operations
- Task 4 Metropolitan Transportation Plan
- Task 5 Special Studies and System Operations

New Initiatives – Transportation Planning Funds

| Project | Financial Action | Description |
|---|------------------|---|
| Coordination of Transportation and Environmental Planning Processes – Quantifying Benefits of Stewardship Efforts (4.03) | \$100,000 TPF | Add project and funding to quantify quality-of-life benefits and return on investment for pursuing environmental stewardship activities, and support stewardship education. |
| Performance-based Planning Coordination (4.05) | \$ 50,000 TPF | Add project and funding to support the coordination of performance-based planning activities to meet federal and state regulations |
| Congestion Management Planning and Operations – Automated Vehicles: Planning (5.05) | \$150,000 TPF | Add project to support planning activities associated with the arrival of automated vehicles and their impact on the transportation system. |

New Initiative – Other Funding Sources

| Project | Financial Action | Description |
|--|-------------------------------------|--|
| Congestion Management Planning and Operations – Automated Vehicles: Development and Deployment (5.05) | \$400,000 STBGP* \$ 50,000 Local | Add project and funding, including Transportation Development Credits, to support the development and deployment of automated vehicles. |

Adjustments to Existing Projects – Other Funding Sources

| Project | Financial Action | Description |
|---|--------------------|---|
| Transportation Data Management – Data- Supported Transportation Operations and Planning (D-STOP) in the Dallas- Fort Worth Area (2.02) | \$75,000 RTC Local | Add funding for year two of University Partnership Program project on Travel Modeling in an Era of Connected and Automated Transportation Systems |
| Regional Transportation Studies (5.01) | \$50,000 TxDOT | Add TxDOT funding to conduct US 380-Collin County and SH 190 East Branch projects previously programmed with TPF, and amend text to reflect that work will be carried out with other funding sources. |

Adjustments to Existing Projects – Other Funding Sources

| Project | Financial Action | Description |
|--|-----------------------------------|--|
| Land-use/Transportation Initiatives – Bicycle and Pedestrian Engineering (5.03) | \$200,000 CMAQ \$ 50,000 Local | Add project and funding for the preliminary engineering of the Midlothian-to-Waxahachie Regional Veloweb Shared-use Path and NCTCOG staff oversight activities. |

Transportation Planning Funds Two-Year Summary

| FY2016 and FY2017 US FTA (5303) | \$ 5,369,741 |
|---|--------------|
| FY2016 and FY2017 US FHWA (Estimated PL) | \$13,427,584 |
| FY2015 US FHWA (Estimated PL-Carryover) | \$ 6,214,898 |
| Total Transportation Planning Funds | \$25,012,223 |
| Anticipated Expenditures | \$21,701,000 |
| PL Balance to Carry Over to FY2018 | \$ 3,311,223 |

- More detailed information on the budget was provided as a handout in the public meeting packet
- Modification Schedule
 - Sept. 12, 14 and 20 Public meetings
 - Sept. 23 Action by Surface Transportation Technical Committee
 - Oct. 13 Action by Regional Transportation Council
 - Oct. 27 Action by NCTCOG Executive Board
 - o Oct. 28 Submittal to Texas Department of Transportation

B. Regional 10-Year Plan and Priorities

Background

- o In 2004, Category 2 funds were received through Fiscal Year (FY) 2020
 - Category 2 funds are used to implement mobility and capacity projects
 - Additional Category 2 funds have not been allocated to the region since that time
- The Regional Transportation Council (RTC) programmed Category 2 funds by creating a 10-year project priorities map
 - Staff proposes to follow a similar process for selecting the next round of Category 2 funds
- In June 2016, the Texas Transportation Commission (TTC) announced that new Category 2 funds would be allocated for FY 2017 to FY 2026

- Proposition 1 funds were previously placed into Category 2, for ease of implementation
- Future Category 2 funds will include Proposition 1 and Proposition 7 allocations
 - Proposition 1 funds approved by voters in November 2014, providing \$1.74 billion to the State Highway Fund from the Rainy Day Fund
 - North Texas received over \$890 million in the first three years for traditional, non-tolled roadway projects
 - Proposition 7 is the constitutional amendment for transportation funding approved by voters in November 2015, with funds being available starting FY 2018
 - ✓ Portions of revenue from the general sales and use, motor vehicle sales and rental taxes will be allocated to the State Highway Fund for non-tolled projects

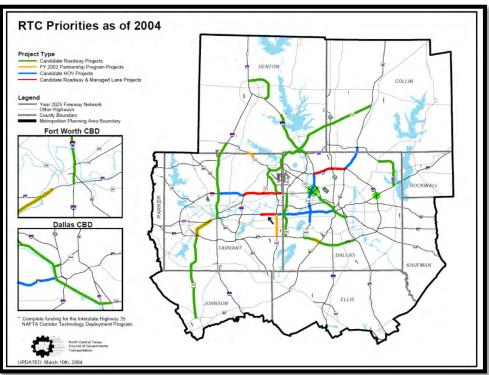
House Bill (HB) 20 Requirements

- HB 20, passed by the 84th Texas Legislature, required the Texas Department of Transportation (TxDOT) and Metropolitan Planning Organizations (MPOs) to:
 - Develop a 10-year plan for the use of allocated funds
 - Use performance-based planning and project selection
 - Develop criteria that consider:
 - ✤ Safety
 - Congestion
 - Economic development opportunities
 - Available funding
 - Effects on the environment, including air quality
 - Socioeconomic effects, including adverse health or environmental effects on minority or low-income neighborhoods
 - Any other factors deemed appropriate by the planning organization

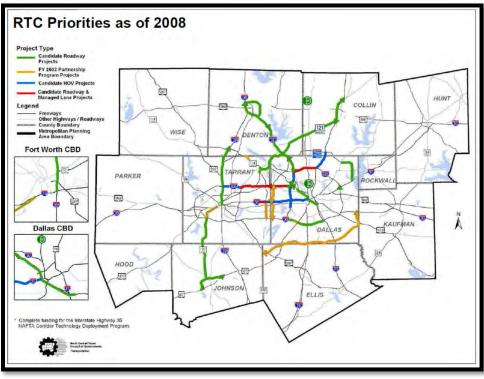
Proposed 10-Year Plan Development Process

- o Inventory and reassess projects from previous 10-year planning efforts
- Coordinate with TxDOT districts to assess project timing and estimated construction costs
- Review the 2027 network year of Mobility 2040 (the current Metropolitan Transportation Plan (MTP)) to identify the next set of candidate priority projects
- Review and refine performance measures used to develop Mobility 2040 for use in this effort
- Develop draft map and project listing
- Financially constrain project listing/map of projects
- Solicit public review and comment
- o Solicit technical committee review and comment
- Solicit RTC review and action
- o Transmit final plan to TxDOT/TTC

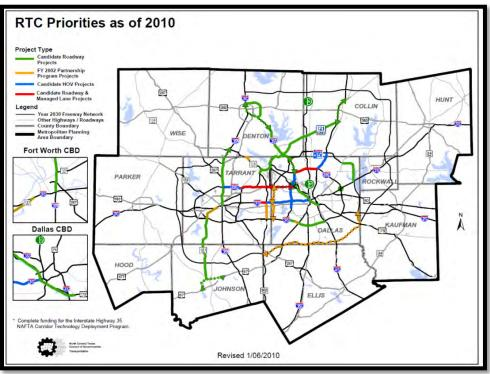
RTC Priorities as of 2004



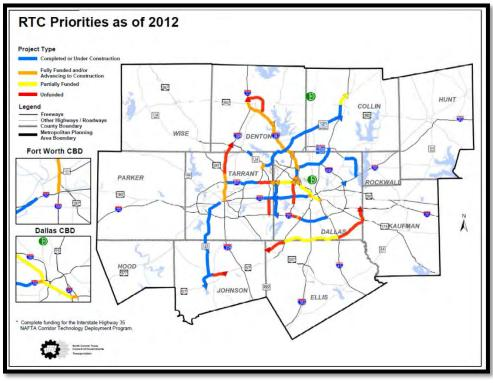
RTC Priorities as of 2008

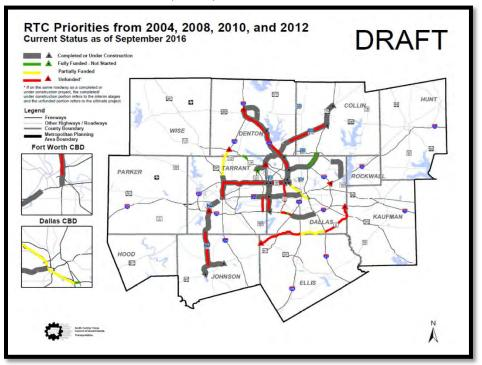


RTC Priorities as of 2010



RTC Priorities as of 2012





• RTC Priorities from 2004, 2008, 2010 and 2012

Performance Measures Under Consideration

- During the development of Mobility 2040, all limited access facilities in the region were evaluated using a technical, data-driven approach
- Performance measures were developed in response to MAP-21 national goals
- Scores were used to rank and prioritize improvements in Mobility 2040
- Staff proposes to use similar performance measures to prioritize improvements in response to the HB 20 10-year plan requirements
- Other measures related to future transportation system needs may be considered
- o Below are the Mobility 2040 performance measures:

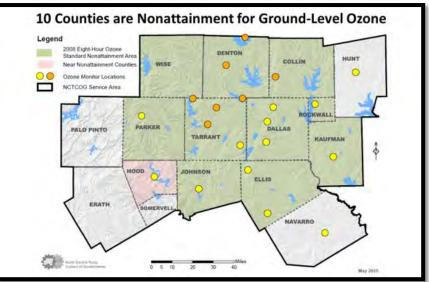
| Performance Measure Criteria |
|--|
| Traffic Volume/Roadway Capacity |
| Speed |
| Crash Rate |
| Pavement Conditions |
| Basic Employment |
| Number of Trucks |
| Environmental Justice Index |
| Planning Status, Funding Availability, |
| Constraints, and System Continuity |
| |

Regional Funding Allocation From Fiscal Year 2017 to Fiscal Year 2026

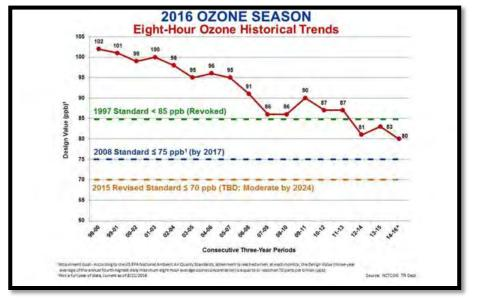
- o Anticipate over \$6 billion in funding for surface transportation improvements
- $\circ~$ Project needs must be constrained to funding sources identified
 - Includes funding categories with Regional Transportation Council and/or joint RTC/TxDOT selection authority

| Funding Category* | Funding (\$ in Billions) |
|--|--------------------------|
| CAT 2: Metropolitan Corridor (Includes | \$3.79 |
| Prop 1 Funding for FY 2017) | \$3.79 |
| CAT 4: Statewide Connectivity Corridor | \$.028 |
| (Includes Prop 1 Funding for FY 2017) | φ.020 |
| CAT 5: Congestion Mitigation and Air | \$1.09 |
| Quality Improvements (CMAQ) | \$1.09 |
| CAT 7: Metropolitan Mobility and Rehab | \$1.41 |
| (STP-MM) | φ1.41 |
| CAT 12: Strategic Priority Funding | \$.253 |
| TOTAL | \$6.57 |
| | |

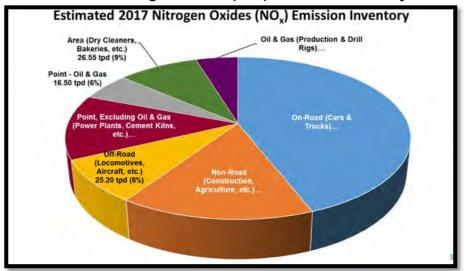
C. Fleet Funding Opportunities: Fleets for the Future and Upcoming Grants
 North Central Texas Air Quality

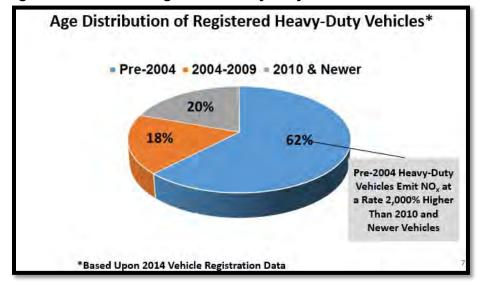


Historical Ozone Trends



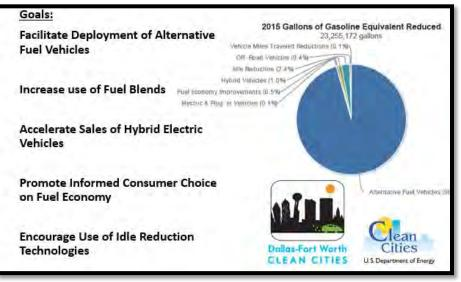
Estimated 2017 Nitrogen Oxides (NO_x) Emission Inventory





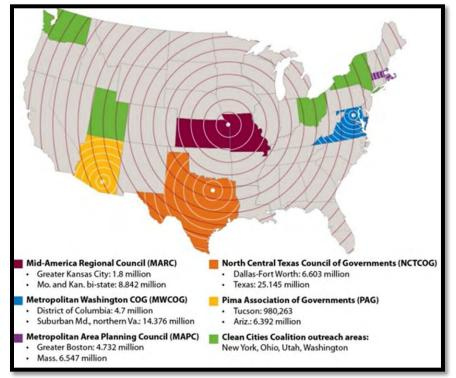
Age Distribution of Registered Heavy-Duty Vehicles

Dallas-Fort Worth Clean Cities Coaltion



- Fleets for the Future responds to several of the air quality emphasis areas:
 - High-emitting vehicles/equipment
 - Low speeds
 - Idling
 - Vehicle miles of travel
 - Energy and fuel use
 - Cold starts
 - Hard accelerations
- Fleets for the Future: Cooperative Procurement Grant
 - Project overview

- National partnership between regional councils, Clean Cities coalitions and industry leaders
- Dedicated to advancing fuel-efficient vehicle technologies through targeted outreach, education and deployment best practices
- Coordinates regional and national scale procurement initiative designed to consolidate bulk orders of alternative fuel vehicles
- Focuses on reducing the incremental costs of alternative fuel vehicles and supporting infrastructure
- Creates best practices and templates on vehicle procurement strategies and policies



National Partnership

- Goals of Regional Procurement
 - o Facilitate deployment of alternative fuel vehicles
 - Cut petroleum use
 - Minimize emissions
 - Save on fuel costs
 - Improve energy security
 - Decrease cost of alternative fuel vehicles
- Regional and National Scale Procurement Initiative
 - o Approach

0

- Regional-scale cooperative procurement
- Best practices and templates
- Technologies of focus
- Propane

- Electric
- Natural gas
- Bio-diesel/ethanol
- Related infrastructure

Regional Cooperative Procurement

- Cooperative procurement types to consider
 - Bulk procurement
 - Vendor bid based on bulk quantity of specific vehicle
 - Tiered pricing based on quantity ranges
- Enhancements to existing purchasing contract options (e.g. H-GAC buy or buy board)
 - Tiered pricing based on quantity ranges
 - Reservation system to facilitate bulk orders
 - Add vehicle types not currently available

Next Steps

- o Establish priorities through consultation with working group
 - Central Freight Lines
 - City of Benbrook
 - City of Coppell
 - City of Dallas
 - City of Denton
 - City of Plano
 - City of Southlake
 - Texas Department of Transportation

Schedule

| Milestone | Estimated Timeframe |
|---|--------------------------|
| Establish Working Group | August 2016 |
| Distribute Fleet Survey | August 2016 |
| Analyze Survey Results | September - October 2016 |
| Identify Priority Vehicles & Specifications | November 2016 |
| Develop Procurement Strategy | Winter 2016/2017 |
| Facilitate Cooperative Purchases | Spring 2017 - 2018 |

Grant Opportunities

o Grant opportunities can be found at www.nctcog.org/aqfunding

Propane Council of Texas (PROCOT)

o Propane vehicle incentives for Texas: www.propanecounciloftexas.org

- Funding offered to purchase new propane-powered vehicle or convert existing vehicles to propane
- Eligibility private fleets (business or nonprofit with three or more vehicles)
- Funding levels up to \$7,500 per vehicle
- Propane mower incentive program
 - Funding offered to purchase new propane-powered or duel-fuel mowers and conversions
 - Eligibility commercial landscapers, parks departments, school districts, businesses and farmers
 - Funding levels up to \$1,000 per mower or conversion

North Texas Airport Emissions Reduction 2016 Call for Projects

- Funding offered to replace or repower diesel-powered ground support equipment (GSE) at airports
 - Eligibility public, private and nonprofit entities operating diesel-powered GSE at airports
 - GSE must operate in 10-county ozone nonattainment area
 - Projects must achieve a reduction in NO_x emissions
- Funding levels reimbursement of 25-40 percent of incremental cost
 - Replacement up to 25 percent of incremental cost
 - Repower up to 40 percent of incremental cost
 - \$600,000 in available grant funding
- Deadline November 18, 2016

Texas Emmissions Reduction Plan (TERP)

o Available grants

| Program | Next Planned Grant Round | Grant Funds Available | Workshops at NCTCOG Offices |
|--|--------------------------------|--------------------------|--|
| Clean Transportation Triangle Program and Alternative Fueling Facilities Program | NOW ACCEPTING APPLICATIONS! | \$5.9 Million | 9/15/2016, 1:30p |
| Drayage Truck Incentive Program | Fall 2016 | \$4.7 Million | None scheduled |
| Emissions Reduction Incentive Grants | Fall 2016 | \$51.7 Million | 11/17/2016, TBD (General Session) 12/15/2016, TBD (Application Session) |
| New Technology Implementation Grants | NOW ACCEPTING APPLICATIONS! | \$3.5 Million | None scheduled |
| Rebate Grants | Spring 2017 | \$10 Million | None scheduled |
| Texas Clean Fleet Program | NOW ACCEPTING APPLICATIONS! | \$5.9 Million | 9/20/2016, 2:00p |
| Texas Clean School Bus Program | NOW ACCEPTING APPLICATIONS! | \$5.9 Million | None scheduled |
| Texas Natural Gas Vehicle Grant Program | NOW ACCEPTING APPLICATIONS! | \$37.8 Million | None scheduled |

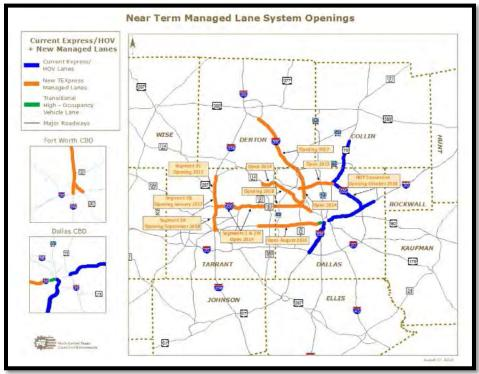
o Assistance with grant applications



D. Marketing Efforts for the DFW Connector Pilot Program

Background

- o TollTag users have a higher payment rate than ZipCash users
- Pilot initiated per RTC's suggestion to TxDOT
- Test ability to cover collection risk for pay-by-mail/ZipCash users
- Periodically increase pay-by-mail surcharge (at 90, 180 days)
- Market-driven approach to increase TollTag usage (currently 70 percent TollTag/30 percent ZipCash on DFW Connector)
- Potential to apply lessons learned to IH 35W corridor (TxDOT has collection risk)
- The RTC approved marketing recommendations for DFW Connector pilot program on August, 11, 2016



DFW Connector Pilot Program Corridor

Marketing Efforts for DFW Connector Pilot Program

- TollPerks for new TollTag customers
- o Prize giveaways
- Preloaded TollTags to targeted areas
- o TollTag sales at inspection stations in targeted areas
- o TollTag sales at car dealerships in targeted areas

TollPerks for New TollTag Costumers

- o Concept
 - TollPerks points can be redeemed for exclusive rewards from Dallas-Fort Worth area merchants
 - Additional TollPerks are given to new TollTag customers
 - TollTag must be tied to a credit card/bank account
 - Market in concert with prize giveaway
- o Estimated cost
 - See prize giveaway information

Prize Giveaways

- o Concept
 - One or more grand prizes for a vacation destination or North Texas area sporting team to be given away
 - New TollTag customers are entered into a drawing
 - TollTag must be tied to a credit card/bank account
 - Use advertising such as billboards along DFW Connector and

online/digital ads

- Estimated cost
 - Prize pool: \$5,000
 - Marketing: \$40,000

Preloaded TollTags to Targeted Areas

- o Concept
 - Preloaded TollTags are offered to high use ZipCash customers in average-to low-income zip codes using the DFW Connector
 - \$20 credit is offered, but TollTag must be tied to a credit card/bank account
 - Use direct mail piece to advertise to target group of ZipCash users on DFW Connector
 - Target 10,000 users
- Estimated costs
 - Incentives up to \$200,000
 - Staff/marketing up to \$30,000

TollTag Sales at Inspection Stations in Targeted Areas

- Concept
 - TollTag package offered to customers going through annual inspection process
 - TollTag must be tied to a credit card/bank account
 - Target inspection stations where highest concentration of users of the DFW
 Connector live
 - Participating inspection stations will receive \$5 per TollTag sold through the North Texas Tollway Authority (NTTA)
 - Joint RTC/NTTA staff communication/coordination effort
- o Estimated Cost
 - \$10,000

TollTag Sales at Car Dealerships in Targeted Areas

o Concept

- TollTag package is offered to purchasers of vehicles as a part of dealer benefits package (e.g. free oil changes)
- TollTag must be tied to a credit card/bank account
- Target dealerships around highest concentration of DFW Connector users
- Dealership will receive incentive for participating (\$5 per tag through NTTA)
- Joint RTC/NTTA staff communication/coordination effort
- o Estimated Cost
 - \$10,000

ORAL COMMENTS RECEIVED AT MEETINGS

(Meeting Location in Parenthesis)

Regional 10-Year Plan and Priorities

John Gillum, Citizen (Bedford)

A. Congestion on US 380

Question: Since I moved to Prosper in 2012, my commute time to work on US 380 has tripled because of the congestion. TxDOT held a public meeting several months ago regarding the expansion of this road, and I've been coordinating with them to see if the project can be expedited. They said it is fully funded. Can you confirm the status of this project?

Summary of response by Elizabeth Whitaker. The expansion of US 380 is a priority. It might not be on any of the maps in our presentation because they tend to highlight freeeways and tollways. I can coordinate with you after the meeting to show you our recommendations for US 380 in Mobility 2040 as well as the project's implementation schedule.

Michael Hasler, City of Duncanville (Arlington)

A. Status of US 67

Comment. I noticed US 67 is not included on any of the maps in the 10-year plan presentation. Am I missing something?

Summary of response by Adam Beckom: The maps in this presentation feature past priorities so a recently funded project may not yet be included on them. However, we will be taking the new list of projects out to the public in November.

Ingrid Kelley, Bike Friendly Arlington (Arlington)

A. Transportation infrastructure in North Central Texas

Comment: I know you all are working hard to address transportation problems in the region, but I would like to request a more vast infrastructure. Freeways are overcrowded before they're even completed. I don't see any signs of metro rail going in. An expansion of public transportation would eliminate reliance on individual transportation and benefit senior citizens and individuals with driving limitations. I found out through personal experience what it's like to not have the option to drive a car in Arlington. It was eye-opening for me. As a cyclist, I can only dream of riding my bike throughout the metroplex. Safety issues and road rage prevent me from being on the road alone as a cyclist. Bicycle trails and future rail lines need to be connected to the TRE. TRE availability also needs to be expanded. I work at Baylor University Medical Center in Dallas. If I drive to Centreport/DFW, I'm already halfway to Dallas, and the rail schedule doesn't accommodate me because I work on the weekends.

Summary of response by Dan Kessler. We're working on TEX Rail. We're looking at the TRE and other rail lines. One of our biggest challenges, however, is that many cities in the metropolitan area are not members of our transit authorities. We don't have a mechanism in these cities to develop a revenue stream for public transit. We have been to the legislature numerous times and have asked to hold a regional election for residents to vote on becoming

members of the regional transit system. We are incredibly grateful for the funding we received from the state legislature, but most of the funding is restricted and cannot be used on transit or toll roads. However, virtually all the large cities, including Arlington, Grand Prairie and Mesquite, are very pro-transit and want to be part of a regional system. We have transit-oriented development plans in places where there isn't transit yet. The mayors of Fort Worth, Arlington, Grand Prairie, Irving and Dallas are working on linking all of their cities via a bicycle trail. We just haven't found a way yet to overcome the instutional challenges related to funding. We need more people like you to tell elected officials transit should be a higher priority.

Summary of response by Curvie Hawkins: I work for the Fort Worth Transportation Authority, and we just completed our transit master plan, which is unconstrained and focuses on needs and desires. Starting Oct. 24, TRE service will increase by 40 percent during the week and 100 percent on Saturdays.

Gail Belton, Citizen (Dallas)

A. Status of IH 635 East

Comment: IH 635 East doesn't appear to be included on the 10-year maps.

Summary of response by Dan Lamers: The map includes previous efforts conducted, and the RTC had not yet identified IH 635 East as a high priority when it was created. It is a map of the previous 10-year priorities. We will bring you a list of projects the RTC will focus on in the next 10 years in the next month or so, and I guarantee IH 635 East will be on that new map.

B. Additional transportation funding

Comment: Do you think the legislature will provide additional transportation funding during the upcoming legislative session?

Summary of response by Amanda Wilson: We had two legislative sessions that dealt with transportation funding, and I think a third session will be challenging. I don't hear a lot of discussion regarding transportation for this next legislative session. However, TxDOT, MPOs across the state and transportation advocacy groups are speaking to members of the legislature and aren't giving up on the topic. I think we'll still be making the case that we're thankful for the funding but there's more to be done, but I think the legislature sees other priorities they need to address.

Summary of response by Dan Kessler. The last legislative session was a landmark for transportation, but they exhausted most of the financial options that didn't include a tax increase. Any more substantial funding would probably require a gas tax or vehicle registration tax increase.

Summary of response by Dan Lamers: The same situation is occurring at the federal level. You all have representatives at both the state and federal level whom you need to let know how you think transportation should be funded.

Lauren Patterson, Citizen (Dallas)

A. Alternative transportation methods

Comment: Whenever I attend one of these meetings, the number one thing discussed is decreasing the number of vehicles on the road yet a lot of the money seems to be dedicated to building more roads. We're not allocating more funds for alternative modes of transportation.

Summary of response by Dan Lamers: The RTC adopted Mobility 2040, the long-range transportation plan, this past spring, and it addresses alternative modes of transportation. The theme of the plan is all about options. If you have time, review the Mobility 2040 document. You'll see a heavy emphasis on alternative options. The legislature was happy to provide us with new funding. We said thank you, but we still need more because the money cannot be used for transit or toll roads. We're limited with what we can do with those additional funds, but I assure you we're looking at every option to help reduce the demand on the roads.

<u>Other</u>

Curvie Hawkins, Fort Worth Transportation Authority (Arlington)

A. Consequences of not meeting air quality standards

Question: What happens if we don't meet 75 parts per billion (ppb) by 2017?

Summary of response by Dan Kessler. We must show the federal government we have a plan to meet air quality standards. This plan is the State Implementation Plan and comes from the Texas Commission on Environmental Quality (TCEQ). We also have to meet conformity standards in our Metropolitan Transportation Plan (MTP). In fact, we just received word last week that the Mobility 2040 plan met conformity standards. If we did not have the State Implemention Plan in place and we did not meet conformity standards, we would face sanctions and a lot of transportation projects would not be able to move forward.

Travis Attanasio, City of Haslet (Arlington)

A. Design standards for city streets and projects

Comment: Designing city streets to TxDOT standards tends to drive up project costs. And when smaller cities have to put down the required 20 percent match, it can stall projects. Are there NCTCOG standards you can implement for city projects?

Summary of response by Adam Beckom: If you're using TxDOT or federal funds for a project, the road has to be built to their standards. However, we are working on what we call a turn back program, where cities can take facilities off the state highway system and take ownership. It's still in the very preliminary stages, though.

Kevin Butler, Citizen (Dallas)

A. Ways for citizens to stay active in transportation planning process

Question: What is the best way for a citizen to stay involved in the transportation planning process?

Summary of response by Dan Kessler. The best thing you can do is go to your state legislature. Funding for transit is a priority for local elected officials, but there hasn't been any traction among legislators to provide municipalities with additional revenue strategies. We've looked at every possible revenue stream and put it in front of the legislature, and there hasn't been interest. The transit authorities are doing everything they can with what they have. We even surveyed 5,000 residents, and 78 percent of those people said they'd pay an additional tax for transit. We need people like you to tell your elected officials transportation is a priority.

Summary of response by Dan Lamers: If you have questions, you're always welcome to start with us. If we can't answer your question, we can always point you in the right direction.

Steve Turner, Citizen (Dallas)

A. Roundabouts

Comment: Don't put in roundabouts. They have not worked in the past, and they're dangerous.

Summary of response by Dan Lamers: There's a difference between a traffic circle and a roundabout. A roundabout is good for low traffic volume areas. Additionally, don't assume bad ideas of the past can't be turned into good ideas of the future.

| Name and Title | Agency, City Represented | Topics Addressed | Comments |
|---------------------|-----------------------------|--|--------------|
| John Gillum | Citizen | Status of SH 380 project | Attachment 1 |
| Michael Hasler | City of Duncanville | Managing freeway incidents | Attachment 2 |
| Gail Belton | Citizen | Status of IH 635 East | Attachment 3 |
| Lauren Patterson | Citizen | Alternative modes of transportation | Attachment 4 |
| Thomas Kriehn | Citizen | Automated vehicles and the DFW Airport | Attachment 5 |

WRITTEN COMMENTS FROM PUBLIC MEETINGS



Instructions:

| Please mark the box indicating whether you would like to make an oral comment, a |
|--|
| written comment, or both oral and written comments. |

- 2. Please fill in your name and affiliation as well as the date and location of meeting.
- 3. If you are submitting a written comment, please write your comment on this form.
- 4. Please return this form to an NCTCOG employee at the registration desk.



Instructions:

- 1. Please mark the box indicating whether you would like to make an oral comment, a written comment, or both oral and written comments.
- 2. Please fill in your name and affiliation as well as the date and location of meeting.
- 3. If you are submitting a written comment, please write your comment on this form.
- 4. Please return this form to an NCTCOG employee at the registration desk.

I wish to make an oral comment at the public meeting
 I wish to submit a written comment at the public meeting
 I wish to make both oral and written comments at the public meeting

| Name | CHAEL J. HASIEN | |
|----------------|---------------------|--|
| Organization _ | CITY OF DUNCANVILLE | |
| Date | 9114/16 | |
| Meeting Locati | ion NETCOG OFFICES | |

Please provide written comments below:

| 13 NETCOL COORDINATING MITTE PUBLIC SAFETY DEPARTMENTS (SUERIFF, |
|---|
| LOCAL CITLES) ON HOW FREEDAY INCIDENTS ARE MANAGED ? FOR |
| EXAMPLE, I SEE FILE TRUCKS CLOSE OFF 2-3 LANES OF A 4-LONE |
| EXBUPLE, I SEE FIRE TRUCKS CLOSE OFF 2-3 LANES OF A 4-LEWE DOES FREEWAY FOR AN ACCIDENT, IN THE OUTSIDE LANE. PHK CHES HE |
| A SIGNIFICENT IMPACT ON IDUNG TIME, EMMISSIONS (ESPECIALLY)F |
| OLLUGS IN THE MORNING RUSH HOUR), ETC. I CLEARLY UNDERSTAND |
| THE NEED FOR THE SAFETY OF EMERGENCY PERSONNEL. HIWEVER |
| IT AGREARS THE LANE CLOSURES COULD BE MATCALED MUCH |
| MORE EFACIENTLY AND HAVE A SIGNIFICANT DECREDSE IN |
| CONSIGNTION, DELAYS, IDCING TIME, OTC., |

To submit comments or questions by mail, fax, or e-mail, please send to: North Central Texas Council of Governments, Transportation Department P.O. Box 5888, Arlington, TX 76005-5888 Phone: (817) 695-9240 Fax: (817) 640-3028 E-mail: transinfo@nctcog.org Website: http://www.nctcog.org/trans



Instructions:

- 1. Please mark the box indicating whether you would like to make an oral comment, a written comment, or both oral and written comments.
- 2. Please fill in your name and affiliation as well as the date and location of meeting.
- 3. If you are submitting a written comment, please write your comment on this form.
- 4. Please return this form to an NCTCOG employee at the registration desk.

| I wish to make an oral comment at the public meeting I wish to submit a written comment at the public meeting I wish to make both oral and written comments at the public meeting | | | | |
|---|------------------------|--|--|--|
| Name | GA, 1 Belton | | | |
| Organization | | | | |
| Date | 9.20.16 | | | |
| Meeting Location | Communities toundation | | | |

1 1

,

Please provide written comments below:

| 635 East - No | | 1 | | |
|---------------|---------|---------|----------|------|
| | | | | |
| | | | | |
| | | | | |
| | | | | |
| | | | war | |
| | | <u></u> | | |
| | | | | |
| | | | | |
| | <u></u> | | <u> </u> | |

To submit comments or questions by mail, fax, or e-mail, please send to: North Central Texas Council of Governments, Transportation Department P.O. Box 5888, Arlington, TX 76005-5888 Phone: (817) 695-9240 Fax: (817) 640-3028 E-mail: transinfo@nctcog.org Website: http://www.nctcog.org/trans



Instructions:

٥

- 1. Please mark the box indicating whether you would like to make an oral comment, a written comment, or both oral and written comments.
- 2. Please fill in your name and affiliation as well as the date and location of meeting.
- 3. If you are submitting a written comment, please write your comment on this form.
- 4. Please return this form to an NCTCOG employee at the registration desk.

| I wish to make an oral comment at the public meeting I wish to submit a written comment at the public meeting I wish to make both oral and written comments at the public meeting |
|---|
| Name Lawrer |
| Organization |
| Date 9 20 |
| Meeting Location <u>Dallas</u> |
| |
| Please provide written comments below: |
| Last mile programs could be the best use of many funds |
| to help transit/bile/etc. be more efficient & in the area. |
| 9 reduce car traffic congestion/air polution/etc. |
| |
| ENTIRE presentation focused on putting more cars on road of |
| counterproductive to all soband safety, access, air quality etc. |
| avals. |
| More funding needs to be addressed towards adternative tranist methods |
| besides the bar. WI more people moving to the area there is no more noom For more |
| · Ped & bike infrastructure is /100th a cost of road infrastructure cost = is roads |
| |
| 10x more effective. There are many more grant programs as well that deal w/ alternative transit methods. " air quality that weren't addressed |
| Durthering programs & allator connectivity between cities entities |
| to make roads, transit, bike, ped, etc. efforts more efficient shard be |
| address |



Instructions:

- 1. Please mark the box indicating whether you would like to make an oral comment, a written comment, or both oral and written comments.
- 2. Please fill in your name and affiliation as well as the date and location of meeting.
- 3. If you are submitting a written comment, please write your comment on this form.
- 4. Please return this form to an NCTCOG employee at the registration desk.

I wish to make an oral comment at the public meeting I wish to submit a written comment at the public meeting I wish to make both oral and written comments at the public meeting

Name THOMAS E, KRIEHW Organization Date 9/20/2016 Meeting Location MRA DOWS CONFERENCE CENTER

Please provide written comments below:

| REA AVIOMATTED VELITCLES, I'M MORE INTERESTED IN RESURRECTING |
|---|
| AND EXTENDENCE THE ALKIRANS PEOPLEMONER SYSTEM: NORTH |
| TOWARDS N/FW ATRPORT NORTA STATION, AND SOUTH TOWARDS |
| CENTREPORT STATION. THE SKYLINK PROPLEMONER SYSTEM |
| IS DESIGNED FOR STRICT SECURITY, AND SO CANNOT BR |
| EXTENDED, I CANNUT IMAGINE RESURRECTING THE AIRTRANS |
| AS A BRIVERLESS, TRACKLESS BUS SYSTEM, I PUN'T LIKE |
| GOING THROUGH STRINGENT SECURITY CHECKPOINTS MERELY |
| TO MERT SOMEDODY OTHER THAN AT DEN ALRPORT'S |
| TERMINAL A, I'D RATHER GET OFF THE ORANGE LINE TRAIN AT |
| D/FW NORTH STATION, RIDE THE AIRTRANS TOWARDS TERMINAL |
| E OR F- OR THE AIRPORT HOTTEL - AND WAIT THERE FOR MY |
| OUT-OF-TOWN VISITOR'S ARRIVAL. WHELPE THE AIRPORT'S BOARD |
| OF DIRECTORS FIGURES OUT HOW TO RESURRECT THE AIRTRANS, |
| I'LL SPATUR FOR MANUALLY-PRIVEN SHUTTLE BUSTES INTO |
| MA ATRPORT TWIFRIOR. |

To submit comments or questions by mail, fax, or e-mail, please send to: North Central Texas Council of Governments, Transportation Department P.O. Box 5888, Arlington, TX 76005-5888 Phone: (817) 695-9240 Fax: (817) 640-3028 E-mail: transinfo@nctcog.org Website: http://www.nctcog.org/trans

WRITTEN COMMENTS SUBMITTED BY WEBSITE AND EMAIL

Steve Turner, July 8, 2016

In earlier proposals, I saw the word Traffic Roundaboute, which are the old traffic circles which were here earlier and abandoned as not practical. If traffic is heavy they do not work. I do not want to see them implemented again as they are dangerous and a waste of money.

Dormand Long, August 22, 2016



Jim, Mike, and Keven Ann-

While the Dallas City Council may be oblivious to it, the headquarters site relocation task forces of many major companies will put this future temperature projection chart from the *NYTImes* today into their permanent file.

Undoubtedly, the temperatures will go up. The amount that temperatures rise in Downtown Dallas can be mitigated with proper management.

The nation's leading authority on urban heat sinks is Professor Brian Stone of Georgia Tech, who has extensive research on the impact of urban heat rising in the summer and of the social repercussions from that oppressive heat.

If you think that major crime is a problem in Dallas today, increase the number of days over 100 degrees and you will see a virtual societal breakdown.

This can be mitigated. Increasing the tree canopy in the City, green rooftops on large buildings, pavement that does not absorb heat and more green spaces are steps that are proven to abate rising urban temperature.

There are building developed to make use of materials and of design to organically be cooler than traditional buildings, such as:

http://newatlas.com/banque-libano-francaise-headquarters-snohetta/44819/pictures

I would suggest that The News take the leadership in this by contacting Professor Brian Stone, Dallas City Forester Karen Woodard, and Dallas City Council Adviser on Forestry Lawrence Hochberg to start to define this problem and to lay out plans to mitigate this inevitable rise in temperatures. Otherwise, Dallas will be an untouchable for corporate headquarters and for the creative class that can vastly improve the quality of life.

David Redelsperger, Sept. 1, 2016

RTC, NCTCOG

I wish to express my opposition to TEX Rail without a Tarrant county wide vote.

FMS, Sept. 12, 2016

Car lanes need protection not extinction Listen to the people. Bikes are not for main transportation but mainly for recreation in South Texas. Not everyone has access to a bus route to conveniently get to work. Wake up and get real.

Kim Rimmer, Sept. 12, 2016

Buses and bikes can share the road with cars as they have since the dawn of time. Adding road capacity benefits <u>ALL</u> users, but putting restrictions on who gets access to lanes paid for with TAX money is discriminatory and unacceptable in a free society. Less than 3% of commuters take transit in the metroplex. So elevating transit over cars HURTS 97% of commuters! Expand road capacity and keep it open to everyone. Use the new road funds voters gave TxDOT with passage of Prop 1 and Prop 7 to expand our highways without tolls!

Gb Billingsly, Sept. 12, 2016

Where does a person send comments about getting rid of all these toll roads? They are unfair, unaffordable and unnecessary. To get across the metroplex, it is getting harder and harder....and of course that seems like what you are trying to do. Lets make dfw a great place and have NO toll lanes and do not divert money and capacity to bus and bike lanes and rail.

William Woodward, Sept. 12, 2016

To date, we have many toll roads which are owned by foreign companies that are going broke, because Texans don't want toll roads and feel like we are paying twice to use them. First, you the State charge us 42 cents a gallon tax on gasoline and 46 cents a gallon on diesel for ROAD USE, then if we use a toll road, we are charged again on a per mile basis to use a road. Now if you are looking at utilizing roads that our tax dollars have already paid for (through the fuel tax) and turn these roads into toll roads, that's just not right and sure as heck isn't Texan. Decreasing lanes that currently are used for vehicle traffic and using those lanes for bikes and pedestrians is even worse as THEY DIDN'T PAY FOR THE USE OF THAT ROAD THROUGH FUEL TAXES! Enough said.

Benedict D. LaRosa, Sept. 12, 2016

I'm opposed to toll lanes, dedicated bus and bike lanes, and light rail. The roads and highways are for everyone. Government should not play favorites. Buses and bikes can share the road with cars as they always have. Putting restrictions on who gets access to lanes paid for with tax money is discriminatory and unacceptable. Less than 3% of commuters take transit in the metroplex. Elevating transit over cars harms the vast majority of commuters. Add road capacity

instead; it benefits all users. Use the new road funds voters gave TxDOT with passage of Prop 1 and Prop 7 to expand our highways without tolls.

Brenda Short, Sept. 15, 2016

I would like to provide my public feedback to the planning of roadways in our area. I understand you are currently accepting feedback on these issues.

I am AGAINST toll lanes, dedicated bus and bike lanes, and expansion of rail. Buses and bikes can share the road with cars as they have since the dawn of time. Adding FREEWAY capacity benefits ALL users, but putting restrictions on who gets access to lanes paid for with tax money is discriminatory and unacceptable in a free society. Less than 3% of commuters take transit in the metroplex. Elevating transit over cars HURTS 97% of commuters! Expand FREEWAY capacity and keep it open to everyone. Use the new road funds voters gave TxDOT with passage of Prop 1 and Prop 7 to expand our highways without tolls!

Has the NCTCOG even considered the future of self-driving automobiles? Sure, this concept is still several years from being fully implemented, but TEXANS are going to be all over this idea one day in the near future. VERY FEW independent minded Texans are going to choose mass transit over the freedom of using their own vehicle, especially when that vehicle can drive itself. We need to be pouring all those tax payer dollars that TxDOT receives into improving our road capacity for the future. The long distances that many commuters travel and the weather here in Texas is not conducive to bike riding, and most people do not like the restrictive, dependent nature of mass transit. Spending money on either of those plans is a waste. The records already show that mass transit in our area is not self-supporting, and toll road after toll road is going bankrupt in our state. So taxpayers are subsidizing toll roads, bike lanes, buses, and rail lines that very few travelers actually use. Stop wasting tax payer dollars on boondoggles that only line the pockets of crony capitalists.

Dormand Long, Sept. 20, 2016

Polini E-P3 gives road and mountain eBikers a boost

Polini E-P3 gives road and mountain eBikers a boost

As more people get on board the battery-boosted bike bandwagon, motors and batteries are becoming lighter and mo...

Gudrun Raschen-Bradetich, Sept. 22, 2016

To whom it may concern,

Denton's air quality is so shockingly bad tonight, that it must exceed any reasonable standard for healthy air. It smells of gas well pollution and I have smelled it many times at night after 11pm. Is there anything that can be done about this?

WRITTEN COMMENTS SUBMITTED BY SOCIAL MEDIA

@NCTCOGtrans With all the typical summer ozone action days in Dallas, you would think EVs and EV drivers would get a little more love... – Aaron Gleason (@aarchel822)

.@nctcogtrans making safety on the roads of Dallas-Fort Worth a priority. http://www.nctcog.org/ourregion . #ProgressNTx2016 – US Bike Route System (@USBicycleRoutes)

@NCTCOGtrans @TxDOTFTWPIO @TxDOTDallasPIO To be honest, it doesn't feel like it. Why haven't you adopted #VisionZero? – Wylie H Dallas (@Wylie_H_Dallas)

Proud to be part of this great project, a public-private partnership btw @TxDOT, @TollTagTidbits & @NCTCOGtrans! – Hayden Consultants (@haydenconsults)



Construction Under Way on \$330M State Highway 3...

Construction is under way on a \$330 million Texas State Highway 360 South project that will add lanes to the highway stretching 9.7 mi. (15.6 km) from 2 mi. (3.2 k...

constructionequipmentguide.com

...and like Dallas. Why does @NCTCOGtrans continue to pursue such ill-conceived policies? – Wylie H Dallas (@Wylie_H_Dallas)

Streetsblog Network @StreetsblogNet

Hidden sprawl costs mean cheaper cities like Houston aren't the bargain they appear usa.streetsblog.org/2016/07/06/spr... @CityObs @Joe_Cortright

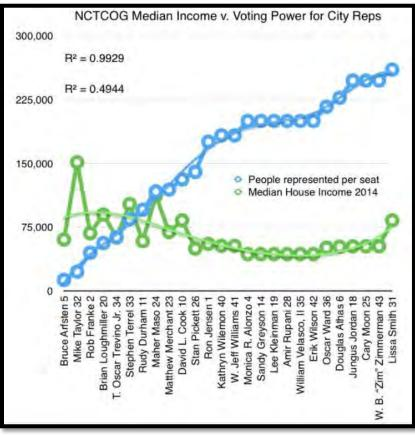
No, but I wish I had. - Loren S. (@txbornviking)

NCTCOGTransportation @NCTCOGtrans

Did you receive the National Household Travel Survey? Results will help guide trans funding. bit.ly/29BInTJ



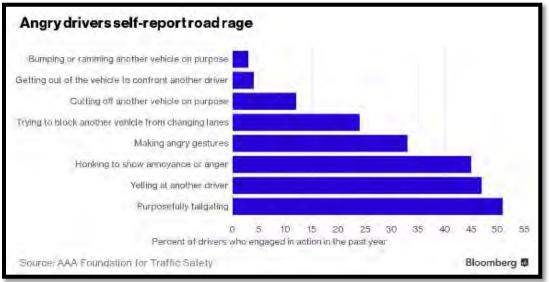
1st rough finding from http://DecideTexas.org : For cities, lower med income = less votes/capita on RPC @NCTCOGtrans – Jay Blazek Crossley (@JayCrossley)



If everyone is doing it, then it's probably a problem with our choice in infrastructure. – Dallas May (@1DalM)



@ RTC meeting in Arlington, automated vehicles overview of technologies & implications. Innovation in North Texas! @NCTCOGtrans #friscomayor – Maher Maso (@MaherMaso) .@AAAFTS released a report on road rage. Where do the angriest drivers live? http://bloom.bg/29zhRrp – NCTCOG Transportation Department (@NCTCOGtrans)



@NCTCOGtrans @AAAFTS Yiu should ask bicyclist and pedestrians the same questions and maybe not build so many highways.... – Atticus (@C_K27)

@AAAFTS Imagine the anger of pedestrians, bicyclists, and mass transit users as @NCTCOGtrans obsesses over highways, almost exclusively. – Wylie H Dallas (@Wylie_H_Dallas)

Fostering Young Planners in Texas with Scholarships and Art http://tinyurl.com/j2b2hfh – American Planning (@APA_Planning)



TxDOT is looking to accommodate population growth with high-speed passenger rail service additions along I-35: – Dallas Biz (@DallasBizNews)



@DallasBizNews Dallas not mentioned once- thanks, @NCTCOGtrans – Wylie H Dallas (@Wylie_H_Dallas)

Agreed! After @TexasCentral connects HOU-DAL next ought be okc-ftw-waco-austinsanantonio – Loren S. (@txbornviking)

NCTCOGTransportation @NCTCOGtrans

Rapid

growth along IH 35 creates new passenger rail options bit.ly/29JO92c @DallasBizNews #HSR

@cityofdentontx #dentoning - Joseph Iliff (@SeekOutWisdom)

NCTCOGTransportation @NCTCOGtrans

Look Out for Susan. #LookOutTexans



Is Dallas-Fort Worth being penalized for building #tollroads? http://www.startelegram.com/news/traffic/your-commute/article91043297.html ... #dfwtraffic @nctcogtrans @txdot – Gordon Dickson (@gdickson)



Proud to support #PedestrianSafety efforts in #NTX. #LookOutTexans – Chris Pilcic (@SF_ChrisPilcic)



Sure it's #hot, but #LookOutTexans for your #GoodNeighbors on #bikes. @NCTCOGtrans tips: http://bit.ly/1oWxoZE – Chris Pilcic (@SF_ChrisPilcic)



TEX Rail moves full-steam ahead in July https://communityimpact.com/dallas-fortworth/grapevine-colleyville-southlake/top-stories/2016/07/20/tex-rail-moves-full-steam-aheadjuly/ ... @NCTCOGtrans @cityoffortworth @MayorBetsyPrice – Lee M. Kleinman (@LeeforDallas)



@LeeforDallas @NCTCOGtrans @cityoffortworth @MayorBetsyPrice /good news:) Mobility is the answer for DFW regional,including high speed rail. – willis johnson (@jhnsonwillisj)

Ha! it doesn't help current populations near that area but hey hasn't stop you TXDoT or DART before so what the heck – George Battle III (@TLC_Community)

NCTCOGTransportation @NCTCOGtrans How will DART's Blue Line extension to Oak Cliff benefit the community most? bit.ly/2alOjIT (DART photo)

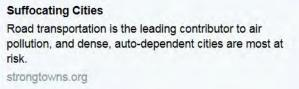


Excited to join #DFW #CleanCities & @NCTCOGtrans to support their important work w/ #altfuel #CNG #Propane – Lynn Lyon (@lynnmurraylyon)



Road transportation is the leading contributor to air pollution in our cities. - NACTO (@NACTO)





@NACTO Please help us, @NCTCOGtrans . The first step towards recovery is admitting you have a problem! – Wylie H Dallas (@Wylie_H_Dallas)

@DRChamber transpo mtg on new tech: @NCTCOGtrans @TomBamonte says @ATT now connects more vehicles to the cloud than new smartphones – DRC Public Policy (@DRCpublic policy)

Check it out! @NCTCOGtrans Mobility Matters features master plan article & profile of board chair, Scott Mahaffey. http://bit.ly/28KA7Uh – The T Fort Worth (@TheTFortWorth)

Cotton Belt rail service could come with some limitations http://beta.dallasnews.com/news/transportation/2016/07/28/getting-service-cotton-belt-linedecade-early-come-limitations ... via @dallasnews @CityOfDallas @dartmedia @NCTCOGtrans – Lee M. Kleinman (@LeeforDallas)

BuildIt #Texans4HighSpeedRail @texlege @TxDOT – Texans4HighSpeedRail (@TXHighSpeedRail)

NCTCOGTransportation @NCTCOGtrans

South Texas is the latest Texas region being considered for inclusion in a possible high-speed rail route: bit.ly/2a7Mm7A

Read the latest news about our #MasterPlanInAction! #MobilityMatters #RideTheT – The T Fort Worth (@TheTFortWorth)

NCTCOGTransportation @NCTCOGtrans .@TheTFortWorth master plan lays foundation for transit



expansion bit.ly/2auHbIN #MobilityMatters

If only we had adequate bike infrastructure, @ChartWestcott. – Wylie H Dallas (@Wylie_H_Dallas)

NCTCOGTransportation @NCTCOGtrans

Use a sunshade so ur car's A/C doesn't have to work so hard. A/C is the #1 contributor to lower summer fuel economy bit.ly/2av98Gk

.@TxDOT & @NCTCOG trans have funded \$15B in highway projects in DFW over past 5 yrs. $^{1\!\!/}_2$ – Loren S. (@txbornviking)

patrick kennedy @WalkableDFW

It's been a long-time since I've written something. Here are some words on why D2 should be a subway: dmagazine.com/urbanism-trans...

As @Schwarzenegger would say, "Do it! Do it now!" - Loren S. (@txbornviking)

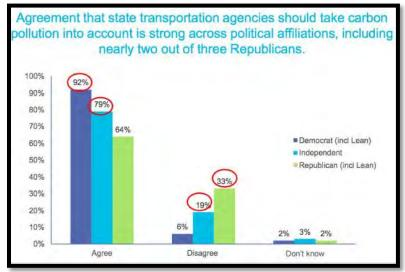
NCTCOGTransportation @NCTCOGtrans

Increased frequency proposed for the Trinity Railway Express. Open house/Information sessions Aug. 6-11. Details: bit.ly/2awuG7o

@NCTCOGtrans Thanks for Arlo the Airmadillo! #AirQualityMatters @JonesCarter – Rob Maxwell (@RobMax1)



Poll: Overwhelming support for holding transportation agencies accountable for GHG emissions http://usa.streetsblog.org/2016/08/05/survey-americans-want-dots-to-factor-climate-change-in-their-decisions/ ... – Streetsblog Network (@StreetsblogNet)



@StreetsblogNet @Kaid_in_DC What do you think, @NCTCOGtrans? Wylie H Dallas (@Wylie_H_Dallas)

What'll it take for @NCTCOGtrans & @TxDOT to provide this type of support for DFW #TransitAlternatives? #Autopairity – Loren S. (@txbornviking)

NCTCOGTransportation @NCTCOGtrans Rio opened up a brand new section of their metro system just in time for the 2016 Olympics. Learn more at bit.ly/2aHWLXg.

Make #TransitAlternatives Great Again! - Loren S. (@txbornviking)

NCTCOGTransportation @NCTCOGtrans

With such a high demand for transit in Frisco, @RideDCTA may expand transit service to Plano too. Read more at bit.ly/2aJAFV1.

Live stream the @NCTCOGtrans Regional Transportation Council meeting as NTTA TollTag http://ow.ly/km8l3039dcl – N. TX Tollway Auth. (@TollTagTidbits)

But @NCTCOGtrans says we must keep building more and more, for "system betterment" or something. – Wylie H Dallas (@Wylie_H_Dallas)

Robbie Good @robbiegood

Apparently Collin Co. will become the first place in the entire world to shrivel up and die b/c of traffic: dallasnews.com/news/transport...

What about \$ for people who want to use something besides private automobile with less neg. environmental impact? – Wylie H Dallas (@Wylie_H_Dallas)

NCTCOGTransportation @NCTCOGtrans Is your car 10 years old or older? You may qualify for free money through #AirCheckTexas: nctcog.org/airchecktexas

.@USDOT's traffic formula is stuck in the '50s. Fortunately we have a shot at changing it http://bit.ly/2byLLlk – Smart Growth America (@SmartGrowthUSA)



@SmartGrowthUSA @USDOT Even if we're ruled by @NCTCOGtrans transportation dictator Michael Morris? – Wylie H Dallas (@Wylie_H_Dallas)

Smart growth requires more than roads http://wpo.st/8eEs1 Please read this, @NCTCOGTrans – Wylie H Dallas (Wylie_H_Dallas)

Smart growth requires more than roads Adding lanes doesn't ease congestion. washingtonpost.com leck

It often surprises me how slow map apps are to show updated #TransitAlternatives – Loren S. (@txbornviking)

NCTCOGTransportation @NCTCOGtrans Apple Maps now includes transit routes of DART light rail, streetcar & DFW Airport Skylink. bit.ly/2b1zdyl

MM of the @NCTCOGtrans presenting Sen Robert Nichols w/ appreciation award for 20 years of thinking ahead – Philip Haigh (@philip_inRL)



Apple Maps now shows #Dallas public transit @dartmedia cc:@9to5mac – Drew Jolesch (@jolesch)

NCTCOGTransportation @NCTCOGtrans Apple Maps now includes transit routes of DART light rail, streetcar & DFW Airport Skylink. bit.ly/2b1zdyl

Can submit proposals for innovative infrastructure projects that need funding. Projects will be submitted to the @NCTCOGtrans – Irving Summit (@IrvingSummit)

@txbornviking @TheTFortWorth @LeeforDallas @NCTCOGtrans @cityoffortworth @MayorBetsyPrice great work @CityofFW @GrapevineTXCity! – Danette's UrbanOasis (@Danettesoasis) Drivers in North TX whose vehicle failed state emissions in last 30 days may be eligible for repair voucher. – CTR - UT Austin (@CTRUTAustin)

NCTCOGTransportation @NCTCOGtrans #AirCheckTexas is devoted to financially helping you #DriveACleanMachine. Funding applications can be found at nctcog.org/airchecktexas.

This is a real big problem in G Co 😂 – Nick (@NickSmith_321)

NCTCOGTransportation @NCTCOGtrans

Spotted a smoking vehicle? Excessive smoke and pollutants are harmful to our health and environment. cards.twitter.com/cards/2ea9jp/2...

Happy 100th birthday to an American treasure and a great @energy #CleanCities partner! – NCTCOG Transportation Department (@NCTCOGtrans)



NationalParkService @NatlParkService They belong to you. Join us in celebrating them! #NPS100 #FindYourPark

Just as @NCTCOGtrans wants to build Trinity Park highway because free land, we should use @NatlParkService land for highways, as well. – Wylie H Dallas (@Wylie_H_Dallas)

Getting pizza & walking the dog are apparently only kinds of trips where Americans don't just drive a car. – Jay Blazek Crossley (@JayCrossley)

NCTCOGTransportation @NCTCOGtrans Completing Nat'l Household Travel Survey helps provide data for future DFW transpo plans bit.ly/29BInTJ



Why are Texas taxpayers footing the bill for this? Very dubious return on investment. @VoteGiovanni @GregAbbott_TX – Mike Scott (@osomike)



Spotted a smoking vehicle? Excessive smoke and pollutants are harmful to our health and environment. – NCTCOG Transportation Department (@NCTCOGtrans)



@NCTCOGtrans apply this to government vehicles first. Then get back to us. – Mthunder15 (@Mthunder15)

@legatron_64 @NCTCOGtrans this is good too? I don't see it as excessive either - Hunter Walls (@H_fishin85)



@NCTCOGtrans I've never seen a VW diesel smoke like that. Yet they got punished for putting their product out. I wonder why – Moe Fugga (@Moe_Fugga)

@NCTCOGtrans So yeah, I saw one the other day; do you expect me to turn the guy in? FAT CHANCE! – Jeff Brown (@MGTRacer514)

The whole works coulda had some god speed – yung simbaa (@i_dub3)

NCTCOGTransportation @NCTCOGtrans You may be eligible for up to \$600 to repair or \$3,500 to replace your vehicle. cards.twitter.com/cards/2ea9jp/1...

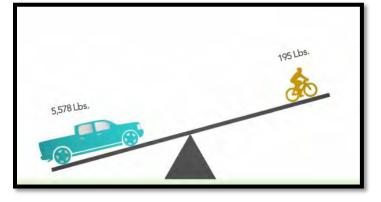
SRO @dartmedia Cotton Belt meeting. @Mike_Rawlings @NCTCOGtrans – Lee M. Kleinman (@LeeforDallas)



Do you know laws for cycling on roadways? @NCTCOGtrans & @Allen_Police say #LookOutTexans - http://bit.ly/2bQ2EHL – City of Allen (@CityofAllenTX)



Cycling accidents are tragic. Watch @NCTCOGtrans video & #LookOutTexans w/@Allen_Police http://bit.ly/2bNArhz – City of Allen (@CityofAllenTX)



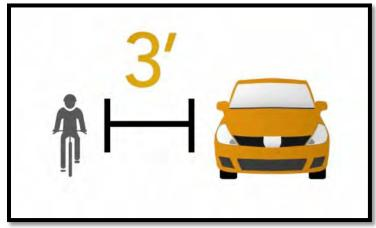
@chandlerlord00 @panther_tyler they reportin coal rollers - Robbie Lee (@robbie_lee7)

NCTCOGTransportation @NCTCOGtrans Spotted a smoking vehicle? Excessive smoke and pollutants are harmful to our health and environment. cards.twitter.com/cards/2ea9jp/2...

Don't let distractions cause tragedy. @NCTCOGtrans & @Allen_Police say #LookOutTexans. http://bit.ly/2bHyBjp – City of Allen (@CityofAllenTX)



Cars & Cyclists share roads. Watch @NCTCOGtrans video & #LookOutTexans w/ @Allen_Police http://bit.ly/2bFWEly – City of Allen (@CityofAllenTX)



Know signs to cycle safely on roads. @NCTCOGtrans & @Allen_Police say #LookOutTexans. http://bit.ly/2bFXjDx – City of Allen (@CityofAllenTX)



No it means race car duh.... – CPH4 (@_thatboijd_)

NCTCOGTransportation @NCTCOGtrans

Spotted a smoking vehicle? Excessive smoke and pollutants are harmful to our health and environment. cards.twitter.com/cards/2ea9jp/2...

Watch @NCTCOGtrans video to see who in on roads. @Allen_Police say #LookOutTexans http://bit.ly/2cd04b8 – City of Allen (@CityofAllenTX)



When was @NCTCOGtrans' Michael Morris going to inform us that Dallas VMT #'s are down? After the 4th of Never? – Wylie H Dallas (@Wylie_H_Dallas)

Great public involvement for I35E/US 67 project. There have been more than 7 public meetings and over 80 interactions – TxDOTDallas District (@TxDOTDallasPIO)



@TxDOTDallasPIO So glad we didn't take @NCTCOGtrans' Michael Morris at his word when he said the public input process was already done! – Wylie H Dallas (@Wylie_H_Dallas)

Congratulations Gary! http://www.masstransitmag.com/press_release/12252797/darts-garythomas-named-outstanding-public-transit-manager ... @dartmedia @CityOfDallas @NCTCOGtrans – Lee M. Kleinman (@LeeforDallas) @NCTCOGtrans It's serious, that Congress is so concerned about global warning but has done nothing to curb America's dependence on oil. – Americans for #BDS (@ICC4IDF)

#NDEW2016 begins with an EV Update provided by @NCTCOGtrans #texasEV #dfwcleancities – N TX Tesla Owners (@NTXTeslaOwners)



When did we decide that the state rail line from Oklahoma City to South Texas would be routed through Ft. Worth... – Wylie H Dallas (@Wylie_H_Dallas)



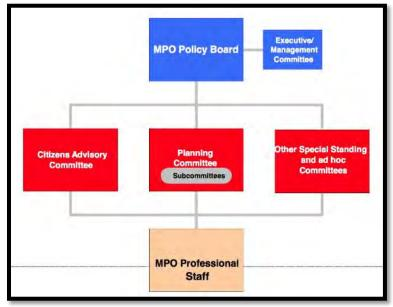
Higher and faster: New train line between Dallas an...

Plans to run a higher-speed rail line between Dallas and Fort Worth could include elevating much of the track above the existing TRE commuter rail line between the ...

dallasnews.com

@Wylie_H_Dallas Our overlords at the @NCTCOGtrans decided that. Regionalism doesn't care about stupid. – Dallas May (@1DalM)

According to AMPO advice, @CAMPOTexas @HGACmpo @NCTCOGtrans @AlamoAreaMPO should have a Citizens Advisory Committee – Jay Blazek Crossley (@JayCrossley)



.@CAMPOTexas @HGACmpo @NCTCOGtrans @AlamoAreaMPO Slide is from this presentation on setting up a new MPO: http://www.ampo.org/wp-content/uploads/2014/01/ampo-mpo101-2012-ann-conf.pdf ... – Jay Blazek Crossley (@JayCrossley)

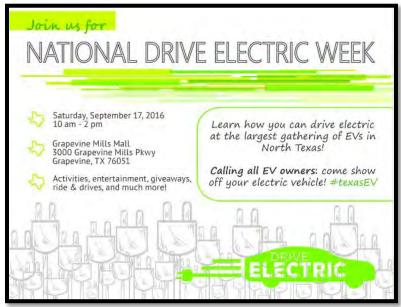
@brandonformby, has @NCTCOGtrans decided to route OKC-Austin psgr rail thru @cityoffortworth, bypassing @CityOfDallas? – Wylie H Dallas (@Wylie_H_Dallas)

ooo WANT - Randall G Arnold (@texrat)



@NCTCOGtrans are there any incentives for getting an e-bike in the DFW area? I want to use one instead of a car, but they are expensive. – TriRussell (@TriRussell)

Electric vehicles to be celebrated Sept. 17. #NDEW #texasEV #DFWCleanCities http://bit.ly/2cf2laF – NCTCOG Transportation Department (@NCTCOGtrans)



@NCTCOGtrans @cityoffortworth are there any incentives for e-bikes in Tarrant county? – TriRussell (@TriRussell)

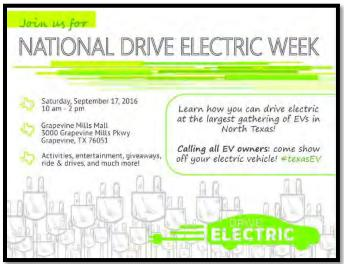
Why North Texas needs the Cotton Belt commuter train

http://beta.dallasnews.com/opinion/commentary/2016/09/13/north-texas-needs-cotton-beltcommuter-train-line ... via @dallasnews @dartmedia @CityOfDallas @NDCC @NCTCOGtrans – Lee M. Kleinman (@LeeforDallas)

Highways are ugly by nature. But come on @TxDOT and @NCTCOGtrans! – Dallas May (@1DalM)



@NCTCOGtrans Electric vehicles to be celebrated Sept. 17. #NDEW #texasEV #DFWCleanCities http://bit.ly/2cf2laF – NTE (@NTExpress)



Check out this #electric vehicle party in #Grapevine this weekend! #Dallas – Crestline Auto (@CrestlineAuto)



Awesome event @NCTCOGtrans in @GrapevineTXCity for #NDEW2016 #TexasEV #DFWCleanCities #DriveElectricWeek – Good Faith Energy (@GoodFaithEnergy)



Cross in crosswalks, make eye contact with drivers, and look out for one another. http://bit.ly/2afeKch #LookOutTexans – NCTCOG Transportation Department (@NCTCOGtrans)



@NCTCOGtrans It's difficult to cross in crosswalks in places where they don't exist, like @CityOfDallas. – Wylie H Dallas (@Wylie_H_Dallas)

Trying to get to a @NCTCOGtrans public meeting via @dartmedia. Already got a late bus and the trip hasn't started – Kevin Butler (@yuorfaec)



Expanded #TransitAlternatives service is always welcomed. - Loren S. (@txbornviking)



Ashby Johnson gives kudos to @NCTCOGtrans for their innovative approach to transp funding. #wtshotpds @WTSHOTChapter – Tonia Norman (@toniaclue)

@NCTCOGtrans, can you please forward to Michael Morris? – Wylie H Dallas (@Wylie_H_Dallas)



Streetsblog Network @StreetsblogNet How building bigger roads actually worsens traffic: @wired wired.com/2014/06/wuwt-t...

The North Texas Xpress is rolling. How will it impact your commute? – NCTCOG Transportation Department (@NCTCOGtrans)



@NCTCOGtrans @TheTFortWorth does it go all the way to FedEx. Where is the drop off and pickup? – PinkTweety (@tonyabunch37)

@tonyabunch37 @NCTCOGtrans Bus stops at Alliance Opportunity Center & @CCFortWorth is working w/ companies for shuttles. Ask your HR dept. – The T Fort Worth (@TheTFortWorth)

#TransitAlternatives can be a low cost, low stress way to get where you want to be! – Loren S. (@txbornviking)

NCTCOGTransportation @NCTCOGtrans Going to see #BigTex this weekend? Take DART for a stress-free trip to the #StateFairofTX. bit.ly/2dkr7ES

Easy to get from Plano to @StateFairOfTX using DART! @dartmedia – Visit Plano (@visitplano)



Tell that to @NCTCOGtrans and watch their heads get all splody. - Philip Goss (@gosspl)

StreetsblogTexas @StreetsblogTex People in Texas' urban areas seem to be driving less than a debate ago. But @TxDOT's assumptions haven't changed tex.streetsblog.org/2016/09/28/is-...

#LHTC groundbreaking this morning!Exciting to see things finally moving! #AllinD10 @CityOfDallas @LHPID @dartmedia @NCTCOGtrans @tacodiner – Serve Dallas (@AdamMcGoughD10)



A recently released report makes suggestions for improving transit and looks at who rides it and why. http://bit.ly/29V44P5 – NCTCOG Transportation Department



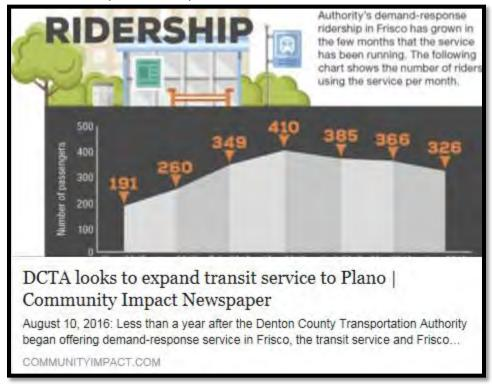
Both would be great, but the priority seems obvious. - Thomas A. Earthman

Rapid growth along IH 35 creates new passenger rail options #HSR – NCTCOG Transportation Department



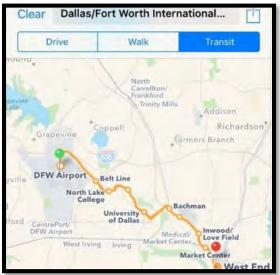
Except for the ludicrous zig zag to ft worth? Why? This has unelected bureaucrat Michael Morris all over it. – James White

Frisco's Denton County Transportation Authority (DCTA) demand-response transit ridership has grown exponentially since it began last December. With such a high ridership demand, DCTA considers expanding transit services to Plano too. Read more about it at bit.ly/2aJAFV1. – NCTCOG Transportation Department



Are you referring to the chart in the post? That's not exponential growth. - Lauren Lyon

The Apple Maps app now includes transit routes of DART light rail, streetcar and the Skylink at DFW Airport. Have you used it yet? http://bit.ly/2b1zdyl – NCTCOG Transportation Department



No – Johnny Halliburton

Planning a trip to the State Fair of Texas? Leave the driving to DART. http://dart.org/statefair/statefair.asp – NCTCOG Transportation Department



Thank you, now on iPhone. Thank you Michael Morris. I'm Michael Motorcycle. M-Line to Knox. – Michael Koler

Live stream the NCTCOG Transportation Department Regional Transportation Council meeting as Kim Jackson, NTTA Director of Communication, discusses TollTag savings and ZipCash. http://ow.ly/km8l3039dcl – North Texas Tollway Authority



Fatality rate on North Texas' highway system is absolutely abominable. Over 250 killed in Dallas County, alone, during 2015. Don't see much (any) evidence that the NCTCOG Transportation Departmentt is attempting to do anything about it. Just more & more poorly designed highways. Virtually no focus on designing SAFE, EFFICIENT, urban mobility solutions that promote economic growth and sustainability. – Wylie H Dallas



last year.

WASHINGTONPOST.COM

Do you know the state laws regarding cyclists on the road? Here is a quick video from NCTCOG Transportation Department to raise awareness and remind us all to #LookOutTexans. Learn more at LookOutTexans.org. – City of Allen City Hall



More National Drive Electric Week info from NCTCOG Transportation Department:

The big day is upon us! THIS Saturday, September 17th is the DFW National Drive Electric Week Event! Join us from 10am-2pm at Grapevine Mills Mall in the parking lot between Saks OFF 5th and Neiman Marcus -- right next to the electric vehicle charging stations!

Here's what to expect:

10:00am -- Event Opens, Registration: If you've registered online, great! You'll be in the "express lane" to just check off your name and receive the items you'll need for the day. 11:00am -- Elected Officials Remarks: State Representative Giovanni Capriglione and Regional Transportation Councilman Mike Taylor will be saying a few words about the positive impact of EVs on air quality and the Texas economy.

11:20-11:30 -- Official EV Count! Help us beat last year's record of 116 EVs in one place! 1:15 -- Raffles: By visiting our many exhibitors throughout the day and receiving the necessary number of stamps on your stampcard, you can be entered to win AMAZING prizes. Up for grabs this year? A weekend with a BMW EV, a weekend with a Chevy Volt, a weekend with a Nissan LEAF, and 24 hours with a Tesla Model S! Attendees must be present to win, so make sure you stick around!

Who will be there?

This year's exhibitors include:

Carvana Chargepoint City of Lewisville Classic Chevrolet of Grapevine Classic BMW of Plano Natural Awakenings Nissan North America North Texas Electric Auto Association North Texas Renewable Energy Group Telefonix

Tesla Motors

PLUS, make sure to stop by for Pokey O's Cookies & Ice Cream!

What else will you find?

Activities for all ages, friendly and knowledgeable EV owners, a SnapChat filter especially for NDEW2016, and a Poke Stop in the mall (you never know what you'll find there)! – Tesla Owners Club of North Texas

We had a great day at National Drive Electric Week hosted by NCTCOG Transportation Department! We had 126 cars and over 400 visitors, which is a record. We need to confirm, but believe we had the largest event outside of California and succeeded in our bid to #beatFlorida. Thanks also to our friend State Representative Giovanni Capriglione for coming to speak and reminding us that in addition to reducing local ozone levels, a significant problem in North Texas, a #texasEV is powered by 100% Texas natural gas, coal, wind & nuclear energy, improving our energy diversity and independence. And it only gets cleaner from there, as we install more local renewable energy. See, there are reasons other than being green for choosing an electric car. #NDEW2016 – Rick Bollar



Nice coverage of our National Drive Electric Week event in Grapevine. Thanks to NCTCOG Transportation Department for hosting and Giovanni Capriglione and Mike Taylor for your remarks! – Tesla Owners Club of North Texas



One of two scenarios MUST be true:

1) North Texans are driving less, yet Michael Morris and NCTCOG Transportation Department are simply refusing to correctly update their planning models; and/or

2) The TxDOT traffic monitoring system, used to allocate billions in tax revenue, is materially inaccurate, resulting in misallocation of resources.

Which is it? Or is it a combination of both? - Wylie H Dallas





North Central Texas Council of Governments

Regional Transportation Council

NCTCOG.org/trans/auto

Quick Take

What:

Automated vehicles: A new area of concentration in which the North Central Texas Council of Governments is working to advance the development of technologies that will provide safer, more efficient transportation for North Texas.

Significance:

Automated vehicles possess the potential to make roadways safer, more accessible and more efficient. NCTCOG intends to play a significant role in the deployment of automated vehicles. North Texas' transportation assets may become more valuable through intelligent use of this technology, resulting in the creation of more jobs and an improved quality of life.

By the Numbers: 90 percent

The percentage of accidents caused by human error, according to the National Highway Traffic Safety Administration.

NCTCOG Examines Automated Vehicles



As the region faces a future of strong growth, planners will be confronted with many challenges that must be overcome to ensure the transportation system continues to meet the needs of North Texans. Vehicle miles traveled are expected to increase at a faster rate than highway capacity as the population surges toward 11 million.

The North Central Texas Council of Governments projects the expenditure of \$118.9 billion through 2040 on improvements to the region's multimodal transportation system. Expansion of roadways, passenger rail and bicyclepedestrian facilities are all planned as part of the longrange transportation plan. But

efforts to enhance transportation will also involve innovation. One element NCTCOG has begun exploring is automated vehicles. This technology may sound futuristic, but new vehicles already contain sophisticated computers that offer navigation assistance, remote starting and automatic braking.

Many vehicles connected to the internet also provide blind-spot warnings to drivers and assistance with parking. Technology is evolving so rapidly that the cars of tomorrow will offer even more automation. These automobiles leverage in-vehicle technologies to allow automated operation. Electronic connections among vehicles and roadway infrastructure may improve performance.

NCTCOG has established a program area focused on vehicle automation that will allow it to explore the safety, accessibility and efficiency benefits of the emerging technology.

Automated Vehicle Technologies:

- Autonomous vehicles "Driverless cars."
- Vehicle-to-vehicle The federal government has reserved a band of wireless spectrum for this technology, which would allow cars to communicate with one another to improve safety.
- **Connected-vehicle** Examples of this technology include music streaming, navigation, traffic safety and remote start.
- **Vehicle-to-infrastructure** Wrong-way driving, traffic-signal phasing and work-zone warnings are examples.



Billions of dollars are being invested in vehicle automation by the public and private sectors in part because of the many potential benefits of the technology.

Potential benefits include:

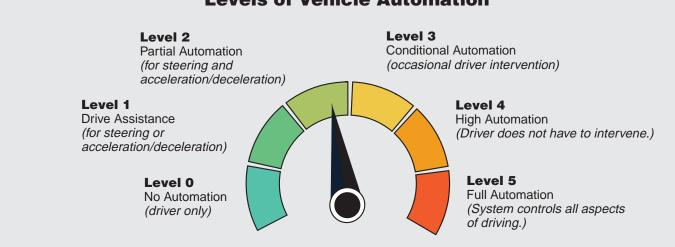
- Safety Human error results in 90 percent of crashes on the roads. Travel by air or rail is statistically much safer than driving. Automation could drastically reduce the crash rates on the roads.
- Efficiency Highway performance has not changed much in generations. Automation could help North Texans travel more effectively through improvements such as more efficient routing.
- Environment With the concept of shared mobility, moving more people in fewer vehicles could reduce the demand for parking lots and expansion of highways.
- Access and equity Shared mobility and automation could help provide transportation to more people with fewer vehicles, reducing transportation costs.
- 5. **Demand** It is difficult to know how automation would impact demand, but the efficiencies realized through this technology could allow more vehicles to travel farther.

The region's geography, well-developed transportation system and desire to attract and retain talent in the automotive technology sector make Dallas-Fort Worth a potential leader in the industry. Through its new automated vehicle program area, NCTCOG is prepared to assume a key role in the deployment of the technology.

NCTCOG's role in automated technology:

- 1. Maintain current infrastructure.
- 2. Make transportation data accessible in real time.
- 3. Support shared-mobility services.
- 4. Factor automated vehicles into planning decisions.
- 5. Support development of automation.
- 6. Focus on automation's social equity and economic development opportunities.

NCTCOG is looking for opportunities to partner on projects to test and deploy automated vehicle technologies. The traditional functions of the Transportation Department and its reliance on partnerships to accomplish goals make it well-suited for this role.



North Central Texas Council of Governments



Phone: 817-695-9240 Fax: 817-640-3028 Email: transinfo@nctcog.org NCTCOG.org/trans Facebook.com/nctcogtrans

Twitter.com/nctcogtrans YouTube.com/nctcogtrans Instagram.com/nctcogtrans Vimeo.com/nctcogtrans

Levels of Vehicle Automation

Increase Incident Response

Decrease Driver Delay

Executive Level Incident Management Training Opportunity

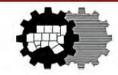
Join us for the Traffic Incident Management Executive Level Course hosted by the North Central Texas Council of Governments (NCTCOG). The course is designed to educate decision and policy makers on the importance and benefits of effective incident management. It also encourages a common, coordinated response to traffic incidents — a source of significant delays in our rapidly growing region.

Goals of the Traffic Incident Management Executive Level Course focus on:

- · building partnerships with local emergency response agencies
- enhancing safety for emergency personnel
- reducing upstream traffic accidents
- · improving the efficiency of the transportation system
- improving air quality in the Dallas-Fort Worth region

Space is limited. Register today. 817.695.9245 / bwalsh@nctcog.org

Thursday, November 3, 2016 10 am – noon NCTCOG Transportation Council Room 616 Six Flags Drive, Centerpoint II Arlington, Texas 76011



North Central Texas Council of Governments Transportation



Traffic Incident Management - Executive Level Course Agency Attendance: February 2005 - October 2015

| SPONSORING AGENCY City, County, DOT, Transit Agency, other | | | | | AGEN | | | | | |
|--|--------|------|-------------------------|----------------------|--|--------------------------------|---|-------|---|-------|
| | Police | Fire | Executive City Staff | Elected Officials | Public Works/Strategic Services/ Transportation | Medical Examiner Offices | Emergency Medical Services (EMS) | Other | FIM Instructors (not included in total) | Total |
| | | | СІТ | ES/TOWNS | | | | | | |
| Town of Addison | 1 | 1 | | | | | | | | 2 |
| City of Allen | 5 | 1 | | | | | | | | 6 |
| City of Alvarado | 4 | 1 | | | | | | | | 5 |
| City of Anna | | 2 | | | | | | | | 2 |
| City of Arlington | 11 | 2 | 1 | | 1 | | | | | 15 |
| Town of Argyle | | | 1 | | | | | | | 1 |
| City of Azle | 1 | 1 | | | | | | | | 2 |
| City of Balch Springs | 2 | 1 | | 1 | | | 1 | | | 5 |
| City of Bedford | 2 | 4 | | | | | | | | 6 |
| City of Benbrook | 3 | 7 | 1 | | | | | | | 11 |
| City of Burleson | 3 | 1 | | | | | | | | 4 |
| City of Carrollton | 1 | 1 | | | | | | | | 2 |
| City of Cedar Hill | 2 | 1 | | | 1 | | | | | 4 |
| City of Cleburne | 2 | 1 | | | 1 | | | | | 4 |
| City of Coppell | 1 | 2 | | | | | | | | 3 |
| City of Colleyville | 2 | | | | | | | | | 2 |
| City of Corinth | 4 | 3 | | | | | | | | 7 |
| City of Dallas | 9 | 7 | 2 | 2 | 5 | | | | | 25 |
| City of Denton | 2 | 1 | 1 | | 1 | | | | | 4 |
| City of DeSoto | 5 | 4 | | 1 | | | | | | 10 |
| City of Duncanville | 4 | 2 | | | 2 | | | | | 8 |
| City of Ennis | | 2 | 1 | | | 1 | | | | 2 |
| City of Euless | 8 | 15 | | | | | | | | 23 |
| Town of Fairview | 1 | | 1 | | | | | | | 1 |
| City of Farmers Branch | 3 | 3 | 1 | 1 | | I | | | | 6 |
| City of Ferris | 1 | 3 | 1 | | | | | | | 4 |
| Town of Flower Mound | 3 | | 1 | | | | | | | 3 |
| | | | | | 4 | | | 0 | | |
| City of Forest Hill | 2 | 1 | 1 | | 1 | | | 2 | | 7 |
| City of Forney | 2 | 2 | I | | | | [| | | 4 |
| City of Fort Worth | 7 | | 1 | | 1 | | | | | 9 |
| City of Frisco | 3 | 3 | <u> </u> | I | 2 | | | | IT | 8 |
| City of Garland | 5 | 2 | | 2 | | | 1 | | | 10 |
| City of Glenn Heights | 1 | | | | | | | | | 1 |
| City of Grand Prairie | 2 | | | | | | | | | 2 |
| City of Grapevine | 2 | 2 | | | | | | | | 4 |
| City of Greenville | 2 | | | | | | | | | 2 |
| City of Haltom City | 1 | 1 | 1 | | | | | | | 3 |
| City of Highland Park | 1 | | | | | | | | | 1 |

Traffic Incident Management - Executive Level Course Agency Attendance: February 2005 - October 2015

| SPONSORING AGENCY City, County, DOT, Transit Agency, other | AGENCY TYPE | | | | | | | | | |
|--|-------------|----------|-------------------------|----------------------|--|--------------------------------|---|-------|---|-------|
| | Police | Fire | Executive City Staff | Elected Officials | Public Works/Strategic Services/ Transportation | Medical Examiner Offices | Emergency Medical Services (EMS) | Other | FIM Instructors (not included in total) | Total |
| City of Highland Village | 1 | 1 | | | | | | | | 2 |
| City of Hurst | 5 | | | | | | | | | 5 |
| City of Hutchins | 6 | 3 | | | | | | | | 9 |
| City of Irving | 4 | 3 | | | | | | | | 7 |
| City of Kaufman | 1 | | | | | | | | | 1 |
| City of Keller | | 1 | | 1 | | | | | | 2 |
| City of Lake Dallas | 1 | | | | | | | | | 1 |
| City of Lake Worth | | | 1 | | | | | | | 1 |
| City of Lancaster | 5 | 2 | | | | | | | | 7 |
| City of Lewisville | 3 | | | | | | | | 1 | 3 |
| City of Mansfield (ISD) | 2 | | | | | | | | | 2 |
| City of McKinney | 2 | 1 | 1 | | 1 | | | | 1 | 5 |
| City of Melissa | 1 | 1 | | | | | | | | 2 |
| City of Mesquite | 6 | 2 | 5 | 2 | | | | | | 15 |
| City of Midlothian | 1 | 1 | | | | | | | | 2 |
| City of North Richland Hills | 13 | 5 | 2 | | 1 | | | | | 21 |
| City of Plano | 6 | 4 | 1 | 1 | | | | | | 12 |
| City of Ponder | | 1 | | | | | | | | 1 |
| City of Red Oak | 3 | 2 | | | | | | | | 5 |
| City of Rhome | 1 | | | 1 | | | | | | 2 |
| City of Richardson | 7 | | | | 1 | | | | | 8 |
| City of Richland Hills | 2 | 1 | | 1 | | | | | | 4 |
| City of Rockwall | 4 | | | · · | | | | | | 4 |
| City of Rowlett | 2 | | 1 | | 1 | | | | | 3 |
| City of Royse City | 1 | I | | | | | | I | | 1 |
| City of Seagoville | 1 | 2 | 1 | | | | | I | | 4 |
| City of Southlake | 3 | | | | 1 | [| 1 | I | | 3 |
| City of Terrell | 4 | 1 | 1 | | 1 | I | 1 | I | ı | 5 |
| City of The Colony | 4 | <u> </u> | 1 | | 1 | I | 1 | 1 | 1 | 5 |
| City of University Park | 3 | 1 | 1 | | 1 | I | 1 | | | 5 |
| City of University Park | 3 | 1 | <u> </u> | | l 1 | ļ | l 1 | ļ | · · · · · · · · · · · · · · · · · · · | |
| | | | I | | I I | I | I | I | ıl | 1 |
| City of Waxahachie | 2 | | I | | A | I | I | I | ۱ــــــــــــــــــــــــــــــــــــ | 2 |
| City of Weatherford | 3 | 1 | 1 | | 1 | | I | l | | 5 |
| City of Wilmer | 2 | 1 | l | | | | l | | | 3 |
| City of Wylie | 1 | 2 | I | | | | I | | | 3 |
| Collin County | 7 | | c | OUNTIES | | | 1 | | | 8 |
| Dallas County | 26 | - | | 2 | 2 | 2 | | 1 | 4 | 33 |

Traffic Incident Management - Executive Level Course Agency Attendance: February 2005 - October 2015

| SPONSORING AGENCY City, County, DOT, Transit Agency, other | | | | | AGEN | ICY TYPE | | | | |
|--|----------|------|-------------------------|----------------------|--|--------------------------------|---|-------|---|-------|
| | Police | Fire | Executive City Staff | Elected Officials | Public Works/Strategic Services/ Transportation | Medical Examiner Offices | Emergency Medical Services (EMS) | Other | FIM Instructors (not included in total) | Total |
| Denton County | 3 | | | 1 | | 1 | | | | 5 |
| Ellis County | 1 | | | | | | | | | 1 |
| Parker County | 1 | | | | | | | | | 1 |
| Tarrant County | 3 | | | 1 | | | | | | 4 |
| | | | | | | | | | | |
| ΑΑΑ | | | OTHE | R AGENCIE | 5 | | | 2 | | 2 |
| | | | T | | | | | | · · · · · | |
| Emergency Response Bureau | L | 1 | I | | 1 | | | l | | 1 |
| FHWA | | | | | | | | 2 | | 2 |
| Fort Worth Transportation Authority | | | | | | | | 2 | | 2 |
| Dallas Area Rapid Transit | 4 | | 1 | | | | | | | 5 |
| DFW Airport | 2 | | | | | | | | | 2 |
| Kelly Services | | | | | | | | 1 | | 1 |
| Mathis and Associates | | | | | | | | 1 | | 1 |
| Methodist Dallas Medical Center | | | | | | | | 1 | | 1 |
| NCTCOG | | | | | | | | 13 | 2 | 13 |
| NTTA | | | | | | | | 4 | | 4 |
| Protect Environmental | | | | | | | | 25 | | 25 |
| TAS Environmental | | | · | | | | | 7 | · · · | 7 |
| | <u> </u> | I | L | I | I | I | L | | L | 1 |
| Tarrant Reg. Trans. Coalition | | | | | | | | 1 | | 1 |
| Texas Health Harris Methodist Hospital Fort Worth | | | | | | | | 1 | | 1 |
| Texas Transportation Institute | | | | | | | | 1 | | |
| Texas Rangers | | | | | | | | 1 | | 1 |
| TxDOT - Dallas | | | | | | | | 9 | | 9 |
| TxDOT - Fort Worth | | | | | 7 | | | 7 | 1 | 14 |
| Wrecker Services | | | | | | | | 6 | 2 | 6 |
| Total | 255 | 115 | 21 | 16 | 29 | 3 | 3 | 88 | 12 | 530 |
| istai | 200 | 110 | <u> </u> | 10 | 23 | 5 | 5 | 00 | 12 | 000 |

| SPONSORING AGENCY City, County, DOT, Transit Agency | AGENCY TYPE Police and Fire | TOTAL | SPONSORING AGENCY City, County, DOT, Transit Agency | AGENCY TYPE Police and Fire | Ţ |
|---|--------------------------------|---------|---|--------------------------------------|---|
| Able Springe V/ED | Fire Department | 3 | City of Connell | Fire Department | |
| Able Springs VFD | Police Department | 0 | City of Coppell | Police Department | |
| | | | | | |
| Town of Addison | Fire Department | 5 | City of Corinth | Fire Department | |
| | Police Department | 1 | | Police Department | |
| | Fire Department | 2 | | Fire Department | + |
| City of Aledo | Police Department | 0 | City of Corsicana | Police Department | - |
| | Folice Department | 0 | | Police Department | |
| | Fire Department | 2 | | Fire Department | |
| City of Allen | Police Department | 27 | City of Crandall | Police Department | |
| | | | | | |
| City of Alvarada | Fire Department | 1 | City of Cresson | Fire Department | |
| City of Alvarado | Police Department | 6 | City of Clesson | Police Department | |
| | | | | | |
| City of Anna | Fire Department | 0 | City of Crowley | Fire Department | |
| | Police Department | 1 | | Police Department | |
| | | | | | |
| City of Argyle | Fire Department | 1 | City of Dallas | Fire Department | |
| , 0, | Police Department | 0 | | Police Department | |
| | Fire Department | 7 | | Fire Department | |
| City of Arlington | Fire Department | 7 53 | City of Denton | Fire Department | - |
| | Police Department | 55 | | Police Department | |
| | Fire Department | 7 | | Fire Department | |
| City of Aubrey | Police Department | 0 | City of DeSoto | Police Department | - |
| | | Ű | | | |
| | Fire Department | 5 | | Fire Department | |
| City of Azle | Police Department | 7 | City of Duncanville | Police Department | |
| | | | | | |
| City of Balch Springs | Fire Department | 1 | City of Edgecliff Village | Fire Department | |
| City of Balen Springs | Police Department | 1 | City of Edgecint Village | Police Department | |
| | | | | | |
| City of Bedford | Fire Department | 1 | City of Euless | Fire Department | |
| | Police Department | 9 | | Police Department | |
| | Fire Department | 0 | | Fire Denestry and | 1 |
| City of Benbrook | Fire Department | 3 38 | Town of Fairview | Fire Department Police Department | - |
| | Police Department | 30 | | | |
| | Fire Department | 1 | | Fire Department | |
| Town of Brock Dennis VFD | Police Department | 0 | City of Farmer's Branch | Police Department | |
| | | | | | |
| City of Burleson | Fire Department | 4 | City of Forris | Fire Department | |
| City of Burleson | Police Department | 18 | City of Ferris | Police Department | |
| | | | | | |
| City of Carrollton | Fire Department | 0 | Town of Flower Mound | Fire Department | |
| | Police Department | 4 | | Police Department | |
| | Fire Designed | | | Fire Data to a f | |
| City of Cedar Hill | Fire Department | 4 | City of Forest Hill | Fire Department | |
| - | Police Department | 11 | | Police Department | |
| | Eiro Doportmont | 4 | | Eiro Donortmant | |
| City of Cleburne | Fire Department | 1 | City of Forney | Fire Department | |
| | Police Department | 5 | | Police Department | |
| | Fire Department | 3 | | Fire Department | |
| City of Colleyville | Police Department | 10 | City of Fort Worth | Police Department | |
| | | 10 | | | |
| | Fire Department | 2 | | Fire Department | |
| City of Commerce | Police Department | 2 | City of Frisco | Police Department | - |

| SPONSORING AGENCY City, County, DOT, Transit Agency | AGENCY TYPE Police and Fire | TOTAL | SPONSORING AGENCY City, County, DOT, Transit Agency | AGENCY TYPE Police and Fire |
|---|--------------------------------------|-------|---|--------------------------------------|
| tity of Carland | Fire Department | 2 | | Fire Department |
| City of Garland | Police Department | 5 | City of Krugerville | Police Department |
| | | | | |
| ity of Glenn Heights | Fire Department | 2 | Town of Krum | Fire Department |
| , , | Police Department | 6 | | Police Department |
| | Fire Department | 2 | | Fire Department |
| City of Grand Prairie | Police Department | 3 | Lake Cities | Police Department |
| | i olioe Department | J | | |
| titu of Cropovino | Fire Department | 7 | City of Lake Worth | Fire Department |
| ity of Grapevine | Police Department | 18 | City of Lake Worth | Police Department |
| | | | | |
| ity of Greenville | Fire Department | 0 | City of Lakeside | Fire Department |
| | Police Department | 1 | | Police Department |
| | Eiro Doportmont | | | Eiro Doportmont |
| ity of Greenwood | Fire Department Police Department | 2 | City of Lancaster | Fire Department Police Department |
| | | U | | |
| | Fire Department | 1 | | Fire Department |
| ity of Haltom City | Police Department | 22 | City of Lewisville | Police Department |
| | | | | |
| ity of Highland Park | Fire Department | 0 | Town of Little Elm | Fire Department |
| | Police Department | 0 | | Police Department |
| | | | | |
| City of Highland Village | Fire Department | 0 | City of Longview | Fire Department |
| , , , , | Police Department | 2 | -, | Police Department |
| | Fire Department | | | Fire Depertment |
| ity of Hudson Oaks | Fire Department | 1 | City of Mansfield | Fire Department |
| | Police Department | 3 | | Police Department |
| | Fire Department | 2 | | Fire Department |
| ity of Hurst | Police Department | 19 | City of McKinney | Police Department |
| | | | | |
| ity of Hutching | Fire Department | 2 | City of Meliana | Fire Department |
| ity of Hutchins | Police Department | 2 | City of Melissa | Police Department |
| | | | | |
| City of Irving | Fire Department | 3 | City of Mesquite | Fire Department |
| | Police Department | 20 | | Police Department |
| | | | | Fire Devertors of |
| City of Italy | Fire Department | 1 | City of Midlothian | Fire Department |
| | Police Department | 1 | | Police Department |
| | Fire Department | 0 | | Fire Department |
| ity of Joshua | Police Department | 1 | Town of Milford | Police Department |
| | . ence 2 opuration | · · | | ence Dopartmont |
| ity of Kaufman | Fire Department | 1 | City of Murphy | Fire Department |
| ity of Kaufman | Police Department | 2 | City of Murphy | Police Department |
| | | | | |
| ty of Keene | Fire Department | 3 | City of North Richland Hills | Fire Department |
| | Police Department | 0 | | Police Department |
| | | | | |
| ity of Keller | Fire Department | 12 | Town of Northlake | Fire Department |
| ., . . | Police Department | 21 | | Police Department |
| | | 4 | | |
| City of Kennedale | Fire Department | 1 4 | City of Oak Point | Transportation |
| | Police Department | 4 | | |
| | | | | |
| ity of Kilgore | Fire Department | 1 | City of Ovilla | Fire Department |

| SPONSORING AGENCY City, County, DOT, Transit Agency | AGENCY TYPE Police and Fire | TOTAL | SPONSORING AGENCY City, County, DOT, Transit Agency | AGENCY TYPE Police and Fire |
|--|---|-------|---|--------------------------------|
| City of Pantego | Fire Department | 0 | Town of Sunnyvale | Fire Department |
| Sity of Faillego | Police Department | 2 | | Police Department |
| | | | | |
| | | | | Fire Department |
| City of Plano | | | City of Terrell | |
| | T,AGENCY TYPE Police and FireTOTALCity, County, DOT, Transit AgencyAGENCY TYPE Police and FireTOFire Department0Police Department2Fire Department72Police Department72Police Department72Police Department72Police Department72Police Department72Police Department72Police Department72Police Department74Police Department1Police Department1Police Department1Police Department1Police Department1Police Department1Police Department1Police Department1Police Department0Fire Department0Police Department2Police Depa | | | |
| | Fire Department | 1 | | Fire Department |
| City of Ponder | | | City of The Colony | |
| | | | | Folice Department |
| | Fire Department | 0 | | Fire Department |
| City of Prosper | | | Town of Trophy Club | |
| | | | | |
| | Fire Department | 2 | | Fire Department |
| ily of Red Oak | | | City of University Park | |
| | | _ | | |
| `ity of Richardson | Fire Department | 2 | | Fire Department |
| Ity of Richardson | | 8 | City of venus | |
| | ' | | | |
| Struct Disbland Lills | Fire Department | 2 | City of Wateria | Fire Department |
| | Police Department | 6 | City of Watauga | Police Department |
| | | | | · |
| ity of Roanoke / Marshall | Fire Department | 4 | | Fire Department |
| Creek | Police Department | 3 | City of waxanachie | Police Department |
| | | | | |
| ity of Bookwall | Fire Department | 4 | | Fire Department |
| | | 7 | City of Weathenord | |
| | | | | |
| ity of Rowlett | | 2 | Town of Westlake | |
| City of Rockwall City of Rowlett City of Royse City City of Sachse City of Saginaw | Police Department | 5 | | Police Department |
| | | | | |
| City of Poyse City | | 0 | City of White Settlement | |
| Sity of Ruyse City | Police Department | 1 | Gity of white Settlement | |
| | | | | |
| City of Sachse | Fire Department | 3 | City of Willow Park | |
| Sity of Sachse | | 35 | Gity OF WINOW PAIK | |
| | | | | |
| ity of Socioour | Fire Department | 0 | City of Wilmor | Fire Department |
| aty or Saginaw | | 1 | | Police Department |
| | | | | |
| | Fire Department | 2 | | Fire Department |
| City of Seagoville | Police Department | 9 | City of Wylie | Police Department |
| | | - | | |
| Situ of Coutblake | Fire Department | 2 | | |
| City of Southlake | Police Department | 10 | | |

| SPONSORING AGENCY City, County, DOT, Transit Agency | AGENCY TYPE Police and Fire | TOTAL | SPONSORING AGENCY City, County, DOT, Transit Agency | AGENCY TYPE Police and Fire | тс |
|---|--------------------------------|-------|---|--------------------------------|----------|
| COUNTIES | | | OTHER AGENCIES | | |
| | Fire Department | 0 | | | |
| Collin County | Sheriff's Department | 3 | TxDOT - Dallas District | Mobility Assistance | 1 |
| | Sherin's Department | 5 | | | |
| | Mobility Assistance | 35 | | | |
| Dallas County | Sheriff's Department | 206 | TxDOT - Fort Worth District | Mobility Assistance | 6 |
| | Constable Precincts | 17 | | | |
| | | 17 | | | |
| | Fire Department | 1 | TxDOT - State of Texas | Mobility Assistance | 4 |
| Denton County | Sheriff's Department | 5 | | | |
| | Constable Precincts | 2 | | | |
| | | | | | |
| | Fire Department | 0 | Careflite EMS | EMS | 1 |
| Johnson County | Sheriff's Department | 4 | | | ' |
| Johnson County | | | | | |
| | Constable Precincts | 1 | | | |
| | Eiro Doportmont | 1 | Central Texas Pagional Mahility | Other | 1 |
| Kaufman County | Fire Department | 1 | Central Texas Regional Mobility | Other | 1 |
| - | Sheriff's Department | 0 | | | |
| | Fire Dementers of | | | | 4- |
| Parker County | Fire Department | 3 | Dallas Area Rapid Transit | HOV Operators | 15 |
| | Sheriff's Department | 0 | · · | Police Department | 68 |
| | | | | | |
| Rockwall County | Fire Department | 1 | | Fire | 1 |
| | Sheriff's Department | 1 | Dallas/Fort Worth Int'l Airport | Police | 8 |
| | | | | DPS | 19 |
| | Fire Marshal | 2 | | | |
| Tarrant County | Sheriff's Department | 45 | LBJ Infrastructure Group | Other | 35 |
| | Mobility Assistance | 65 | | Other | 5. |
| | | | | | |
| | | | Metroplex Public Safety | Police | 1 |
| | | | Metroplex 1 ubile Salety | 1 Olice | |
| | | | | | |
| | | | NTE Mobility Derthere | Other | 37 |
| | | 1 | NTE Mobility Partners | Other | 31 |
| | | | | | |
| | | | North Tours Talkusu Authority | Tana a sa satati sa | 0 |
| | | 1 | North Texas Tollway Authority | Transportation | 97 |
| | | | | | |
| | | | | | |
| | | 1 | Overland Park (Kansas) | Police Department | 2 |
| | | | | | |
| | | | | 01 | |
| | | | Protect Environmental | Other | 4 |
| | | | | | |
| | | | | | |
| | | | Southwest Research Inst. | Transportation | 1 |
| | | | | | |
| | | | | | - |
| | | | State of Texas | DPS | 5 |
| | | | | | |
| | | | | | |
| | | | Texarkana | Police Department | 2 |
| | | | | | 1 |
| | | | | | |
| | | | Towing | Wrecker Services | 11 |
| | | | | | <u> </u> |
| | | | | | |
| | | | | | |
| | | | Various | Other | 7. |



200 NORTH STATE HIGHWAY 360, BUILDING 2, MANSFIELD, TEXAS 76063 | 817.225.4659 |

September 28, 2016

Rocky D. Lee Chief, Real Estate Division Department of the Army Fort Worth District, Corps of Engineers P.O. BOX 17300 Fort Worth, Texas 76102-0300

RE: SH 360 Design Build Project, CSJ 2266-02-136 Section 408 Permits at Bowman Branch and Walnut Creek

Dear Mr. Lee:

On behalf of the SH 360 South Project Design Build Team, I would like to thank you and your staff at the U.S. Army Corps of Engineers (USACE) Real Estate Division for your efforts in acquiring the approvals on the Section 408 Permits for Bowman Branch and Walnut Creek. The management and coordination efforts you and your staff displayed during the permitting process have been instrumental in achieving the overall success of this project.

Should you have any questions or concerns regarding the SH 360 South Project, please feel free to contact me at (817) 225-4662 or via email at <u>tony.payberah@txdot.gov</u>.

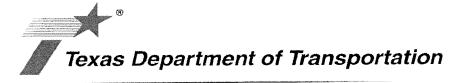
Sincerely, tankh gr

Tony Páyberah, P.E. SH 360 PPP Project Manager Fort Worth District

cc: Loyl Bussell, P.E., Fort Worth Deputy District Engineer Renee Lamb, P.E., Alternative Delivery Manager Fort Worth District

OUR VALUES: People • Accountability • Trust • Honesty

OUR MISSION: Through collaboration and leadership, we deliver a safe, reliable, and integrated transportation system that enables the movement of people and goods.



200 NORTH STATE HIGHWAY 360, BUILDING 2, MANSFIELD, TEXAS 76063 | 817.225.4659 |

September 28, 2016

Calvin C. Hudson, II Colonel, U.S. Army Department of the Army Fort Worth District, Corps of Engineers P.O. BOX 17300 Fort Worth, Texas 76102-0300

RE: SH 360 Design Build Project, CSJ 2266-02-136 Section 408 Permits at Bowman Branch and Walnut Creek

Dear Colonel Hudson:

On behalf of the SH 360 South Project Design Build Team, I would like to thank you and your staff at the U.S. Army Corps of Engineers (USACE) Operations Division for your efforts in acquiring the approvals on the Section 408 Permits for Bowman Branch and Walnut Creek. The management and coordination efforts you and your staff displayed during the permitting process have been instrumental in achieving the overall success of this project.

Should you have any questions or concerns regarding the SH 360 South Project, please feel free to contact me at (817) 225-4662 or via email at <u>tony.payberah@txdot.gov</u>.

Sincerely,

Tony Payberah, P.E. SH 360 PPP Project Manager Fort Worth District

cc: Loyl Bussell, P.E., Fort Worth Deputy District Engineer Renee Lamb, P.E., Alternative Delivery Manager Fort Worth District

OUR VALUES: People • Accountability • Trust • Honesty

OUR MISSION: Through collaboration and leadership, we deliver a safe, reliable, and Integrated transportation system that enables the movement of people and goods.



The Transportation Policy Body for the North Central Texas Council of Governments (Metropolitan Planning Organization for the Dallas-Fort Worth Region)

September 26, 2016

The Honorable Bill Magers County Judge Grayson County 100 W. Houston Sherman, TX 75090

Dear Judge Magers:

Thank you for your letter dated August 12, 2016, related to the proposed rules regarding the responsibilities of existing Metropolitan Planning Organizations (MPOs) and the definition of Metropolitan Planning Areas (MPAs). As an MPO that contains three Urbanized Areas within one MPA, we have a perspective that, where it makes sense, the entire metropolitan area as it would be known to the general public should be contained within a single MPA.

We also support the concept of expanding the MPA to the area expected to be urbanized in the next 20 years. This is why several years ago, our MPA boundary was expanded to a full 12 counties. The day could certainly come when our two organizations' MPA boundaries are contiguous, which is a situation addressed by the proposed rules. That does not mean we would have any interest to merge with other MPOs. As stated by Michael Morris, Director of Transportation for the North Central Texas Council of Governments (NCTCOG), in an email to you last month, the Regional Transportation Council (RTC) does not intend to expand past the NCTCOG boundaries. As you will note in our comments to the Federal Highway Administration docket (enclosed), the RTC supports flexibility in implementing these proposed rules, should they be adopted, as determined by individual MPOs.

Thank you for reaching out to us on this important topic. We look forward to continuing to work together between our two regions to improve the transportation system.

Sincerely,

Ron Jensen Chair, Regional Transportation Council Mayor, City of Grand Prairie

AW:mg Enclosure

cc: The Honorable Larry Phillips, Texas House of Representatives Michael Morris, P.E., Director of Transportation, NCTCOG



125 EAST 11TH STREET • AUSTIN, TEXAS 78701-2483

September 26, 2016

The Honorable Ron Jensen Grand Prairie Mayor RTC Chairman P.O. Box 5888 Arlington, Texas 76005-5888

Dear Chairman Jensen,

Thank you for your letter dated August 11, 2016 regarding the development of the 2017 Unified Transportation Program. I appreciate your support of the Texas Clear Lanes Program in Category 12. As you note, this program shows the commitment of Governor Abbott to address mobility and congestion issues. As the program moves into the project selection phase, the Texas Transportation Commission and Texas Department of Transportation will look to all communities for input on project prioritization.

I appreciate your advocacy on transportation and funding issues in the north central Texas region. If I can be of assistance, please do not hesitate to contact me at (512)783-8218 or Tryon.Lewis@txdot.gov.

Sincerely,

Injon D. Lewis

Tryon D. Lewis Chair Texas Transportation Commission

cc: Texas Transportation Commission
 James M. Bass, Executive Director, TxDOT
 Lauren D. Garduño, P.E., Project Planning & Development Director, TxDOT
 Michael Morris, P.E., Transportation Director, NCTCOG

RECEIVED

SEP 29 2016

TRANSPORTATION

OUR VALUES: People • Accountability • Trust • Honesty

OUR MISSION: Through collaboration and leadership, we deliver a safe, reliable, and integrated transportation system that enables the movement of people and goods.



The Transportation Policy Body for the North Central Texas Council of Governments (Metropolitan Planning Organization for the Dallas-Fort Worth Region)

September 26, 2016

The Honorable Tryon D. Lewis Chairman Texas Transportation Commission 125 East 11th Street Austin, TX 78701

The Honorable J. Bruce Bugg, Jr. Commissioner Texas Transportation Commission 125 East 11th Street Austin, TX 78701 The Honorable Jeff Austin, III Commissioner Texas Transportation Commission 125 East 11th Street Austin, TX 78701

The Honorable Laura Ryan Commissioner Texas Transportation Commission 125 East 11th Street Austin, TX 78701

The Honorable Victor Vandergriff Commissioner Texas Transportation Commission 125 East 11th Street Austin, TX 78701

Dear Chairman Lewis and Commissioners Austin, Bugg, Ryan, and Vandergriff:

On behalf of the Regional Transportation Council (RTC), the Metropolitan Planning Organization for the Dallas-Fort Worth (DFW) area, I would like to thank you for your leadership on transportation issues facing the State and for your recent efforts determining revenue allocations in the 2017 Unified Transportation Program (UTP).

With the passage of Proposition 1, Proposition 7, and Federal transportation legislation, the Texas Transportation Commission led a thoughtful decision-making process when deciding how to best allocate the additional revenue. The RTC was pleased to know that comments from the DFW region were considered in the 2017 UTP. As you move forward implementing performance measures and allocating new revenue, please let me know if there is any assistance the RTC can provide.

Again, thank you and I look forward to working with you on future transportation funding issues. If you have any questions, feel free to contact me or Michael Morris, P.E., Director of Transportation for the North Central Texas Council of Governments, at (817) 695-9241 or mmorris@nctcog.org.

Sincerely,

Ron Jensen Chair, Regional Transportation Council Mayor, City of Grand Prairie

RH:ch



COLLIN COUNTY

Office of the County Judge Jack Hatchell Admin Building 2300 Bloomdale Rd., Suite 4192 McKinney, Texas 75071 Office 972-548-4631 Fax 972-548-4699 www.collincountytx.gov

September 19, 2016

Michael Morris Director of Transportation NCTCOG P.O. Box 5888 Arlington, TX 76005

Dear Mr. Morris,

Thank you for sending the Roadway Action Plan for Collin County for review.

I believe that most of the action items listed on your #1 priority, US 75, are actually underway, so I have no comment on that priority. I'm not sure what the "technology corridor" entails, and would ask for more details on that action item.

The Commissioners Court's priorities for our strategic controlled-access highway development are:

- a. US 380
- b. SH 78
- c. Reliever route east of Lake Lavon
- d. Outer Loop.

I see that you have a different list of priorities, and ask that you have another conversation with our Engineering Department regarding priority.

I ask that the impact of McKinney National Airport be included in both the US 380 study and the Strategic Transportation Initiative, since it possibly sits at the juncture of the two.

Sincere **Keith Self**

County Judge

cc: Kelly Selman

RECEIVED SEP 1 9 2016

TRANSPORTATION



The Transportation Policy Body for the North Central Texas Council of Governments (Metropolitan Planning Organization for the Dailas-Fort Worth Region)

TO: The Honorable Keith Self Collin County Judge DATE: September 14, 2016

The Honorable Duncan Webb Collin County Commissioner

FROM: Michael Morris, P.E. Director of Transportation, NCTCOG

> Kelly Selman, P.E. District Engineer, TxDOT

SUBJECT: Roadway Action Plan for Collin County

The Texas Department of Transportation and the Transportation Department of the North Central Texas Council of Governments (NCTCOG) is actively working with partner agencies in the region to identify transportation needs and solutions in Collin County. The extreme growth that has occurred and is forecast to continue will further strain the county's existing transportation system, and as a result potential arterial and freeway corridors are being addressed.

The included Roadway Action Plan for Collin County is provided for your review and documents the current planning efforts underway in the county being led by the Texas Department of Transportation and NCTCOG. The corridors that are scheduled for improvement or under study are: 1) US 75, 2) the Collin County Outer Loop, 3) US 380, and 4) the Strategic Transportation Initiative studying needs in the southeastern part of the county. The included map and table provide further information on the individual projects in each of these corridors including a description and contact information.

We hope this Roadway Action Plan for Collin County will be useful for you in communicating the region's transportation priorities in Collin County. If you have any questions about this plan, please call us.

Michael Morris, P.E.

Jan K. Selmon, P.E.

James K. Selman, P.E.

MM:kad Attachment

 cc: Clarence Daugherty, P.E., Director of Engineering, Collin County Tracy Homfeld, P.E., Assistant Director of Engineering, Collin County Mo Bur, P.E., Director of Transportation Planning and Development, TxDOT, Dallas District Natalie Bettger, Senior Program Manager, NCTCOG Sandy Wesch, P.E., Project Engineer, NCTCOG Dan Lamers, P.E., Senior Program Manager, NCTCOG



North Central Texas Council Of Governments

August 26, 2016

Mr. Kelly Selman, P.E. District Engineer Texas Department of Transportation 4777 East Highway 80 Mesquite, TX 75150 Mr. Brian R. Barth, P.E. District Engineer Texas Department of Transportation 2501 SW Loop 820 Fort Worth, TX 76133

Mr. Paul Montgomery, P.E. District Engineer Texas Department of Transportation 1365 North Main Street Paris, TX 75460

Dear Mr. Selman, Mr. Barth, and Mr. Montgomery:

As you know, the North Central Texas Council of Governments (NCTCOG) provides travel model forecast data to the Texas Department of Transportation and its consultants for use in corridor, environmental, and other studies. The forecast data that is provided is consistent with the current Metropolitan Transportation Plan (MTP) and its corresponding Air Quality Conformity analysis. At times, however, data is needed from a newly adopted MTP prior to its Conformity approval. When this occurs, it has always been NCTCOG's policy to make the data available in draft form.

In March, the Regional Transportation Council adopted <u>Mobility 2040: The Metropolitan</u> <u>Transportation Plan for North Central Texas</u>. Since then, upon request for projects that must move forward in a timely manner, NCTCOG has made available draft roadway networks with projected volumes from Mobility 2040. Projected volume information is available for a base year of 2017 and Air Quality Conformity staging years of 2027, 2037, and 2040. Please note that this data is considered draft in nature until a positive determination of Air Quality Conformity from the Federal Highway Administration (FHWA) is received, which is expected soon. Any analyses which use this draft information would be done at-risk and could potentially be required to be revised once the networks are finalized and approved.

If the data is provided to your consultants, it should be specified that it should only be used to support Texas Department of Transportation corridor studies. This data should not be used for any other purpose, including the preparation of a potential Comprehensive Development Agreement proposal for any corridor.

August 26, 2016

Mr. Selman, Mr. Barth, Mr. Montgomery Page Two

If you would like to have access to this travel model data or have any questions about it, please feel free to contact Dan Lamers at <u>dlamers@nctcog.org</u> or 817-695-9263, or if you have questions about the related Air Quality Conformity, contact Chris Klaus at <u>cklaus@nctcog.org</u> or 817-695-9286.

Sincerely,

Dan Lamers, P.E. Senior Program Manager Transportation Planning

eur

Chris Klaus Senior Program Manager Air Quality Planning and Operations

CM:cmg

cc: Michael Morris, P.E., NCTCOG ✓ Sandy Wesch, P.E., AICP, NCTCOG



125 EAST 11TH STREET • AUSTIN, TEXAS 78701-2483

August 25, 2016

The Honorable Ron Jensen Chairman, Regional Transportation Council P.O. Box 5888 Arlington, Texas 76005-5888

Dear Chairman Jensen,

Thank you for your letter dated July 14, 2016 regarding the North Central Texas Council of Governments' (NCTCOG) use of Transportation Alternative Program (TAP) funds. The Texas Department of Transportation is working with the Federal Highway Administration to determine if anything can be done to prevent the lapse and loss of these important funds. The Fort Worth and Dallas Districts are also working closely with NCTCOG to ensure projects are ready for obligation in a timely manner.

I appreciate your advocacy on transportation and funding issues across the state of Texas. If you have any questions regarding the TAP, please feel free to contact Lauren D. Garduño, P.E., Director of Project Planning & Development, at (512) 463-8483 or Lauren.Garduno@txdot.gov. If I can be of assistance, please do not hesitate to contact me at (512)783-8218 or Tryon.Lewis@txdot.gov.

Sincerely,

Hypen Dewi

Tryon Øl Lewis Chair Texas Transportation Commission

CC: Texas Transportation Commission
 William L. Hale, P.E., Chief Engineer, TxDOT
 Lauren D. Garduño, P.E., Project Planning & Development Director, TxDOT
 James K. Selman, P.E., Dallas District Engineer, TxDOT
 Brian R. Barth, P.E., Fort Worth District Engineer, TxDOT

Mayor -Thank you for coming to the Commission meeting and for your positive menage -RECEIVED SEP 01 2016

OUR VALUES: People • Accountability • Trust • Honesty

OUR MISSION: Through collaboration and leadership, we deliver a safe, reliable, and integrated transportation system that enables the movement of people and goods. TRANSPORTATION



The Honorable Councilwoman Carolyn King Arnold- District 4 1500 Marilla St. Dallas TX, 75201 214-671-9347

August 25, 2016

Dear Michael Morris

It is always appreciated when much interest is shown for the Southern sector of our city. It is my responsibility to ensure the representation of District 4. The constituents in the Historical 10th street/Freedmen's Town need your help in protecting their neighborhood and their legacy. It is my commitment to address the issues of equity and access to opportunities of growth and prosperity, as it relates to other communities in this city. With this purpose comes the responsibility of informing citizens of changes, better or worse, as they must live with them. It is precisely this responsibility that gives me great pause as it relates to plans for the proposed Deck Park location along the I35/Ewing Corridor.

The support letters presented to the City Council in June 2016, for the proposed location of the Deck Park did not represent my District 4 constituents. Nor did not it represent my voice as an elected official for District 4. This community exists in a state of neglect, with the need of approximately \$25 million of infrastructure and the lack of other quality of life elements. This community is also very fragile and is a prime target for gentrification and eminent domain efforts.

The quality of life along this corridor has a long way to go before it can reach the level of fairness and equity. It is the responsibility of this city and other jurisdictions to address the needs of the constituents in a fair and equitable manner. Anything less would be a disservice to the people directly impacted by the proposed location of the deck park.

RECEIVED

AUG 25 2016

TRANSPORTATION



I am asking for your support in not only promoting the values of democracy, but in improving the general area so that this community, is not victimized by land grabbers and profit hungry developers. The move to gentrify the last remaining Freedom's Town is another chapter in the "trail of tears" that many of our historical African-American neighborhoods have faced in this city.

Feel free to contact my office to discuss the plight of this community which is under attack by those who don't live in the community or the area of impact.

The Struggle Continues,

Carolyn King Arnold, Councilwoman - District 4

New bus service connects Fort Worth, Alliance Airport, Denton

By Gordon Dickson

gdickson@star-telegram.com

The Fort Worth Transportation Authority is going Mean Green.

The authority, also known as the T, will launch a bus service connecting downtown Fort Worth to the Alliance Airport area as well as the University of North Texas in Denton.

The new service begins Sept. 26.

The university's mascot actually is an eagle, but its athletic endeavors and fan base are more popularly referred to as the Mean Green.

Students attending UNT or Tarrant County College may jump at the opportunity to avoid traffic on Interstate 35W, said T president Paul Ballard. The route — known as North Texas Xpress, or NTX — will also serve Tarrant County College's Erma C. Johnson Hadley Northwest Center of Excellence for Aviation, Logistics and Transportation at Alliance Airport.

"Students traveling to UNT or TCC for classes can get in a little extra study time by choosing public transportation," he said, adding that many workers in the AllianceTexas industrial and corporate corridor may wish to ride the buses as well.

"Employees drive that route every day, but now they have the choice of using that time catching up on email or just relaxing while someone else handles the driving," Ballard said.

NTX will begin at the Intermodal Transportation Center in downtown Fort Worth and stop at the North Park & Ride lot near Interstate 35W and Heritage Trace Parkway and the Alliance Opportunity Center near I-35W and Westport Parkway. The buses will make a final stop at Apogee Stadium at the edge of the UNT campus in Denton.

From the UNT campus, mass transit users can access the Denton County Transportation Authority's bus system, as well as the A-train commuter train to Carrollton and Dallas.

It's a small start, but a new bus route serving downtown Fort Worth, AllianceTexas and Denton could lead to expansion of future public transportation services among those areas, officials said.

The plan calls for the first bus to leave downtown Fort Worth's ITC about 6 a.m., and for service to end about 9 p.m. weekdays, T spokeswoman Laura Hanna said. The T and Denton County Transportation Authority aim to run buses in the corridor about every 90 minutes.

"Hillwood applauds the Fort Worth Transportation Authority and the Denton County Transportation Authority for establishing this new route, which increases mobility to the broad range of workforce and educational opportunities along the Alliance Corridor and at the University of North Texas," Hillwood Properties president Mike Berry said in a statement. "Fort Worth residents will now have public transportation options from downtown Fort Worth to the jobs at AllianceTexas, and Alliance area employers will have access to an even larger pool of job candidates."

Gordon Dickson: 817-390-7796, @gdickson

Read more here: http://www.star-telegram.com/news/traffic/yourcommute/article99049432.html#storylink=cpy

Getting money for Cotton Belt is only part of DART's challenge in bringing rail to northern suburbs

By Julie Fancher and Brandon Formby <u>Follow @juliefancher jfancher@dallasnews.com</u>

Staff Writer

Published: 02 September 2016 03:59 PM Updated: 05 September 2016 11:01 AM

Trying to keep all sides happy isn't going to be easy for <u>Dallas Area Rapid Transit</u> officials when it comes to fast-tracking passenger rail service on the long-awaited Cotton Belt rail line.

DART originally planned to begin service around 2035 on the corridor that would connect DFW International to Coppell, Carrollton, Addison, Far North Dallas, Richardson and Plano. But the Regional Transportation Council, which sets mobility policy for North Texas, unanimously included in its own long-term transportation plan this year a policy directing DART to speed that timeline up.

Since then, DART has slashed construction costs by \$1 billion and now hopes to have service by 2022. But there's still a mountain of opposition to overcome. At a series of meetings in the last two weeks, scores of North Texans voiced skepticism and opposition about the project.

More than 200 people attended last week's meeting in Addison. That city has waited more than 30 years and sent more than \$254 million in sales tax revenue to the transit agency but still has no rail line.

At the meeting, Mayor <u>Todd Meier</u> acknowledged that pales in comparison to the \$5.4 billion Dallas has contributed. But, Meier said, the \$1 million or so a month that Addison spends on transit is significant to his city.

"I guess they probably spill that on the way to the bank," he said of Dallas.

Addison officials said they would contribute \$5 million after the rail line is complete. But Meier and other Addison officials have hinted that they would pull out of the agency in 2020 if they don't get rail service before 2035.

"You can count on me to be one of the cheerleaders to exit DART if this doesn't happen," former Mayor Pro Tem Blake Clemens told DART president and executive director Gary Thomas.

DART chief financial officer <u>David Leininger</u> said the agency "would purposely not do" the kind of financial analysis that would look at how the loss of Addison's sales tax contribution would

affect the overall finances for the agency, which is trying to build two other major rail projects. He said such an analysis would be "speculative" and "inflammatory" and that Addison's leaving DART is not likely.

Between 2011 and 2015, Addison annually sent between \$9.1 and \$13 million to DART. The city's annual and overall contributions to the agency represent less than 2.6 percent of what DART takes in from member cities.

"That analysis is done, but there would be no reason to do anything beyond that," Leininger said.

Cash from Coppell?

According to public meeting materials, building the Cotton Belt will cost \$994 million, the same amount the agency plans to take out in debt. Maintaining, operating and paying off finance costs will cost another \$1.1 billion over 20 years and would come from a variety of sources. That includes \$9 million from naming rights, something DART hasn't had any takers for yet.

"Based on what our advisers are telling us, we can expect to see several presented to us shortly," Leininger said.

The financing plan presented at meetings includes \$15 million from the Cypress Waters development along North Lake and \$51 million from Coppell, which is not a DART member city. But the \$994 million construction price tag doesn't include a Cypress Waters station, which would be in Coppell city limits.

When asked about that, DART spokesman Morgan Lyons said the agency is updating construction costs to factor in a Cypress Waters station.

Meanwhile, the DART board would have to sign off a funding agreement with Coppell. Board members have struggled for decades over what transit benefits nonmember cities should get without becoming full members.

Coppell officials did not respond to requests for comment this week.

Marchant pushes for bus service

DART was able to cut costs in the Cotton Belt plan by switching most of the line to only one set of tracks. Stations will be double-tracked and some portions of the corridor will feature passing sidings, which allow one train to pull off the service track so another going in the opposite direction can pass. Trains would run every 30 minutes during rush hour and every hour at all other times.

According to DART's 2014 Cotton Belt estimates, bus rapid transit from the airport to east Plano would cost \$393 million if the agency put bus-only roadways on either side of the existing track. Buses would run every 10 to 20 minutes during rush hour and every 30 minutes at all other times and would hit more stations.

Carrollton Mayor <u>Matthew Marchant</u> favors bus transit because of its lower cost and faster service. The rail through Carrollton would connect to DART's Green Line, which also connects to the Denton County Transportation Authority's A-Train.

"When you say bus rapid transit can be done for \$300 million to \$400 million and single-track heavy rail can be done for \$1.4 billion, and the double track for \$2.4 billion, I'm having a hard time understanding why anybody would prefer rail, other than it's cooler than a bus," he said.

Opposition and mixed feelings

Hundreds showed up to discuss the Cotton Belt project in Far North Dallas, where there has been organized opposition to the project for decades. Part of a plan to cut costs includes initially forgoing three stations in that city.

Reactions were mixed in Plano. In July, the City Council took its first steps toward contributing \$12.3 million to fast-track the rail service.

Plano's contribution would be collected over 20 years and come from taxes on increased property values around two new train stations, officials said. City manager <u>Bruce Glasscock</u> previously said the city would not be putting in any general funds or backing any debt.

DART's Red Line is credited for spurring redevelopment in Plano's downtown area.

"We are going to be able to connect to our neighboring cities; we are going to be able to connect to the airport; it's going to create more economic development," Plano Mayor <u>Harry LaRosiliere</u> said.

While some residents at a project meeting in that city cheered the line, others weren't so excited.

"I'm against them trying to make our city an urbanized city," said Plano resident Colleen Epstein. "I'm against the crime that comes in, there are people who ride the rail, ride into our city, rob our houses and go back out. If we didn't have the rail to bring them in and they didn't have cars, it wouldn't happen."

On Twitter: <u>@juliefancher</u>

Walsh Ranch development begins to take shape west of Fort Worth

By Sandra Baker

sabaker@star-telegram.com

FORT WORTH

On Wednesday, Aledo school officials will ceremoniously turn dirt to mark the start of construction of an elementary school on the legendary Walsh Ranch in the far west reaches of Fort Worth.

The groundbreaking, though, has a much broader implication. The event signifies the realization that families will soon be living on one of the last remaining large North Texas ranches, where herds of renowned Charolais cattle still roam and the philanthropist Walsh family of Fort Worth runs a successful ranching operation.

Nearby, crews have been scraping land, preparing the once-untouched prairie for streets and 580 home lots, just a portion of what's to come. Developers estimate the land could one day be home to 50,000 people, roughly the current population of Grapevine.

About 1,700 acres are included in the first development phase of the 7,267-acre Walsh Ranch, which has been held by the family since the 1930s. The property is about 20 miles west of downtown Fort Worth, where Interstates 20 and 30 meet, and straddles both sides of the highway.

This is a day the Walsh family, which also made a fortune in oil, has thought about since the 1970s, and been preparing for since the 1990s.

But all those years of planning don't make it any easier to watch the ranch begin to be developed, said F. Howard Walsh III.

It's very humbling, what we're doing out there. It's an opportunity and I'm very privileged to be a part of it.

F. Howard Walsh III, Fort Worth oilman, rancher and developer

"It's very humbling, what we're doing out there," Walsh said. "It's an opportunity, and I'm very privileged to be a part of it. Every aspect has been analyzed arduously. This will go on for decades."

Going forward, the development won't be called Walsh Ranch. Instead, it will be <u>branded simply</u> as the Walsh.

Over the past decades, every stitch of land has been thought about, down to the planting of a farm of 16,000 trees to be used within the development. About 700 of the trees are now being planted along Walsh Ranch Parkway north of Interstate 20. The road eventually will bisect the entire ranch on both sides of the highway.

Moreover, about 2,300 acres are being set aside for green space. The Walshes partnered with Fort Worth's <u>Botanical Research Institute of Texas</u> to determine how to reclaim and restore the native prairie. The ranch's unique hilly topography also will be retained. Curving residential streets will take in the terrain, in some places featuring vistas from 1,000 feet up or 90-foot drops.

Good land stewards

Until now, the family and its development partner, <u>Dallas-based Republic Property Group</u>, have not released many project details. That will begin to change in October, when RPG will announce the list of selected home builders followed by information about technology features.

It's anticipated the builders will start constructing model homes by the end of the year, with 40 ready by a grand opening next spring. That's when the public will gain access to the ranch, and home and lot sales begin, the developers said.

Like the Walsh family, Tony Ruggeri and Jake Wagner, co-chief executive officers of RPG, say they feel a huge responsibility to be good stewards of the land and produce a thoughtful, timeless development.

The task is so strong that they said they spent nearly two years touring 35 large master-planned communities in eight states to make sure they were on the right track. They did this despite having developed some the largest and most popular master-planned communities in North Texas.

Developing the built environment is a small piece of what we do. We want to create the most incredible and engaging community experience as we can for the home buyers and their families.

Tony Ruggeri, co-CEO of Dallas-based Republic Property Group

"We built a really strong Rolodex of great consultants," Ruggeri said. "Developing the built environment is a small piece of what we do. We want to create the most incredible and engaging community experience as we can for the home buyers and their families."

The two met with numerous developers and say they were able to get a "good read" on the latest innovations in master-planned communities nationwide. They even brought developers, and others involved with the project, to Fort Worth for two days to hear from experts in such fields as education, healthcare, food, child development and building playgrounds.

"That's the level of detail going into this project," Walsh said. "We don't want to be sitting here in five years and questioning" decisions.

"You can't make mistakes," he said, "at least we're trying not to."

Getting to this point took some patience. Work couldn't begin until the state Transportation Department completed a bridge and interchange to provide access to the property, and until Fort Worth brought water and sewer utilities to the site, which is in the city's extraterritorial jurisdiction.

The City Council is scheduled to vote to approve establishing a capital Public Improvement District at the request of the developers for the first phase later this month. The city will issue \$47 million in debt for the project, which will be repaid over 30 years by a special assessment on the tax bill of the home and commercial property owners. It can only be used for water and sewer lines, and street improvements, according to city documents.

Intriguing possibilities

Wagner said he and Ruggeri were intrigued by the land's legacy and its proximity to downtown Fort Worth. Land this large and this close to a central business district just doesn't exist anymore, they said. Currently, as many as 100,000 cars pass by the property daily.

As a company we're not out to develop for the sake of developing; we're very selective in the projects we approach. We want to focus our time on opportunities where we really can have an impact.

Jake Wagner, co-CEO of Dallas-based Republic Property Group

"The land itself is really beautiful," Wagner said. "As a company, we're not out to develop for the sake of developing; we're very selective in the projects we approach. We want to focus our time on opportunities where we really can have an impact."

That impact has the potential to be huge. The ranch is 11.4 square miles and will eventually feature as many as 15,000 homes. The entire Walsh development could take 50 years to complete. It will have at least eight elementary schools, two middle schools and one high school, and 35 miles of hike and bike trails.

The first batch of houses, going in north of the interstate and west of Walsh Ranch Parkway, will take about three years to complete, and the entire first phase about 15 years to finish. It will have parks and other amenities. Home prices will start in the low \$300,000s and go up into the millions of dollars.

137 Number of pages of architectural standards and guidelines for Walsh development

The developers have put together a 137-page book of standards and architectural details allowed in the Walsh. It relies heavily on some of Fort Worth's historic neighborhoods.

About 770 acres are designated for commercial development and potentially a corporate campus.

Ted Wilson, a principal with Dallas-based market consultancy Residential Strategies, who has toured the development site, said it is impressive and that there's not anything like it on the Dallas side of the Metroplex.

"They've taken their time to make sure they've gotten it right," Wilson said. "It's really going to be a nice community."

Selected in national search

RPG was selected by the Walsh family after a national search and the vetting of dozens of potential developers. Founded in 1967, RPG has developed all types of properties, from residential to multifamily, shops and offices. In the 1980s, the company began focusing on master-planned communities, with the 6,250-acre Stonebridge Ranch in McKinney as its first.

Since winning the Walsh deal, RPG has opened an office downtown. It is the firm's first Fort Worth project.

"At the end of the day, we ended up winning the beauty contest, fortunately," Wagner said. "We went immediately into planning and getting the project organized and set up. There's been a good two years of planning and thought thus far."

RPG's other active developments are the 1,070-acre Light Farms in Celina and the 948-acre Phillips Creek Ranch in Frisco. The two developments are ranked among the top 25 master-planned communities nationwide in terms of sales, they said.

Ruggeri said home buyers like their communities for the amenities and events, classes and activities. They have an event coordinator at each community.

"We don't try to script every last detail of life in a community," Ruggeri said. "We let it evolve with the personalities that move into the community. We try to embrace that. A victory for us is a concert on the green with 1,100 people and picnic blankets and families all meeting each other and enjoying their time."

Sandra Baker: <u>817-390-7727</u>, <u>@SandraBakerFWST</u>

Read more here: http://www.star-telegram.com/news/business/article99843757.html#storylink=cpy

Americans Drive to a New Record in Gasoline Consumption It took nearly nine years for total fuel use to surpass its prerecession peak Wall Street Journal 9/7/16 6:57 am ET By Eric Morat

Americans fueled up this summer at levels not seen since the recession began almost nine years ago, new data shows.

But before you raise your Icee in salute to the U.S. economy, consider this: Nine years is a stunningly long road to recovery in gasoline consumption for an economy that replaced all the jobs and output lost during the deep recession several years ago.

Americans purchased about 406 million gallons of gasoline per day, on average, in June, according to data the U.S. Energy Information Administration released last week. That just surpassed a previous record set in July 2007. Given that fuel consumption typically peaks for the year in July or August, when road-trip season is in full swing, Americans likely purchased an all-time record volume of gasoline this summer.

The thirst for fuel shows gasoline is relatively cheap and that Americans are working, vacationing and driving more. But the recovery was long, even by the standards of the current sluggish expansion. U.S. consumer spending recovered to its peak level in two years. Overall economic output recovered to the level where it stood in late 2007, when the recession began, in three years. The U.S. replaced all the jobs lost in the wake of the recession by early 2014, more than six years after the recession began. That itself was a historically slow employment recovery and partially explains why it's taken this long for Americans to fuel up like it's summer '07. There's no need to commute if you don't have a job. The share of adults with jobs has risen since touching a recent low in 2011, but the fraction is still near the rate last consistently recorded in the early 1980s, as women were entering the labor force in larger numbers.

Another factor constraining driving was gasoline prices. The average price for a gallon of regular gasoline topped \$4 in spring 2008 and approached that national average level in 2011 and 2012. Relatively high prices for gasoline discouraged some drivers from taking extra trips and even incentivized them to move closer to employment <u>and use public transit</u>.

In 2014, use of trains, buses and other forms of public transit reached the highest level since 1958, <u>before slipping slightly in recent years</u>.

But miles driven recovered to prerecession levels in late 2014, so efficiency is also playing a role. And when gasoline reached record-setting prices, buyers favored smaller, fuel-efficient vehicles to pickup trucks and SUVs. Many of those smaller cars are still on the road.

<u>The average fuel economy of vehicles purchased in August was 25.3 miles per gallon</u>, according to the University of Michigan Transportation Research Institute. That's up more than 25% from October 2007, the first month for which data is available.

But lower fuel prices the past two years have renewed interest in larger vehicles. Average fuel economy of newly purchased cars and trucks was a half mile per gallon less in August than in the same month in 2014.

http://blogs.wsj.com/economics/2016/09/07/americans-drive-to-a-new-record-in-gasolineconsumption/

Higher and faster: New train line between Dallas and Fort Worth could be built above existing TRE route

By Brandon Formby Follow @brandonformby bformby@dallasnews.com

Transportation Writer

Published: 08 September 2016 03:29 PM Updated: 08 September 2016 03:41 PM

Plans to run a higher-speed rail line between Dallas and Fort Worth could include elevating much of the track above the existing TRE commuter rail line between the two cities. And don't assume that all cities along the way are excited about that.

"We're in opposition to that," Regional Transportation Council member Oscar Ward of Irving told his fellow metropolitan planners today.

Ward said the Irving City Council, of which he is also a member, plans to vote next month on a resolution against an elevated rail line along the TRE route. The TRE runs through southern Irving, including along the northern edge of the downtown area officials have spent years trying to revitalize.

The Dallas-Fort Worth line is different than the high-speed rail line that private company Texas Central Partners plans to build between Dallas and Houston, though officials hope the two will connect. The Dallas-Fort Worth project is seen as a way to link not just the region's two biggest cities, but also that Houston bullet train route and the state Transportation Department's potential passenger rail line connecting Oklahoma to South Texas through Fort Worth, Austin and San Antonio.

Still, the Dallas-Fort Worth project has already met with some questions and criticisms over the value of the project, which doesn't yet have a cost estimate. There is also no funding source for construction yet. The North Central Texas Council of Governments, which implements the RTC's transportation policies, will soon seek contractors to help refine the higher-speed rail alignment and station designs.

While one potential route is along the TRE corridor, another would veer south near State Highway 360, then west to Fort Worth along or near Interstate 30. The project is considered higher-speed because trains will not go as fast as the planned 205 mph for the bullet train between Dallas and Houston.

Ward's warning that Irving is likely to oppose an elevated track was met with lectures about regionalism from his fellow RTC members. Council of Governments transportation director Michael Morris said that the Dallas-Fort Worth area wouldn't be what it is today without highways that connect the region to the rest of the country. He said the project "rekindles my flame" to fight opposition to major regional projects.

"This could be our generation's interstate highway system," he said.

On Twitter: @brandonformby

Uber: With more drivers in southern Dallas, number of rides spike

By Brandon Formby Follow @brandonformby bformby@dallasnews.com

Transportation Writer

Published: 09 September 2016 02:20 PM Updated: 09 September 2016 07:43 PM

Note: This post was updated at 3:48 p.m. to include comments from Mayor Mike Rawlings.

In the five months since Uber and Dallas Mayor Mike Rawlings announced an <u>initiative to</u> <u>increase the number of drivers and trips in southern Dallas</u>, ridership in that part of the city has jumped 40 percent.

The ride-hailing company isn't sharing the raw numbers behind that spike, but did release heat maps (below) showing an increase in rides throughout Dallas, including south of downtown. Company officials call the response "overwhelming."

"With more drivers in the area, more people are now able to access reliable and affordable transportation," said Leandre Johns, an external affairs executive for the company.

As part of Rawlings' GrowSouth initiative, the elected official and the private company earlier this year <u>announced plans to sign up 2,500 drivers</u> who live in southern Dallas. An Uber spokeswoman said the company is on par to hit that goal by March, one year after the initiative was launched.

Rawlings said Friday that southern Dallas residents "deserve the same job opportunities and access to services" as their northern Dallas counterparts.

"I'm hopeful that more innovative companies will follow Uber's lead with similar investments in southern Dallas, as that is what GrowSouth is all about," Rawlings said.

Potential drivers can <u>sign up online</u> or at monthly events held every fourth Friday at the Oak Cliff Chamber of Commerce.

"Our goal is to promote economic development and quality of life, and DriveSouth has provided a tangible way for us to fulfill our mission," Oak Cliff Chamber of Commerce president Kiyundra Gulley said in a prepared statement. "It's a win for the drivers and the entire community."

A&M unveils freight delivery without trucks

BY ELENA MEJIA LUTZ The Texas Tribune

BRYAN

Back in 1998, the federal government asked the Texas A&M Transportation Institute to find a way of moving freight that didn't use trucks on highways. Eighteen years later, the researchers have debuted the first Freight Shuttle System prototype.

What they came up with is a system of automated, electric-powered transporters that carry trailers and containers on elevated highways, keeping air cleaner and roads safer by taking 18-wheelers off of highways. The idea was debuted Friday by Gov. Greg Abbott and officials from the university and Freight Shuttle International, a private corporation that is financing the project.

FSI was founded in 2005 and partnered with the institute to patent features of the freight shuttle system and raise private capital to build prototypes. The corporation and Texas A&M University now hold 17 related patents.

"Economic development and freight transportation go hand-in-hand," said Stephen Roop, founder of FSI and senior research scientist at TTI.

Designers envision using the transporters to move freight over short distances or as far as 500 miles. Up to 70,000 pounds of freight can be moved at 60 miles per hour using one-third of the energy that heavy-duty diesel trucks consume, they said.

Roger Guenther, executive director of the Port of Houston Authority announced at the event that the port is already exploring using the technology, building a five-mile system linking Barbours Cut and Bayport. It might be extended to 20 miles in the future.

FSI is raising capital and plans to develop the systems without taxpayer money, "We did a cost analysis in El Paso-Juarez for a 12-mile system and the cost that we discovered through traditional construction methods was between \$12 and \$13 million per mile," Roop said. "That's \$150 million for physical infrastructure, not counting electrification, property for terminal locations and buildout of those terminals."

Aside from environmental benefits, Roop said the system could reduce the potential for truck-related highway crashes and help offset an expected shortage of freight drivers in

the next decade. It will also improve reliability because it can operate 24/7 without any limitations.

"Sitting in traffic for a trucker is losing money," Roop said. "It's a very economical system with low energy consumption."

Abbott, who helped unveil the freight shuttle, said that with the expansion of the Panama Canal, ports in Texas will face even stiffer demands to move freight more swiftly.

"For more than a decade, Texas has been the number one exporting state in America, and freight movement is vitally important in our state's economy," Abbott said. "FSS can bring millions of dollars into Texas economy and open the door to millions of dollars of private investments. More than just a tool for expediting freight from ports, it's a vision for ways in which we can relieve congestion across the entire state."

Why North Texas needs the Cotton Belt commuter train line

By Lee M. Kleinman

Contributor

Published: 13 September 2016 03:24 PM Updated: 13 September 2016 03:24 PM

The Cotton Belt is good for Dallas.

The proposed east-west commuter line that would connect Dallas, Richardson and Plano with Dallas Fort Worth International Airport and, ultimately, Fort Worth, would help not only those people living in towns that are members of Dallas Area Rapid Transit, and not only those who actually ride the train. This line benefits everyone.

That's important because as Dallas Area Rapid Transit considers advancing the Cotton Belt delivery date from 2035 to 2022, critics have put the agency on the defensive.

"We're hearing how DART is going to make this less painful, but what does it do for us?" I heard one person say at a DART community meeting about the project. As with any transformative infrastructure project, there are many people who object to its development. In this case, some Dallas home owners along the existing rail corridor are well organized and have formed the Cotton Belt Concerned Citizens.

Here's why everyone in Dallas and the northern suburbs should cheer for the Cotton Belt line. The line will offer an inexpensive alternative for people to travel to the airport. It will juice economic growth near the stations, which will lift area property values. And, perhaps the most popular benefit: It will relieve traffic, or at least slow the growth of congestion, on major highways, LBJ Freeway and the George Bush Turnpike.

To a large degree, the Cotton Belt is about getting to DFW Airport from North Dallas and its neighboring DART member cities (Plano, Richardson, Addison and Carrollton). That's why commuter rail is the offering as opposed to light rail. DART will cover more distance with fewer stops. The Cotton Belt line gives Dallas residents an inexpensive option for getting to DFW airport with a dependable travel time that is not subject to traffic congestion. This reliable alternative to driving also saves the expensive parking fees at the airport.

Four Cotton Belt stations will be in the city of Dallas and at least six serve Dallas residents. This is more than half the of the station count. And some of the stations are in major growth areas for North Dallas. Rail access increases the value of these developments and helps mitigate the associated traffic.

And, this new regional rail service creates easy access for Dallas residents to entertainment and restaurants in Addison and new office developments in Richardson's CityLine development and Plano. Further, as other transportation projects come online, the Cotton Belt will provide access to the Midtown Commons Park, as well as the Galleria and Valley View area redevelopment in North Dallas.

The Cotton Belt may increase property values in North Dallas as new residents move in for jobs in Cityline, Midtown, Cypress Waters and other new commercial developments along the corridor. Access to rail service enlarges the geographic area these new residents will search when moving to our area. As many studies have shown, access to public transportation increases neighborhood property values.

This line gives people in North Dallas new access via rail to a system that they have been helping to pay for since inception. In addition to the destinations previously mentioned, it opens up direct service to higher education such as the University of Texas at Dallas and all three University of North Texas campuses as plans for an expanded rail system come to fruition.

Significant growth along the corridor is coming regardless of this project, and the Cotton Belt can be an alternative to the traffic choked east-west corridors such as the Bush and LBJ as well as street grid thoroughfares such as Beltline, Arapaho, Campbell, Frankfurt and Plano Parkway. The rail line removes pass-through traffic from these facilities making more capacity available for local users. As a commuter rail project, the Cotton Belt relieves rush hour traffic.

Further, as shown in DART's recently proposed financial plan, building both the Cotton Belt and the second downtown light rail line (the D2-U) is financially feasible. Funding the Cotton Belt does not interfere with the additional Federal Transit Agency grant funding and local match that DART would seek in order to run the downtown line underground.

The Cotton Belt would be funded via the Federal Railroad Agency with rail infrastructure financing, a low-interest loan program with very favorable terms. DART has analyzed its financial capacity and determined that both projects can be funded.

Both projects are important to Dallas and our region. Each will help improve mobility, economic development, system reliability and transportation options, for, ultimately, a better quality of life for the residents of Dallas. We will stay focused on these goals to deliver both projects for the city of Dallas.

Lee M. Kleinman is a Dallas City Council Member representing North Dallas. He is chairman of the city's Transportation Committee and co-chairman of the Dallas Regional Mobility Coalition, and he serves on the board of the North Central Texas Council of Governments Regional Transportation Council. Twitter: @LeeforDallas

Dallas startup Vinli strikes deal to drive sales with connected car device

Ben Torres/Special Contributor

By Melissa Repko Follow @melissa_repko mrepko@dallasnews.com

Staff Writer

Published: 14 September 2016 02:54 PM Updated: 14 September 2016 06:39 PM

Dallas startup <u>Vinli</u> hopes to turn hundreds of thousands of cars into tech-savvy transportation by expanding sales of its connected car device to two frequent pit stops: car care centers and dealerships.

The startup announced Wednesday that its devices will be sold through two new distributors: <u>Meineke Car Care</u>, a chain of car maintenance and repair shops, and <u>Cox Automotive</u>, a distributor to 40,000 dealers across the U.S. Cox Automotive is also an investor in Vinli.

Vinli's connected car device — about the size of a computer mouse — plugs into cars and provides Wi-Fi and a catalog of apps and safety features. It can plug into any car, from a clunker to a brand-new model, so long as the car has an on-board diagnostics port. On-board diagnostics ports are in every car made since 1996.

Vinli has promoted the device through developer meet-ups. It's also turned Uber rides into Wi-Fi hotspots at South by Southwest in Austin and the Consumer Electronics Show in Las Vegas.

But to increase Vinli's use and grow its brand, CEO Mark Haidar said he couldn't put the devices on store shelves and cross his fingers. To get Vinli's devices and apps into millions of cars, the startup is going to the places where drivers are.

Starting this fall, the Meineke car care centers will include Vinli in its rewards and loyalty program. It has not announced the price. Cox Automotive will distribute the devices to dealerships in its network, who can use Vinli to track cars on the lot and sell the connected car systems to drivers.

Dealerships, car care centers and other distribution channels will be able to set the cost of the device and subscription to use its features. The dealerships could create bundles that drivers can subscribe to, similar to satellite radio, Haidar said.

Vinli's <u>connected car system has 47 apps</u>, and about 100 more apps are underway. They range from Lock and Key, an app that can track a stolen car, to Home Connect, an app that can turn off a house's lights or adjust its thermostat based on the location of a car.

Vinli launched two years ago out of Dialexa, a local product development company co-founded by Haidar. The connected car startup was one of 100 ideas that Dialexa employees jotted down. But Haidar said it stood out for its potential to reach people across the world. And he said car technology had a lot of room for improvement.

"The car is very disconnected from your life, and it is the machine that takes you everywhere," he said.

Vinli has about 45 employees and is based in the Farmers Market neighborhood of downtown Dallas. Its hardware was designed in Dallas and is manufactured in China. Its connected car system is used by drivers in all 50 states and in Bahrain, Haidar said. He would not disclose the number of Vinli users, but said it's used by thousands of drivers.

From the beginning, Vinli has been focused on expanding the number of apps, so that drivers can customize their experience — much like they do with their smartphones, Haidar said. Vinli has had an open platform to encourage developers to design and submit new apps.

Last year, Vinli <u>raised \$7 million in funding</u> in a round led by Samsung. Vinli's investors also include automotive supplier Continental, Silicon Valley venture capital firm The Westly Group and San Francisco venture capital firm First Round Capital.

Haidar said Vinli's platform works regardless of whether in the future, cars are shared or drive themselves. He believes the tech startup has an edge over automakers: the ability to keep an aging car up-to-date by pushing out new apps to customers. And he said Vinli's platform has appeal for developers because the apps they create work in cars of any make or model.

Instead of seeing car manufacturers as competition, Haidar sees them as potential partners. "We hope we would win that business," he said. "We always see ourselves as a value add to the car, not replacing everything in the car."

Abbott taps the brakes on high-speed rail in Texas

BY PATRICK SVITEK The Texas Tribune

WACO

Gov. Greg Abbott on Thursday expressed caution about high-speed rail in Texas, warning that any investment in transportation must not be a "money-losing proposition."

It was one of several notable topics that came up during a wide-ranging Q-and-A with the Greater Waco Chamber of Commerce, where Abbott also vouched for the continuation of the Texas Enterprise Fund and provided a brief preview of the next legislative session.

"Because of the price of oil, we're dealing with a little bit tighter budget, and so we just need to be responsible budget-wise," Abbott said. "Even though we are at a tighter budget ... we still want to work on cutting the margins tax even more. We need to find ways to reduce property taxes, about which we've heard plenty of complaints."

Last week, Comptroller Glenn Hegar projected that lawmakers would have \$1 billon less to work with next session because of the faltering oil and gas industry. State leaders, including Lt. Gov. Dan Patrick and House Speaker Joe Straus, have also promised to look at providing tax relief despite the uncertain outlook.

The margins tax for businesses, meanwhile, was a target of lawmakers during the 2015 session, when they cut it by 25 percent.

Abbott had previously expressed hesitation about high-speed rail, a perennial flashpoint in Texas that sparks debate over how to pay for it and its impact on property rights. Abbott was again somewhat skeptical-sounding Thursday at the luncheon for the Chamber of Commerce, which supports high-speed rail.

"It is important to be able to invest in anything that works, but when you invest, you don't want to lose money," Abbott said, bringing up a high-speed rail project in California that ended up costing much more than originally projected. "You've got to proceed with caution."

Abbott instead pointed to the freight shuttle system recently unveiled at Texas A&M University, which would move containers on elevated highways using automated transporters. Abbott noted that the system does not rely on taxpayer dollars and would "not involve taking anyone's property."

"You have to look at certain issues so that it works for all the different pieces of all the different constituencies, but most importantly look at the bottom for the taxpayers in Texas, which is the thing that we have to be the greatest guardian of, " Abbott said.

Abbott also weighed in on the state's economic incentive programs, opposed by some conservatives as corporate welfare. Abbott touted how he led the charge to eliminate the Emerging Technology Fund last year — using half the leftover money to set up a university research initiative — but argued that Texas still needs the Texas Enterprise Fund, which the state uses to seal the deal with businesses interested in relocating to Texas.

"We do need it refunded," Abbott said, turning to state Sen. Brian Bird-well, R-Granbury, in the audience. "Senator, I'm asking for help. This is important to the people of Waco. Let's hear a big round of applause if we want the Enterprise Fund refunded the next legislative session!"

Asked what he would like to see the Legislature accomplish in 2017, Abbott cited not only tax relief but also progress on early education and higher education. He also said lawmakers should focus on the state's troubled foster care system, whose current state he called "completely unacceptable."

Grant us wisdom to accept the toll roads we have

THE EDITORIAL BOARD

It's been clear for years that many Texans adamantly oppose toll roads.

It's been equally clear that others, including a lot of people in the Dallas-Fort Worth area, are just focused on getting from Point A to Point B without being stuck in freeway backups, and they're willing to pay reasonable tolls to make that happen.

Now comes a group that's so determined to fight toll roads that they want the state to pay off the debt it has incurred in building those we have.

At a hearing Wednesday in Austin, the Senate Transportation Committee got an estimate of how much that would cost: about \$36.7 billion.

Like that's ever gonna happen.

The number is in a final report on the topic from the Texas Department of Transportation.

"The report includes a review of 53 toll roads and 28 financial tolling systems in the state, excluding international bridges," department Executive Director James Bass told the committee, according to the Texas Tribune.

That includes roads built by private companies under "comprehensive development agreements" authorized by the Legislature.

The private companies build the new roads in exchange for several decades of toll revenues, a much quicker way to get the transportation infrastructure in place than waiting for the state to be able to afford it.

"This toll tsunami is on autopilot and we must declare no more," Terri Hall, head of Texans for Toll-free Highways, told the committee.

In the 2015 legislative session, lawmakers sent a proposal to voters to dedicate up to \$2.5 billion a year in general sales tax proceeds to transportation, plus a portion of motor vehicle sales, use and rental taxes if that revenue ever exceeds a certain threshold.

Voters handily approved the measure in November. So, if revenue holds up (currently, sales tax revenue is declining) and none of that money is spent on sorely needed new road projects or maintenance, the toll road debt could be paid off in about a decade and a half.

We have to wonder whether this discussion isn't just a political exercise aimed at letting toll road opponents blow off steam and then accept reality.

There will always be more worthy (even needed) transportation projects than funding to make them happen.

It's not smart, even if it were possible, to freeze the clock, pay off the current toll road debt, and then get back to the serious business of meeting current needs.

So, let's accept the toll roads we have and spend our money on projects that keep us from needing new ones. S-T

Massive training exercise planned in November for North Texas

By Domingo Ramirez Jr.

ramirez@star-telegram.com

FORT WORTH

One of the biggest training exercises in Texas is returning to North Texas to test the skills of first responders.

The North Central Texas Council of Governments and dozens of other federal, state and local agencies have scheduled Big X 2016 for Nov. 11-13 at numerous locations in North Texas.

The event is a follow-up to the Urban Shield exercise held in 2013.

Officials said the three-day event will be a way for first responders to exercise tactical skills and response capabilities, and coordinate operations.

Area teams that will participate include special weapon and tactics (SWAT), urban search and rescue (USAR), emergency management, public health, hazardous material response (HazMat), explosive ordnance disposal (EOD), interoperable communications, community emergency response team (CERT), and wildland fire.

Officials will evaluate and identify areas for improvement, such as in communications, planning, training and equipment.

Here are some estimated numbers for the three-day event:

- 44 total scenarios
- 36 estimated venues throughout North Texas
- 21 SWAT teams
- 17 area emergency-management departments

- 15 CERT teams
- 12 USAR teams
- 11 EOD groups
- 10 HazMat teams
- 8 North Texas fire departments
- 3 area hospitals

Domingo Ramirez Jr.: 817-390-7763, @mingoramirezjr

Read more here: http://www.star-telegram.com/news/local/community/fortworth/article102591567.html#storylink=cpy

Next D-FW boomtown? Celina has the location, room and attitude to explode

By Steve Brown Follow @SteveBrownDMN stevebrown@dallasnews.com

Real Estate Editor

Published: 16 September 2016 07:33 AM Updated: 18 September 2016 10:20 AM

The town of Celina's little downtown is a flashback to the 1920s.

Historic buildings like the old Nelson railroad hotel and the First State Bank haven't changed much in the last 100 years.

But just over the hill toward Dallas, it's easy to spot earth movers plowing up thousands of acres of farmland to make way for new residential rooftops.

During the last year, developers have announced plans for a half dozen major new home communities in Celina. Even more are on the way.

"I'm amazed with what's going on in Celina," said Fred Balda, president of Hillwood Communities, which has three new residential neighborhoods in the works in Celina. "I'd buy more land if I could.

"Celina is in the right location, and the town leaders have the right attitude," said Balda, whose firm is one of the largest residential community builders in Texas. "And the growth is all being driven by the huge amount of job creation in the northern suburbs."

Celina is 40 miles north of downtown Dallas.

But the town, which straddles the Collin and Denton county line, is only 20 miles from where Toyota, JPMorgan Chase and Liberty Mutual Insurance are locating thousands of new jobs.

More than 20,000 new home building lots are in the pipeline for 2016 and 2017.

And builders have gotten permits to start more than 2,100 Celina houses just in the last year.

"In the next 10 years, we are going to grow the way Frisco has in the last decade," said Corbett Howard, executive director of the Celina Economic Development Corp. "This is the decade of Celina.

"Right now we have a population of about 11,000," he said. "In 2020, we expect it to be 35,000." Celina only had 1,800 people as recently as 2000.

About 10 percent of the city's land is currently built on.

"Celina has a 78-square-mile footprint," Howard said. "That's larger than Frisco and larger than Plano.

"We have so much room to grow."

And Celina, which is on the path of the extended Dallas North Tollway, is in the right place to take advantage of the Dallas-Fort Worth area's booming population and job market, housing analysts say.

"The homebuyers are coming up to Celina," said Ted Wilson of Dallas-based housing analyst Residential Strategies. "That market is just red hot, and I'm hearing from a lot of builders wanting a position up there."

The huge success of the 1070-acre Light Farms residential community on Celina's south side has gotten a lot of attention in the homebuilding industry.

Since opening last year, builders have sold almost 700 houses in the first phases of the 3,200-home community between Preston Road and the Dallas North Tollway route.

Houses in the project start at around \$250,000.

"For those people looking for affordable new housing, Celina certainly is an alternative," Wilson said. "Over the past year and a half, builders have moved further out looking for affordable land."

Howard said that a new home in Celina's communities can be almost \$100,000 less than a comparable house to the south in Frisco.

"Twenty months ago, Light Farms didn't have a single house," he said. "They are now one of the fastest-growing new home communities in the country."

Light Farms was one of the top two dozen residential projects in the country last year, according to Jake Wagner, Co CEO of project developer RPG.

"We have over 2,000 people currently living in Light Farms," Wagner said. "We make pretty conservative projections for our communities, and we have definitely outperformed them thus far.

"We sold 402 homes last year."

One of those buyers Ben Rogers, who moved his family from Far North Dallas to Light Farms at the end of last year.

"We fell in love with it," said Rogers, who's a sports talk show host and works near downtown Dallas. "It's small-town charm but right on the fringe — we are just a couple of minutes away from Frisco."

After selling their house in Prestonwood for a "ridiculous price," the Rogers family shopped new homes in Allen, McKinney, Southlake and Frisco. Rogers said he hadn't even heard of Celina before visiting Light Farms.

'This is the best thing we have ever done for our family," he said. "The amount of extra house you get and the community and safety is off the charts.

"Our home took almost a year to build," Rogers said. "In the time we bought our house and we closed, it had already appreciated \$95,000."

He said some of the longtime residents in the area fret about all the construction.

"Some people that have been here a long time don't want it to grow," Rogers said. "Some of those people are moving further north to Gunter."

Frisco, Prosper, Celina and Gunter were once all distinct little towns.

Celina got its start in the late 1870s and early 1880s when a pioneer — John T. Mulkey — settled in the area and named it after his old Tennessee hometown.

In 1902, when the St. Louis, San Francisco and Texas Railway (the Frisco) was built through the area, the town moved its buildings to the west to cozy up to the new rail line.

By 1950, there were just over 1,000 residents in Celina. For decades, the town survived as a farming community, along with many of its neighbors.

As Dallas' suburban sprawl moved up Preston Road, towns to the south all developed.

Now Celina is next in line for a boom.

Developer Tomlin Investments is building a 1,408-acre community called Green Meadows that's just west of the tollway. The new home community in east Denton County will bring 4,500 homes to Celina.

And Cambridge Cos. is building a 682-acre residential project that will have room for almost 2,000 homes called Mustang Lakes. Cambridge has a second Celina project — Cambridge Crossing — that will include another 1,600 houses.

Centurion American Development is building a 2,300-home subdivision on Celina's west side.

Hillwood Residential's three projects add up to almost 2,400 homes. Hillwood is partnering on one of the home communities with Wynne/Jackson on land once known as Glendenning Farm after a longtime local family.

"We will have 10 different builders on those three projects we are doing," Hillwood's Balda said. "We should start delivering houses next year.

"The market up there is so big that we think there is demand for all these new communities."

Texas high-speed rail project faces fight over eminent domain

By Gordon Dickson

gdickson@star-telegram.com

FERRIS

As far as David Risinger Sr. is concerned, just because a company calls itself a railroad doesn't make it one.

Especially, he said, when the company in question, Texas Central Railroad and Infrastructure Inc., didn't exist until 2012 — and to this day owns no depots, locomotives, tracks or ties.

That's why when Risinger, who owns a 220-acre farm near Ferris — about 25 miles south of downtown Dallas — was contacted by a land consultant representing the high-speed rail company who was seeking permission to enter his property for a survey, he refused.

Texas Central Railroad and Infrastructure, which is trying to buy up land for a proposed high-speed rail line between Dallas and Houston, then filed a lawsuit alleging that Risinger, 81, had no right to stand in the way of the project.

ADVERTISING

That lawsuit and more than 30 others filed in mostly rural counties up and down the corridor are the latest in a series of legal moves that have raised eyebrows along the proposed Texas Central Railway route.

"They said I'm costing them millions of dollars and the project was so big that it just could not be stopped," said Risinger, whose family has raised cattle and grown cotton, corn and other crops on their Ellis County property since 1892. "I want to know who gives a private company the right to come and take my property — for their profit."

The courthouse drama is only part of the activity.

Texas Central also is gobbling up purchase options on land along the route, offering property owners upfront payments equal to a percentage of the purchase price in exchange for their cooperation. The options give the company until December 2019 to decide whether to buy the land outright and pay the owners the balance.

A handful of property owners have accepted the offers, officials on both sides of the issue say, although the precise number cannot be determined by public records.

The land rush is reminiscent of the early days of a big oil and gas play, with property owners receiving mineral rights bonuses whether or not the explorer actually drills a well on or near their land.

Except this time, the payoff isn't black gold bubbling out of the soil — but instead a \$12 billion to \$18 billion, Japanese-style bullet train.

The state legislature has protected certain industries that were for the common good, and we're a railroad so we are among them.

Tim Keith, Texas Central Partners chief executive

Eminent domain

In its quest to accumulate land, the company cites a state law dating to 1876 that allows a railroad to take private land in Texas for the public good, even if the railroad itself is a for-profit, private company. Such laws have been used for decades by electricity providers, river authorities and oil and gas pipeline concerns to take property through eminent domain.

But Risinger and about three dozen other property owners situated between Dallas and Houston who have been slapped with similar lawsuits argue that the law was never intended for a bullet train.

The lawsuits are just the latest twist in the effort to build what could be the nation's first truly high-speed rail line. Using technology from Central Japan Railway Co., trains capable of traveling 205 mph would leave stations in Dallas and Houston about every half hour.

At that speed, it would be possible to travel between Texas' two largest metro areas in about 90 minutes, including one intermediate stop near the unincorporated Grimes County town of Roans Prairie, east of Bryan/College Station and west of Huntsville.

Without question this project is unprecedented. I think there are many questions about whether high-speed rail constitutes public domain, and whether they are acting in the public good.

Luke Ellis, Austin eminent domain lawyer

Texas intrigue

The bullet train project has become a twisted tale of Texas intrigue.

People on both sides agree that the issue of whether high-speed rail is a legitimate use of eminent domain will likely be a flash point during the next legislative session, which begins in January.

And with the company's self-imposed deadline of 2017 to begin construction on the rail line looming, both supporters and opponents of the project are unsure of how the whole thing might play out.

Peter LeCody, president of Dallas-based Texas Rail advocates, said a recent decision by a federal Surface Transportation Board to not take jurisdiction of the project and instead let the issue of eminent domain be decided within Texas makes the project "a coin flip."

"By making this an intrastate railroad, Texas Central Railway may be dealing with the future political whims of the state Legislature," said LeCody, a longtime supporter of passenger rail expansion in the area.

Local officials in several counties are joining forces to defeat the project. Grimes County commissioners last month approved a new regulation requiring anyone wishing to build a high-speed rail line across a county road to first provide proof that they have eminent domain authority under state law.

The requirement is similar to rules applied to other entities wishing to cross county roads, including utility companies and even farms and ranches, County Judge Ben Leman said.

The proposed high-speed rail line from Dallas to Houston could cost \$12 billion to \$18 billion, according to estimates in federal records.

No delays

Despite the opposition, company officials say they're on target to begin running the futuristic trains in 2021.

Tim Keith, chief executive of Texas Central Partners, the parent company developing the rail line — and which includes Texas Central Railroad and Infrastructure Inc. — said he welcomes a debate over eminent domain in the upcoming legislative session.

Even though many state leaders have been at the forefront of calls to tighten up state laws to further protect private property from outsiders, Keith believes those officials will remain receptive to a project that can be built with private dollars rather than taxes.

"The state Legislature has protected certain industries that were for the common good, and we're a railroad so we are among them, along with telecommunications, power lines and public agencies such as those that build roads," Keith said. "I think the leadership of the state will allow business to flourish. I also think they're going to increase protections for Texans in determining how and when eminent domain is used."

Land play

Keith declined to disclose precisely how much land the company had either purchased or optioned along the line. He said he hoped that most property owners would embrace the project rather than force the company to take eminent domain action.

Two sources who have followed the land play said that so far only a small number of land owners have accepted the option contracts. They estimate that perhaps 20 to 50 property owners have been offered payments of several thousand dollars each.

However much land has been optioned, many owners who don't want to sell their property say they have been threatened by the company. Texas Central Railroad and Infrastructure and its consultants are quick to boast about their eminent domain authority, said Austin attorney Luke Ellis, who specializes in eminent domain law and represents two land owners who have been contacted by the company.

"Without question this project is unprecedented," Ellis said. "I think there are many questions about whether high-speed rail constitutes public domain, and whether they are acting in the public good.

"They are telling the world they are a railroad company, yet they have no equipment and no operations," he added. "That's no different than you and I deciding we want to start a railway company, going to the secretary of state and for \$325 filing our LLC and sending letters to private property owners saying we need your land."

No foreign funds

Company officials also declined to say where the money for the land options is coming from, except to say it isn't coming from Japan Bank for International Cooperation, an arm of the Japanese government that promotes the export of Japanese goods and services.

Japan Bank for International Cooperation is conducting an investment-grade ridership and revenue study for the project, a Texas Central Partners official said. That study indicates the bank will eventually be interested in investing in the project, but company officials declined to elaborate on their relationship with the foreign entity.

The project would use Shinkansen trains like those that currently operate between Toyko, Nagoya and Kyoto. Central Japan Railway Co., also known as JR Central, would provide the rolling stock technology.

Closer to home, at least three Texans have signed on as investors in the project, including Fort Worth investment manager John Kleinheinz, Dallas developer Jack Matthews and Houston entrepreneur Drayton McLane Jr. So far, their combined contributions amount to \$75 million, company officials said.

No federal law

Opponents of the project celebrated in July, when the Surface Transportation Board, an independent federal agency that resolves railroad disputes and oversees mergers, determined that the proposed Texas Central Railway line was not part of the national railway system and therefore did not fall under the jurisdiction of the federal government.

The ruling means that the issue of whether Texas Central Railroad and Infrastructure has power to use eminent domain to take land will be decided in-state.

That could be an uphill battle, opponents said.

"We are preparing for a huge fight in the Legislature. We think it's going to be a major issue," said Kyle Workman, president of Texans Against High-Speed Rail, a Jewett-based group of landowners, businesses and elected leaders along the proposed route.

Workman predicted that lawmakers would be quick to come to the aid of landowners who don't want to be part of the rail project.

"They've gone to all the landowners and threatened them with eminent domain, and made them an offer of an option contract for three-and-a-half years," he said. "During that time, those people can't sell their property. They can't change the use of their property."

Texas Central Partners officials say they're confident their message of providing a worthwhile transportation benefit for Texans will resonate during the legislative session. The company in July hired former Texas Transportation Commission member Jeff Moseley of Houston, who also is a former Denton County judge, to help communicate information about the project to elected officials.

Texas' future

Closer to Fort Worth, the debate over the Texas Central Railway route has created uncertainty about whether other rail lines could be built, including a proposed bullet train from downtown Dallas to Arlington and Fort Worth.

Bill Meadows of Fort Worth, chairman of a Texas Department of Transportation committee exploring highspeed rail development in the Metroplex, said that if the Dallas-Houston route becomes delayed by eminent domain concerns, the Dallas-Fort Worth route might emerge as a more palatable candidate for the region's first bullet train.

Several alternatives are being explored, including one in which bullet trains would follow the Trinity Railway Express commuter train route from Dallas to CentrePort Station near Dallas/Fort Worth Airport, then turn south along some seldom-used freight tracks running parallel to Texas 360 to Arlington's entertainment district before following Interstate 30 into downtown Fort Worth. About 90 percent of such a project could be built on right-of-way that is already owned by public agencies supporting the high-speed rail concept, making it potentially more palatable to Texans who don't approve of the use of eminent domain, Meadows said.

"Many people believe that Texas' ability to develop high-speed rail will have to be demonstrated and proven, so it needs to be somewhere, and some proposers might consider this shorter, 30-mile section [in Dallas-Fort Worth]," Meadows said.

This report includes information from the Star-Telegram archives.

Gordon Dickson: 817-390-7796, @gdickson

Read more here: http://www.star-telegram.com/news/traffic/yourcommute/article102316272.html#storylink=cpy

North Texas needs both new DART lines downtown and in northern suburbs

By Todd Meier, Harry LaRosiliere and Paul Voelker

Contributor

Published: 22 September 2016 04:46 PM Updated: 22 September 2016 04:46 PM

The original vision for a regional transportation system, when the Dallas Area Rapid Transit was first conceived, was a collaborative plan that would benefit 13 area cities and the entire North Texas region.

The Cotton Belt line, connecting North Dallas and some northern suburbs to DFW International Airport, fits that vision and is absolutely critical to DART's plan and to overall North Texas connectivity. In fact, that need is even more imperative today than it was when DART began. Developed in tandem with the D2 light rail line through downtown Dallas, these projects will contribute significantly to a truly regional transit system that serves us all better.

Building them both, sooner rather than later, is a win-win. And it's a must.

With nearly 7 million residents today, and a population that will double in the coming decades, North Texans cannot afford to think solely about their own neighborhoods, or only about their own cities, in future planning. Infrastructure costs are too great, and the burdens of traffic congestion too broadly dispersed, to take a narrow view.

We need to think big picture in developing transit solutions that serve the greater good.

This is not a question of either/or; there is an opportunity here for both. That's why we stand together in affirming that DART should include both the Cotton Belt and D2 lines in its 20-year financial plan. Including both projects is the best solution, right now, for all parties involved - especially our citizens.

Several other points are clear in helping us unanimously reach that conclusion.

1. DART officials currently believe they can achieve near-term development of both the Cotton Belt and D2 lines.

2. Now is the time to get DART's 20-year financial plan completed. So long as DART remains confident that both lines can be built roughly in tandem, we should still aim to do both. Remember that the 20-year plan is a process, not a one-time event. There

will be ample opportunity for adjustments along the way, including a year from now, when the plan gets updated with the benefit of new information.

3. The Cotton Belt has long been a part of DART's plan, with some member cities such as Addison waiting decades for rail access. Planning to fund its development by 2022 merely puts it back on track, closer to the original intent before tough economic conditions arose. The Cotton Belt has already been delayed three times. So this is not truly an "acceleration" of the Cotton Belt, as some have characterized it, but rather an opportunity to keep promises.

4. The full-corridor passenger rail line from the airport to Addison, Richardson and Plano is the only option fully supported by our cities. A partial line that fails to connect the airport to the heavily traveled Red Line simply will not suffice to serve the needs of the region.

We understand and fully support a second downtown light rail alignment to address a bottleneck in the system. It's all about supporting our region and taking a broader perspective on the community's needs.

The bottom line is that it's critical to make this vital, system-wide connectivity happen sooner rather than later. We have to take a more holistic view of how we move people around our region. Both the Cotton Belt and D2 significantly help to build a stronger, multi-modal transit network.

Knowing that timing in life is everything, it's also vital that we recognize our unique window of opportunity right now to advance visionary solutions.

It's not just about moving people to and from the airport. It's about building a system that keeps our North Texas economy strong and gets people to jobs.

It's about getting UT Dallas' growing population of 26,000 students, who are already heavy public transit users, plus staff and researchers, to and from campus, as well as the nearby Northside mixed-use development. It's all about one, connected North Texas with people moving all the way from Fort Worth via the TexRail segment of the Cotton Belt, east to Plano via the DART segment of the Cotton Belt.

Addison, Richardson and Plano stand united in our message to DART that our communities want the board to put the long-delayed Cotton Belt Line from DFW Airport to Plano back on schedule in their new 20-year financial plan.

Todd Meier is the mayor of Addison. Email: tmeier@addisontx.gov Harry LaRosiliere is the mayor of Plano. Twitter: @PlanoMayorHarry Paul Voelker is the mayor of Richardson. Email: Paul.Voelker@cor.gov

Guidelines on self-driving cars received well at G-7

BY YURI KAGEYAMA The Associated Press

ТОКҮО

U.S. Transportation Secretary Anthony Foxx said Sunday that his counterparts in the Group of Seven nations welcomed U.S. guidelines on regulating self-driving cars and have agreed to work together on creating such standards to maintain safety.

"There was actually a very enthusiastic reception to the policy," he said. "We did a good job of inventorying what each country is doing and laying out areas that we want to explore further."

Such issues include cybersecurity, ethics and privacy, and wireless spectrum questions, he said, while noting that reaching a resolution might take years, meaning the technology would be moving faster. Foxx called the U.S. guidelines released earlier this month the most comprehensive on autonomous vehicles, coming out ahead of the rest of the world.

Foxx and other transportation officials from the G-7 met over the weekend in the Japanese resort town of Karuizawa. Speaking by telephone with The Associated Press, Foxx stressed that road tests on autonomous vehicles must continue to encourage innovation.

U.S. electric car maker Tesla's Model S that was using the semiautonomous mode crashed in May. The driver died after crashing into a tractor-trailer.

Tesla is introducing improvements to its Autopilot system to make it safer.

"One of the things I think that autonomous vehicles suffer from is that they get compared to perfection, and not to the 94 percent of car crashes that are attributable to human factors. We have to make the right comparisons," Foxx said, while declining comment on the ongoing investigation on Tesla. "These vehicles will not be absolutely perfect in terms of having no accidents, but by comparison they can be markedly better." Many automakers besides Tesla are testing or have rolled out automated vehicles, including Ford Motor Co., based in Dearborn, Mich., and Nissan Motor Co. and Toyota Motor Corp. of Japan.

The new U.S. guidelines are meant to bring order to the technology's development. Proponents say such technology can make cars safer because machines can react faster and they are less prone to human error. But even experts remain cautious.

Among the recent forays into self-driving technology are the partnership between Chinese-owned Volvo Cars and the Swedish-based automotive safety group Autoliv Inc., as well as Volvo teaming up with U.S. ride-hailing company Uber.

Ford has announced a \$75 million investment in Velodyne Inc., which makes laser sensors. BMW Group, Intel Corp. and Mobileye have joined together to develop and sell autonomous-driving technology.

If Arlington ballpark vote fails, what else could tax funds buy?

By Gordon Dickson

gdickson@star-telegram.com

ARLINGTON

One argument against using taxpayer money to help fund a new \$1 billion ballpark for the Texas Rangers is that Arlington could instead spend the money on other needs such as public transportation.

But city officials say they have no plans to commit tax money to transit anytime soon, regardless of whether voters approve the ballpark referendum Nov. 8.

The main source of funding for the proposed retractable-roof stadium would be a half-cent sales tax now dedicated to paying off AT&T Stadium bonds. It's a pot of money that neighboring cities often use for transportation, police and fire services, or economic development.

We just don't think our city is going to have buses all over the city, and rails laid on the streets. We have other options now.

Arlington Mayor Jeff Williams

So what else could Arlington do with its tax revenue? ADVERTISING

Transit is often mentioned at the top of the list. The city is widely known as the largest municipality in the United States without a comprehensive bus or passenger rail system. Its larger neighbors, Fort Worth and Dallas, are courting Arlington to join their respective transit authorities and convert the region's fragmented mass-transit systems into something on a grander scale.

But in an interview with the *Star-Telegram*, Arlington Mayor Jeff Williams made it clear that city leaders aren't willing to try a fourth time to get voters to pass a sales tax for mass transit. The last such referendum was defeated at the polls in 2002.

Instead, a newly appointed committee of 30 residents will spend the next year studying ways to improve mobility in the city without raising taxes, he said. Inexpensive ideas include entering into partnerships with private companies such as Uber to provide ride-hailing, and using volunteers to expand mobility for seniors.

"I hope they come up with cost-effective measures that we don't have to do a referendum on," Williams said. "With the use of the private sector and emerging technologies, it should be a lot cheaper than laying a light rail down. It's interesting that the transportation world is changing now, more than in quite some time. We just don't think our city is going to have buses all over the city and rails laid on the streets. We have other options now."

\$14 million The estimated amount a quarter-cent of sales tax can generate annually in Arlington.

If transit is off the table, there are other options for the sales tax revenue, which will become available once AT&T Stadium is paid off. The city estimates that the debt could be paid off by 2021, about 13 years early.

Arlington's sales tax rate is 8 percent. But if the ballpark referendum fails, once the AT&T Stadium debt is paid off, the rate could drop to 7.5 percent, which would make it among the lowest in the state.

With a 7.5 percent sales tax, a shopper who bought \$100 worth of taxable goods would pay \$107.50 including tax. In a city with the state's maximum sales tax rate of 8.25 percent (like Fort Worth), that same purchase costs \$108.25.

Of the current 8 percent sales tax in Arlington, 6.25 cents goes to the state and 1 cent goes to general city government. Another half-cent goes to AT&T Stadium, and a quarter-cent was approved by voters to improve streets.

If the ballpark referendum fails, and once AT&T Stadium is paid off, Arlington would have threefourths of a cent of sales tax capacity remaining to theoretically spend on other needs. If the referendum is approved, the city would have a quarter-cent available — which would generate about \$14 million annually.

Other taxes that are part of the ballpark proposal, for the most part, can't be applied elsewhere if the referendum fails, city officials have said. Taxes on stadium parking and tickets, for example, are essentially user fees that would be paid by fans.

The city's hotel occupancy tax, paid by hotel guests, would also go toward the ballpark if voters approve. If the stadium plan is rejected, the hotel tax theoretically could be available for use, most likely on other expenditures promoting tourism and city visitation.

A proposed car rental tax also could be used for other city tourism needs.

1. Do nothing

Some Arlington voters might prefer the "do nothing" option — in other words, let the half-cent sales tax expire when AT&T is paid off and don't raise taxes for any reason. This is preferred by some but not necessarily all members of groups such as the Save Our Stadium campaign and the Citizens for a Better Arlington political action committee.

"There is an inherent desire to spend the money on some good idea," said Arlington attorney Warren Norred, spokesman for Citizens for a Better Arlington. "It will either be beating back the [Fort Worth Transportation Authority] or a crime tax or an economic development tax. That money would be doing something, even if no central government collected it and deferred it to something else. This money doesn't sit under beds. It's out there creating jobs. Local governments struggle to recognize that because they can't control it and take credit for it."

2. Crime control

Crime is a concern for many residents, and the need for more police officers is often a subject in City Council races. However, in 2007 voters rejected a proposal to raise the sales tax by an eighth-cent for crime control.

That measure would have raised about \$6 million a year for police, firefighters and code enforcement officers.

The Arlington Police Association has said the city's police force, which has about 640 officers, could use 200 to 250 more.

3. Economic development

Cities have some discretion to use sales tax dollars to boost retail or commercial development that adds jobs, with voter approval.

For example, Arlington is being considered as a station site for a proposed high-speed rail line that would connect downtown Fort Worth and Dallas. And Williams happens to serve on the commission appointed by the Texas Department of Transportation to study the bullet train concept.

The project could be years away — if it's ever built — but if Arlington needed money for a highspeed rail station (and surrounding transit-oriented development) the city could possibly put together a proposal to use sales tax revenue in the name of economic development.

4. Senior needs/parks and rec

Arlington operates a senior recreation center on New York Avenue. The city also offers activities for residents of all ages at the Eunice Activity Center and Cliff Nelson, Dottie Lynn, Hugh Smith and Elzie Odom recreation centers.

But the city's services aren't keeping up with its growth — especially its older population.

Between 1990 and 2010, the city's population of residents age 55 to 64 grew a whopping 142 percent, to 34,784, up from 14,383, according to census figures. During that same time, the 65-and-over population grew 129 percent, to 29,752, up from 13,012.

Also, Arlington's green areas fell in a national ranking to 58th — compared with 47th last year — according to the Public Land Park Score Index. The annual ranking said the city had good-size parks but lost points for a lack of basketball hoops, playgrounds and other amenities.

But bond funds typically can take care of many of these municipal needs.

In 2014, Arlington voters approved a \$65 million bond package to improve parks. The city aims to possibly add two recreation centers and possibly a new senior center.

5. Libraries

The city is investing \$22 million in library improvements, but not through sales taxes. Instead, the city is issuing certificates of obligation that don't require voter approval and are repaid with property taxes. Also, the Arlington Public Library Foundation aims to raise about \$8 million from the community — including more than \$4 million already donated by the Arlington Tomorrow Fund — to cover some of the costs.

THIS REPORT INCLUDES MATERIAL FROM THE STAR-TELEGRAM ARCHIVES.

Gordon Dickson: 817-390-7796, @gdickson

Read more here: http://www.star-telegram.com/news/traffic/yourcommute/article104127931.html#storylink=cpy

Dallas leaders want DART subway before suburban service

Julieta Chiquillo, The Dallas Morning News

Dallas city leaders are ramping up the pressure on Dallas Area Rapid Transit to focus on a second light

The city's transportation committee will forward a resolution to the City Council next month that urges DART to prioritize the construction of a subway downtown and the acceleration of improvements to bus service. Although it touches a part of Dallas, the Cotton Belt rail corridor — which would connect DFW International Airport to Plano — was left out of the resolution.

Sandy Greyson, who pushed for the resolution, said most of her fellow council members will support it.

"We are not going to get the benefit out of this line," Greyson said.

The proposed recommendation comes a month before DART votes on a financial plan that sets the agency's priorities for the next 20 years.

That plan requires the support of two-thirds of the DART board to pass. Dallas appoints seven of the agency's 15 board members and shares an eighth board member with Cockrell Hill.

DART officials **said this month** that the agency can simultaneously tackle the Cotton Belt and a subway version of the downtown rail line — known as D2 — if federal authorities kick in \$650 million in subsidies for the latter. But if that funding doesn't come through, DART says, the subway will have to be deferred.

One Dallas city leader called DART's assertion that it can work on both projects at once "not credible." Council member Philip Kingston said Monday that a financial adviser he consulted off the record told him that the agency's financial plan cannot be supported.

"DART's bond rating is primarily a function of its available cash, and ... the proposal to deploy all the available cash in two major projects at the same time will significantly increase the cost of borrowing," Kingston told fellow council members. "I believe that then that will be brought back to us as a reason why the two priorities can't be completed at the same time."

Kingston said he has contacted credit rating agencies to verify the information in time for the next discussion with the full City Council. He noted that he was also troubled by the fact that both DART and the city of Dallas use the same financial adviser.

DART spokesman Morgan Lyons said he can't comment on "anonymous advice."

"We are confident we have the financial capacity to do both the modified D2 project [the subway] and the Cotton Belt," he said.

DART officials expect to complete the projects in the next six years. Both would cost more than \$1 billion each.

The agency is facing pressure not just from Dallas but also Addison, a founding DART member that has been waiting for rail access after paying more than \$244 million into the system since 1983. The Cotton Belt would help fulfill DART's promise to the suburb.

Lee Kleinman, chairman of the Dallas City Council's transportation committee, voted against the group's resolution setting transit priorities because it excludes the Cotton Belt. In **his view**, the passenger rail line would also benefit Dallas by giving its northern residents easy access to the airport and loosening traffic along east-west thoroughfares, among other things.

Kleinman said he also wants the downtown subway line. But he warned that the council may jeopardize that project if it pits itself against the suburbs over the Cotton Belt.

"That's what's an unfortunate misunderstanding," Kleinman said. "People don't understand that to get what we want, which is D2 to be a subway, we have to show regional cooperation with our member cities."

But some members like Greyson fear that debt tied to the Cotton Belt will endanger grant funding for the downtown subway.

Dallas council members said they want DART to improve and expand bus service. Some have proposed that DART develop a policy guaranteeing certain levels of service to its customers, such as a maximum distance of 3 miles between rail stations.

A streetcar link through the central business district and an extension to Knox Street in Uptown are also on the city's priority list.

The City Council's transportation committee voted 3-2 to forward the proposed resolution on transit priorities to the full council. Greyson, Monica Alonzo and Adam Medrano supported it, while Kleinman and Casey Thomas opposed.

Meanwhile, DART will vote on its 2017 budget Tuesday. A decision on its 20-year plan is scheduled for Oct. 25.

Study: 9 in 10 breathe bad air

Report says 3 million deaths a year linked to outdoor pollution

HONG KONG — The World Health Organization said on Tuesday that 92 percent of people breathe what it classifies as unhealthy air, in another sign that atmospheric pollution is a significant threat to global public health.

A new report, the WHO's most comprehensive analysis of outdoor air quality worldwide, also said that about 3 million deaths a year — mostly from cardiovascular, pulmonary and other noncommunicable diseases — were linked to outdoor air pollution. Nearly two-thirds of those deaths are in Southeast Asia and the Western Pacific region, compared with 333,000 in Europe and the Americas, the report said.

"When you look out through the windows in your house or apartment, you don't see the tiny little particles that are suspended in the air, so the usual perception is that the air is clean," Rajasekhar Balasubramanian, an air quality expert at the National University of Singapore who was not involved in the study, said in a telephone interview on Tuesday.

"But the WHO report is a clear indication that even in the absence of air pollution episodes, the concentrations of particles suspended in the air do exceed what's considered to be acceptable from a health viewpoint," he said.

'Wrong direction'

In previous studies, the WHO estimated that more than 8 in 10 people in urban areas that monitored air pollution were breathing unhealthy air and that about 7 million deaths a year were linked to indoor and outdoor pollution.

The new study reduced the second estimate to 6.5 million deaths. But María Neira, director of the WHO's Department of Public Health and Environment, said in a telephone interview that "the trends are still going in the wrong direction."

"Somebody has to pay for those health systems to sustain the treatment and the care for those chronic patients, and this is something that countries need to balance when they make decisions about the sources of energy they are selecting or the choices they make in terms of public transport," Neira said. "These economic costs of health have to be part of the equation."

Energy use

The study said that major drivers of global air pollution included inefficient energy use and transportation but that nonhuman factors, such as dust storms, also played a role.

Balasubramanian said it was an open question whether countries in Southeast Asia, a region that has densely packed cities and struggles to combat cross-border pollution, would choose to improve urban air quality by switching to cleaner fuels in their power plants, as Western European countries did several decades ago.

Prolonging the decisions will probably increase the health risk from air pollution, he said, because the region's population is rising and demanding more energy.

Mike Ives,

The New York Times

DART Approves 2017 budget with money for downtown and suburban rail

Julieta Chiquillo, The Dallas Morning News

The Dallas Area Rapid Transit board on Tuesday approved a \$976 million budget for 2017 that includes funding for two projects that have led to **a clash between Dallas and its neighbors**.

DART allotted \$3.5 million to a proposed second rail line in downtown Dallas, known as D2, and \$25 million to the Cotton Belt rail corridor that would connect DFW International Airport to Plano. But agency officials said DART won't spend any of that preliminary funding until the board approves a 20-year financial plan on Oct. 25 that defines the scope of the projects and funding priorities.

That plan was also supposed to go to a vote Tuesday. But Dallas city leaders asked DART to defer a decision until next month. Members of the Dallas City Council are pushing for D2 to be built as a subway — an option twice as costly as a street-level version — and worry that debt tied to the Cotton Belt will threaten federal grants for the downtown rail.

Meanwhile, Addison and Richardson officials said they have been waiting three decades for the Cotton Belt, whose opening had been pushed back to 2035. Now DART is aiming to debut the line by 2022.

"We're playing catch-up already," Richardson Mayor Paul Voelker told the DART board. Dozens of Cotton Belt supporters, including the Addison City Council, showed up at the board meeting Tuesday in yellow shirts that said "Connect North Texas."

DART officials have said they can afford to do both projects at the same time if federal authorities disburse \$650 million in grants for D2. Both the subway and the Cotton Belt would cost more than \$1 billion each.

The agency's board will review five financial scenarios involving the projects at a public meeting Oct. 4.

The 2017 budget approved Tuesday also includes \$25 million for property and engineering work to **lengthen Red and Blue Line stations** so they can accommodate three cars per train.

Deck park isn't wanted by all Council member prefers funds to fix district

ROBERT WILONSKY rwilonsky@dallasnews.com

I spent more than an hour at Dallas City Hall on Monday afternoon trying to fact-check something a City Council member said during a committee meeting earlier in the day, just in case you thought this was a glamorous gig. Finally, late in the day, I found Carolyn King Arnold outside her office, about to head out and with little time to chat.

"So," I said during the few moments she could spare, "were you calling that proposed deck park by the Dallas Zoo a 'wreck park'?"

Arnold, who used to teach at Yvonne A. Ewell Townview Magnet Center, shot me that disappointed, despairing look that high school teachers give students who'll just never, ever get it.

"Yes," she said. "As in, wreck a whole neighborhood."

In the last few months, Arnold has called the could-be park stretching along Interstate 35 from Marsalis Avenue to Ewing Avenue everything from "lipstick on a pig" to a slap in the face to her constituents to a "dictatorial decision" made by council members who live in North Dallas.

This is despite the fact that Oak Cliff council member Scott Griggs, whose district would also include the park, has been working on securing the amenity atop the so-called Southern Gateway for some 18 months.

And now, "the wreck park."

Arnold is name-calling a much-needed, much-wanted amenity that could heal a wound that has been gaping ever since R.L. Thornton cut the ribbon opening that stretch of 35 in 1962. The mind reels.

First, this caveat: We're talking about a thing that might happen one day. Because right now, Dallas is about \$78 million short.

We're letting the city rot, failing to budget for critical needs (unless they're cops and firefighters), borrowing money to fix things we couldn't afford to fix the first time, and just waiting for the day when we have to borrow many millions to fill the nearly broke police and fire pension system.

Which is to say nothing of the waiting-in-the-wings police pay lawsuits that, if we were to lose even one, would likely bankrupt the city.

But if that money ever does surface, a deck park next to the Dallas Zoo should be a top priority. Look what Klyde Warren Park did. It more than just merged Uptown and downtown. It brought the city together.

And ever since, there has been talk of sinking (or even moving) and then deck-parking Interstate 30 near the Cedars or Fair Park. Council member Adam McGough would love one over LBJ

Freeway at Skillman Street. And if we're wish-listing here, one over LBJ and Marsh Lane would be nice, too.

"Find anyone in Dallas who doesn't want a deck park," said Griggs.

Well ...

I asked Arnold on Monday why she's so opposed to it. Again, that look. "Three reasons," she said. "One, two and three — gentrification."

She has said she would rather the city spend its money on fixing the cracked, decaying infrastructure in her district. Well, yes. Of course. The whole city's about to fall into a pothole.

Arnold also maintains that her constituents don't want it. But her predecessor Dwaine Caraway said it's about time.

"The cry is, 'Hey, y'all, we're over here, we exist,' " Caraway said Monday. "A deck park is one of the best things we can have. To say no to quality retail, jobs and opportunity is not what the southern part of the city deserves.

"To say it's infringing on my community and that constituents don't want it — *which* constituents? The little animals in the zoo?"

But Arnold's opposition has been unwavering.

This go-round, she was particularly incensed by a new set of renderings unveiled Monday that came out of community meetings. She wanted to know who'd done them, who paid for them. She sounded like a prosecutor trying to make a conspiracy theory stick.

Willis Winters, head of the Park and Recreation Department, said they were done by Jim Burnett, the landscape architect who designed Klyde Warren Park, and paid for by Cienda Partners, the locally based real estate investment firm that owns the old Oak Farms Dairy site near the Trinity River and other big chunks of Oak Cliff.

The Texas Department of Transportation told Dallas months ago that it needed some preliminary drawings by Sept. 30 so it could show would-be contractors where a park might go when they start highway reconstruction next year.

The city didn't have the money to pay for them. Cienda did.

Arnold's not giving up. She said Monday that there's going to be a news conference — "so we can continue to educate the community on what's going on with the wreck park on I-35."

Caraway, who's eligible to run for his old seat next year, is not about to let this one go.

"We can either let the neighborhood flourish or let the neighborhood flush," he said about his former council district. "I am for flourishing."

Twitter: @RobertWilonsky

House takes up bill that would fund Trinity project

Democrats are threatening to delay a measure that would keep the government working.

BY MARIA RECIO Star-Telegram Washington Bureau

WASHINGTON

The House hurriedly took up a \$5 billion water projects bill on Tuesday, a bill that includes \$526 million for a major Fort Worth project, because Democrats were threatening to hold up a must-pass bill that would prevent the government from shutting down this weekend.

The water projects bill, the Water Resources Development Act, was approved by the House Transportation and Infrastructure Committee in May.

Many House Democrats are unhappy that a short-term government funding bill does not include money to resolve the Flint, Mich., drinking water crisis.

The Senate-passed version does, meaning, say GOP leaders, that it will be taken care of in conference.

"The sooner we get the [water resources] bill through in the House, the sooner we can begin conference," House Majority Leader Kevin McCarthy, R-Calif., told reporters Monday.

Meanwhile, Fort Worth's Trinity River Vision project — a flood control/economic development program included in the water resources act — also drew sniping Monday.

Rep. Pete DeFazio, D-Ore., unhappy that the GOP removed a provision that freed up a harbor maintenance trust fund, asked for an amendment that would cut the Army Corps of Engineers funding for the Fort Worth Trinity River Vision project because it includes recreation facilities.

Rep. Marc Veasey, D-Fort Worth, defended the project Monday before the House Rules Committee, which decides which amendments will go to the House for a vote. The panel was to complete the list of amendments Tuesday afternoon with House consideration of the bill and amendments expected later this week.

"It's a very critical piece of infrastructure that will provide needed flood protection and economic stimulus to that particular region of Fort Worth," Veasey said. He said he agreed with DeFazio that the corps' funds should not go "to fund soccer fields, baseball fields, basketball courts or splash parks."

"The federal government will not be footing the bill for any of those items," Veasey said. The city of Fort Worth would pay for parks and recreation in that area, he said.

Rep. Kay Granger, R-Fort Worth, has been a proponent of the project since it was first announced over a decade ago. In a statement on the House floor Tuesday, she urged the House to approve the water bill.

"As a former mayor, I can personally attest to how vital investing in and maintaining our water infrastructure and flood control is. Over the past year we have seen devastating floods throughout the country," she said.

"Fort Worth needs help to bring our river area up to standards to prevent flooding and prepare for development. By law, the Corps of Engineers cannot pay for amenities like basketball or soccer fields or water parks, and so, therefore of course they have never been asked to. It is against the law for them to pay for it. I repeat: It is against the law."

The city of Fort worth "in cooperation with the water district and the developers will pay" for the amenities, she said.

The so-called continuing resolution will keep the government operating from Oct. 1 through Dec. 9.

Maria Recio: 202-383-6103, @maria_e_recio

"THE FEDERAL GOVERNMENT WILL NOT BE FOOTING THE BILL FOR ANY OF THOSE ITEMS. Rep. Marc Veasey, D-Fort Worth

TxDOT to open 9-mile stretch of TEXpress Lanes Saturday

Starting Saturday, drivers in the HOV/express lanes of Interstate 635 between Greenville Avenue and Interstate 30 will pay for the privilege to use the so-called TEXpress lanes.

The Texas Department of Transportation will start tolling the 9.3-mile stretch beginning at 8 a.m.

The TEXpress lanes operate daily around the clock with one lane in each direction, four entrance ramps and four exit ramps.

The stretch is unique in that it will be free of charge for HOV and motorcycle drivers with valid toll tags who register their HOV status through the Drive On TEXpress website or app.

TxDOT anticipates that the lanes will carry nearly 18,000 vehicles daily, almost double what they carried as HOV lanes.

Construction of the \$6.7 million TEXpress lanes project began last year. - DMN

DART proposal for shorter suburban rail would stop at Addison

Written by

Julieta Chiquillo, The Dallas Morning News

But as pressure mounts for the agency to give preference to one over the other, DART is now considering five financial scenarios, including one with a shortened suburban rail.

The DART board will study these proposals at a meeting Tuesday in preparation for a vote on the agency's 20-year financial plan Oct. 25. The plan will define the scope and timeline of a second downtown rail line dubbed D2 that many want built as a subway and the long-delayed Cotton Belt corridor that would take riders from DFW International Airport to Plano.

These are the five scenarios under consideration:

Scenario 1: Presented on Aug. 9, it expedites the Cotton Belt's opening from 2035 to 2022 and slashes the price tag to \$995 million. D2 would be half street-level and half tunnel (as originally approved by the Dallas City Council last year) and would cost \$616 million. DART would seek \$325 million in federal subsidies for the downtown project, which would open in 2021.

Scenario 2A: This plan introduced on Sept. 6 keeps the same assumptions as Scenario 1 but revises the cost of the Cotton Belt to \$1.1 billion.

Scenario 2B: Also presented on Sept. 6, this plan includes a \$1.1 billion Cotton Belt and bumps the cost of the downtown rail line to \$1.3 billion so it can be built entirely as a subway. Downtown service would be delayed two years to 2023. It assumes that DART will double its federal grant request to \$650 million for D2.

Scenario 3: Formally proposed Sept. 27, this plan would build D2 as a subway but develop only half of the Cotton Belt, from DFW Airport to Addison, skipping Dallas, Richardson and Plano. This would allow D2 to be built with only \$325 million in federal subsidies, with a debut in 2023.

Scenario 4: Also proposed on Sept. 27, this scenario keeps dozens of projects pitched this year but reverts the D2 and Cotton Belt projects to their 2015 versions. That means no subway for downtown Dallas and a 13-year delay for the Cotton Belt. The version of the Cotton Belt corridor approved by DART last year has double tracks and more stations but costs \$2.9 billion.

The DART proposal that rolls back development of the Cotton Belt follows requests from the board for more information. **Some board members have criticized DART staff** for focusing on

the suburban project without presenting details about how the Cotton Belt could be phased in to devote more debt to a subway downtown.

Top executives at DART maintain that the agency can do both at the same time, as long as federal authorities disburse \$650 million for D2. DART would take out about \$1 billion in debt to pay for the Cotton Belt.

But some Dallas city leaders are skeptical and fear the Cotton Belt debt will jeopardize funding for the D2 project. The City Council's transportation committee is promoting a resolution that urges DART to prioritize the subway, improvements to bus service and a streetcar route downtown. Currently the bus overhaul in Dallas is expected to be rolled out over a 10-year period.

None of the five scenarios under consideration expedites changes to bus service. DART executive director Gary Thomas said just acquiring additional buses will take two years.

"The biggest opportunity is to get those buses ordered as quickly as we can," Thomas said. "We'll look at other components of the plan to see what we can accelerate, where we can move things up, certainly."

For some stakeholders, the scaled-back Cotton Belt proposal doesn't work.

Addison Mayor Todd Meier said that for DART to make good on its commitment to the city from 1983, that line needs to be built in full.

He said he also supports a second downtown rail line but suggested that Dallas pay for the cost to bring it underground.

"I don't think it's fair for the whole system and all the members of the system to subsidize what amounts to an aesthetic improvement of the system that benefits one member ... in this case being Dallas," Meier said.

Dallas City Council member Philip Kingston doesn't view it that way. He said the D2 line should be prioritized because it would boost DART ridership and improve the health of the whole system.

"If the rest of the system isn't functioning, Cotton Belt is little more than decoration," Kingston said.

He noted that a phased Cotton Belt doesn't address his concerns that DART will hurt its bond rating by deploying its cash on both projects at once.

Thomas told the board last week that debt tied to the Cotton Belt won't hurt the agency in the bond market.

Timeline for federal funding

In the different scenarios, DART is angling for a federal grant of between \$325 million and \$650 million for the downtown rail line.

DART submitted a grant application for that project last fall, after the Dallas City Council approved a Jackson Street route that was half street-level and half tunnel. But the agency later told Dallas that **such a path was not feasible**, and now many business leaders and city officials are pushing for the rail to be constructed underground.

That setup would double the rail's cost and the amount of subsidies that DART would request if the agency also pursues the Cotton Belt.

If DART includes a subway version of D2 in its long-term financial plan, then the agency will immediately ask the Federal Transit Administration for an 18-month extension on its D2 application. Local officials expect they would get a response on the extension by the end of the year.

Assuming that an extension is granted, DART and Dallas city officials might work out a new route for the subway by next spring. The transit agency would submit a revised application to federal authorities by September 2018, said Steve Salin, vice president for rail planning.

FTA reviews applicants' financial plans and rates projects based on factors such as congestion relief and cost effectiveness. Projects must score at least a "medium" rating to advance through the process and be considered for funding.

If DART's revised application for D2 is filed by 2018, then the agency would get a rating by February 2019. DART officials are confident that a "medium-high" rating would position them to get the funding they want, though the sum would be negotiated later, Salin said.

If the agency decides to pursue the full Cotton Belt and the downtown subway but doesn't get \$650 million in subsidies for D2, the subway would be deferred, agency officials said.

Bullet train to survive 2017 legislature, representative predicts

Jason Whitely, WFAA 10:32 AM. CDT September 25, 2016

DALLAS - The Texas Central Railway's bullet train between the Dallas-Fort Worth metroplex and Houston will survive the next legislative session, but not without some fights, predicted State Rep. Ron Simmons, R-Carrollton.

"I think there will be attempts at roadblocks – but again, as long as they are not asking for state money and they're doing with all private money, I am a little bit skeptical as to where that could happen but I am hopeful it can – then it will go through," he said on WFAA's Inside Texas Politics Sunday morning.

"Doesn't mean there won't be some battles – maybe in the legislature, certainly in court from private landowners but I believe ultimately if they've got the financial support to put it together it can happen."

The Texas Central Railway is currently purchasing land to build a 240-mile closed track – much of it elevated – to run high speed trains between Dallas and Houston within 90 minutes. All of it will be financed privately, Texas Central says, without the use of any public money.

While lawmakers in the urban areas support the project, some in rural areas oppose it over the railway's ability to use eminent domain to take land for tracks.

Simmons, the chairman of the Transportation Subcommittee on Long-term

Infrastructure Planning, also said legislators will likely enact a statewide solution for Uber and Lyft. Both ride-sharing services left Austin this year when voters required the companies' drivers to undergo background checks.

"With Austin's actions against Uber and Lyft, yes, I think there will be support that will create a statewide issue," said Simmons.

What form that statewide solution might take remains uncertain.

The Carrollton Republican also said building more toll roads should be up to local governments rather than the state.

"I think what's happened is that some areas have just gone too far. I believe tolls are something that's in the toolbox, should be in the tool box. But I believe it's local that should make those decisions – the city councils, the counties through the RTC [Regional Transportation Council]. They should be making those decisions so that they're held accountable for those. Statewide should not be involved in tolls. That's really what we've stopped. We've put more money into roads. We've also changed the way we fund projects," explained Simmons.

He got House Bill 20 passed last session which ranks transportation projects by need rather than letting lawmakers use political influence to get certain ones in their districts moved ahead of others.



PRESS RELEASE

Contact: Amanda Wilson (817) 695-9284 awilson@nctcog.org

> Kevin Feldt (817) 704-2529 <u>kfeldt@nctcog.org</u>

RTC Seeks Ideas on DFW High-Speed Rail Development

Responses to Request for Information due Nov. 18

Oct. 3, 2016 (Arlington, Texas) – North Texas is poised to be a testing ground for high-speed rail in the US, and the Regional Transportation Council is ready to play a part in its development. With a surging population and diversified economy relying on efficient transportation to continue growing, Dallas-Fort Worth could be a good market to introduce the technology to the rest of the country.

What's needed now is information on moving from idea to implementation.

The RTC has issued a Request for Information (RFI) seeking feedback on the financing, construction and management of high-speed rail in the Dallas-Fort Worth area. Officials are seeking to bring an east-west high-speed rail line to the area to connect the planned line between Dallas and Houston and a Texas-Oklahoma project being developed by the Texas Department of Transportation.

Texas Central Partners has proposed the Dallas-to-Houston line, which could open in 2021 and carry passengers to Houston in 90 minutes. The Texas-Oklahoma corridor is currently being studied and could ultimately bring high-speed trains to the Interstate Highway 35 corridor, from Oklahoma City to San Antonio and beyond, with a stop in Fort Worth.

Known as the Dallas-Fort Worth Core Express Service, the east-west connection would likely include a station in the Arlington area, as well as stations in downtown Fort Worth and downtown Dallas.

The North Central Texas Council of Governments will host an industry forum at 1:30 p.m. Oct. 25 at its Arlington offices, 616 Six Flags Drive, to provide additional information to potential RFI respondents. Attendance at the forum is not a requirement for responding to this RFI, nor is responding to this RFI a requirement for future participation in the DFW Core Express Service Project.

Responses to the RFI are due Nov. 18. NCTCOG will use the information received in the responses to outline the best methods for delivering high-speed rail to the Dallas-Fort Worth area. For information on high-speed rail, visit <u>www.nctcog.org/hsr</u>. Read the RFI at <u>www.nctcog.org/rfp</u>.

About the North Central Texas Council of Governments:

NCTCOG is a voluntary association of local governments established in 1966 to assist local governments in planning for common needs, cooperating for mutual benefit and coordinating for sound regional development. NCTCOG's purpose is to strengthen both the individual and

collective power of local governments and to help them recognize regional opportunities, eliminate unnecessary duplication and make joint decisions.

NCTCOG serves a 16-county region of North Central Texas, which is centered on the two urban centers of Dallas and Fort Worth. Currently, NCTCOG has 238 member governments including 16 counties, 169 cities, 22 school districts and 31 special districts. For more information on the NCTCOG Transportation Department, visit <u>www.nctcog.org/trans</u>.

About the Regional Transportation Council:

The Regional Transportation Council (RTC) of the North Central Texas Council of Governments has served as the Metropolitan Planning Organization (MPO) for regional transportation planning in the Dallas-Fort Worth area since 1974. The MPO works in cooperation with the region's transportation providers to address the complex transportation needs of the rapidly growing metropolitan area. The Dallas-Fort Worth metropolitan area includes Collin, Dallas, Denton, Ellis, Hood, Hunt, Johnson, Kaufman, Parker, Rockwall, Tarrant and Wise counties. The RTC's 44 members include local elected or appointed officials from the metropolitan area and representatives from each of the area's transportation providers. More information can be found at www.nctcoq.org.

###

North Central Texas Council of Governments

PRESS RELEASE

Contact: Amanda Wilson (817) 695-9284 awilson@nctcog.org

> Karla Weaver (817) 608-2376 <u>kweaver@nctcog.org</u>

North Texans Must Look Out for Students Heading Back to School

State Farm videos highlight how to keep area roads safe for bicycling, walking

Aug. 30, 2016 (Arlington, Texas) – With the start of the new school year and the return of cooler weather, North Texans will soon see students bicycling and walking to and from school. Look Out Texans, a regional public education and outreach campaign, is sharing 21 tips to encourage communities to help make the region's roads safer for everyone, especially students.

The campaign is highlighting the tips in a new series of videos and public service announcements in time for the new school year. The videos feature North Texans and were made possible with a grant from State Farm.

"Safety is a top priority for State Farm," said Lori Manning, State Farm director of philanthropy. "We have thousands of employees and agents living and working in North Texas who understand the importance of education and outreach. Pedestrian safety is more than a mobility issue, it is a quality of life issue we're committed to addressing through support of campaigns like Look Out Texans."

In addition to the videos, Look Out Texans is using billboards, transit ads, radios ads, online and print advertising, social media and newsletters to reach students, parents, teachers and their neighbors across multiple platforms this fall in advance of Walk to School Day on Oct. 5.

These efforts complement outreach to local school districts to promote bicycle and pedestrian safety education for elementary and middle school students. In the coming year, several North Texas school districts will begin using Look Out Texans materials to help educators and parents teach safe bicycling and walking behaviors.

Parents and caregivers can begin by modeling behavior for children, who must be taught to stay alert and visible when they are near the road. Both children and adults should always cross streets at crosswalks and intersections where they can gauge traffic and be seen. Before crossing, people bicycling and walking should make eye contact with drivers. Crossing at unmarked areas, between parked cars or between vehicles stopped at a traffic signal is not safe.

For children to get to school safely, everyone must observe traffic laws, including the speed limit. School zone speed limits are especially important since children's small size and unpredictable movements can make them difficult to spot. Drivers should be aware of all children on or near the street regardless of whether they have adult supervision. Parents should



BIKE WALK DRIVE SAFELY supervise their children and teach them street safety, but it is up to everyone to help make our communities safe by looking out for children playing near or crossing the street.

The North Central Texas Council of Governments is coordinating Look Out Texans for cities and transportation partners across the region. The campaign was selected for funding by the Regional Transportation Council as part of the Texas Department of Transportation Enhancement Program. It comes at a time when motor vehicle crashes that involve people bicycling and walking are increasing in North Texas. Between 2010 and 2014, there were more than 8,200 such crashes reported, resulting in more than 500 fatalities, according to TxDOT. Consequently, the Federal Highway Administration has designated both Dallas and Fort Worth as two of its 35 Pedestrian-Bicycle Focus Cities, which are selected based on high rates of crash fatalities.

Look Out Texans prominently features 21 safety tips to help people bicycling, walking and driving understand how they should interact together to improve safety on area roads. Campaign efforts enhance the work of local, state and federal transportation partners who are focused on improving safety for all road users through roadway design solutions and greater awareness of how people can bike, walk and drive safely.

To see the videos and learn more about the Look Out Texans campaign, visit <u>www.LookOutTexans.org</u>. Follow the campaign on Facebook, Twitter and Instagram using #LookOutTexans.

About the North Central Texas Council of Governments:

NCTCOG is a voluntary association of local governments established in 1966 to assist local governments in planning for common needs, cooperating for mutual benefit and coordinating for sound regional development. NCTCOG's purpose is to strengthen both the individual and collective power of local governments and to help them recognize regional opportunities, eliminate unnecessary duplication and make joint decisions.

NCTCOG serves a 16-county region of North Central Texas, which is centered on the two urban centers of Dallas and Fort Worth. Currently, NCTCOG has 238 member governments including 16 counties, 169 cities, 22 school districts and 31 special districts. For more information on the NCTCOG Transportation Department, visit <u>www.nctcog.org/trans</u>.

###

PRESS RELEASE



Contact: Amanda Wilson (817) 695-9284 awilson@nctcog.org

> Chris Klaus (817) 695-9286 <u>cklaus@nctcoq.org</u>

North Texas Transportation-AQ Balance Gets Federal Approval

Mobility 2040 plans to improve transportation system may proceed

Sept. 26, 2016 (Arlington, Texas) – The US Department of Transportation ruled in September that the Dallas-Fort Worth area's recently adopted long-range transportation plan complies with federal air quality regulations, allowing current and future transportation projects to proceed. State Highway 199, LBJ East, SH 360, and transit on the Cotton Belt rail corridor are a few examples of projects where development and implementation may continue providing needed congestion relief and associated air quality benefits in the rapidly growing region.

<u>Mobility 2040: The Metropolitan Transportation plan for North Central Texas</u> contains \$118.9 billion in transportation improvements to be made over the next 24 years. The plan, which the Regional Transportation Council approved in March, proposes spending roughly \$24 billion more than its predecessor, Mobility 2035 – 2014 Amendment, which outlined \$94.5 billion in expenditures through 2035.

The 2015-2018 Transportation Improvement Program (TIP) may also proceed, according to the Department of Transportation. The TIP is a multiyear list of projects in the Dallas-Fort Worth area approved for federal, state and local funding.

As the metropolitan planning organization for the 12-county Dallas-Fort Worth area, the RTC develops and implements transportation policies, projects and programs designed to improve mobility and air quality.

The region's long- and short-range transportation plans must comply with federal air quality regulations because ten Dallas-Fort Worth area counties, Collin, Dallas, Denton, Ellis, Johnson, Kaufman, Parker, Rockwall, Tarrant and Wise are in nonattainment for ozone pollution.

RTC policies have helped the Dallas-Fort Worth area improve air quality by reducing nitrogen oxides and volatile organic compounds by 2.68 tons and 0.71 tons per day, respectively.

Mobility 2040 not only uses a multimodal approach, but it provides a substantial investment in the maintenance of existing infrastructure. Planned improvements are broken down as follows:

- Freeways, tollways, arterials and HOV/managed lanes: \$43.4 billion
- Infrastructure maintenance: \$37.4 billion
- Rail and bus: \$27.2 billion
- Management and operations: \$7.2 billion
- Growth, development and land-use strategies: \$3.6 billion

Mobility 2040 introduces a new element to improve mobility and air quality: a bundle of policies. Through the voluntary policies, Mobility 2040 seeks the help of local governments to improve system reliability. The policy bundle concept allows cities, counties, transportation partners and school districts to select and adopt measures tailored to their needs in order to create a balanced and integrated transportation system. For more on Mobility 2040, including the policies, visit www.nctcoq.org/mobility2040.


About the North Central Texas Council of Governments:

NCTCOG is a voluntary association of local governments established in 1966 to assist local governments in planning for common needs, cooperating for mutual benefit and coordinating for sound regional development. NCTCOG's purpose is to strengthen both the individual and collective power of local governments and to help them recognize regional opportunities, eliminate unnecessary duplication and make joint decisions.

NCTCOG serves a 16-county region of North Central Texas, which is centered on the two urban centers of Dallas and Fort Worth. Currently, NCTCOG has 238 member governments including 16 counties, 169 cities, 22 school districts and 31 special districts. For more information on the NCTCOG Transportation Department, visit <u>www.nctcog.org/trans</u>.

###

PRESS RELEASE



North Central Texas Council of Governments

Dallas-Fort Worth CLEAN CITIES Contact: Amanda Wilson (817) 695-9284 awilson@nctcog.org

Kenneth Bergstrom (817) 704-5643 kbergstrom@nctcog.org

Electric Vehicles to be Celebrated Sept.17

Organizers hope to establish record for most EVs in one location

Sept. 12, 2016 (Arlington, Texas) – Electric vehicles continue to gain popularity in Texas and across the nation as a quiet, clean and economical alternative to traditional automobiles. You have probably seen one traveling around the region. Maybe you even have gotten the itch to drive one yourself. You will have the opportunity to do so at the region's National Drive Electric Week celebration September 17 at Grapevine Mills.

Texas as a whole ranks fifth in the number of EVs sold, moving up a spot in the rankings since 2015. In Dallas-Fort Worth, there are more than 5,000 EVs on the roads, more than any other major metropolitan area in Texas, according to the most recent data available.

To celebrate the success of these vehicles, the North Central Texas Council of Governments and Dallas-Fort Worth Clean Cities Coalition invite residents to break the North Texas record for the most EVs in one location. The mark was set at the same event last year.

Because EVs are still new to many people, there are undoubtedly questions about their operation, reliability and what the future holds in North Texas. The event is a great place to get these answers. It begins at 10 a.m. and will provide attendees the opportunity to not only learn about EVs, but take one for a spin. Many different makes and models will be represented not only by manufacturers themselves, but individuals who already own them. These owners can tell the "real" story of what it's like to own an EV. And there will even be opportunities to win the use of an EV for a day.

As the technology continues advancing, electric vehicles can play a significant role in how residents in North Texas get around in the future, as well as the region's air quality. Ten Dallas-Fort Worth area counties are in nonattainment for ozone pollution, and NCTCOG and its partners are working toward meeting the federal government's standard.

Elected officials are expected to talk about the transportation and air quality improvements that could result from EVs. State Rep. Giovanni Capriglione, R-Southlake, will discuss the importance of electric vehicles and sustainable business practices.

Colleyville City Councilmember Mike Taylor, who serves on the Regional Transportation Council, will speak about the impact of ozone pollution on health, and the positive effect meeting the federal ozone standard could have on the economy and quality of life. NDEW began in 2011 as National Plug In Day and expanded to involve an entire week in 2014 in response to the growing popularity of EVs. Electric vehicles are also a component of the region's strategy to improve air quality.

More than 170 NDEW events are scheduled to occur across the United States and Canada during the week of Sept. 10-18. The North Texas event is expected to be one of the largest NDEW gatherings in the US. Denmark, Hong Kong, Croatia and New Zealand are also set to host NDEW gatherings, according to the National Drive Electric Week website.

Additional information and registration details can be found at www.dfwcleancities.org/ndew.

About the North Central Texas Council of Governments:

NCTCOG is a voluntary association of local governments established in 1966 to assist local governments in planning for common needs, cooperating for mutual benefit and coordinating for sound regional development. NCTCOG's purpose is to strengthen both the individual and collective power of local governments and to help them recognize regional opportunities, eliminate unnecessary duplication and make joint decisions.


NCTCOG serves a 16-county region of North Central Texas, which is centered on the two urban centers of Dallas and Fort Worth. Currently, NCTCOG has 238 member governments including 16 counties, 169 cities, 22 school districts and 31 special districts. For more information on the NCTCOG Transportation Department, visit <u>www.nctcog.org/trans</u>.

About Clean Cities:

In 1995, the Dallas-Fort Worth (DFW) Clean Cities became one of the first Clean Cities under the Energy Policy Act's provision for an organization that promotes the use of alternative fuels to lessen America's dependence on foreign sources of petroleum. Dallas-Fort Worth Clean Cities is a locally-based, public/private partnership that seeks to advance energy security, protect environmental and public health, and stimulate economic development by promoting practices and decisions to reduce petroleum consumption and improve air quality, primarily in the transportation sector.

###

PRESS RELEASE



North Central Texas Council of Governments

Contact: Amanda Wilson (817) 695-9284 awilson@nctcog.org

Regional 10-Year Plan and More to be Presented at Public Meetings Sept. 12-20 North Texans can provide input on transportation recommendations at public meetings, online

Sept. 9, 2016 (Arlington, Texas) – Efforts to improve transportation and air quality will be discussed at public meetings in Bedford at 6:30 p.m. Sept. 12, Arlington at 2:30 p.m. Sept. 14 and Dallas at 6:30 p.m. Sept. 20.

The public will be asked for input on projects and priorities for a 10-year transportation plan under development in response to House Bill 20 passed in the 84th Texas Legislature. Staff will provide an update on previous 10-year plan efforts and summarize recent work with regional partners and the Texas Department of Transportation district offices to develop the new 10-year plan. Proposed modifications to the Unified Planning Work Program, a summary of transportation and related air quality planning tasks to be conducted by the metropolitan planning organization, will also be presented for review and comment.

Finally, presentations will be given on Fleets for the Future, a regional procurement effort for alternative fuel vehicles, and the DFW Connector Pilot Program, a marketing effort to encourage TollTag usage in the DFW Connector area.

Other topics to be discussed at the meetings include modifications to the list of funded projects, National Drive Electric Week and Joining Forces: Aligning Community & Military Missions.

Following the public meeting in Arlington, a video recording will be available online at <u>NCTCOG.org/input</u>.

| Public Meeting Details | | | |
|-------------------------|--------------------------|------------------------|--|
| Monday, Sept 12, 2016 | Wednesday, Sept 14, 2016 | Tuesday, Sept 20, 2016 | |
| 6:30 p.m. | 2:30 p.m. | 6:30 p.m. | |
| Bedford | North Central Texas | Meadows | |
| Public Library | Council of Governments | Conference Center | |
| 2424 Forest Ridge Drive | 616 Six Flags Drive | 2900 Live Oak St. | |
| Bedford, TX 76021 | Arlington, TX 76011 | Dallas, TX 75204 | |

About the North Central Texas Council of Governments:

NCTCOG is a voluntary association of local governments established in 1966 to assist local governments in planning for common needs, cooperating for mutual benefit and coordinating for sound regional development. NCTCOG's purpose is to strengthen both the individual and collective power of local governments and to help them recognize regional opportunities, eliminate unnecessary duplication and make joint decisions.

NCTCOG serves a 16-county region of North Central Texas, which is centered on the two urban centers of Dallas and Fort Worth. Currently, NCTCOG has 238 member governments including 16 counties, 169 cities, 22 school districts and 31 special districts. For more information on the NCTCOG Transportation Department, visit <u>www.nctcog.org/trans</u>.

About the Regional Transportation Council:

The Regional Transportation Council (RTC) of the North Central Texas Council of Governments has served as the Metropolitan Planning Organization (MPO) for regional transportation planning in the Dallas-Fort Worth area since 1974. The MPO works in cooperation with the region's transportation providers to address the complex transportation needs of the rapidly growing metropolitan area. The Dallas-Fort Worth metropolitan area includes Collin, Dallas, Denton, Ellis, Hood, Hunt, Johnson, Kaufman, Parker, Rockwall, Tarrant and Wise counties. The RTC's 44 members include local elected or appointed officials from the metropolitan area and representatives from each of the area's transportation providers. More information can be found at <u>www.nctcog.org</u>.

###





Audi announces the frst vehicle to infrastructur e (V2I) service - the new Traffc light information system

August 15, 2016 HERNDON, Virginia

- New Traffc light information system communicates with municipal traffc signals to inform the driver when traffc lights turn fr om red to green.
- Traffc light information system is frst step in vehicle to infrastructur e (V2I) integration, set to launch in select smart cities this fall in the U.S.
- System will be available on select 2017 Audi Q7, A4 and A4 allroad® models with Audi connect®.

Audi of America in conjunction with Traffc Technology Services (TTS) will be launching the frst V2I technology called Traffc light information that will be arriving on select 2017 Audi Q7, A4 and A4 allroad® models this fall.

"Continuous innovation in connected car services and advanced driver assistance systems that enrich and improve the customer experience is at the core of the Audi brand and our collective future," said Scott Keogh, President, Audi of America.

Traffic light information, an Audi connect PRIME feature, enables the car to communicate with the infrastructure in select cities and metropolitan areas across the U.S. The car receives real-time signal information from the advanced traffic management system that monitors traffic lights. The link between vehicle and infrastructure is routed via the on-board LTE data connection and Traffic Technology Services, Inc. servers.

While waiting at a connected traffic light, the driver information system in the instrument cluster, as well as the head-up-display (if equipped), indicates the time remaining until the signal changes to green.

"This feature represents Audi's first step in vehicle-to-infrastructure integration," said Pom Malhotra, General Manager, Connected Vehicles. "In the future we could envision this technology integrated into vehicle navigation, start / stop functionality and can even be used to help improve traffic flow in municipalities. These improvements could lead to better overall efficiency and shorter commuting times."

Audi of America will begin to roll out the new Traffic light information as part of its suite of Audi connect PRIME services later this fall in select smart cities and metropolitan areas across the country through 2017 and beyond. The feature is available on 2017 Audi Q7, A4 and A4 allroad® models built after JUNE 1st, 2016.

Traffic light information is the latest in a line of pioneering connected car innovations by Audi. In 2010, Audi was the first manufacturer to offer a broadband enabled vehicle. Since then, Audi connect® has continued to expanded on its industry-leading services and capabilities. In 2014, Audi was the first manufacture to offer 4G/LTE Broadband connectivity. Strategic partnerships and a proprietary scalable infotainment architecture has allowed Audi to continuously offer our customers the latest in mobile connectivity solutions.

Media contact

Justin Goduto Senior Specialist, Product & Technology Communications

P: 703.364.7601 M: 703.656.6520 F: 703.364.7076 justin.goduto@audi.com

Mark Dahncke Director. Product/Technology/Motorspor Communications

P: 703.364.7414 M: 703.229.2549 mark.dahncke@audi.com

E-mail media@audi.com to sign up to receive news alerts.

Follow @AudiNews on Twitter

Need to reach customer support? Live help is available 24/7.

> View all contact options

Share this page



Connect PRIME services are optional, may require an additional subscription with separate terms and conditions, and should be used only when it is safe and appropriate. Trial or paid subscription required. Connect PRIME services require vehicle cellular connectivity and availability of vehicle GPS signal; certain services collect location information, see Terms of Service for information about how to disable. See Terms of Service, Privacy Policy, and other details at www.audiusa.com/audiconnect- privacy and www.audiusa.com/audiconnect-terms. Connect PRIME services should only be used when it is safe and appropriate.



About Audi

Related content



Audi Traffc light information

b

Audi Traffc light information

2

Traffic Signal Data Sharing to Support Automated Vehicle Applications

Regional Transportation Council October 13, 2016



Thomas Bamonte

North Central Texas Council of Governments

Agenda

Automated Vehicle Deployment Opportunities Using Traffic Signal Data

Current Status

Recommendation

Next Steps

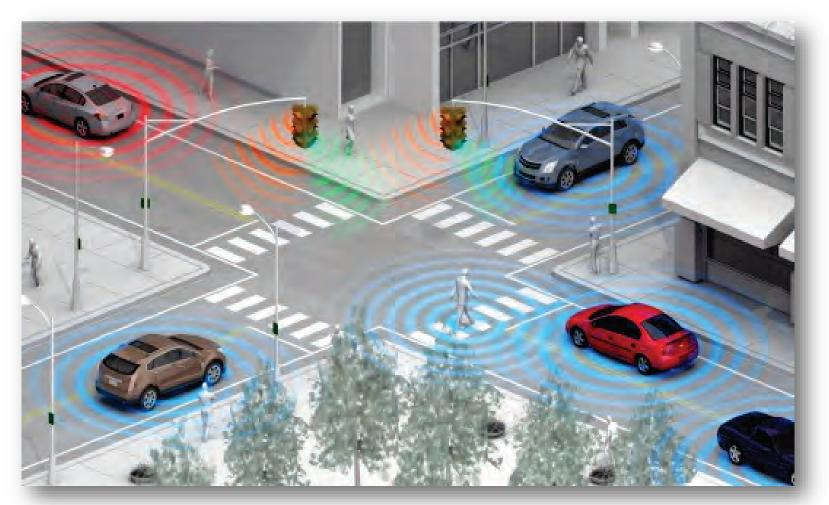
Autonomous Vehicle



Connected Vehicle



Vehicle-to-Vehicle

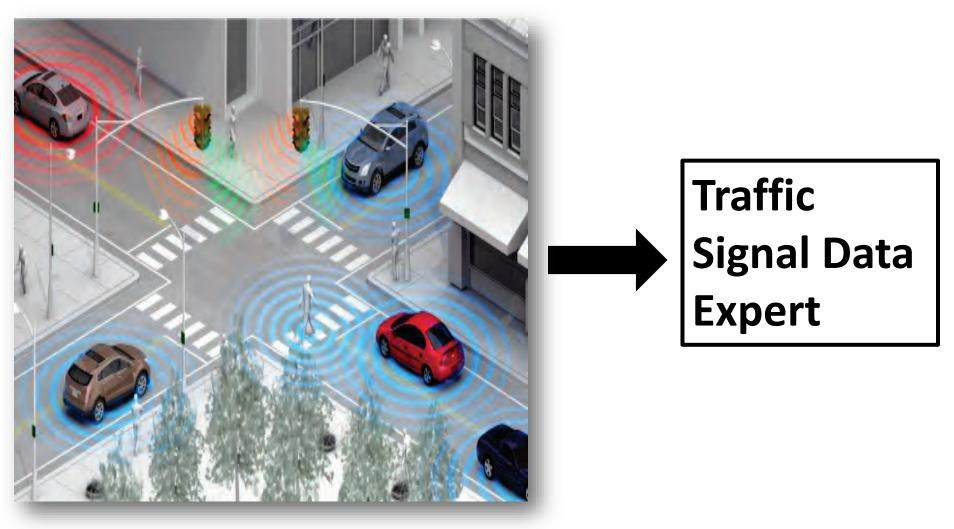


Vehicle-to-Infrastructure

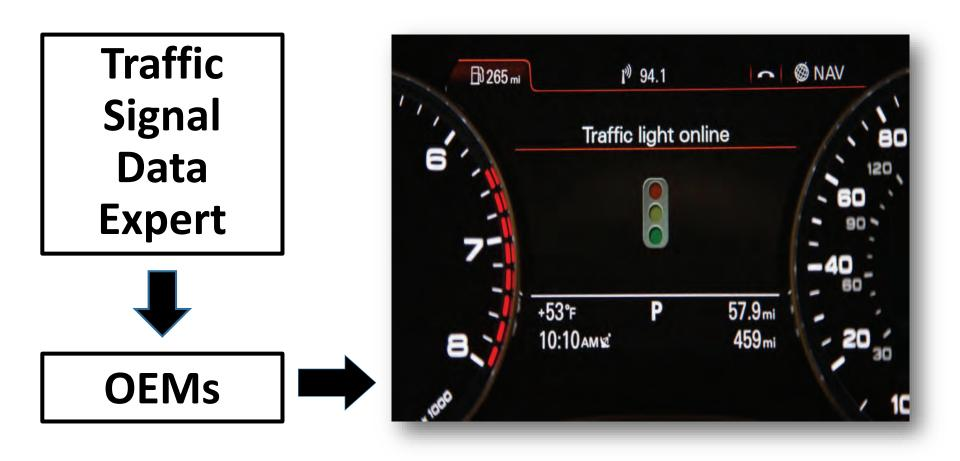


Autonomous Vehicle Connected Vehicle Vehicle-to-Vehicle Vehicle-to-Infrastructure

Traffic Signal to Vehicle Communication



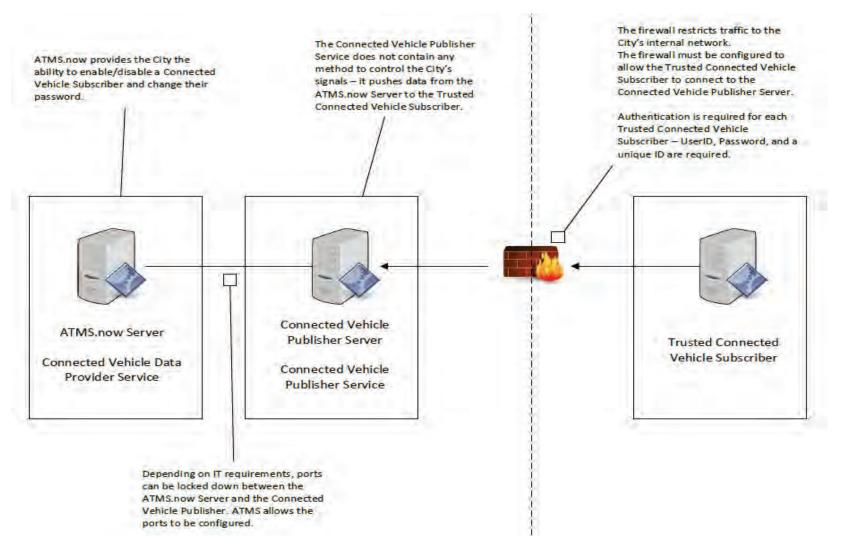
Traffic Signal to Vehicle Communication



Traffic Signal to Vehicle Communication



Network Architecture and Security



Current Status

Partner Agency Interest in V2I Traffic Signal Projects

OEM Interest in North Texas V2I Traffic Signal Services

Sample Agreement between Partner Agency and Traffic Data Expert

Draft Agreement between NCTCOG and Traffic Data Expert

Draft RFP to Identify Other Interested Parties in V2I Traffic Signal Projects

Recommendation

Approve pursuit of traffic signal data-sharing agreements in cooperation with regional partners to support automated vehicle applications in the region.

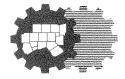
Next Steps

| Task | Timeframe | |
|-----------------------------------|------------|--|
| Issue RFP | October | |
| Brief ITS Stakeholders Task Force | November | |
| First traffic signal V2I pilot | November | |
| Briefing for traffic engineers | November | |
| RFP responses due | December | |
| Brief STTC/RTC | Early 2017 | |

Contact Information

Thomas J. Bamonte, Program Manager <u>tbamonte@nctcog.org</u> 817-704-5604 Twitter: @<u>TomBamonte</u>





North Central Texas Council Of Governments

September 21, 2016

The Honorable Keith Self County Judge, Collin County Collin County Commissioners Court Collin County Administration Building 2300 Bloomdale Rd., Suite 4192 McKinney, TX 75071 The Honorable Duncan Webb Commissioner – Precinct 4 Collin County Commissioners Court Collin County Administration Building 2300 Bloomdale Rd., Suite 4192 McKinney, TX 75071

Dear Judge Self and Commissioner Webb:

The North Central Texas Council of Governments (NCTCOG) is recommending that the Regional Transportation Council (RTC) continue the funding partnership with Collin County to utilize Low-Income Repair and Replacement Assistance Program/Local Initiative Projects funds for Congestion Mitigation and Air Quality (CMAQ) Improvement Program funds. The County was awarded \$1.5 million in CMAQ funds and obligated \$984,706 in Fiscal Year 2016, leaving a balance of \$515,294, which is being recommended to carry-over into Fiscal Year 2017. In addition, Collin County requested \$2 million for Fiscal Year 2017. Recognizing Collin County's fast growth rate, NCTCOG is recommending an additional \$1 million be added to the \$2 million request to address increased transportation needs. Therefore, the total funding to be requested from the RTC for the funding partnership with Collin County for Fiscal Year 2017 is approximately \$3.5 million. Preliminary interest from cities suggest that there will be no difficulty obligating all funds for transportation projects that garner air quality benefits.

NCTCOG will keep the County informed of all developments related to this effort. I appreciate your support for these initiatives that help improve air quality and provide congestion relief. If you have any questions, please feel free to contact Chris Klaus, Senior Program Manager, at (817) 695-9286 or cklaus@nctcog.org.

Sincerely,

Michael Morris, P.E. Director of Transportation

SS:mg

cc: Clarence Daughtery, P.E., Director of Engineering, Collin County Tracy Holmfeld, P.E., CFM, Assistant Director of Engineering, Collin County Jeff Durham, Special Projects Manager, Collin County Mike Eastland, Executive Director, NCTCOG Chris Klaus, Senior Program Manager, NCTCOG

> 616 Six Flags Drive, Centerpoint Two P. O. Box 5888, Arlington, Texas 76005-5888 (817) 640-3300 FAX: 817-640-7806 ⊕ recycled paper www.nctcog.org

or Roadway Action Plan for Collin County

Corridor 1 (Near Term): US 75

- Widening in Allen
- PGBT Interchange
 Ramp Improvement
- Widen Plano Parkway and DART rail bridges
- Technology Lane

Corridor 2 (Near Term): Collin County Outer Loop

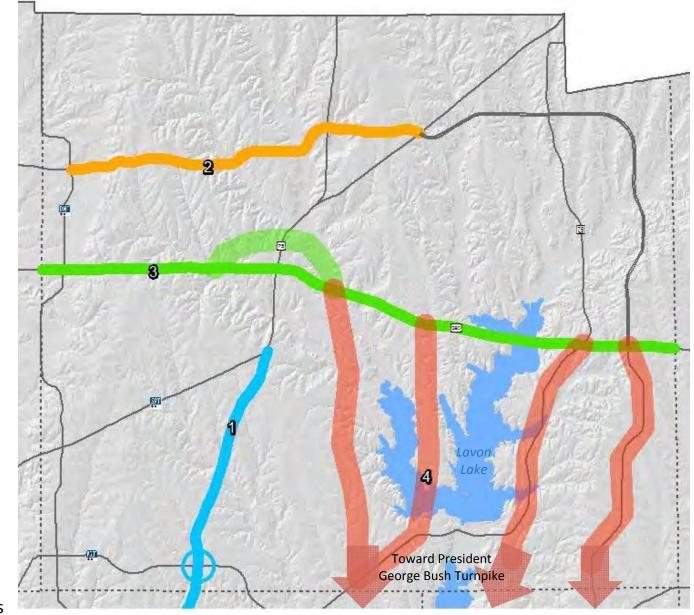
• Staged construction of frontage roads

Corridor 3 (Near Term): US 380

- Countywide Study
- McKinney Bypass

Corridor 4 (Longer Term): Collin County Strategic Transportation Initiative

 Study of non-tolled north/south roadway needs and opportunities



or Roadway Action Plan for Collin County

| Corridor | Project | Description | Contact |
|--|---|--|---|
| 1) US 75 (Near Term) | Widening in Allen | Widen freeway to a continuous 8-lane section through Allen | TxDOT: Kelly Selman |
| | PGBT Interchange Ramp Improvement | Widen ramps from PGBT to northbound US 75 and US 75 southbound to PGBT | NTTA: TxDOT: Kelly Selman |
| | Widen Plano Parkway and DART rail bridges | Widen narrow section on US 75 by expanding Plano Parkway and DART rail bridges | TxDOT: Kelly Selman |
| | Technology Lane | Remove HOV lane and pylons and allow usage of the lane during peak-hours and for incident management | NCTCOG: Natalie Bettger TxDOT: Kelly Selman |
| 2) Collin County Outer Loop (Near Term) | Staged construction of frontage roads | Construct one side of frontage road between DNT and SH 121 | NCTCOG: Sandy Wesch Collin County: Clarence Daugherty |
| 3) US 380 | Countywide Study | Study needs on US 380 from Denton County line to Hunt County line | TxDOT: Kelly Selman |
| (Near Term) | McKinney Bypass | Study potential of a bypass around northern McKinney for US 380 | TxDOT: Kelly Selman |
| 4) Collin County Strategic Transportation Initiative (Longer Term) | Study of non-tolled north/south roadway needs and opportunities | Study north/south transportation needs in the southeastern part of Collin County to enhance the non-tolled roadway grid around Lavon Lake and connections southward to PGBT. | NCTCOG: Dan Lamers |

REGIONAL 10-YEAR PLAN/PRIORITIES

Regional Transportation Council October 13, 2016



REGIONAL FUNDING ALLOCATION FROM FY 2017 to FY 2026

- In August 2016, the Texas Transportation Commission (TTC) approved that new Categories 2, 4, and 12 allocations for FY 2017 to FY 2026.
- HB 20, passed by the 84th Texas Legislature, required the Texas Department of Transportation (TxDOT) and Metropolitan Planning Organizations (MPOs) to:
 - Develop a 10-year plan for the use of allocated funds
 - Use performance based planning and project selection

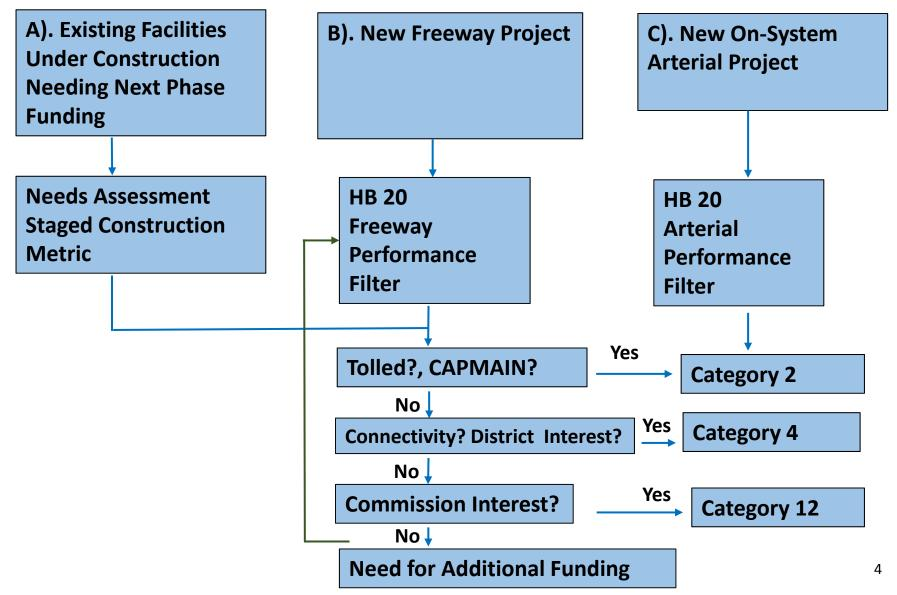
REGIONAL FUNDING ALLOCATION FROM FY 2017 to FY 2026

- TIP funding categories for project selection
 - Category 2 Urban Mobility Corridors
 - Category 4 Statewide Connectivity
 - Category 12 Commission Strategic Priority
- Projects being evaluated in "three paths"

A) Previously unfunded commitments or existing facilities under construction needing next phase funding

- B) New freeway projects
- C) New on-system arterial projects

PROJECT PRIORITIZATION: PROCESS OF FILLING FUNDING BUCKETS



REGIONAL FUNDING ALLOCATION FROM FY 2017 to FY 2026¹

DRAFT

| FUNDING CATEGORY | WEST (\$ IN BILLIONS) | EAST (\$ IN BILLIONS) | TOTAL (\$ IN BILLIONS) |
|--|--------------------------|--------------------------|---------------------------|
| CAT 2 : Metropolitan Corridor | \$1.02 | \$2.18 | \$3.20 |
| CAT 4: Connectivity Corridor | \$0.49 | \$1.04 | \$1.53 |
| CAT 12: Strategic Priority "Clear Line" | \$0.68 | \$1.45 | \$2.13 |
| TOTAL | \$2.19 | \$4.67 | \$6.86 |

1. Categories 2,4, and 12 funds are distributed 32 percent in the West and 68 percent in the East. Formulas are being updated.

INITIAL NINE FUNDING "BUCKETS"

- CAT 2 FW: FWY/ART¹
- CAT 2 DAL: FWY/ART¹
- CAT 2 HUNT: FWY/ART¹
- CAT 4 FW
- CAT 4 DAL
- CAT 4 HUNT
- CAT 12 FW
- CAT 12 DAL
- CAT 12 HUNT

EAST- WEST EQUITY SHARE (SAFETEA-LU and MAP-21)

- There have been no changes to the funding shares between the Eastern and Western Subregions since the last report in June 2016
- Staff proposes to move the East-West equity balance closer to the preferred distribution through this effort.

| East- West Equity Share (SAFETEA-LU and MAP-21) | Cumulative Total (\$ in Millions) | |
|--|--------------------------------------|------------|
| | WEST | EAST |
| SAFETEA-LU East-West Equity Total | \$649.76 | \$1,558.48 |
| MAP-21 East West Equity Total | \$320.98 | \$847.62 |
| Cumulative Total | \$970.74 | \$2,406.10 |
| Percentage Shares | 28.75% | 71.25% |

NEXT STEPS

- Finalize project performance measures
- Finalize draft project listing and map
- Balance project needs with available resources
- Submit to TxDOT headquarters to fulfill the HB 20 requirements

TIMELINE

| Date June 2016 | Action TTC announced new Category 2 Funds |
|--------------------------|---|
| July 2016 | Introduced 10-year plan process to STTC for information |
| August 2016 | Introduced 10-year plan process to RTC for information |
| September 2016 | NCTCOG Public Meetings: 10-Year Plan Process (September 12,14, & 20) |
| October 2016 | STTC for information item RTC for information item NCTCOG/TXDOT consensus on preliminary project list |
| November 2016 | RTC first reading NCTCOG Public Meetings: Project List |
| December 2016 | STTC action RTC final action |
| December 15th 2016 | TTC briefing |

CONTACT/QUESTIONS?

MTP Coordination:

Dan Lamers, P.E. Senior Program Manager Ph: (817) 695-9263 <u>dlamers@nctcog.org</u>

Elizabeth Whitaker, AICP Principal Transportation Planner Ph: (817) 608-2324 <u>ewhitaker@nctcog.org</u>

Project Funding:

Christie J. Gotti Senior Program Manager Ph: (817) 608-2338 cgotti@nctcog.org

Adam Beckom, AICP Principal Transportation Planner Ph: (817) 608-2344 <u>abeckom@nctcog.org</u>

DRAFT Initial Concept for RTC Legislative Program 85th Texas Legislature

<u>Continue Progress made toward improving transportation and air quality during recent legislative</u> <u>sessions.</u>

- Support full appropriation of Proposition 1 and Proposition 7 revenues to fund transportation.
- Oppose any attempt to backslide from the ending of diversions. Consider a constitutional amendment to protect revenues for transportation uses.
- Retain the ability to utilize, through an MPO process, tolling, managed lanes, debt financing and public-private partnerships in large metropolitan regions.
- Continue to fully appropriate revenues to the Low Income Repair and Replacement Assistance Program (LIRAP) and Local Initiative Projects (LIP).
- Retain eminent domain authority to allow planning and development of new and/or expanded transportation corridors including high speed rail, commuter rail, freight rail, <u>-and</u>-roadways<u>and</u> trails.
- Support efforts to utilize performance-based planning to select high-quality transportation projects and continue to recognize that different areas of the state have different needs and solutions to improving transportation and maintaining critical assets.

Invest in further progress toward meeting transportation and air quality needs.

- Authorize the use of a Comprehensive Development Agreement for the 635 East project and possibly others.
- Identify additional revenue for transportation. Options include:
 - Allow counties in the Dallas-Fort Worth region the ability to adopt the \$10 optional registration fee allowed in various other counties across the state.
 - Implement a temporary local transportation revenue source to be voter approved.
 - Index the motor fuels tax to fuel efficiency.
 - Examine regional or corridor transportation reinvestment zones.
- Create an institutional structure to be able to implement the rail recommendations in Mobility 2040.
- Appropriate LIRAP's residual balance of previously collected funds; modernize and increase flexibility in LIRAP/LIP to better balance demand.
- Protect TERP revenue; ensure funds are utilized for projects that effectively meet the intent of the program, including roadway/goods movement transportation projects.

Provide support for other transportation topics to be addressed in legislation.

- Improve air quality
- Increase safety
- Plan and implement all modes of transportation
- Relieve congestion
- Maintain local and regional decision-making
- Utilize innovative technology
- Support land use and transportation connections
- Maintain active operations and management of the system
- Enable transportation data sharing and accessibility with appropriate privacy protection
- Plan for shared mobility solutions

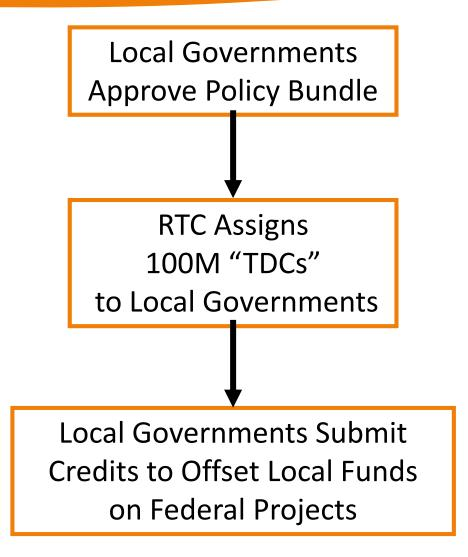
High-Speed Rail Between Fort Worth and Dallas: Next Steps Before the End of 2016

| TASK | NEXT STEPS | START | FINISH |
|--|---|-------------------|---|
| 1. Industry Forum response to Federal Register Notice | Review Federal Submittal for our Region. | September 1, 2016 | October 14, 2016 |
| Creation of Local Government Corporation as a back-up to TxDOT | NCTCOG continues coordinating meetings with City Attorney staff. November RTC action on the Commission for High-Speed Rail in the Dallas/Fort Worth Region. | Ongoing | November 18, 2016 (Deal Points) Spring 2017 (Council Action) |
| Coordinate with Congressional Delegation on initial Federal funding request | Make request for construction gap funding between Fort Worth and Dallas. | Ongoing | November 18, 2016 |
| "Request for Information" for High-Speed Rail | Issue RFI with November 18, 2016, deadline, send notice by September 20, 2016, with RFI mailed by October 1, 2016. (on schedule) | Ongoing | November 18, 2016 |
| "Request for Proposal" on three segments for station area and High-Speed Rail alignment planning | Issue RFP. | Ongoing | October 28, 2016, issue RFP by September 30, 2016. (on schedule) |
| Resolve FRA response to TxDOT on completion of Tier II Environmental document | Determine RTC funding need, if any. November RTC action on contingency funding. | September 1, 2016 | October 21, 2016 |
| 7. Tier II Environmental completion | Respond to Irving questions and expediting Tier II document. | Ongoing | Ongoing |
| Ridership Forecast for MPO High-Speed Rail System | Complete passenger rail forecast including potential payment to the consultants. | Ongoing | October 21, 2016 |



Policy Bundle Review

Policy Bundle Concept - Credit Bank



MTP Policies

Government Entities' Decision

- Voluntary
- Decide Preference
- 50 Percent Target

Total Policies and Requirements by Agency Type

- Cities Total 20 / Require 10
- Counties Total 17 / Require 8
- TxDOT Total 12 / Require 6
- NTTA Total 7 / Require 3
- Transit Agencies Total 10 / Require 5
- ISDs Total 7 / Require 3

Action Types

- **(Type 1) Joint Staff Coordination**: RTC staff and local agency staff work together to implement and encourage the policy action within the region. (8 policies)
- (Type 2) Governing Body Approval: The governing body passes a resolution, court order, minute order, or other instrument reflecting approval for the measure. (9 policies)
- **(Type 3) Ordinance**: An ordinance or other locally enforceable rule or law is passed to support the policy. (3 policies)
- (Type 4) Election: An election is held to implement the measure. (1 policy)

Policies – Joint Staff Coordination (Type 1)

- Employee Trip Reduction: Meet with major employers to promote Employer Trip Reduction program
- Wrong-Way Driving: Implement strategies to reduce wrong-way driving crashes
- Securing Transportation Infrastructure: Participate in Identification of top ten regional infrastructure components
- Integration: Integrate traffic operations systems
- Parking Management: Develop parking management strategies
- Safe Access to Schools: Coordinate implementation of safe routes to school
- Railroad Safety: Improve safety at railroad crossings
- **Copper Theft**: Share best practices to prevent copper theft

Policies – Governing Body Approval (Type 2)

Existing Policy: Clean Fleet

- Traffic Incident Management: Implement comprehensive approach
- Land-Use Strategies: Encourage strategies to support urban, rural, and suburban communities
- School Siting Coordination: Collaborate on ISD growth plans and city plans
- **Complete Streets**: Implementation of local complete streets policy
- Urban Thoroughfare Revitalization: Encourage context-sensitive revitalization and redevelopment of aging state highway corridors
- Stormwater Management: Implement sustainable stormwater practices
- Clean Construction: Encourage use of lower-emission equipment
- Transit Funding: Allocate local funds for public transit

Policies – Ordinance and Election (Types 3 and 4)

Ordinance

- Idling Restrictions: Implement and enforce Locally Enforced Motor Vehicle Idling Limitations
- Freight-Oriented Development: Enhance freightoriented land-use sustainability
- Unmanned Aircraft Systems (UAS): Implement operational restrictions of UAS

Election

Transit Membership: Participate in membership with a transportation authority

Eligibility for Policy Bundle TDCs

Complete eligibility survey annually until TDCs are diminished

Meet 50 percent threshold of eligible policies

Have projects potentially eligible to receive TDCs

TDCs may be applied to:

1. Existing projects/programs

2. New or future projects which follow existing TIP process (no specific call for projects for this effort)

Note: Additional funding for current project to offset match is not available

RTC Workshop

Save the Date!

November 10th 11-12pm Transportation Council Room Lunch will be provided for RTC members that RSVP

- Review of Policy Bundle Criteria.
- Special focus on policies and coordination with School Districts.
- Superintendents and School Board Presidents will be invited from all area ISD's. Please reach out and encourage them to attend with you!

DRAFT Schedule for Implementation

| Date | Action |
|----------------------------|--|
| September 23, 2016 | MTP Policy Bundle Workshop |
| October 3, 2016 | MTP Policy Bundle Survey went live |
| November | Workshop |
| February 3, 2017 | Early submittal for staff review |
| March 3, 2017 | Deadline for agencies to complete survey (with all required documents) |
| April 28, 2017 | TIP Modifications due |
| June 23, 2017 | TIP Modifications: STTC action |
| July 13, 2017 | TIP Modifications: RTC action |
| Late August-September 2017 | Anticipated final federal approval |

Website Information

www.nctcog.org/policybundle

Hosted on the Mobility 2040 webpage

Includes:

Slides, handouts, and FAQ from STTC workshop

Staff contacts

Sample surveys

Link to complete the survey

Metropolitan Transportation Plan Policy Bundle Voluntary Measures

Mobility 2040, the region's current Metropolitan Transportation Plan (MTP), recommendations consist of policies, programs, and projects that reflect regional priorities and support Mobility 2040 goals. However, the construction of infrastructure projects alone cannot achieve the goals of Mobility 2040. To encourage the development of alternative, strategic solutions, Mobility 2040 includes a voluntary list of policies that local governments and transportation agencies can choose to adopt. These policies a im to address issues that affect transportation in the region, and cover a wide range of topics. By voluntarily adopting 50 percent of these policies, participating agencies will receive an offset of local funds in federal transportation projects in the form of Transportation Development Credits (TDCs).



MTP Policy Bundle Workshop

NCTCOG will host a workshop for local governments and transportation agencies detailing MTP Policy Bundle processes and procedures.

| MTP Policy Bundle Workshop September 23, 2016 10 am - 12 pm NCTCOG Transportation Council Room | | | | | | | | | |
|---|--|--|--|--|--|--|--|--|--|
| Agenda Presentation Mobility 2040 - Appendix G: Policy Bundle Survey Checklist | | | | | | | | | |
| Sample Surveys: • City Survey • County Survey • ISD Survey • TXDOT Survey | | | | | | | | | |
| Transit Agency Survey NTTA Survey Workshop Recording - coming soon! | | | | | | | | | |

Regional Transportation Council Attendance Roster October 2015 - September 2016

| RTC MEMBER | Entity | 10/8/15 | 11/12/15 | 12/10/15 | 1/14/16 | 1/20/16 | 2/11/16 | 3/10/16 | 4/14/16 | 5/12/16 | 6/16/16 | 7/14/16 | 8/11/16 | 9/8/16 |
|-----------------------------|----------------|---------|----------|----------|---------|---------|---------|---------|---------|---------|---------|---------|---------|--------|
| Monica R. Alonzo (07/15) | Dallas | Р | Р | Р | Р | E | Р | Р | Р | Р | Р | E | Р | Р |
| Bruce Arfsten (08/15) | Addison | E(R) | Р | Р | Р | Р | Р | Р | Р | Р | Р | Р | Р | Р |
| Douglas Athas (06/13) | Garland | P | Р | Р | Р | Е | Р | E(R) | Р | Р | Р | Р | Р | Р |
| Brian Barth (09/13) | TxDOT, FW | Р | Р | Р | Р | Р | Р | P | E(R) | Р | Р | Р | Р | Р |
| Carol Bush (01/15) | Ellis Cnty | Р | А | А | Р | А | Р | Р | P | Р | Р | E | Р | А |
| Mike Cantrell (1/07) | Dallas Cnty | Р | Р | Р | E(R) | Е | Р | Р | Р | Р | Р | А | Р | Р |
| David L. Cook (05/16) | Mansfield | | | | | | | | | E | Р | E | Р | Р |
| Rudy Durham (7/07) | Lewisville | Р | Р | Р | Р | Р | E | Р | Р | E(R) | Р | Р | Р | E(R) |
| Andy Eads (1/09) | Denton Cnty | Р | Р | Р | Р | А | Р | Р | Р | Р | Р | A(R) | Р | Р |
| Charles Emery (4/04) | DCTA | Р | Р | Р | Р | Р | Р | Р | Р | Р | Р | P | Р | Р |
| Gary Fickes (12/10) | Tarrant Cnty | E | Р | Р | Р | Р | Р | Р | Р | Р | Р | Р | Р | Р |
| Robert Franke (1/08) | Cedar Hill | Р | Р | Р | Р | Р | Р | Р | Р | Р | Р | Р | Р | Е |
| Sandy Greyson (11/11) | Dallas | Р | Р | Р | Р | E | Р | E | Р | Р | Р | E(R) | Р | Р |
| Mojy Haddad (10/14) | NTTA | Р | Α | А | Р | А | Р | Р | Р | Α | Р | P | Α | Р |
| Roger Harmon (1/02) | Johnson Cnty | E | Р | Р | Р | Р | Р | Р | Р | Р | Р | Р | Α | Р |
| Clay Jenkins (04/11) | Dallas Cnty | Р | Р | Р | Р | Р | Р | Α | Р | Р | Р | E | Α | Р |
| Ron Jensen (06/13) | Grand Prairie | Р | Р | Р | Р | E(R) | Р | Р | Р | A(R) | Р | Р | Р | Р |
| Jungus Jordan (4/07) | Fort Worth | Р | Р | Р | Р | Р | Р | Р | Р | Р | Р | Р | Р | Р |
| Lee Kleinman (09/13) | Dallas | Р | Е | E(R) | E | Р | E | Р | Р | Р | Р | Р | Р | Р |
| Brian Loughmiller (04/15) | McKinney | A(R) | Р | Р | Р | Α | Α | Р | Р | Р | Р | Р | E(R) | Р |
| David Magness (06/13) | Rockwall Cnty | Α | Р | Р | E(R) | Α | Р | Р | Α | Р | Р | A(R) | Р | Р |
| Scott Mahaffey (03/13) | FWTA | Р | E(R) | E(R) | Р | E(R) | Р | Р | E(R) | Р | Р | Р | Р | Р |
| Matthew Marchant (07/08) | Carrollton | Р | Р | Р | Р | Α | Р | Р | E | Р | Р | Α | Р | Α |
| Maher Maso (10/08) | Frisco | Р | Р | E(R) | Р | E | E(R) | Р | E(R) | E(R) | Р | Р | Р | Р |
| B. Adam McGough (07/16) | Dallas | | | | | | | | | | | Р | Р | Р |
| Cary Moon (06/15) | Fort Worth | Р | Р | Р | Р | Р | E(R) | Р | Р | E(R) | Р | Р | E | Р |
| Stan Pickett (06/15) | Mesquite | E(R) | Р | Р | Р | А | Р | E | А | Р | Р | Α | Р | E(R) |
| Mark Riley (1/09) | Parker Cnty | Р | Р | Р | Р | Р | Р | Р | Р | Р | Р | E(R) | Р | Р |
| Kevin Roden (6/14) | Denton | Р | E | Р | Р | E(R) | Р | E | Р | Р | E | Р | E | E(R) |
| Kelly Selman (02/15) | TxDOT, Dallas | Р | E(R) | Р | Р | Р | Р | Р | E(R) | Р | Р | Р | Р | Р |
| Gary Slagel (11/15) | DART | | Р | Р | Р | Р | Р | Р | Р | Р | Р | Р | Р | Р |
| Lissa Smith (6/12) | Plano | Р | Р | Р | Р | Р | Α | Р | Р | Р | Р | Р | Р | Р |
| Mike Taylor (7/14) | Colleyville | Р | Р | Р | Р | Р | Р | Р | Р | Р | Р | Р | Р | Р |
| Stephen Terrell (6/14) | Allen | Р | Р | Р | Р | Р | Р | Р | Р | Р | Р | Р | Р | E(R) |
| Casey Thomas II (07/16) | Dallas | | | | | | | | | | | Е | Α | A |
| T. Oscar Trevino Jr. (6/02) | Nrth Rch Hills | Р | Р | Р | Р | Р | Р | Р | A(R) | Р | E | Р | Р | Р |
| Oscar Ward (6/14) | Irving | Р | Р | Р | Р | Р | Р | Р | P | Р | Р | Р | Р | Р |

P= Present

A= Absent

E= Excused Absence (personal illness, family emergency,

jury duty, business necessity, or fulfillment of obligation arising out of elected service)

R=Represented by Alternate --= Not yet appointed **REFERENCE ITEM 11.1**

Regional Transportation Council Attendance Roster October 2015 - September 2016

| RTC MEMBER | Entity | 10/8/15 | 11/12/15 | 12/10/15 | 1/14/16 | 1/20/16 | 2/11/16 | 3/10/16 | 4/14/16 | 5/12/16 | 6/16/16 | 7/14/16 | 8/11/16 | 9/8/16 |
|------------------------------|--------------|---------|----------|----------|---------|---------|---------|---------|---------|---------|---------|---------|---------|--------|
| Bernice J. Washington (4/09) | DFW Airport | Р | Р | Р | Р | E | Р | Р | Р | Р | E | Р | Р | Р |
| Duncan Webb (6/11) | Collin Cnty | E(R) | Р | Р | Р | Р | Р | Р | Р | Р | Р | Р | Р | Р |
| B. Glen Whitley (2/97) | Tarrant Cnty | Р | E(R) | Р | E(R) | Р | Р | Е | Е | Р | E | Р | Р | Р |
| Kathryn Wilemon (6/03) | Arlington | Р | Р | Р | Р | Р | Р | Р | Р | Р | Р | Р | Р | Р |
| W. Jeff Williams (10/15) | Arlington | Р | Р | А | Р | E(R) | Р | E(R) | E(R) | E(R) | Р | E | E | Р |
| Erik Wilson (07/15) | Dallas | Р | Р | Р | Р | E | А | Р | Р | Р | Р | Е | Р | А |
| W.B. "Zim" Zimmerman (9/12) | Fort Worth | A(R) | Р | Р | A(R) | A(R) | Р | Р | Р | Р | E | E(R) | Р | Р |

Note: Date in parenthesis indicates when member was 1st

eligible to attend RTC meetings

E= Excused Absence (personal illness, family emergency, jury duty, business necessity, or fulfillment of obligation arising out of elected service)

Surface Transportation Technical Committee Attendance Roster August 2015 - August 2016

| STTC MEMBERS | Entity | 8/28/15 | 9/25/15 | 10/23/15 | 12/4/15 | 1/22/16 | 2/26/16 | 3/25/16 | 4/22/16 | 5/27/16 | 6/24/16 | 7/22/16 | 8/26/16 |
|--------------------|--------------------|---------|---------|----------|---------|---------|---------|---------|---------|---------|---------|---------|---------|
| Antoinette Bacchus | Dallas County | Р | Р | Р | Р | Р | Р | Р | Р | Α | Р | Р | Р |
| Micah Baker | Dallas County | | | | | | | | | | Р | Α | Р |
| Bryan Beck | Fort Worth | Р | Р | Р | Р | Р | Α | Р | Р | Α | Р | Р | Р |
| Marc Bentley | Farmers Branch | | Α | Α | Α | А | Α | А | Α | Α | Α | Α | Α |
| David Boski | Mansfield | | | | | | | | | | Р | Α | Р |
| Kristina Brevard | DCTA | Р | Р | Р | R | Р | R | Р | Р | Р | R | Р | Р |
| Keith Brooks | Arlington | Р | Р | Р | Р | R | Р | А | Р | Р | Р | Р | R |
| John Brunk | Dallas | Α | Р | Р | Р | Р | Α | Р | Р | Р | Α | Р | Р |
| Mohammed Bur | TxDOT, Dallas | Р | Α | Α | Α | А | Р | А | А | Α | Р | Р | Р |
| Loyl Bussell | TxDOT, FW | Р | Р | Α | Р | Р | Р | Р | Р | Р | Α | Р | Р |
| Dave Carter | Richardson | Р | Р | Р | Α | Р | Р | А | Р | Р | Р | Р | Р |
| John Cordary, Jr. | TxDOT, FW | Р | Р | Р | Р | Р | Р | А | Р | Р | Р | Р | Р |
| Hal Cranor | Euless | Р | Р | Р | Р | Р | Р | А | Р | Α | Р | Р | Р |
| Clarence Daugherty | Collin County | Р | Р | Р | R | Α | Р | Р | Р | Α | Р | Р | R |
| Chad Davis | Wise County | Р | Р | Α | Р | Α | Р | Р | Р | Р | Р | Α | Р |
| Greg Dickens | Hurst | R | R | R | R | R | R | А | R | R | R | R | R |
| David Disheroon | Johnson County | | Р | Р | Р | Р | Α | А | Α | Р | Р | Р | Α |
| Massoud Ebrahim | Greenville | Р | R | R | Р | Р | Р | А | А | Р | Р | Р | Р |
| Chad Edwards | DART | Р | Α | Р | Α | Р | Р | Р | Р | Р | Α | Α | Р |
| Claud Elsom | Rockwall County | Р | Р | Р | Р | Р | Р | А | Р | Р | Р | Р | Р |
| Keith Fisher | Keller | Р | R | A | Р | Р | R | А | Р | Р | Р | R | Р |
| Eric Fladager | Fort Worth | Α | Р | A | Р | Р | Р | А | А | Р | A | Α | Р |
| Chris Flanigan | Allen | Р | Р | Р | Р | Р | Р | Р | Р | Р | R | Р | R |
| Ann Foss | Arlington | | | | | | | | | | Р | Р | Р |
| Gary Graham | McKinney | Р | Р | Р | R | Р | R | R | Р | R | Р | R | Р |
| Tom Hammons | City of Carrollton | A | Α | A | А | А | A | Р | A | А | A | Α | A |
| Ron Hartline | The Colony | | | | | | | | | | | R | Р |
| Michael Hasler | Duncanville | Α | Р | Р | Р | Р | Α | Р | Р | Р | Р | Р | Р |
| Curvie Hawkins | FWTA | Р | Р | Р | Р | Р | Α | Р | Α | Α | A | Р | Р |
| Mark Hines | McKinney | | | | | | | | | | Р | Α | Α |
| Chris Holsted | Wylie | Р | Α | A | Р | Р | A | А | Р | Р | Р | Α | Р |
| Matthew Hotelling | Flower Mound | Р | Р | A | Р | Р | Р | А | Р | Р | Р | Р | Р |
| Kirk Houser | Dallas | Р | Р | Р | А | Р | Р | Р | Р | Р | Р | Р | Р |
| Terry Hughes | Parker County | Р | Р | Р | Р | Р | Р | А | Р | Р | Р | Р | Р |
| Jeremy Hutt | Colleyville | Α | Р | A | А | R | Р | А | R | А | Р | Р | Р |
| Thuan Huynh | Garland | | | | | | Р | Р | Α | Р | Р | Р | Р |
| Paul Iwuchukwu | Arlington | Р | Р | Α | Р | А | Р | А | Р | Α | Р | Р | Р |
| Joseph Jackson | Ellis County | Р | Р | Р | Р | Р | Р | А | Α | Р | Α | Р | Р |
| Tim James | Mesquite | А | А | Р | Α | Α | Р | Р | А | Α | Р | Α | Α |
| David Jodray | Fort Worth | Р | Р | Α | Α | А | Р | А | R | Р | Р | Α | Р |
| Kelly Johnson | NTTA | Α | Р | Р | Α | Α | Α | А | Α | Α | Α | Α | Α |
| Tom Johnson | DeSoto | Р | Р | Р | Р | Р | Р | А | Α | Р | Р | Α | Р |

P =Present A= Absent R =Represented -- =Not yet eligible to attend

Surface Transportation Technical Committee Attendance Roster August 2015 - August 2016

| STTC MEMBERS | Entity | 8/28/15 | 9/25/15 | | | 1/22/16 | | 3/25/16 | 4/22/16 | 5/27/16 | 6/24/16 | 7/22/16 | 8/26/16 |
|--------------------------|----------------------|---------|---------|--------|--------|---------|--------|---------|---------|---------|---------|---------|---------|
| Sholeh Karimi | Grand Prairie | P | A | P | P | P | A | P | P | P | A | P | P |
| Paul Knippel | Frisco | | | | | | | | | | P | R | A |
| Chiamin Korngiebel | Dallas | A | P | P | P | P | Р | P | A | A | A | A | A |
| Richard Larkins | Grapevine | A | A | P | A | P | P | A | P | A | A | A | P |
| Paul Luedtke | Garland | A | P | P | P | P | P | A | P | A | P | P | A |
| Stanford Lynch | Hunt County | P | P | P | R | A | P | P | P | P | P | R | P |
| Rick Mackey | TxDOT, Paris | P | P | A | P | P | P | P | A | P | P | P | P |
| Srini Mandayam | Mesquite | P | R | R | P | R | P | A | P | A | R | R | R |
| George Marshall | Coppell | P | A | P | P | P | P | R | P | P | P | P | P |
| Laura Melton | Burleson | A | A | A | A | P | A | A | P | A | A | P | P |
| Brian Moen | Frisco | A | A | A | A | P | A | | R | A | A | A | A |
| Cesar Molina, Jr. | Carrollton | P | A | P | R | P | P | A | A | A | P | P A | P |
| Lloyd Neal | Plano | P | P | A | P | P | Р | A | A | P | Р | P | Р |
| Mark Nelson | | P | R | P | P | A F | P | P A | P | Р | R | P | Р |
| Jim O'Connor | Denton | P P | R P | P P | P P | A | P P | Р | P P | P P | R P | P P | P P |
| | Irving Bedford | · · | Г | - | • | | - | | P P | | | | |
| Kenneth Overstreet | | | P | | | A P | A P | A P | P P | A P | A | A P | A P |
| Kevin Overton | Dallas | P | P P | P P | P P | | P P | | | P P | A P | | - |
| Dipak Patel | Lancaster | A P | - | - | - | A P | | A | P | - | P P | P | R |
| Todd Plesko | DART | | A | P | A | Р Р | A | A | A | A | | A | P |
| John Polster | Denton County | Р | Р | Р | Р | Р | Р | Α | Р | P | P | P | • |
| Daniel Prendergast | Plano | | | | | | | | | P | P | A | Р |
| Lisa Pyles | Addison | Р | A | Р | A | A | Р | Р | A | A | A | A | Р |
| William Riley | Tarrant County | Р | Р | Р | Р | Р | Р | Р | Р | A | Р | Р | Р |
| Greg Royster | DFW Int. Airport | A | Р | A | Р | A | Р | Р | A | Р | A | A | Р |
| Moosa Saghian | Kaufman County | Р | A | Р | Р | Р | Р | Р | Р | A | Р | A | Р |
| David Salmon | Lewisville | Р | Р | R | A | Р | Р | Р | Р | Р | Р | Р | Р |
| Elias Sassoon | Cedar Hill | R | Р | Р | Р | R | R | Р | E | Р | Р | Р | Р |
| Lori Shelton | NTTA | Р | Р | A | Р | Р | A | A | Р | Р | Р | Р | Р |
| Walter Shumac, III | Grand Prairie | Р | Р | Р | Р | Р | Р | Р | Р | Р | Р | Р | Р |
| Randy Skinner | Tarrant County | Р | Р | Р | Р | A | Р | A | Α | Р | A | Р | Р |
| Angela Smith | FWTA | Р | A | Р | Р | Р | Р | Α | Р | Р | Р | Α | Р |
| Caleb Thornhill | Plano | Р | Р | Α | Α | Р | Р | Р | Р | Р | Α | Р | A |
| Mark Titus | Richardson | Р | Р | R | А | Р | Р | Р | Р | Р | Р | Р | Р |
| Timothy Tumulty | Rockwall | Р | Α | Α | Р | Р | Р | Р | Α | Р | Р | Α | Α |
| Gregory Van Nieuwenhuize | Haltom City | Р | Р | Р | Р | Р | Р | Α | Р | Р | R | Р | R |
| Daniel Vedral | Irving | A | Α | Α | А | Р | Α | А | Α | Р | Α | Р | Α |
| Caroline Waggoner | North Richland Hills | R | Р | Р | Р | Р | Р | А | Р | Р | Р | Р | Р |
| Jared White | Dallas | Р | Р | Р | Р | Р | Α | Р | Р | Р | Р | Р | Р |
| Bill Wimberley | Hood County | Р | Р | Р | Р | R | Р | Р | R | Α | Р | А | Р |
| Mykol Woodruff | TxDOT, Dallas | Р | Р | Р | А | А | Р | Р | Р | Р | Р | А | Α |
| Jamie Zech | TCEQ | Α | Α | Α | Α | Α | Α | Α | Α | Α | Α | Α | Α |

MINUTES

SURFACE TRANSPORTATION TECHNICAL COMMITTEE August 26, 2016

The Surface Transportation Technical Committee (STTC) held a meeting on Friday, August 26, 2016, at 1:30 pm, in the Transportation Council Room of the North Central Texas Council of Governments (NCTCOG). The following STTC members or representatives were present: Antoinette Bacchus, Micah Baker, Bryan Beck, David Boski, Kristina Brevard, Chris Funches (representing Keith Brooks), John Brunk, Mohammed Bur, Loyl Bussell, Dave Carter, John Cordary Jr., Hal Cranor, Tracy Homfeld (representing Clarence Daugherty), Chad Davis, Duane Hengst (representing Greg Dickens), Massoud Ebrahim, Chad Edwards, Claud Elsom, Keith Fisher, Eric Fladager, Shawn Poe (representing Chris Flanigan), Ann Foss, Gary Graham, Ron Hartline, Michael Hasler, Curvie Hawkins, Chris Holsted, Matthew Hotelling, Kirk Houser, Jeremy Hutt, Thuan Huynh, Paul Iwuchukwu, Joseph Jackson, David Jodray, Tom Johnson, Sholeh Karimi, Richard Larkins, Stanford Lynch, Ricky Mackey, Yang Jin (representing Srini Mandayam), George Marshall, Laura Melton, Cesar J. Molina Jr., Lloyd Neal, Mark Nelson, Jim O'Connor, Kevin Overton, Than Nguyen (representing Dipak Patel), Todd Plesko, John Polster, Daniel Prendergast, Lisa Pyles, William Riley, Greg Royster, Moosa Saghian, David Salmon, Elias Sassoon, Lori Shelton, Walter Shumac III, Randy Skinner, Angela Smith, Mark Titus, Tom Ice (representing Gregory Van Nieuwenhuize), Carline Waggoner, Jared White, and Bill Wimberlev.

Others present at the meeting were: David Ayers, Berrien Barks, Carli Baylor, Natalie Bettger, Jesse Brown, Ron Brown, Ken Bunkley, Sarah Chadderdon, Michael Clark, Michael Copeland, Ruben Delgado, Brian Dell, Nathan Drozd, Kevin Feldt, Brian Flood, Joe M. Garcia, Jill Hall, Dan Harbeke, Alan Hendrix, Rebekah Hernandez, Amy Hodges, Mohammed Howlader, Joseph Jackson, Dan Kessler, Mark Kinnaman, Chris Klaus, April Leger, Amanda Long-Rodriguez, Sonny Loper, Mindy Mize, Michael Morris, Bailey Muller, Hilary Nguyen, Eva Oster, Donato Perez, Vercie Pruitt-Jenkins, Chris Reed, Christina Roach, Rylea Roderick, Kyle Roy, Samuel Simmons, Shannon Stevenson, Jahnae Stout, Neil Strassman, Dean Stuller, Gerald Sturdivant, David Tidwell, Christian Villarreal, Mitzi Ward, Elizabeth Whitaker, Gregory White, Jeremy Williams, Amanda Wilson, and Brian Wilson

- <u>Approval of July 22, 2016, Minutes</u>: The minutes of the July 22, 2016, meeting were approved as submitted in Reference Item 1. Jim O'Connor (M); John Polster (S). The motion passed unanimously.
- 2. **Consent Agenda:** The following item was included on the Consent Agenda.
 - 2.1. <u>Advertising for Transportation Initiatives</u>: A motion was made to approve requesting the Regional Transportation Council recommend to the North Central Texas Council of Governments Executive Board approval of up to \$1,400,000 in new funding for Fiscal Year 2017 advertising for transportation initiatives as detailed in Reference Item 2.1.2. Benefits of the initiative were provided in Electronic Item 2.1.1.

John Polster (M); Kristina Brevard (S). The motion passed unanimously.

3. <u>Hemphill/Lamar Connector Project and Partnership with the Texas Department of</u> <u>Transportation and Tarrant County</u>: Michael Morris presented a proposed partnership with the Texas Department of Transportation (TxDOT), the City of Fort Worth, and Tarrant

County on the Hemphill/Lamar Connector project. He discussed the history of the project. including the reconstruction of IH 30 through Downtown Fort Worth. As part of that process, Hemphill was intended to have a direct connection to Lamar under the IH 30 project in Downton near the historic warehouse west of the post office. The connection was restricted due to the Union Pacific railroad, so the roadway makes a fishhook-type turn. TxDOT built three bridges over Hemphill/Lamar to enable the future Hemphill/Lamar Connector to be built. At the time, the Regional Transportation Council (RTC) funded the connection and the railroad built a temporary "shoo fly" so the thoroughfare street could be built over to Lancaster and connect at Lamar. In 2005, at the City's request, the RTC split the single project into two separate projects; Lancaster and Hemphill. Later, the City requested the RTC decrease funding on the Hemphill project with the rest of the money being moved to Lancaster. In 2009, the RTC defederalized the Hemphill project and the federal funds were moved to another project and the excess local funds from that project were moved onto Hemphill. The City requested this change to allow the project to proceed without going through a federal environmental process. Staff lost sight of this particular commitment since the money had been moved to other projects and the commitment was 100 percent locally funding. Currently, the City of Fort Worth has \$26.69 million available for the project. The project cost has risen to approximately \$50 million, but staff believes that this cost estimate may be high. The Union Pacific Railroad has been asked to review its related portion of the project cost to see if it can be lowered and utility costs are also being reviewed. Staff has worked with the City of Fort Worth, Tarrant County, and TxDOT to develop a partnership to move the project forward. Reference Item 3 represents the proposed partnership. Staff has discussed options for Tarrant County to provide additional funding and for the RTC to put less money into another project. If the Hemphill/Lamar Connection is funded, staff has discussed with Fort Worth additional intersection improvements that need to be made on SH 199 which was laid out in the agenda. The approval includes a \$3 million commitment from Tarrant County and an RTC commitment. Then staff will determine the best revenue source. In addition, TxDOT is reviewing contractors that the City of Fort Worth has hired to date to see if they are willing to stay on the job. Next month, staff will bring back a larger partnership that enables greater participation by Tarrant County. Mr. Morris also discussed the recent Texas Transportation Commission approval of statewide funding, including Category 2 funds and Category 4 funds that will be formula allocated to regions. Staff will be rethinking Surface Transportation Program and Congestion Mitigation and Air Quality Improvement Program funding, in addition to Proposition 1 and Proposition 7 funding. He noted that staff will likely try to implement more legacy-type projects in the future. William Riley noted that Tarrant County is supportive of the proposed action, but added that it would like to ensure the intersection of FM1220 at Azle Avenue and Boat Club Road is included. Mr. Morris noted that, if approved, North Central Texas Council of Governments staff will work with TxDOT and Tarrant County about the potential improvements that may include additional pieces. A motion was made to recommend Regional Transportation Council approval of a partnership with the City of Fort Worth, the Texas Department of Transportation, and Tarrant County regarding the Hemphill/Lamar Connector project in Downtown Fort Worth as detailed in Reference Item 3. Bryan Beck (M); John Polster (S). The motion passed unanimously.

4. Endorsement of Marketing Efforts for the DFW Connector Pilot Program: Ken Kirkpatrick discussed recent Regional Transportation Council (RTC) approval of funding to implement marketing efforts as part of the DFW Connector Pilot Program to increase TollTag usage. In 2014, the RTC initiated a pilot study in the DFW Connector corridor increasing the pay-by-mail or ZipCash surcharge in an effort to test strategies to increase TollTag usage and to apply lessons learned in the IH 35W corridor, where the Texas

Department of Transportation (TxDOT) bears the toll collection risk. Staff has coordinated with the North Texas Tollway Authority (NTTA), requested input from the RTC and the Surface Transportation Technical Committee (STTC), and held a recent RTC workshop regarding marketing efforts to target high pay-by-mail/ZipCash users in the DFW Connector corridor. Five initial marketing efforts above and beyond the surcharge increase include: 1) TollPerks for new TollTag customers, 2) prize giveaways, 3) preloaded TollTags to targeted areas, 4) TollTag sales at inspection stations in targeted areas, and 5) TollTag sales at car dealerships in targeted areas. Mr. Kirkpatrick noted that the main concept in this bundle of marketing efforts is the preloaded TollTag. Staff has worked with NTTA to determine the highest ZipCash users by zip code in the DFW Connector corridor and plan to target the high ZipCash users in moderate to low income zip codes. A preloaded TollTag will be offered as an incentive, with the condition that the TollTag is activated and tied to a bank account or credit card. At its August 11 meeting, the RTC approved funding in the amount of \$300,000 to implement the slate of marketing efforts in the DFW Connector corridor. He added that analysis has been done and the additional surcharge collected in the DFW Connector corridor as a result of the pilot study is approximately \$300,000. Details were provided in Reference Item 4. Kristina Brevard asked how staff planned to measure the success of the marketing campaign so that moving forward the best options are known. Mr. Kirkpatrick noted that data is available on the number of transactions made by ZipCash and TollTag users and can be compared to the number of transactions after the marketing efforts are implemented. Prize giveaways are tied to the number of TollTag accounts that are created for users in the DFW Connector corridor and the number of preloaded TollTags that are activated can be measured to determine how many pay-by-mail users are converting to TollTags. Staff believes \$200,000 for 10,000 preloaded tags will provide enough data to track additional accounts and users in the corridor. Bryan Beck noted the DFW Connector is a large corridor. Mr. Kirkpatrick noted that efforts will focus on the zip codes of the highest ZipCash users. A motion was made to endorse Regional Transportation Council approval of funding in the amount of \$300,000 to implement a slate of marketing efforts as part of the DFW Connector Pilot program to increase TollTag usage. John Polster (M); Bryan Beck (S). The motion passed unanimously.

5. Section 214/United States Army Corps of Engineers Update: Nathan Drozd provided an update on the agreement with the United States Army Corps of Engineers under Section 214 to expedite Section 404/408 permits for regionally significant transportation projects. In October 2008, a \$500,000 pilot program was initiated with the United States Army Corps of Engineers (USACE) to streamline Section 404/408 permits, which are impacts to wetlands and waters of the US on major transportation projects. Due to the initial success, in 2011 a Memorandum of Agreement was initiated and the program was extended to December 2016. In August 2015, RTC approved additional funding for the program. Funds are used to enable a dedicated USACE staff position to work on transportation projects. As a result, the staff person is able to reduce permitting requirements either by withdrawing unnecessary permits or reducing permitting requirements which reduces the overall processing time. This leads to a reduction in mitigation requirements, cost savings, and the protection of aquatic resources. A graph highlighting the number of permitting decisions made since the program began in 2008 was highlighted. USACE Fort Worth District statistics since October 2013 showing all agreement decisions were also highlighted, showing the success of the program. Finalized actions have increased from 14 before the program began to 28-115 since that time. Prior to the program, processing took over a month and has since been reduced to less than three days. Mr. Drozd discussed the future of the program. Remaining funds from the current agreement plus RTC approved funds in FY2015 will fund the program until FY2018. The North Central Texas Council of

Governments is currently moving forward with extending the program agreement with the USACE to FY2018, with an option to extend until FY2021 if funds become available. Both the USACE and NCTCOG have been pleased with the program results, as well as partner agencies. All parties have expressed interest in continuing the program. Members asked if other metropolitan planning organizations (MPOs) have caught on to the idea and if efficiency in the future could be impacted. Mr. Drozd noted that there has been no recent surge in MPOs to use this type of initiative.

- 6. High-Occupancy Vehicle/Managed Lane Report: Berrien Barks provided an update on the most recent managed lane performance report. The current Regional Transportation Council (RTC) Managed Lane Policy allows for high-occupancy vehicle (HOV) users to travel on tolled managed lanes at a 50 percent discount during the peak periods. A map of the near-term managed lane system was highlighted showing currently opened facilities, as well as those expected to open in the next five years. The RTC is responsible for paying the cost of the discount on the opened sections of the North Tarrant Express (NTE) and the LBJ Express. Mr. Barks noted Texas Department of Transportation-owned facilities that are open for which the RTC is not responsible for the subsidy, including the DFW Connector and portions of IH 30 through Grand Prairie into western Dallas. He noted it is anticipated that in October 2016, the IH 635 express HOV lanes will be opened and operating from US 75 to IH 30. As of June 2016, the HOV subsidy is approximately \$700,000. RTC originally allocated \$17 million dollars for this subsidy. In addition to HOV users receiving a discount, the policy also allows for RTC-sponsored vanpool users to receive a 50 percent discount during the peak periods through a reimbursement request. As of June, approximately \$1,600 in requests for reimbursement. Based on these subsidy amounts, staff believes it is safe to remain at a 2+ requirement for the discount until June 2018 or before based on continued monitoring. The North Texas Tollway Authority continues to be the billing agent for all the tolled managed lanes in the region and has not reported any customer service impacts or concerns to date. From a performance standpoint, the RTC policy strives to maintain a minimum average corridor speed of 50 mph and staff reports when the average minimum corridor speeds drops below 35 mph due. To date, there have been no qualifying instances in which the speeds dropped below 35 mph due to the fault of the operator. A slide showing the subsidy cost by corridor was shown.
- 7. Fleets for the Future Cooperative Procurement Grant: Amy Hodges presented Fleets for the Future, a regional alternative fuel vehicle procurement initiative led by the National Association of Regional Councils. The goal of this new initiative is to create best practices and large-scale procurements to bring down the cost of vehicles making them easier for fleets to obtain. The initiative addresses three of the seven air quality emphasis areas to reduce high-emitting vehicles, reduce idling through the increase in hybrid and electric vehicles on the road, and reduce the use of traditional petroleum-based fuels. The initiative also supports Dallas-Fort Worth Clean Cities Coalition goals to facilitate deployment of alternative fuel vehicles, as well as accelerate sales of hybrid electric vehicles and reduce use of diesel and gasoline. Two main goals of the initiative are to facilitate the deployment of alternative fuel vehicles and decrease the cost of these alternative fuel vehicles. Both the regional and national scale procurements will use the approach of leveraging best practices and templates in the creation of the procurement strategies. Technologies of focus include propane, electric, natural gas, bio-diesel/ethanol, and related infrastructure. For the region, staff is seeking local guidance to help determine what technologies are important to those in the region through a survey provided in Electronic Item 7.3. Priorities will also be established through a working group. Members whose agencies wish to participate were requested to contact staff. Ms. Hodges highlighted the project schedule. Responses to the fleet survey

are due by September 2, 2016. Staff will review results with the working groups and identify priority vehicles and specifications, as well as the alternative fuels to target. Once the procurement strategy is developed, cooperative purchases are expected to begin in the Spring of 2017 and continue through Spring of 2018.

- 8. Status of 2016 Transportation Conformity and Recommended Designations for the 2015 Ozone National Ambient Air Quality Standard: Jenny Narvaez provided a status report on 2016 Transportation Conformity. As a reminder, the Committee endorsed 2016 Transportation Conformity which was approved by the Regional Transportation Council (RTC) on March 10, 2016. Since that time, staff has been working with federal and State partners to obtain a conformity determination and it is anticipated that it will be received soon. This is important as projects in Mobility 2040 cannot move forward until the determination is received. Ms. Narvaez also provided information on the recommended designations for the 2015 8-hour ozone national ambient air quality standard (NAAQS) of 70 parts per billion (ppb). As one of the requirements of the transition to the new standard, the Texas Commission on Environmental Quality (TCEQ) has made a recommendation for the Governor to submit to the Environmental Protection Agency (EPA) the addition of Hood County to the existing 10-county nonattainment area. The EPA will release final designations in October 2017 and it is anticipated designations for the region will be anywhere from marginal to extreme and the region will have until 2020-2037 to come into attainment of the new standard. One of the evaluation elements in considering a county for nonattainment is whether or not a county has a monitor that is over the ozone standard. Currently, the monitor in Hood County is 73 ppb. TCEQ's recommendation was provided in Electronic Item 8.1. Additional details were provided in Electronic Item 8.2. Mo Bur stressed the importance of receiving approval of the 2016 Transportation Conformity that was expected back in June 2016. He asked how staff plans to get conformity from the Federal Highway Administration. Michael Morris noted that staff worked with the Federal Highway Administration last fall and received agreement that conformity will take 90 days. Staff has made clear that projects are being delayed. Since it is approaching six months since the RTC approved Mobility 2040 and the 2016 Transportation Conformity, an item will be placed on the next RTC agenda. Hopefully, a response will be received by the September 8, 2016, RTC meeting. He added that staff shares the frustration of members and will be working on a solution to address the delay in the long term.
- <u>Fast Facts</u>: Gabriel Ortiz presented information regarding the Federal Highway Administration Separated Bike Lane Workshop scheduled September 27-30. The workshop will emphasize emerging design treatments for separated bike lanes, the latest guidance on traffic control devices, and considerations for intersection treatments. Details were provided in Electronic Item 9.1.

Jeremy Williams discussed the Lookout Texans safety video shown at the meeting. The multimedia advertising campaign promotes safe walking, bicycling, and driving in the region. Additional materials for the campaign are available at www.LookoutTexans.org.

Natalie Bettger discussed the Metropolitan Transportation Plan Policy Bundles that were adopted as part of Mobility 2040. Staff plans to hold a workshop prior to the September 23, 2016, Surface Transportation Technical Committee meeting to go over the process to be eligible to receive transportation development credits as the local match for projects through adoption of policies within the bundle.

Marian Thompson noted that a Memorandum of Understanding (MOU) between Dallas-Fort Worth Regional Intelligent Transportation System partners has been developed. The MOU outlines the roles and responsibility of partner agencies with respect to the development of a multi-agency communication network for data and video sharing. Details were provided in Electronic Item 9.2.

Travis Liska announced an upcoming Sustainable Zoning Workshop scheduled for September 13, 2016. Discussions will focus on sustainable zoning that supports walkable places such as downtowns, historic main streets, and transit oriented developments which are critical to realizing improved places for walking and biking. Planning professionals from four cities in the region will present on their zoning codes. Details were provided in Electronic Item 9.3.

Kendall Wendling noted the North Central Texas Council of Governments is collaborating with military and community leaders for Joining Forces, which is a Joint Land Use Study to identify and recommend land-use strategies to preserve a military installation's ability to operate. Open Houses are scheduled August 23-30 in the communities near military facilities to officially kick off the study. Additional information is available at www.joiningforcesntx.org.

Carli Baylor highlighted upcoming public meetings in September. Details were provided at the meeting in Reference Item 9.11. Staff will present information related to the FY2016 and FY2017 Unified Planning Work Program modifications, the Regional 10-Year Plan, fleet funding opportunities, and marketing efforts for the DFW Connector Pilot Study.

Bailey Muller provided information regarding current air quality funding opportunities for vehicles. The Texas Commission on Environmental Quality recently opened the Texas Emission Reduction Plan Clean Transportation Triangle and Alternative Fueling Facilities Program. A total of \$17 million is available for entities that intend to build, own, and operate alternative fuel or natural gas fueling stations. Additional details were available in Electronic item 9.4.

Bailey Muller also discussed an electronic survey provided in Electronic Item 9.5 to gather feedback on regional idling efforts. The six question survey asks responders to indicate interest in various types of idle reduction initiatives and the types of resources of most interest. This information will allow staff to determine the direction of the Engines Off North Texas campaign.

Whitney Vandiver provided an ozone season update. As of the date of the meeting, the region has experienced 11 exceedance days compared to 20 in 2015. The current design value is 80 ppb. In addition, Ms. Vandiver highlighted Clean Air Action Day results and information from the June air quality workshop. She highlighted efforts of Air North Texas partners such as a Clean Air Action Day event by Dallas who organized a walk to lunch to the Dallas Farmers Market. Also, Dallas/Fort Worth (DFW) International Airport and Grand Prairie held challenges for their organizations. New partners include Cedar Hill, DFW International Airport, and Cedar Valley College. She reminded members to save the date for next year's Clean Air Action Day on June 23. Details were provided in Electronic Item 9.6.

Kimberlin To highlighted upcoming clean vehicle events. Specifically, she noted a Compressed Natural Gas Fueling Facility Safety and Inspection training scheduled for

September 6 and 7 at the University of Texas, Arlington. In addition, a National Drive Electric Week celebration is scheduled for September 17. Details were provided in Electronic Item 9.7.

Jodi Loza noted that the North Central Texas Council of Governments (NCTCOG) submitted comments to the United States Department of Justice regarding the Volkswagen Partial Consent Decree. Comments mostly focus on the environmental mitigation trust and environmental mitigation actions and expenditures that are included in the Partial Consent Decree Appendix D-2. Details were provided in Electronic item 9.8

Ken Bunkley discussed the potential lapse of Transportation Alternatives Program funds. In July, the Regional Transportation Council sent a letter to the Texas Transportation Commission regarding the potential funding lapse. The Federal Highway Administration extended the deadline to obligate funds by one month. Staff is working with the Texas Department of Transportation to obligate funds for four projects. Staff will continue to provide updates to members.

Sarah Chadderdon provided an update on public transportation in the McKinney Urbanized Area of Collin County. The Texoma Area Paratransit System stopped providing public transportation in McKinney and all of Collin County at the end of 2015. In March, as McKinney was undecided on whether to take action to directly receive federal funds for transit, the Regional Transportation Council approved the North Central Texas Council of Governments as an interim option to serve as direct recipient for funding in order to insure that funding for transit was not lost from the region. The City of McKinney has decided it is a better fit for them to serve this role and has moved forward to become a direct recipient of Federal Transit Administration funds. Updates will continue to be provided to members.

Brian Wilson highlighted the current edition of Mobility Matters, provided to members at the meeting. This edition features articles on the Fort Worth Transportation Authority's Master Plan. Additional copies are available upon request.

The current Local Motion was provided in Electronic Item 9.9 and transportation partner progress reports were provided in Electronic Item 9.10.

Dan Kessler introduced new NCTCOG staff present at the meeting: Mark Kinnaman, Amanda Long-Rodriguez, Donato Perez, Hilary Nguyen, and Christina Roach.

- 10. Other Business (Old and New): There was no discussion on this item.
- 11. <u>Next Meeting</u>: The next meeting of the Surface Transportation Technical Committee is scheduled for 1:30 pm on September 23, 2016, at the North Central Texas Council of Governments.

The meeting adjourned at 2:55 pm.



October 2016

A monthly update on activities of the Regional Transportation Council and the North Central Texas Council of Governments Transportation Department

Work on Arlington interchange moving along



Support columns have begun to rise in the shadow of Six Flags Over Texas as work continues on the highly anticipated interchange linking Interstate 30 and State Highway 360.

of Transportation In 2020, motorists will be able to drive from one highway to the other without exiting and sitting

through traffic signals. But first, the interchange must be completed. Currently, right-of-way acquisition is winding down, and utility relocation will be occurring along the SH 360 frontage roads, Ballpark Way, Road to Six Flags, Six Flags Drive and Avenue F, according to the Texas Department of Transportation.

Construction is now focusing on the new southbound frontage road for SH 360, its bridge crossing over IH 30 and structures for the directconnect ramps on the west side of the interchange, according to TxDOT. New drainage is also included in the area.

The next step is construction between the IH 30 main lanes, where direct-connect structures will be built. The Texas Transportation Commission awarded \$233 million, mostly from Proposition 1 funding, to jumpstart a project planned since the 1980s. The cloverleaf ramps are being replaced with more modern connections, which is expected to boost safety as well as mobility.

Lane closures are expected to be restricted to off-peak periods, and TxDOT is coordinating with major events in the Entertainment District to ensure access is maintained during construction.

For the latest information on detours and closures associated with the project and to sign up for email alerts, visit <u>www.keep30360moving.org</u>.

For more information about Local Motion topics, contact Brian Wilson at 817-704-2511 or <u>bwilson@nctcog.org.</u> Visit <u>www.nctcog.org/trans</u> for more information on the department

Calendar

October 5, 8:30 am TRTC Fort Worth Intermodal Transportation Center 1001 Jones St. Fort Worth, TX 76102

October 12, 10 am 35W Coalition Quarterly Meeting Courtyard Fort Worth at Alliance Town Center 3001 Amador Drive Fort Worth, TX 76244

October 13, 1 pm Regional Transportation Council Transportation Council Room 616 Six Flags Drive Arlington, TX 76011

October 14, 11 am DRMC

North Texas Tollway Authority 5900 W. Plano Parkway Plano, TX 75093

October 28, 1:30 pm Surface Transportation Technical Committee Transportation Council Room 616 Six Flags Drive Arlington, TX 76011



REGIONALNews

North Texas Xpress to link Fort Worth, Alliance, Denton



A new bus route is connecting downtown Fort Worth with the AllianceTexas area and Denton, providing an additional choice for frequent travelers of Interstate Highway 35W. The North Texas Xpress (NTX) was inaugurated September 26 and runs from the Fort Worth Intermodal Transportation Center to the Alliance Opportunity Center and the North Park & Ride before reaching the final stop by Apogee Stadium at the University of North Texas.

The route will also serve Tarrant County College's Erma C. Johnson Hadley Northwest Center of Excellence for Aviation, Logistics and Transportation at Alliance Airport.

Paul Ballard, president/CEO of the Fort Worth Transportation Authority, believes the NTX will be a great addition for Fort Worth residents who work in the Alliance area. "Employees drive that route every day, but now they have the choice of using that time catching up on email or just relaxing while someone else handles the driving," he said. "Students traveling to UNT or TCC for classes can get in a little extra study time by choosing public transportation."

The service, a partnership between FWTA and Denton County Transportation Authority, was officially celebrated during a kickoff event October 3, at the Fort Worth ITC. The first bus leaves the ITC at 6 am weekdays, and service concludes at 9 pm. DCTA is joining FWTA on the route to provide service every 90 minutes. Providing more regional bus service to more people is part of FWTA's objective with its Transit Master Plan, which was unveiled earlier this year.

"The North Texas Xpress falls in perfectly with our plans to serve more residents in our community and to work with partners to make it happen," Ballard said. "Branching out with this new route opens opportunities for anyone who lives in Fort Worth, the Alliance area or Denton."

The launch of NTX is the latest attempt by FWTA to improve service in rapidly growing Tarrant County. In August, the authority celebrated the groundbreaking of TEX Rail, a commuter rail project that will link Fort Worth with Grapevine and Dallas/Fort Worth International Airport beginning in 2018.

- Submitted by the Fort Worth Transportation Authority.

Government managers, staff invited to energy forum

The North Central Texas Stewardship Forum will host a day-long energy forum at 9:30 am October 26 at the West Irving Library. The forum will bring together local government, industry and regulatory leadership to discuss some of the region's most pressing energy challenges and innovative solutions. The forum will include keynote and panel speakers covering energy legislation, energy on campus, LED lighting, innovative partnerships, energy efficiency funding opportunities and more. Help plan for North Texas' energy future. Space is limited, so register today at www.nctcog.org/envir/registration.asp?

Plan's Transportation-AQ balance OK'd by USDOT

The US Department of Transportation recently ruled the Dallas-Fort Worth's long-range transportation plan complies with federal air quality regulations, allowing current and future projects to proceed.

Mobility 2040: The Metropolitan Transportation Plan for North Central Texas contains \$118.9 billion in transportation improvements to be made over the next 24 years. The plan, which the Regional Transportation Council approved in the spring, proposes spending roughly \$24 billion more than its predecessor, Mobility 2035 -2014 Amendment. The 2015-2018 Transportation Improvement Program may also proceed, according to the Department of Transportation. The TIP is a multiyear list of projects in the Dallas-Fort Worth area approved for federal, state and local funding. As the metropolitan planning organization for the 12-country Dallas-Fort Worth area, the RTC develops and implements transportation policies, projects and programs designed to improve mobility and air quality. The region's long- and shortrange transportation plans must comply with federal air quality regulations because 10 area counties are in nonattainment for ozone pollution.

REGIONALNews

NCTCOG extends MOU with corps of engineers

The NCTCOG Executive Board approved a \$500,000 extension to a memorandum of understanding (MOU) last month with the US Army Corps of Engineers (USACE) that has helped expedite numerous transportation projects in the region.

The agreement, which now runs through 2019, has led to a more efficient environmental permitting process, which has ultimately saved officials time and money, and has helped preserved the natural environment.

The agreement provides a dedicated staff member to review regionally significant transportation projects, helping them get to construction more quickly.

Under the MOU, which allows the corps employee to work directly with project teams, permits are processed in an average of two days.

Typical permitting time for the Fort Worth branch of the corps is 36 days.

This difference is due in part to the fact that the dedicated staff member can be brought into a project in its early stages to receive a good understanding of that project and its needs. This allows the USACE staff member to work with contractors and project teams from the beginning of the design phase to secure the most appropriate environmental permits for the projects.

Slight changes in the design of a project may result in a lessinvolved permit that takes days instead of months to secure, or no permit at all.

The agreement, which uses Regional Toll Revenue funding, has resulted in approximately 110 expedited permits for priority projects across the Dallas-Fort Worth area.

State Highway 360, the Horseshoe Project in Dallas, the DFW Connector and TEX Rail are among the projects that have benefited from this memorandum of understanding since it was first approved in 2008.

Transportation Resources

Facebook Facebook.com/nctcogtrans

Twitter Twitter.com/nctcogtrans

YouTube YouTube.com/nctcogtrans

Instagram Instagram.com/nctcogtrans

Publications NCTCOG.org/trans/outreach/ publications.asp

Partners

Dallas Area Rapid Transit DART.org

Denton County Transportation Authority DCTA.net

North Texas Tollway Authority NTTA.org

The Fort Worth Transportation Authority FWTA.org

> Texas Department of Transportation TxDOT.gov

By the Numbers 110

The approximate number of expedited environmental permits resulting from a memorandum of understanding with the US Army Corps of Engineers. The MOU is helping projects get built faster.

PUBLIC Involvement

Public can help update Access North Texas

NCTCOG staff members are updating Access North Texas, an ongoing effort to coordinate public, human-services and community transportation in the 16-county region.

This plan focuses on older adults, individuals with disabilities, lowincome individuals and transportation-disadvantaged individuals. Outreach meetings started in September in Hunt County and will continue through summer 2017. These meetings provide residents an opportunity to identify the transportation necessities in their counties and strategize how to meet the diverse transportation needs of all transit customers. For more information, visit <u>www.accessnorthtexas.org</u>.

NCTCOG participates in school-supply fairs

The NCTCOG Transportation Department participated in the 20th annual Dallas Mayor's Back-to-School Fair and the 11th annual Tarrant County Back-to-School Roundup in August. Staff members distributed information on bicycle and pedestrian safety and air quality initiatives to thousands of attendees at the events, which provided students and their families with school supplies and other essentials needed for the academic year. Children participated in hands-on activities and received educational items related to Look Out Texans, NCTCOG's regional safety campaign that encourages North Texans to watch out for one another while walking, bicycling and driving. Information on the campaign is available at <u>www.LookOutTexans.org.</u>

In addition, parents were provided with brochures about regional air quality initiatives, including the AirCheckTexas Drive a Clean Machine Program. AirCheckTexas helps vehicle owners comply with vehicle emissions standards by offering financial incentives to repair or replace vehicles and allows local residents to contribute to the regional air quality solution. For more information on AirCheckTexas, visit <u>www.nctcog.org/AirCheckTexas</u>

Prepared in cooperation with the Texas Department of Transportation and the US Department of Transportation, Federal Highway Administration and Federal Transit Administration. The contents of this report reflect the views of the authors who are responsible for the opinions, findings and conclusions presented herein. The contents do not necessarily reflect the views or policies of the Federal Highway Administration, the Federal Transit Administration or the Texas Department of Transportation.