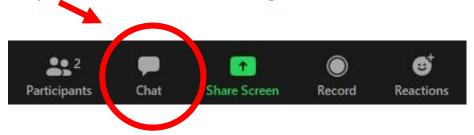
Welcome

The Southern Dallas County Transit Study Project Advisory Committee (PAC) meeting will begin shortly.

Please enter your name and organization in the chat box.



THANK YOU



North Central Texas
Council of Governments



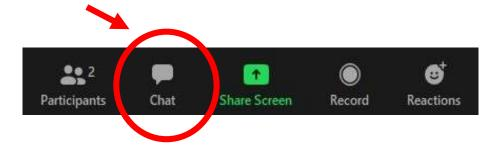




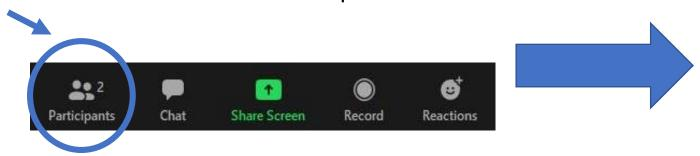
Welcome


Meeting Protocols

■ Please enter your name and organization into the Chat Box. You may also use this feature for questions and comments.



■ Participants are muted during the presentation. You may also use the Raise Your Hand feature for questions and comments.









North Central Texas Council of Governments (NCTCOG)

SOUTHERN DALLAS COUNTY TRANSIT PLANNING STUDY

PROJECT ADVISORY COMMITTEE (PAC) JULY 8, 2020





AGENDA

- Welcome/Introductions
- Study Purpose and Scope
- Current State of Transit in Dallas County
- Existing Freight Services
- Demographic Information and Market Analysis
- Next Steps



STUDY PURPOSE

- Develop a comprehensive approach for planning and strategic implementation of transit and mobility services in Southern Dallas County focused on:
 - Internal and regional connections
 - Increased transportation options and innovation
 - People and goods movement
 - Implementation strategies
 - Feasible funding options
 - Private sector participation

www.sdctransitstudy.com



STUDY AREA

Southern Dallas County

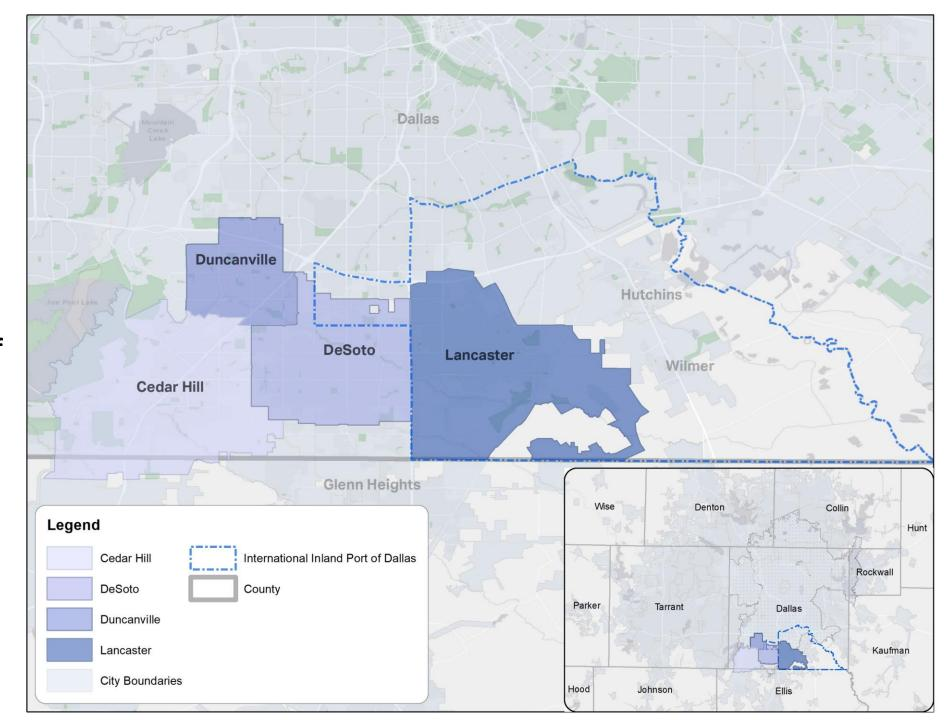
Cities:

- Cedar Hill
- Desoto
- Duncanville
- Lancaster

International Inland Port of Dallas

Transit Agencies

- DART
- STAR Transit
- * Cities requesting planning assistance



WHY THIS STUDY AND WHY NOW?

- Limited transit and mobility options in Southern Dallas County
 - Improve mobility within Southern Dallas County
 - First/last mile connections
 - Regional connections
- Growing job center of distribution centers, manufacturing operations, retail, higher education, medical and professional services
- Develop scenarios for near term implementation
- Opportunity to address impacts of COVID-19 on transportation in the area



STUDY PURPOSE

Public/Stakeholder Engagement

- Project Advisory Committee
- Public engagement via partner agencies

Comprehensive Transit Needs Assessment

- Existing transit systems/planned improvements
- Transit service needs and market assessment

Scenario Development and Evaluation

- Ranging from minimum improvement to maximum visionary
- Focused on near-term solutions
- Conceptual Cost Development

Funding Plan

- Identify full range of revenue sources
- Provide input on legislature-enabled funding sources

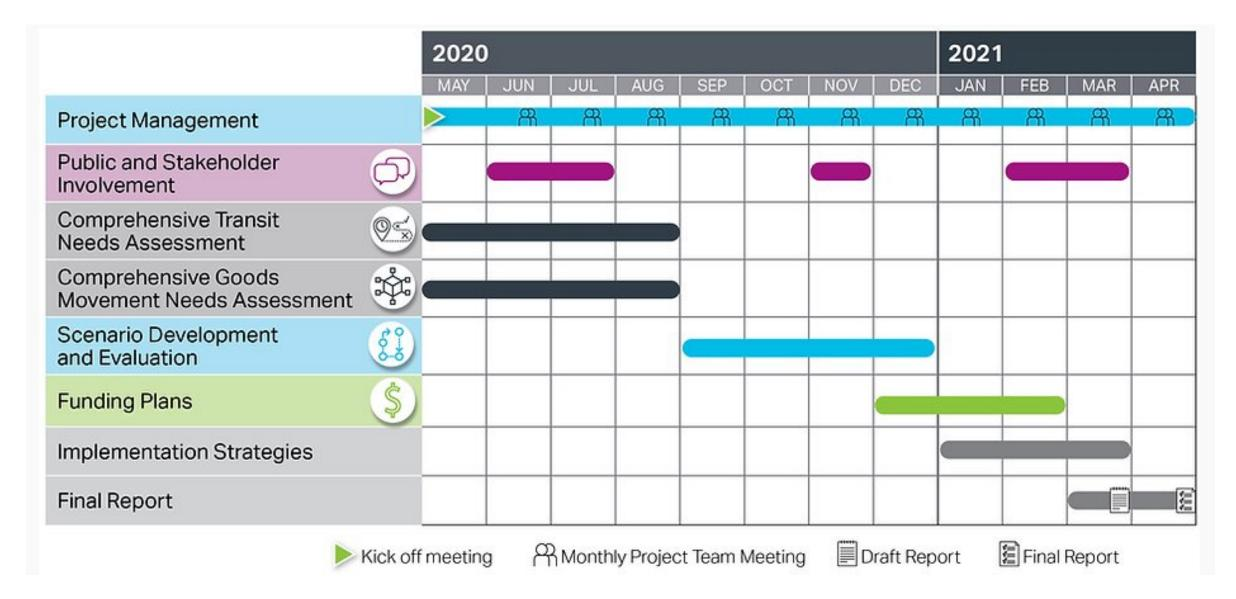
Implementation

- Strategy for governance structure
- Any strategies for consideration by Legislature

- 12 Month Schedule
- October 1 Deadline for Texas Legislature Input
 - Funding
 - Implementation



SCHEDULE





PUBLIC ENGAGEMENT

- PAC Meetings
- Public Meetings
- Project Website and Social Media
- Online Survey
- Visioning Workshop
- Transit Funding and Governance Workshop







WHAT IS THE ROLE OF THE PAC?

- Provide input on project plans and approach
- Provide ongoing guidance throughout the study
- Provide strategic direction
- Inform the community about the project







QUESTIONS TO CONSIDER

— What are the top three mobility issues in the Southern Dallas County area?

— Where do mobility gaps and challenges occur?

— How would you define success for the project?



RECENT STUDIES / TRANSPORTATION MANAGEMENT ASSOCIATION

City Plans

- Cedar Hill Comprehensive Plan, 2008
- DeSoto Comprehensive Plan, 2015
- DeSoto Strategic Public transportation Planning Study, 2011
- Duncanville Comprehensive Plan, 2012
- Duncanville Mainstreet Plan
- Lancaster Airport Sector Plan and LanPort Zoning District and Development Standards, 2008

International Inland Port of Dallas Plans

- Southern Dallas County Infrastructure Analysis, 2012
- International Inland Port of Dallas (IIPOD) Update, 2015
- IIPOD Competitive Assessment and Opportunities Study task 1: Existing and Projected Cargo Volumes

Dallas Regional Chamber

Southern Dallas Inland Port Employer and Employee Survey

NCTCOG

- Regional On-Board Survey, 2014
- UNT Dallas Area Context Sensitive Transportation Study, 2011







ACCESS NORTH TEXAS

2018 Plan Background & Strategy

Identify strategies to improve transportation access for seniors, individuals with disabilities, and individuals with lower incomes

Specify strategies to increase efficiency, eliminate duplication, and mitigate risk

Meet federal and state requirements

Approved by the Regional Transportation Council in March 2018

Access North Texas Plan Recommendations

Availability	Affordability
Address Gaps in Service	Increase affordability of fares for individuals most in
Explore non-traditional ways to deliver public	need
transit	Integrate transit funding
	sources
Simplicity	Advocacy
Improve seamlessness for	Recruit influential
regional trips	Recruit influential champions for public transit
•	

www.AccessNorthTexas.org



ACCESS NORTH TEXAS

Dallas County Strategies

Assess community needs

Expand service

Expand transit for underserved populations

Utilize local partnerships

Improve coordination between providers

Continue travel training

Continue targeted marketing

Embrace a nowrong-door approach Integrate funding for efficient, affordable transit

Work with 2-1-1

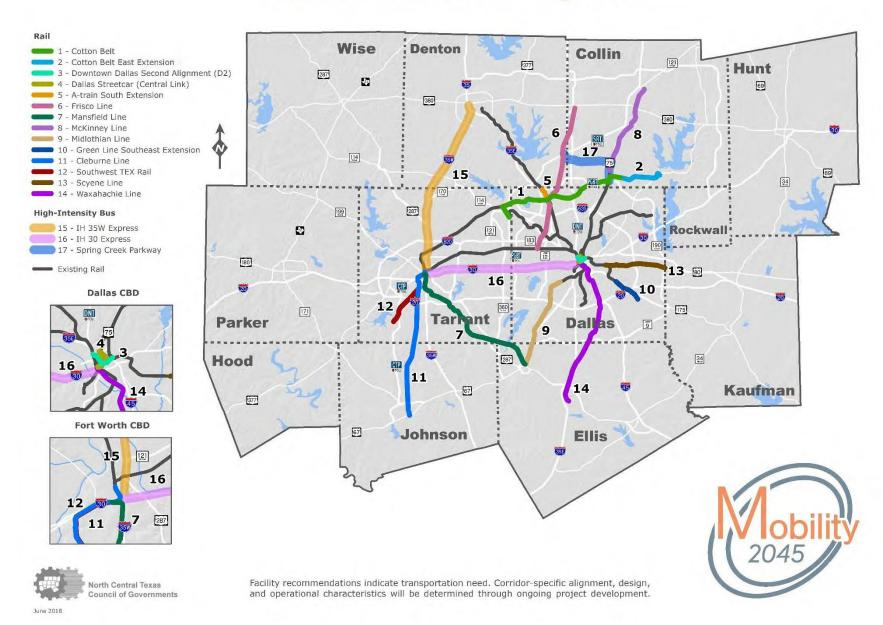
Provide transit information in multiple languages

Support champions of public transportation

Increase accessibility of bus stops and paths to transit

MOBILITY 2045 TRANSIT RECOMMENDATIONS

Transit Corridor Projects



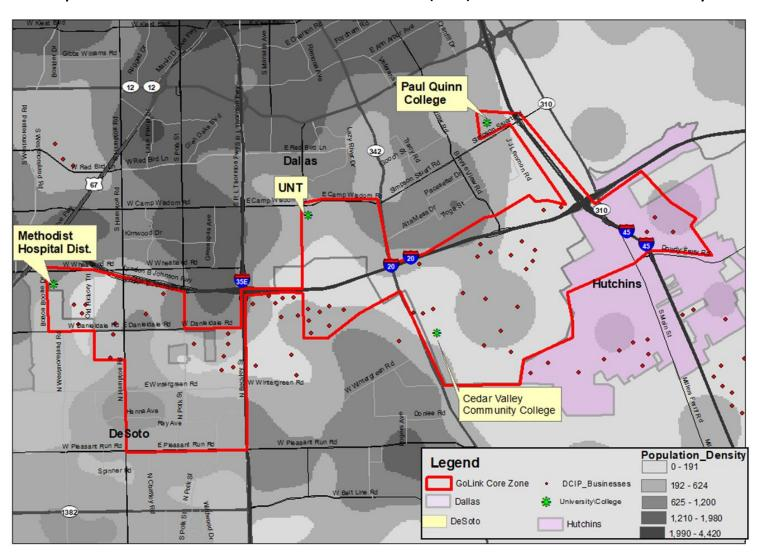
- Formed in 2018 to provide transportation opportunities throughout the Inland Port
- Membership formed by employers, developers, building owners and local governments from the services
- Funded through a one-time NCTCOG CMAQ grant and membership dues
- Developing service planning options to address mobility needs in the Inland Port area



- Access to TMA services requires that any City be a dues paying member of the Inland Port TMA
- Businesses requesting access to Inland Port Transportation will also require dues paying member in the TMA

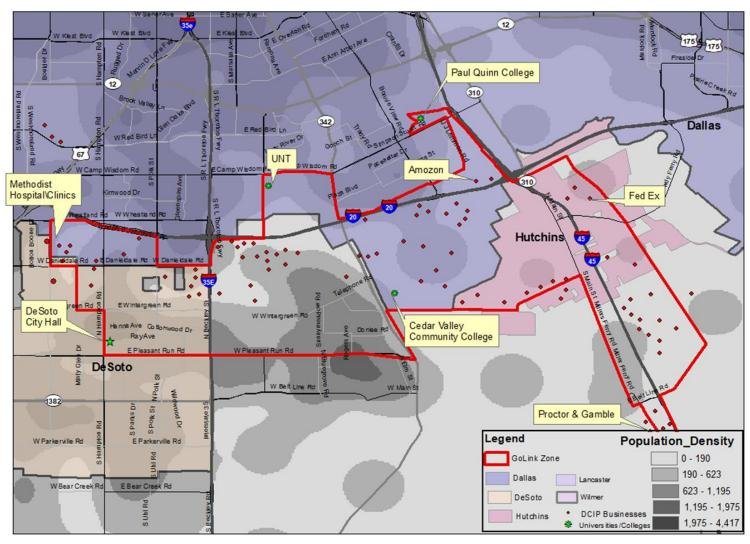


Option A: GoLink and Inland Port Rides(IPR) For Member Cities Only





Option B: GoLink and IPR for all Cities and Businesses





SERVICE PROVIDERS IN THE STUDY AREA







Fixed route, GoLink, light rail and express bus services in the area

www.dart.org

Fixed route and on-demand service in Desoto and Hutchins with connections to DART UNT-Dallas station

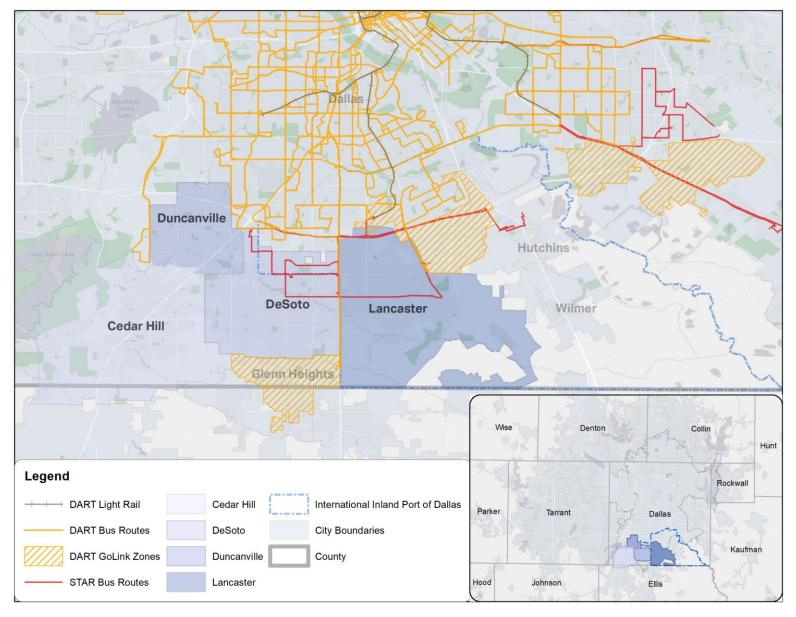
www.startransit.org

On Demand Service providing rides to work – connections at designated pick-up points are at the DART Ledbetter, Westmoreland, and UNT Dallas Stations.

www.unitedwayaccelerator.org/fell ows/southern-dallas-link/



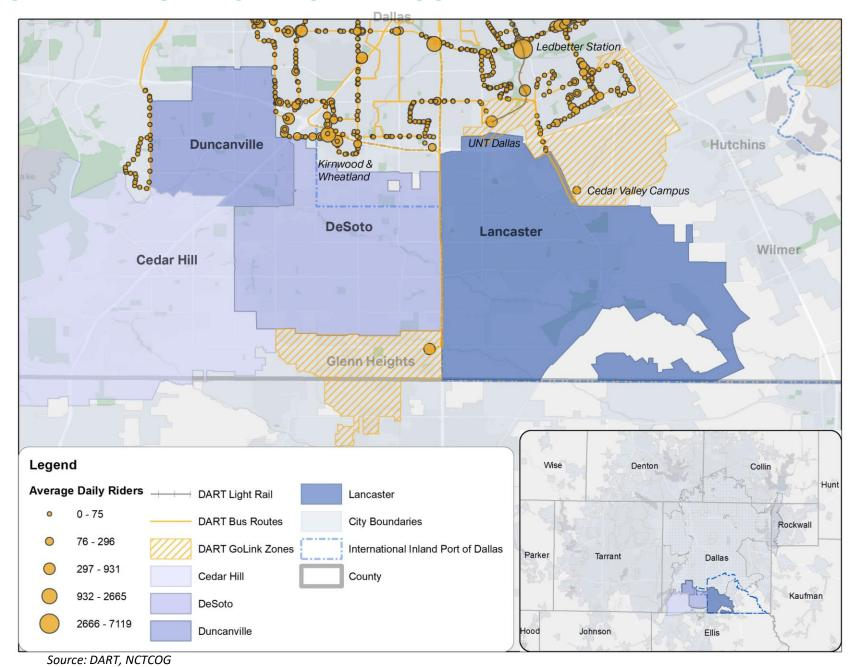
TRANSIT SERVICE IN THE AREA



Source: DART, STAR, NCTCOG

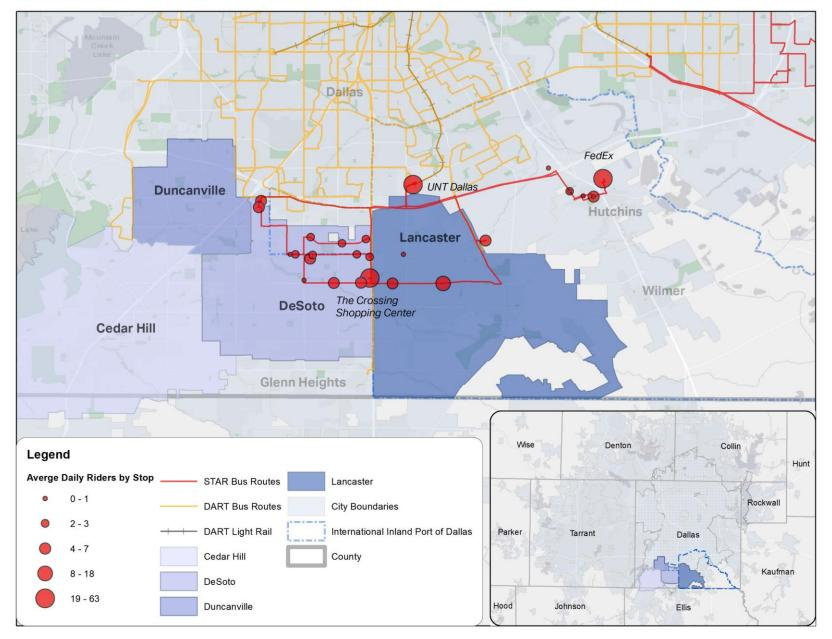


DART STOPS AND LRT STATION- BOARDINGS





STAR TRANSIT BUS STOPS - BOARDINGS

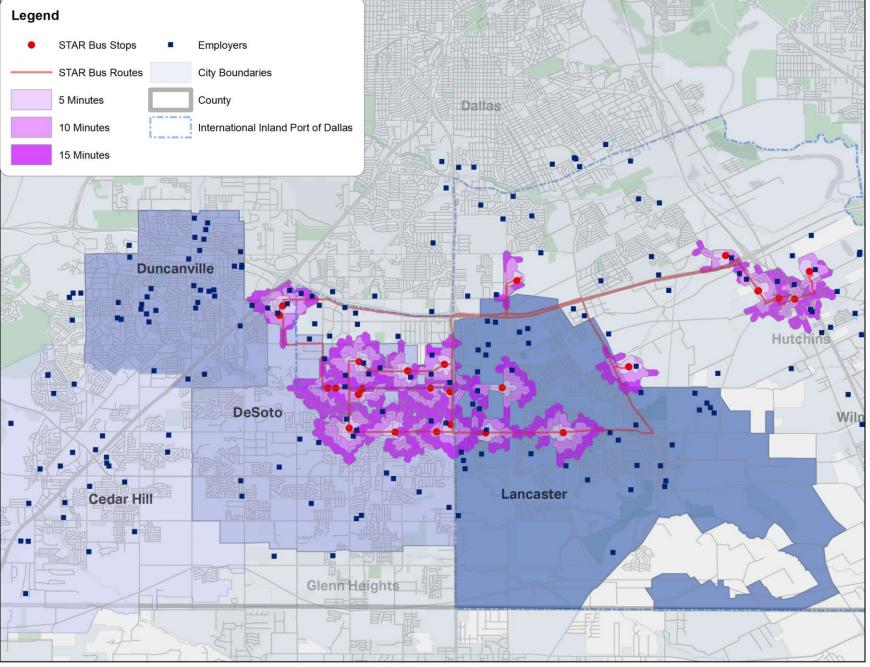




Source: STAR Transit, NCTCOG

STAR TRANSIT FIXED ROUTE STOPS WALKABILITY

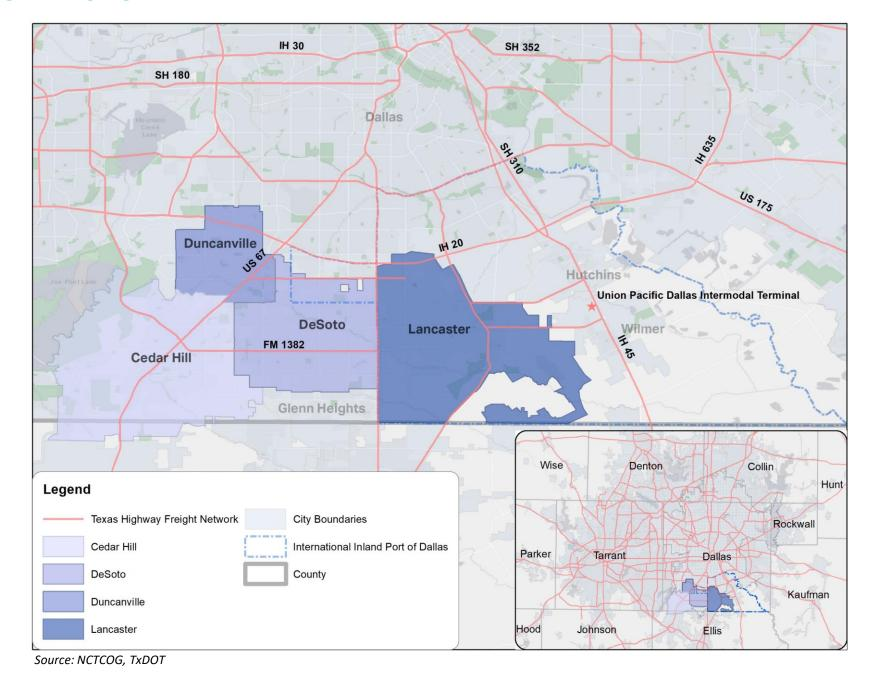
Top Ten Largest Employers within 15 min walk from Stops on	# Employees
Fixed Routes	p.o,cco
Methodist Charlton Medical Center	1,821
FedEx Distribution Center	750
Walmart Supercenter	600
Kohl's eFulfillment Center	400
Solar Turbines Inc	350
City of DeSoto	350
Oak Creek Homes	280
Cedar Valley College	260
Diab	240
Williamsburg Village Nursing Center	210



Source: STAR Transit, NCTCOG

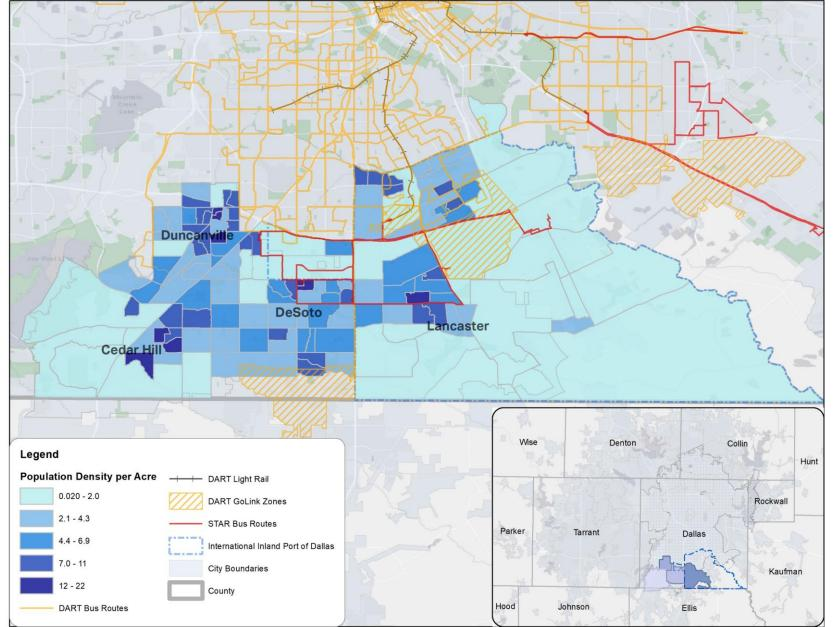


FREIGHT SERVICES



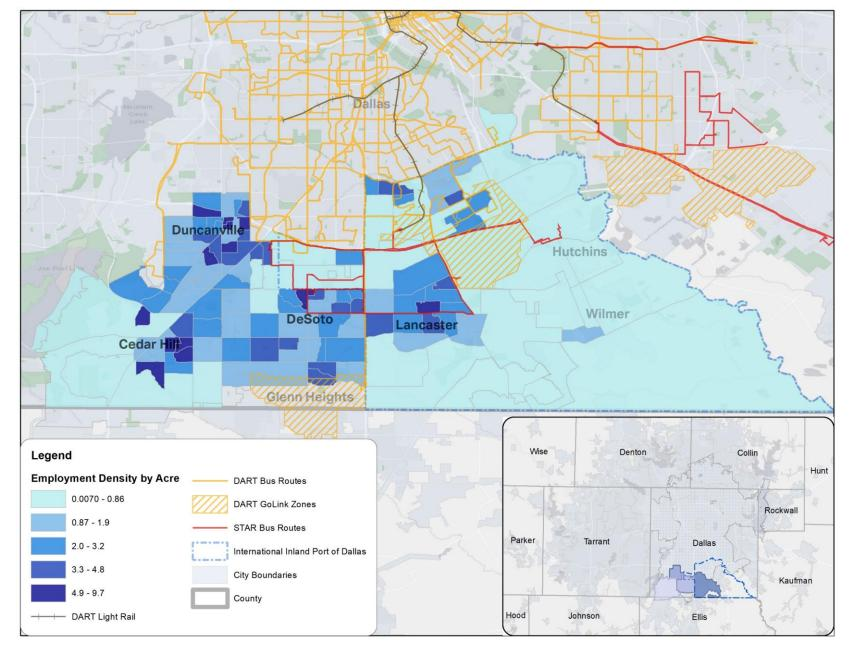


POPULATION DENSITY





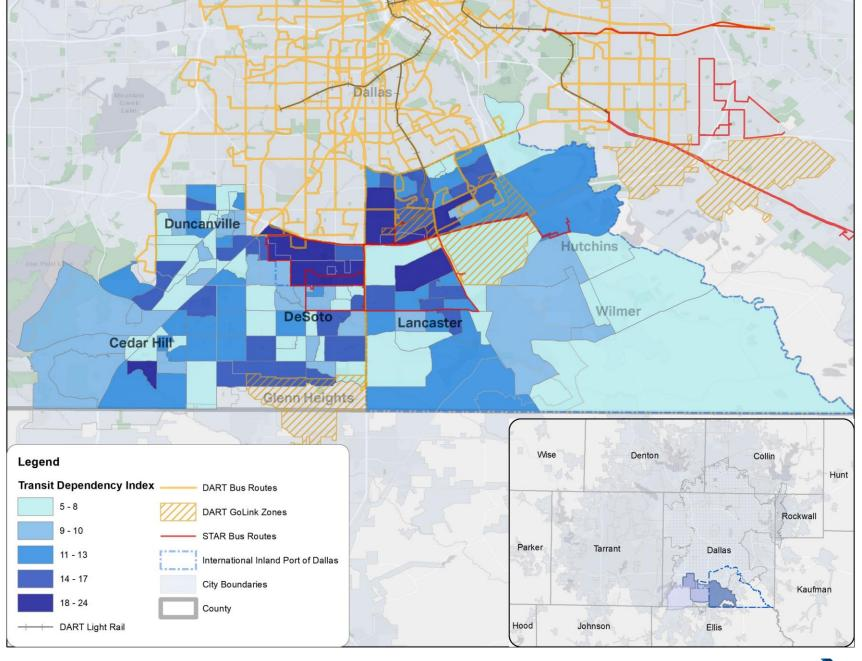
EMPLOYMENT DENSITY





TRANSIT DEPENDENCY INDEX

- Overlays U.S. Census demographic data:
 - Youth PopulationUnder 24
 - Elderly PopulationOver 65
 - Persons with income below poverty
 - Persons with a disability
 - Households with no vehicle access

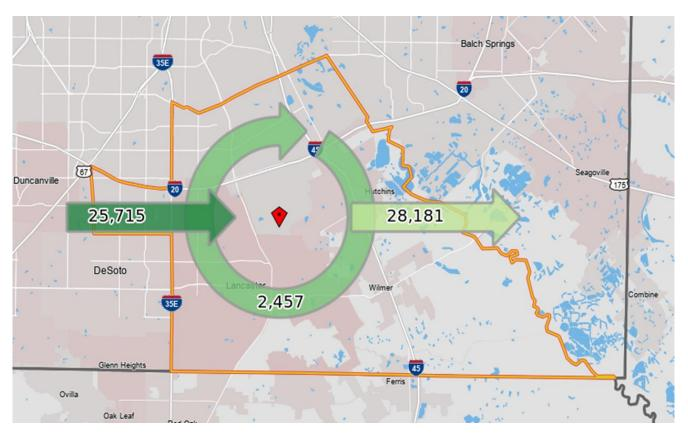




TRAVEL PATTERNS

Inflow/Outflow Job Counts in 2017





Source: NCTCOG, US Census Bureau LEHD 2017



TYPES OF MOBILITY IMPROVEMENTS

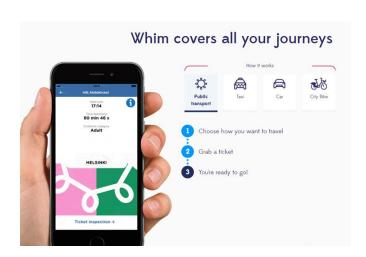














IMPACTS of COVID-19

- Potential for less transit demand
 - Fewer total trips generated
 - Social distancing concerns
 - Greater use of technology
 - Less roadway volume (less congestion)
- Possible funding implications
 - Less sales tax generated
 - Less motor fuel tax generated
- Possible land use implications
- Long-term implications unknown

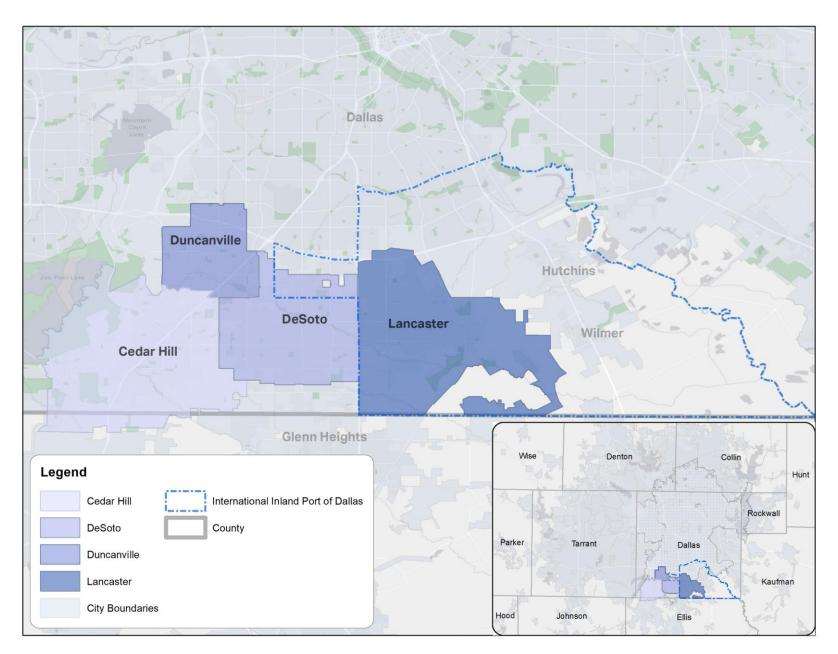


NEXT STEPS

- Comprehensive Transit Needs Assessment
 - Existing Conditions
 - Market Analysis
- Goods Movement Needs Assessment
- Public Meeting in August
- Online Survey in the Fall
- Next PAC Meeting Fall/Winter



QUESTIONS & OPEN DISCUSSION





THANK YOU!

www.sdctransitstudy.com

