Trinity River National Water Trail Task Force

May 16, 2022





Welcome and Introductions

- Thanks for attending!
- Please introduce yourself in the chat box.
- Please mute your line.
- Unmute your line when you would like to speak during question and discussion time.
 - We will also watch the chat box for questions





Meeting Agenda

- 1. Welcome and Meeting Purpose
- 2. State of the Trail
 - Status of Launch Sites. Teresa Patterson, Dale Harris, & Steve Smith, Trinity Coalition
 - Update on Grand Prairie Launch Site. Duane Strawn, City of Grand Prairie
 - Dedication of the National Water Trail on National Trails Day. - Teresa Patterson, Dale Harris, & Steve Smith, Trinity Coalition
 - Corporate Sponsored River Cleanups. Teresa Patterson, Trinity Coalition
- Trash Free Texas Pladdling Initiative. Crysta Guzman, NCTCOG
- 4. Task Force Roundtable
- 5. Upcoming Opportunities








Launch Site Update: City of Grand Prairie's Belt Line Road Launch









5/3/2022

Salcedo Group Inc.

Conceptual - Estimate of Probable Cost

Trinity Canoe Launch - Beltline Rd.



DESCRIPTION	UNITS	QUANTITY	- 1	Unit Cost		Item Total
Driveway						
6" Thick 4500 PSI Reinforced Concrete Driveway	Sq. Yd	1500	\$	76.00	\$	114,000.00
Gravel Surface	Sq. Yd	720	\$	24.00	\$	17,280.00
6" Thick Reinforced Concrete Walk	Sq. Yd	153	\$	62.00	\$	9,486.00
Remove Tree	Each	10	\$	939.00	\$	9,390.00
Bermuda/St. Augustine Grass Block SOD	Sq. Yd	1500	\$	9.00	\$	13,500.00
Reinforced Concrete Type 6 Retain Wall	Cu. Yd	50	\$	722.00	\$	36,100.00
Parking Striping (4" Thermostatic lane marker)	Lin. Ft	200	\$	2.00	\$	400.00
Project Construction Sign	Lumpsump	1	\$	1,739.00	\$	1,739.00
Pedestrian Light Foundation	Each	4	\$	1,208.00	\$	4,832.00
Pedestrian Light Pull Boxes	Each	4	\$	731.00	\$	2,924.00
Canoe Stairs						
Gabion Structure w/ Tieback, & Mattress	Cu. Yd	300	\$	300.00	\$	90,000.00
Stairs and Ramp	Sq. Yd	100	\$	80.00	\$	8,000.00
Handrail	Ln. Ft.	150	\$	140.00	\$	21,000.00
Traffic Railing	Ln. Ft.	180	\$	220.00	\$	39,600.00
Unclassified Excavation (On Site)	Cu. Yd.	2000	\$	12.00	\$	24,000.00
Launch Pad						
Sheet Pile Wall (24 ft. Sheet)	Ln. Ft.	60	\$	500.00	\$	30,000.00
Launch Pad (10" thick reinforced conc pavement)	Sq. Yd.	20	\$	93.00	\$	1,860.00
				Subtotal	\$	424,111.00
25% Contingencie					\$	106,027.75
	Design, Survey,	C 1 1 !	۸ ما د	ministration	ć	63,616.65



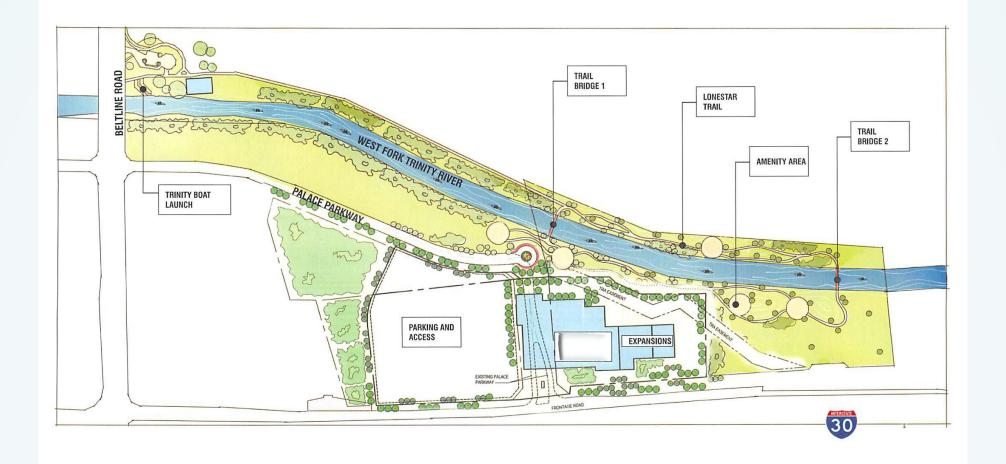
130 BELTLINE PARK RENDERINGS

CONCEPTUAL DESIGN/ PLANNING EXHIBITS

FEBURARY 25, 2022

OMNIPLAN





REVISED NORTH SITE PLAN



BOAT LAUNCH RENDERING

OMNIPLAN GRAND PRAIRIE



TRAIL BRIDGE 2 RENDERING

OMNIPLAN GRAND PRAIRIE



Trinity River National Water Trail

- One of 33 in the nation
- https://www.nps.gov/subjects/nationaltrailssystem/n ational-water-trails-system.htm
- Select "Find Your National Water Trail" up pops 33 lcons



130.00 mi State: TX

Select Trinity River Paddling Trail





TEXA

Trinity River Paddling Trail



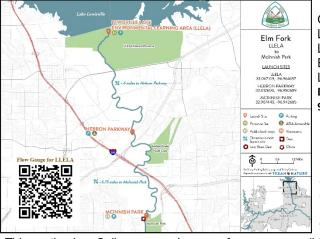
The Trinity River Paddling Trail consists of 130 miles of river accessed by 21 official launch sites. The paddling trail traverses 9 municipalities including Dallas and Ft. Worth, and is located in the middle of America's 4th largest metro area with a population of 7.5 million people. Over 5 million people live within 30 minute drive of the trail.



Paddling Trail Status February 2022

- Currently 20 out of 21 launch sites are open.
 - Two launch sites are getting difficult to use.
- ► All but 2 sections are 4-6 mile in length
 - One 12 mile section
 - One 24 mile section
- Plans are in the works for three new launch sites
 - Beltline Rd. in Grand Prairie
 - Veridian Lake Development in Arlington
 - Riverside Park in Fort Worth

Trinity River Paddling Trail Lewisville Lake Environmental Learning Area



Current location: LLELA Lewisville Lake Environmental Learning Area DD: 33.067109° -96.964697°

Next Take-out:
Hebron
Parkway Rd
~6 miles /
~ 2.5 hrs
DD: 33.012600° 96.950689°

This section has Cell coverage. In case of emergency call 911. River section LLELA to Huffines Park at Hebron Parkway, Lewisville

River conditions: this section of the river starts out with shallow fast moving current. Downstream the river widens and slows. Hazards: please watch for fallen trees that can go completely across the river.

http://www.playlewisville.com/





NATIONAL WATER TRAIL

For more information: https://trinitycoalition.org/





Paddling Trail Status February 2022

- Trinity Coalition is the recipient of the following awards regarding Beatification and Maintenance of local parks, rivers and streams, 2 awarded recently:
 - Texan by Nature Conservation Wrangler
 - Green Source DFW 2021 Green Project of the Year
 - Keep Grand Prairie Beautiful 1st place Water based cleanup tonnage
 - Volunteer Group of the Year, City of Dallas Parks
- Two launch sites need a long term plan for replacement:
 - McInnish Park Boat Ramp –Temporarily repaired
 - River Legacy plan to use Viridian canoe and kayak launch
- Two launch sites need immediate attention:
 - ► Loop 12 Boat Ramp closed for safety concerns
 - Moore Park still usable but overgrown







Paddling Trail Status May 2022

- Trinity River cleanups:
 - ► This spring we've had four corporate sponsored river cleanups. 20 to 40 people each.
 - Trinity Coalition created a standard practice / program document for river cleanups.
 - We plan to support corporate sponsored cleanup throughout the summer.
- Trinity Coalition is planning grand opening ceremonies for the national Water Trail
 - Planning meetings have started with Lewisville.
 - Dallas, Fort Worth and Irving are interested.
- Beautification and maintenance letters sent out to Dallas, Fort Worth, Irving, and Lewisville.
 - Lewisville is interested and reviewing our proposal
 - Arlington responded they will do their own cleanups.
 - Carrollton will follow Dallas's plan.







Paddling Trail Usage May 2022

- Trinity River National Water Trail
 - The trail has been usable for 9 months straight, mid-July 2021 to early May 2022.
 - In early spring 2022 Texas Canoe and Kayak Racing Association conducted a canoe and kayak race from Hebron Parkway to California Crossing Park.
 - All sections are clear and passable of any downed trees and log jams.
 - One large trash jam has not yet been cleared.
 - It is located at the mouth of Joe's Creek and the Elm Fork.
 - TRNWT notified the local cities that we offer a volunteer program to help cleanup the launch sites.

Ready to Launch!

Hebron Parkway Launch November 2021







TC Web Site Tools / Interactive Map



River Legacy Park

description

Trail Section Location: River Legacy Park, Arlington, TX. Collins Street entrance: 3020 N. Collins St., Arlington, TX 76006. Latitude / Longitude DD: 32.788243° -97.100328°

Directions to Trail:

Take the Collins St exit off I-30. Turn North on Collins St. Continue North on Collins St.

The entrance to the Park will be on your left after Green Oaks Blvd.

Launch Parking and ramp is on your left ~1000ft from the park entrance.

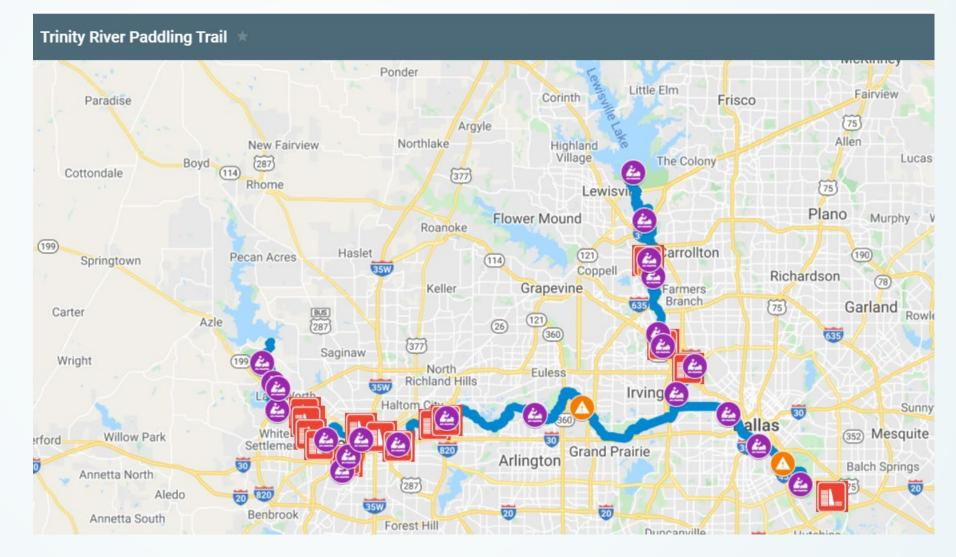
Launch Description: Long gentle slope to a concrete boat ramp.

Distance and Take-out: 24 miles, the take-out is Trammell Crow Park.

Trail Description: The put-in is boat ramp at River Legacy Park. This is a winding river with moving water - some small rapids & riffles. Mostly gravel bottom. The take out is a concrete boat ramp. River Gauge:

https://trinitycoalition.org/river-legacy-

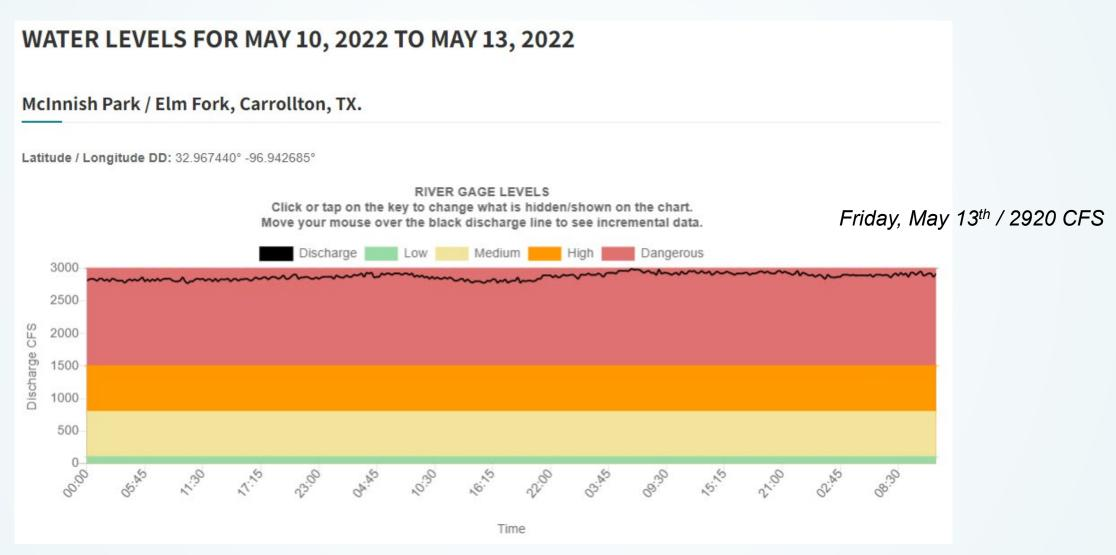
park-west-fork-arlington-tx







TC Web Site Tools / Water Levels





Interfacing with the Paddling Public

- Trinity Coalition maintains 4 social media sites:
- Trinity Coalition Web Site
 - Interactive map / water levels / interactive dialog
- Trinity Coalition Facebook Page / trail information and status.
- Trinity River Paddling Trail Association FB Group Page / 1,900+
 - Multiple paddling clubs follow us / 12,000+
 - Constant dialog about the paddling trail;
- Trinity Coalition Meetup page / 4,000 paddlers
 - Event scheduling and reservations
 - Communication and feedback









Paddle Trail / Future Goals

- Identify funding for and add 3 or 4 new launch sites on the main trail
- Identify funding for and add 2 or 3 new launch sites on the West Fork.
- Create a multi-year improvement program with each city.
- Create a volunteer beautification program with each city.
- Extend the trail to Lake Ray Roberts through Lake Lewisville and the Greenbelt Park.
- Identify area creeks and tributaries launch points and safety data for each.
- Researching a way to mitigate Lock & Dam 1 in southern Dallas.







Community Showcase: Trash Free Texas: Recreation and Litter Cleanup Pilot Program







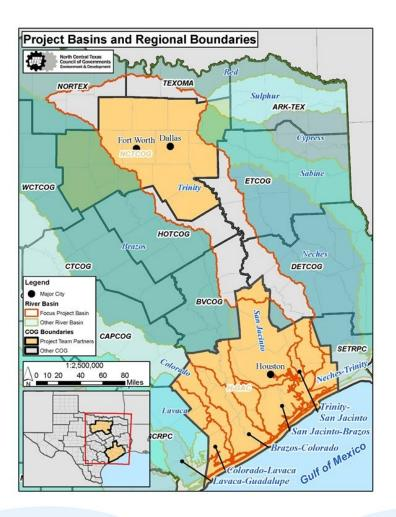
Trash Free Waters Project

Project Partners and Regions:











Trash Free Waters Project

Tasks and Goals of the Trash Free Waters Project:

- Promote the use of the Trash Free Texas (TFT) website statewide www.trashfreetexas.org
- Increase the <u>Adopt-a-Spot</u> cleanup locations on TFT from as many entities as possible
- Compile a Local Government Trash Reduction and Educational <u>Toolkit</u> on the TFT website
- Develop a toolkit for new, engaging litter cleanup activities



What is plogging, plalking, pliking and pladdling?

- Plogging = picking up litter while jogging
- Plalking = picking up litter while walking
- Pliking = picking up litter while hiking or biking
- Pladdling = picking up litter while paddling
- The objective is to exercise while making your surroundings litter-free.
- You don't need a big cleanup event to make a difference, you can start incorporating picking up litter into daily activities!



1) Educational Pladdling Signage for Parks and Launch Points

Option 1



Option 2





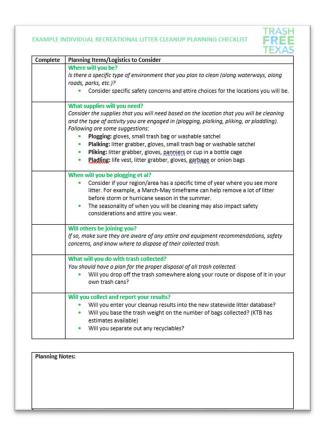
2) QR code "How To" Instruction Sheet





3) Plogging/Pladdling Campaign Toolkit:

- Planning Your Event
 - Cleanup event checklists for plogging/pladdling
- Promoting Your Event
 - Social Media Toolkit
 - Plogging/pladdling "How-To" Guides
- Hosting Your Event
 - Event sign-in sheets, safety info, volunteer certificate, day of checklist
- Results
 - Tracking and reporting, Texas Litter Database
- Finding Partners
- Promoting Success






- 3) "Pladdling" Campaign Toolkit:
 - Promoting Your Event
 - Pladdling How-To Guides



are large enough for the job. Some perfer mesh or onion bags over

sity Drive, San Marcos, TX 78666, 517, 245, 7376, Contact@trachfreeteyas.or





Plogging Toolkit & Resource Pilot

- We're looking for volunteers to help us test and pilot these resources!
- Who: Local governments, KTB Affiliates, paddling or recreation groups
- **Pilot Period:** May September 2022
- Feedback Survey: https://www.surveymonkey.com/r/ZC8W2H9
- Feedback Deadline: October 1, 2022

Contact Crysta Guzman, cguzman@nctcog.org.



Let's Get Social!

- The Trash Free Texas team is now posting regularly to Facebook, Twitter and Instagram!
- Follow us on social media and tag @trashfreetexas on your litter cleanup posts!
 - <u>https://www.instagram.com/trashfreetexas/</u>
 - https://www.facebook.com/TrashFreeTexas
 - https://twitter.com/TrashFreeTexas







Contact | Connect

Crysta Guzman

Environment & Development Planner II North Central Texas Council of Governments cguzman@nctcog.org 817.695.9107

Kendall Guidroz

Planner Houston-Galveston Area Council Kendall.Guidroz@h-gac.com 713.993.2469

Cassidy Campbell

Program Manager North Central Texas Council of Governments ccampbell@nctcog.org 817.608.2368

Trash Free Texas

www https://www.trashfreetexas.org/

https://www.instagram.com/trashfreetexas/

https://twitter.com/TrashFreeTexas

https://www.facebook.com/TrashFreeTexas

NCTCOG's Trash Free Waters Project Webpage

www https://nctcog.org/trashfreewaters

H-GAC Trash Free Waters Project Webpage

www https://www.h-gac.com/water-outreach-andengagement/trash-free-texas



Task Force Roundtable

Please raise your hand and unmute yourself to contribute to the roundtable discussion.

Discussion Items:

- 1. Determining ongoing Task Force representation from partner communities and organizations.
- Ribbon-cutting ceremonies and paddling events at additional communities along the National Water Trail.





Upcoming Events & Opportunities

INPUT NEEDED: Name and Branding for the Fort Worth to Dallas Regional Trail

A Public Feedback Forum is now open for individuals to choose from two proposed trail names and logos! Respondents can also identify trail destinations of interest. The Forum can be accessed at: FortWorthtoDallasTrail.com.

Public Feedback Forum will be open through late May. Questions and additional feedback may be directed to Shawn Conrad at SConrad@nctcog.org.

VOLUNTEERS NEEDED: Community Showcase for August Meeting

Seeking suggestions and volunteers to present a Community Showcase for our next meeting. If interested, contact Jai-W Hayes-Jackson at Jhayes-Jackson@nctcog.org.





Contact | Connect

Dale Harris

Trinity River Paddling Trail Chair Trinity Coalition dale@trinitycoalition.org 972.814.2633

Jai-W Hayes-Jackson

Environment & Development Planner North Central Texas Council of Governments JHayes-Jackson@nctcog.org 817.695.9212



Facebook.com/TrinityRiverCoalition



Meetup.com/DFWPaddlesports

TrinityCoalition.org

www

NCTCOG.org/Envir



