

Outline



- Why we formed
- About the Texas Census Institute
- Census Operations
- About LUCA (Local Update of Census Addresses)
- Audience Feedback

Nationwide, Census Impacts





Money

Influences roughly \$2.8 trillion in federal funds



Representation

Determines apportionment and district boundaries



Planning & Research

Identifies local needs and evaluates impact



Advocacy

Addresses policy gaps for underserved populations

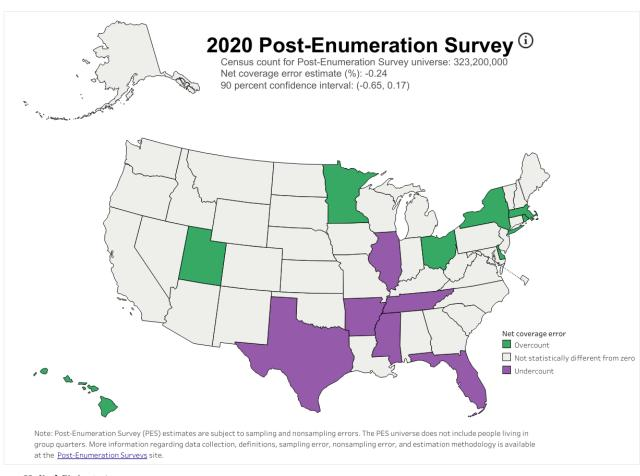


The decennial census helps Congress to distribute *billions of dollars* in federal funding, grants and support for:

- schools,
- hospitals,
- roads,
- public works and infrastructure, and
- other projects.

2020 Census Undercount





Texas Census Count for PES 28,540,000

Texas Undercount (Net Coverage Error)

-1.92%

Texas Undercount (Population)

547,968

Texas 90% Confidence Interval

(-3.27, -0.57)

U.S. Department of Commerce u.s. CENSUS BUREAU CENSUS, GOV Source: U.S. Census Bureau, 2020 Post-Enumeration Survey (May 2022 release)

Implications of the Undercount



Texas Census Undercount cost Texas

1 seat in the U.S. House of Representatives.

In 2020, Census data was used to distribute

\$150.3B to Texas.

Then,

Texas would lose \$24.9B in federal funds during the decade.

Who We Are



Texas Census Institute

The Texas Census Institute (TxCI) is a nonprofit organization that conducts research, shares information, and engages cross-sector partnerships to engender census participation from all Texans.

Mission

Through research, partnerships, and educational initiatives deliver independent, nonpartisan, data-driven, and trusted census policy guidance and encourage census participation, helping to drive a strong economy and sustain healthy communities so all Texans can enjoy a great quality of life.

Texas Census Institute



Texas Census Institute focuses on three pillars to accomplish our mission and increase support, participation, and accuracy of the census.

- → Research
 - ◆ How census data and the undercount impacts our resources, as well as how more accurate (i.e., complete) census data could enrich our economy, infrastructure, water supplies, school and health care systems, and improve life for at-risk populations.
- → Education & Advocacy
 - ◆ An informed and engaged community is key to a successful census. TxCl provides independent, nonpartisan research data to community stakeholders from elected officials to nonprofits and community activators helping them be well-informed regarding the importance of the census and educating them in the many ways that census data impact their quality of life.
- → Regional Partnerships
 - ◆ TxCl works with community leaders and policymakers around the state to share information and activate business and community leaders.

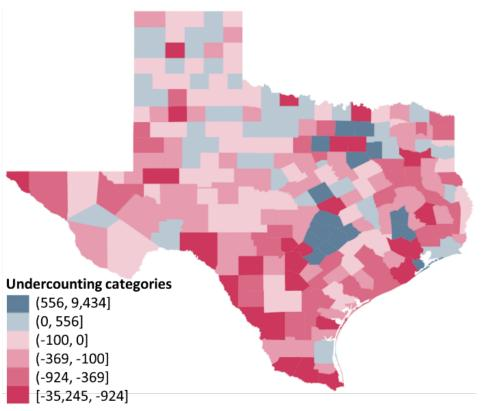
Child Undercount Research

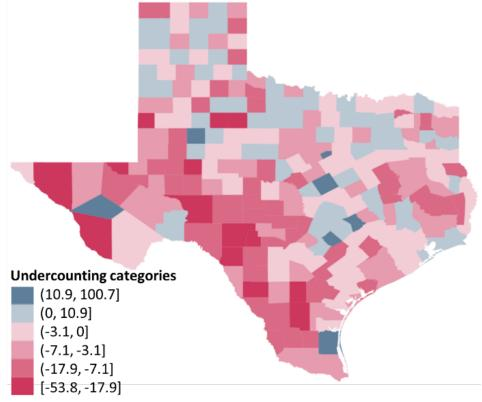


Figure 2 Net child undercount in Texas counties

a) Net child undercount (number)

b) Net child undercount rate (%)







Motivation



Potential Solutions

Improve Census Operations



- Maximize Census Self-Response
- Improve Quality of Nonresponse Follow-Up Data
- Continuous Modernization of Geographic Resources
- Continued Work on Administrative Records to Supplement Census
 Operations
- Continued Updates and Improvements of Master Address File
- Improvements to Major Census Coverage Evaluation Methods



Local Update of Census Addresses (LUCA)

What is LUCA?



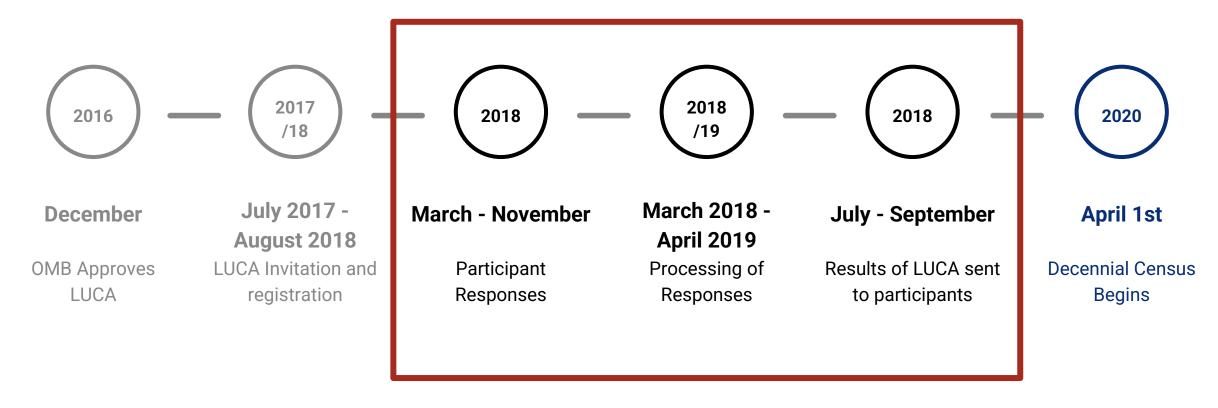
"LUCA is a voluntary, once -a-decade, opportunity for tribal, state, and local governments (including DC and Puerto Rico) to review and update the Census Bureau's address list prior to the decennial census."

By participating in LUCA, addresses updates occur in the form of:

- >corrections,
- ➤additions, and/or
- > deletion

LUCA and the Decennial Census Timeline

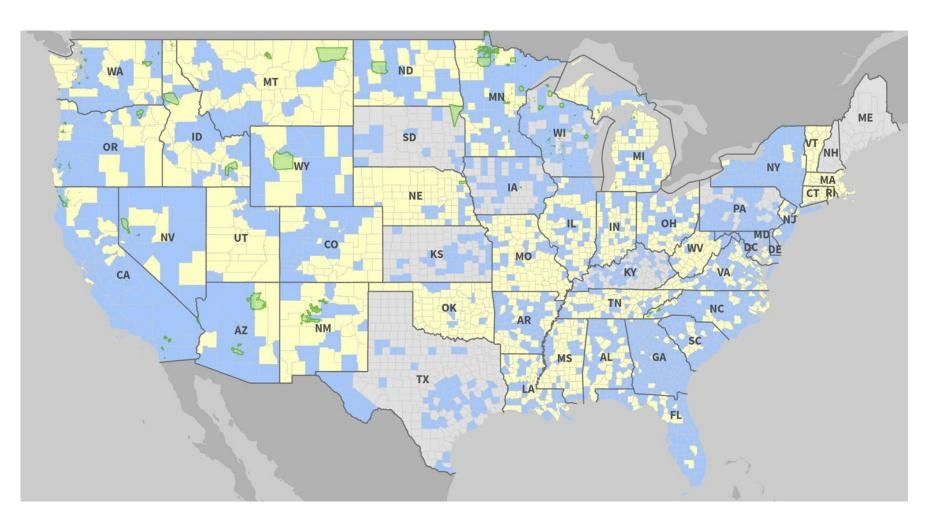




Local Government LUCA Participation

Who participated in LUCA?





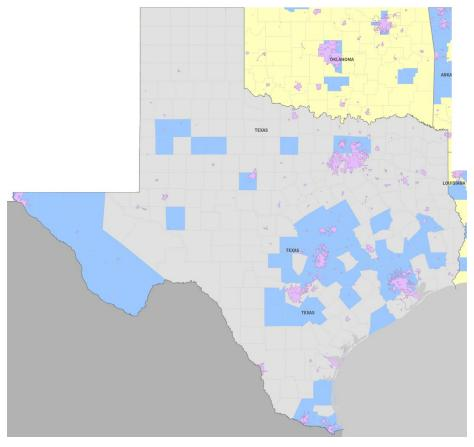
- Federally recognized tribes with a reservation and/or off reservation trust lands
- States
- Counties and Municipios (Puerto Rico)
- Incorporated Places (cities, towns, boroughs, or villages)
- Townships and Towns (minor civil divisions)

Source: U.S. Census Bureau (2018)

Who participated in LUCA?



2020 LUCA Texas Respondents (Place-level view)

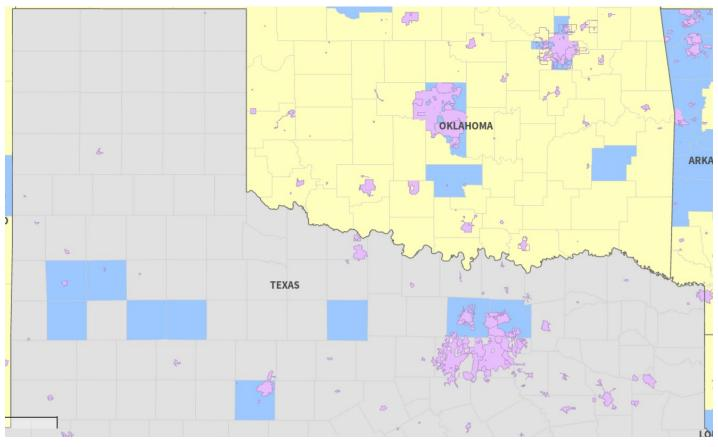


Source: U.S. Census Bureau (2018)

Who participated in LUCA?



2020 LUCA Texas Respondents (Place-level view in North Texas)



Source: U.S. Census Bureau (2018)



Broader Impact

Why Participate in LUCA?



Why is it important?

- No outreach to households not included on MAF.
- The Return on Investment (RoI) found by adding housing units to the Master Address File for a community in Texas is typically at least \$113,434 for each household added.

Hidalgo County

- Added 10,000 households, including an entire Colonia.
- That is ~ 22,000 people who may not have been reached otherwise.
- May receive up to \$1Billion more between 2020-2030 than if they had not participated.

California

- Invested \$7M in LUCA, added 1M addresses to their Master Address File.
- May have resulted in \$113B added over 10 years. (ROI 16x's)

Benefit of an Accurate MAF



- Geospatial Emergency Systems
 - Public Safety
 - Health Emergency
 - Natural Disaster Emergency
- Services Demand Forecasting (i.e., water or energy demand)
- Private Forecasting of Services (i.e., business)
- Public Sector Planning (schools, hospitals)

Additional MAF Census Programs



Participant Statistical Areas Program (PSAP) - Geographic partnership program that provided an opportunity for designated participants to review and suggest changes to the boundaries and names for statistical areas using specific criteria and guidelines.

New Construction Program: Geographic partnership program that began in April 2019 and concluded in January 2020. It provides local governments an opportunity to update the U.S. Census Bureau's residential address list with new city-style mailing addresses for living quarters that were under construction by March 1, 2018, with expected completion by Census Day, April 1, 2020.

Our plans for LUCA



Goal

Full Texas participation in LUCA.

Data Strategy: In collaboration with state offices, local COGS, and city/county leadership.


Advocacy Strategy: Gain traction for LUCA support across the state.

Why GIS: Integral aspect of mapping addresses.



What are City and County level benefits of LUCA participation?





TEXASCENSUS.ORG

Contact us!

Angela Broyles

Founding Executive Director angela@texascensus.org

Francisco A. Castellanos-Sosa, Ph.D.

Senior Research Associate

francisco@texascensus.org