

## Public Works Hazard Mitigation Planning

17<sup>th</sup> Annual Public Works Roundup
Barry Fulfer, CFM
Stormwater Drainage / Brush
Operations Supervisor

### What is Hazard Mitigation

"Hazard mitigation is the effort to reduce loss of life and property by lessening the impact of disasters."

FEMA

### Hazard Mitigation Plan (HMP)

- Developed/maintained by Office of Emergency Management
- Public Works Department
  - Participates in the plan development
  - Assists with plan implementation

Max delugar V

## Public Works Department

- Streets
- Stormwater/Drainage
- Signs
- Signals
- Water
- Wastewater

#### Hazards


- Severe Winter Storms
- Severe Thunderstorms
- Tornadoes
- Lightning
- Wildfires
- Flooding
- Drought
- Earthquakes
- Extreme Temperatures

- Hailstorms
- Dam/ Levee Failures
- Terrorism
- Pandemics/Epidemic Incidents
- Hazardous Material
- Energy / Fuel Shortage
- Aircraft Accidents
- Multi-Hazards



#### Severe Winter Storms

- 1 Snow Plow
- 3 Week supply of Ice Chat (man made aggregate material used for traction)
- 5 Day supply of Melt Down 20 (salt)
- Ice/temp sensors at 3 bridge locations





Severe Winter Storms Mitigation at Work

- Initiate 24-hr onsite road crews
- Monitor road temps/conditions
- Prep equipment
- Spray bridges
- Sand/salt bridges





Severe Thunderstorms, Tornadoes, and Lightning

- Install outdoor siren system
- Install full weather station
- Join PWERT (Public Works Emergency Response Team)
- Purchase debris removal equipment
- Confirm contract status for debris removal and monitoring assistance





## Severe Thunderstorms, Tornados and Lightning – Mitigation at Work\_\_\_\_

- Assist with monthly testing of outdoor siren system
- Monitor full weather station performance and inspect twice a year
- Joined PWERT, 33 participating entities
- Purchased 4 grappling trucks and 1 Gradall with grappler







## Flooding HMP Mitigation Measures

- Update flood maps in GIS
- Maintain ditches, open channels, flumes, etc.
- Check hotspot locations
- Pre-position barricades and/or crew
- Maintain and monitor rain and stream gauge system









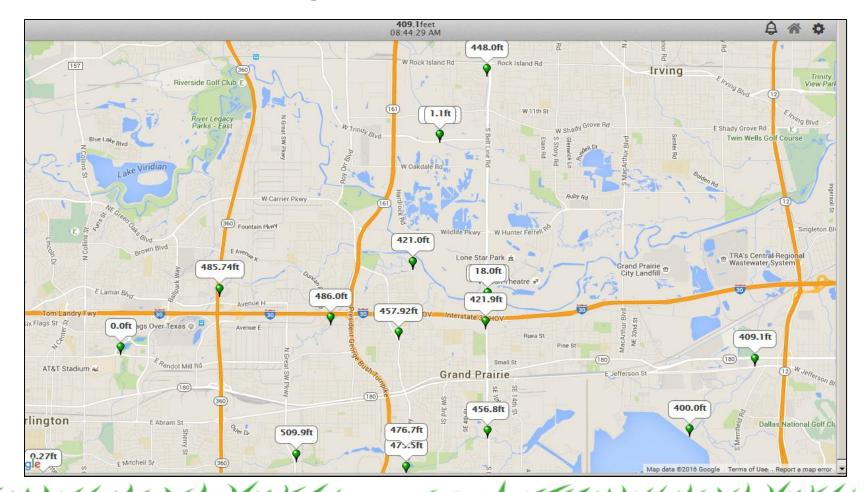
## Flooding Mitigation at Work

- 75 miles of ditches
- 10 miles concrete lined channels
- > 1/3 of City located in floodplain
- 62 hotspots
- 21 gauges

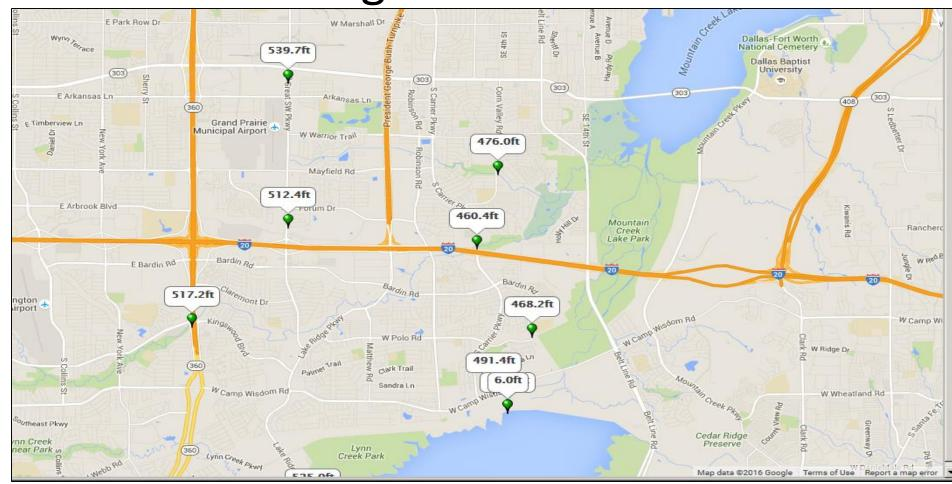




## Flooding Mitigation at Work



## Flooding Mitigation at Work



## Dam/Levee Failures

- Maintains and oversees
   City-owned levees
- Annual training on Dam/Levee Failures





#### Multi-Hazards

- Maintains and deploys generator supply for running signal lights during power outages
- Participates in annual disaster exercises involving all response agencies and City Depts.
- Participates in training for City Dept. reps yearly on EOC procedures
- Participate in annual continuity of operations exercise for all City Departments

# FUTURE MITIGATION PLANS

### Future Mitigation Plans

- One Man Barricades and Sandbags
- Static Flood Warning Signs
- Automated Gates/Arms
- Cameras for Automated Gates/Arms
- Flood Siren with Stream Level Trigger

( A De De De De De La Constante de la Constant

- Additional Low Water Flasher Systems
- Additional Stream/Rain Gauges
- Automated Gate Motors at Dorchester Levee
- Backup Generator Power for Pumps and Gates at Dorchester Levee



#### One Man Barricades




### Static Flood Warning Signs





Automated Gates/Arms



Traffic Camera View







## Proposed Flood Siren with Stream Level Trigger and Camera

- To include flood sirens, cameras and stream level sensors to anticipated flood evacuation area
- Potential areas
  - Willow Bend Mobile Home Park
  - Fox Hollow Apartments
  - McFalls Park
  - Dorchester Levee
  - Johnson Creek USACE project areas



#### **Dorchester Levee**

- Add automated gate motors at Dorchester Levee
- Add backup generator power for pumps and gates at Dorchester Levee





#### In Conclusion

- OEM to update HMP in 2016 from the 2011 version
  - Re-assessment of hazards
  - Re-assessment of what worked and did not work in the plan.

(ARCH ) Share Share was

- Keep review the HMP yearly for major changes
- Update HMP every 5 years.





#### Questions?

#### **Barry Fulfer, CFM**

Stormwater Drainage/Brush Operations Supervisor City of Grand Prairie Public Works Streets Dept. 1821 S Hwy 161 Grand Prairie, TX. 75051 Office 972-237-8531

bdfulfer@gptx.org

Commence of the State of the St

6/13/2016