Ellis County-Midlothian to Waxahachie Trail Corridor Research



The University of Texas at Arlington

Program in Landscape Architecture, School of Architecture and The Institute of Urban Studies, The School of Urban and Public Affairs

The University Partnership Program

North Central Texas Council of Governments The University of Texas

Ellis County
City of Midlothian
City of Waxahachie

The University of Texas at Arlington

Program in Landscape Architecture, School of Architecture and The Institute of Urban Studies, The School of Urban and Public Affairs

Presentation Outline

Existing Corridor Information

Inventory: Natural Features

Inventory: Manmade Features

Recent and Future Development

Photo Inventory: Existing Corridor Areas and Character

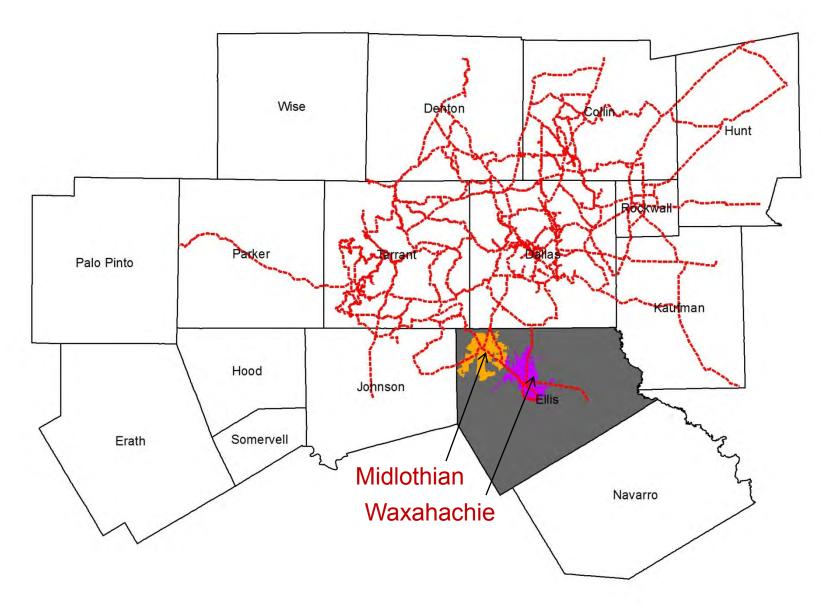
Summary Analysis and Concept

Proposed Trail Corridor Elements and Alternatives

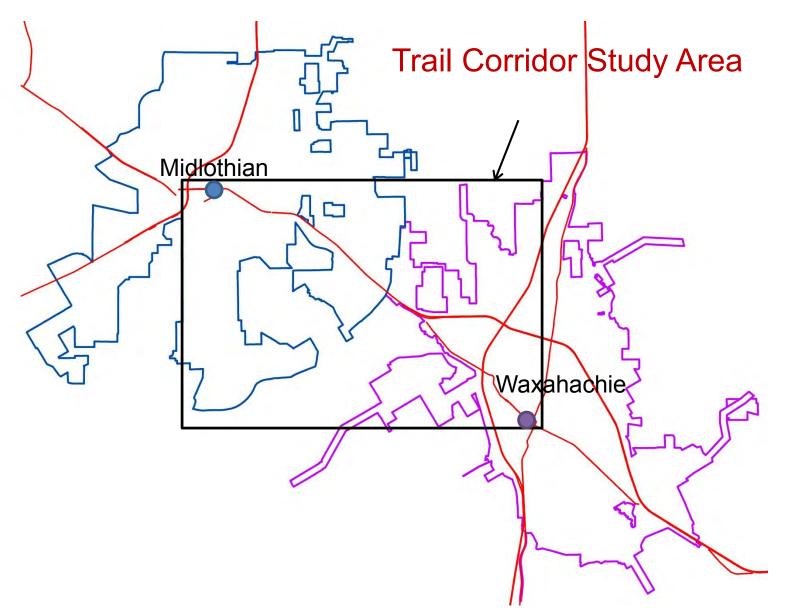
Key Issues and Questions

Next Steps

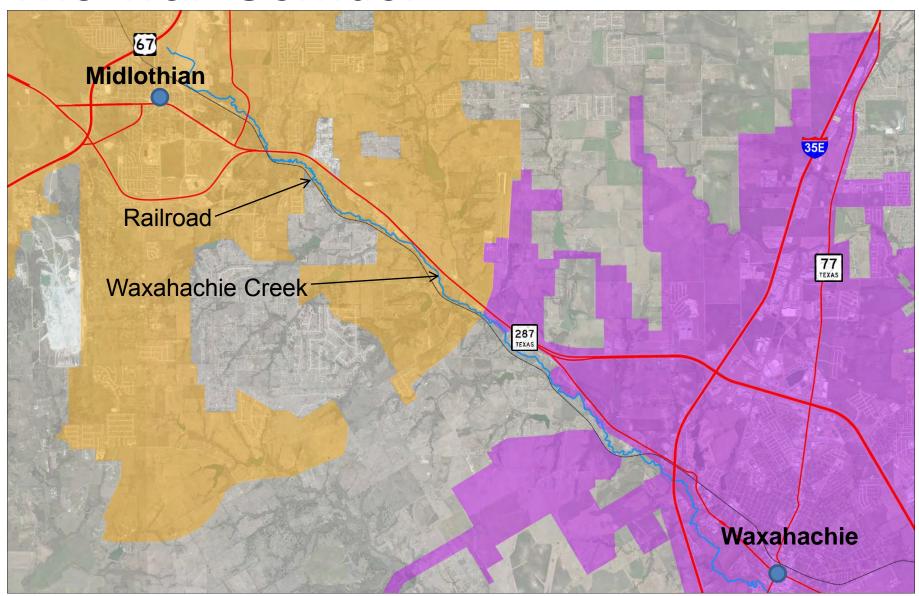
The Regional Veloweb, 2010



Study Area



The Trail Corridor



Midlothian-Waxahachie Corridor Inventory

Natural Features

- Creeks and Streams
- Lakes
- Vegetation & Land Cover
- 100 Year Flood Plain

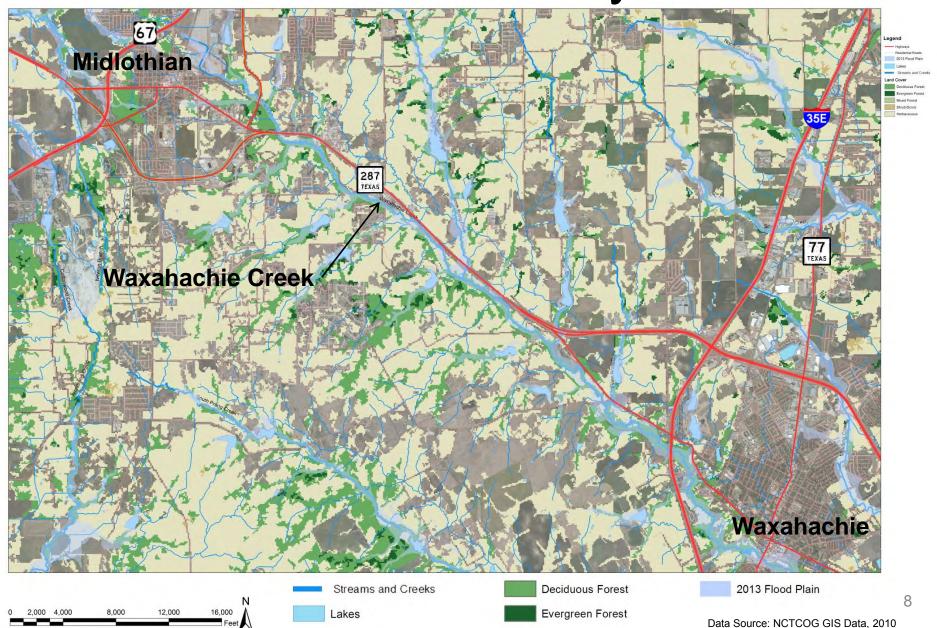
Human Features

- Roads and Highways
- Schools
- Cemeteries
- Parks
- Railroad

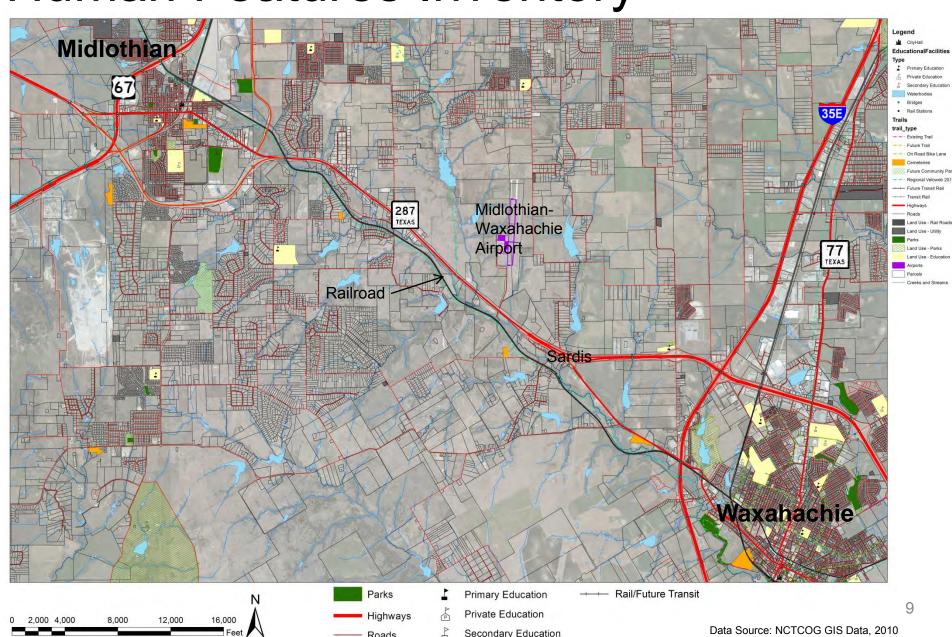
Land Use

- Land Use
- Parcels

Natural Features Inventory



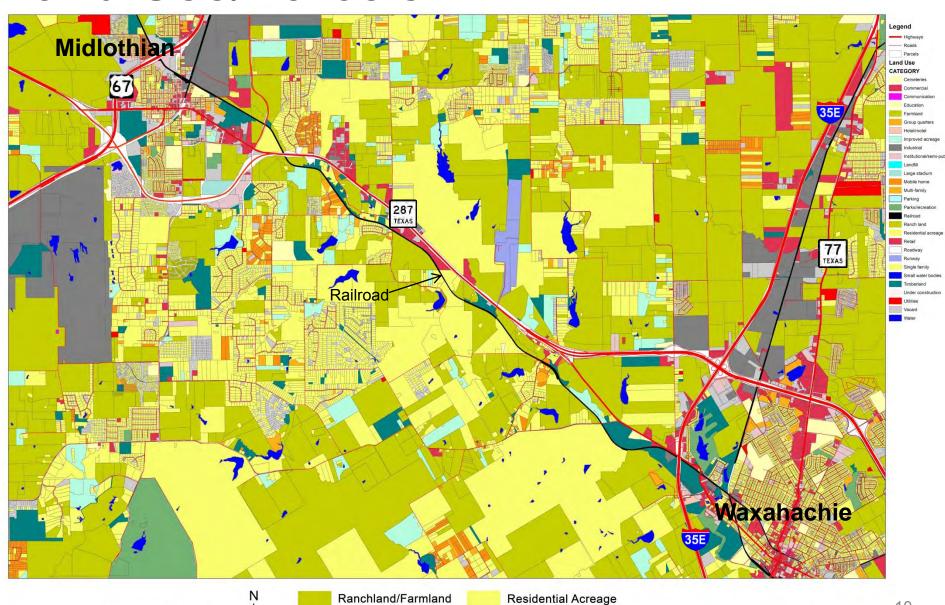
Human Features Inventory



Roads

Land Use/Parcels

8.000

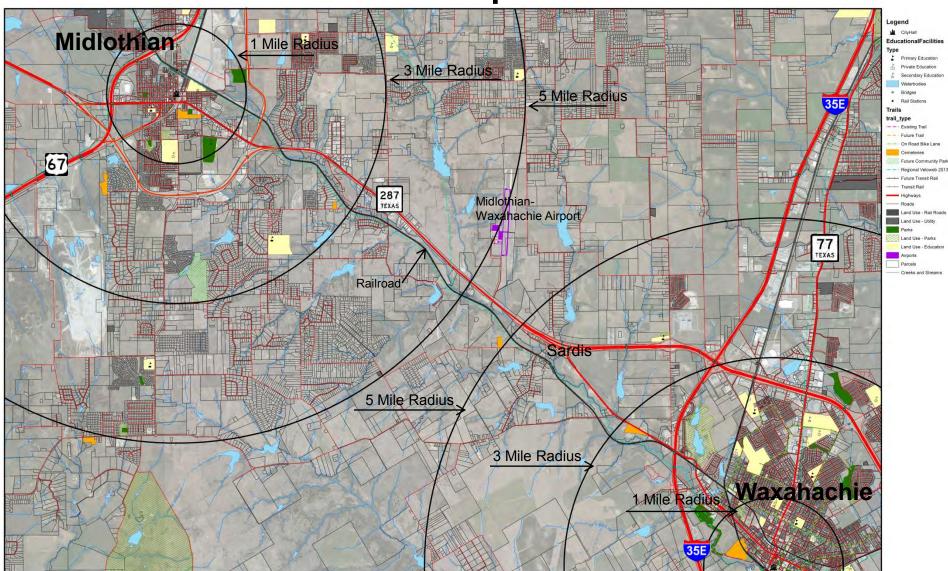



Timberland

Commercial

10

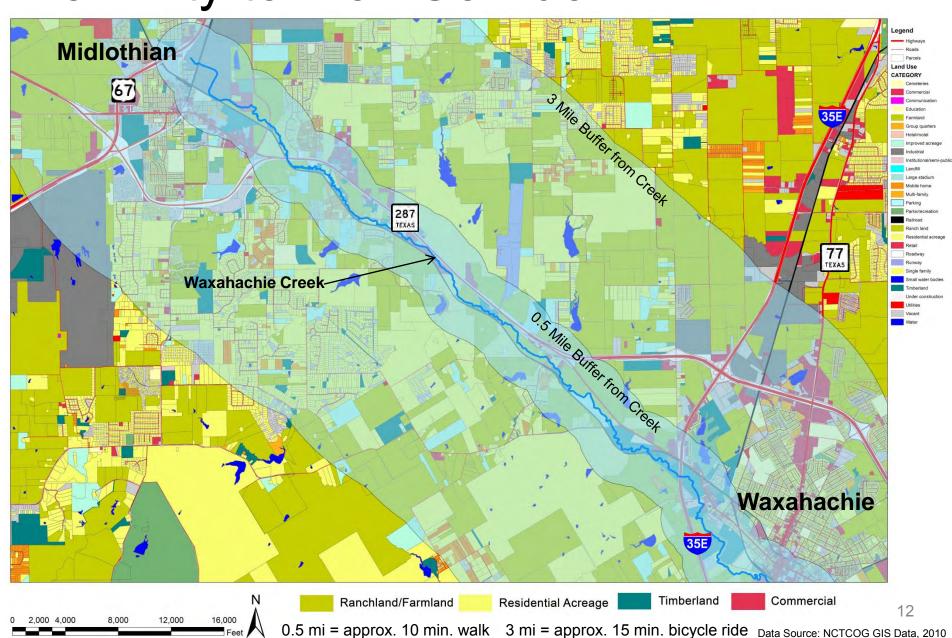
Distance Relationships





0.5 mi = approx. 10 min. walk 3 mi = approx. 15 min. bicycle ride

Proximity to Trail Corridor



Recent and Future Development Plans

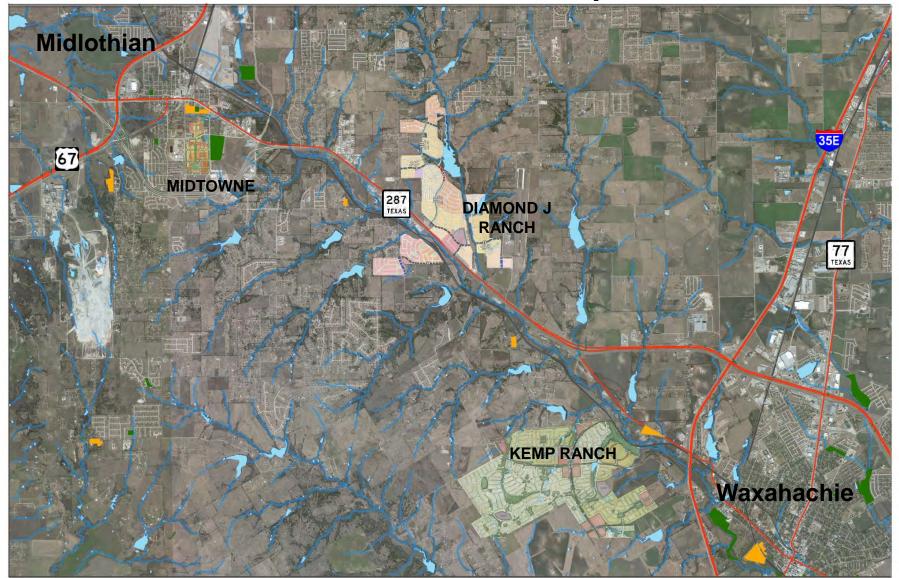




Photo Inventory and Observations



City of Waxahachie





Getzendaner Memorial Park





Trail Map A



Trail Map A

















Trail Map A














Trail Map B



Trail Map B: Sardis













Trail Map C: Airport Access











Trail Map C













Trail Map C: Community Access






Trail Map D



Trail Map D



Trail Map D




City of Midlothian







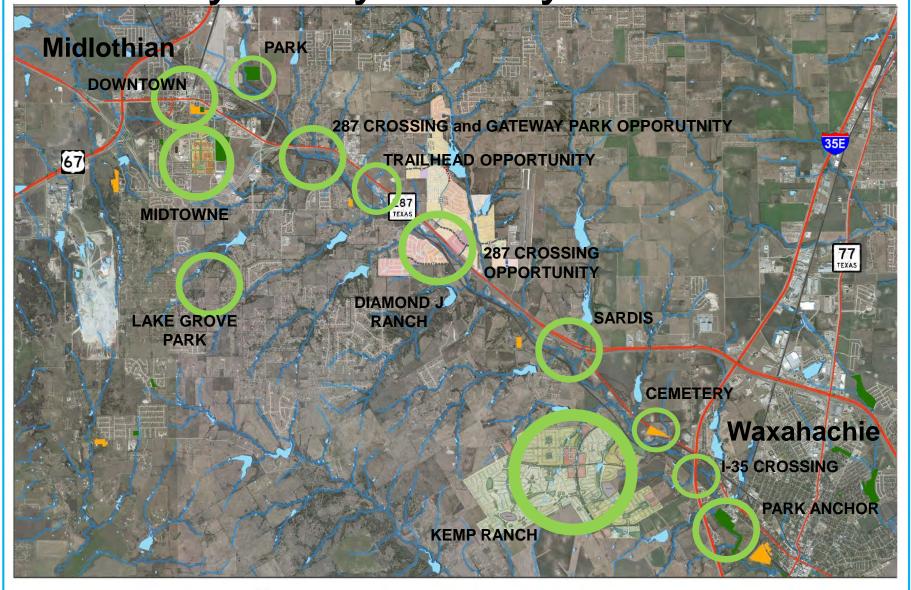




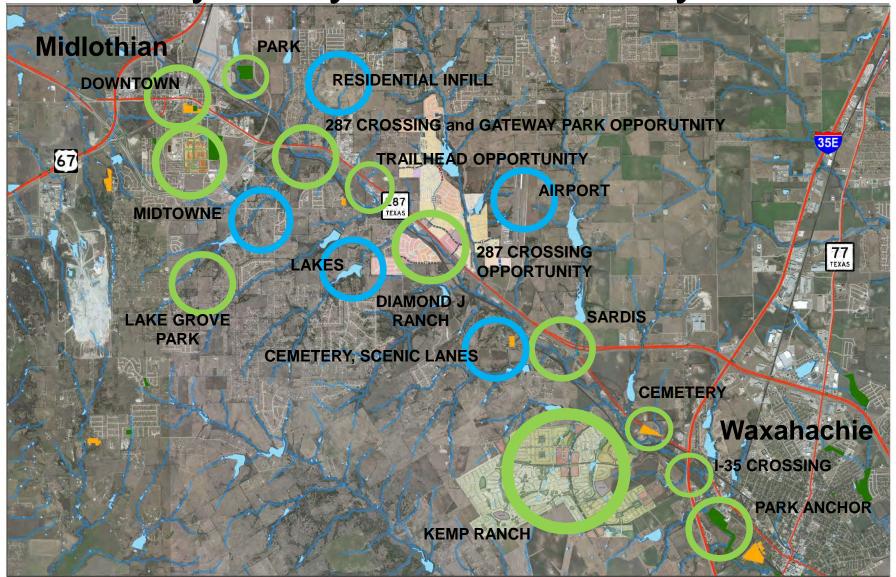


Summary Analysis: Key Sites

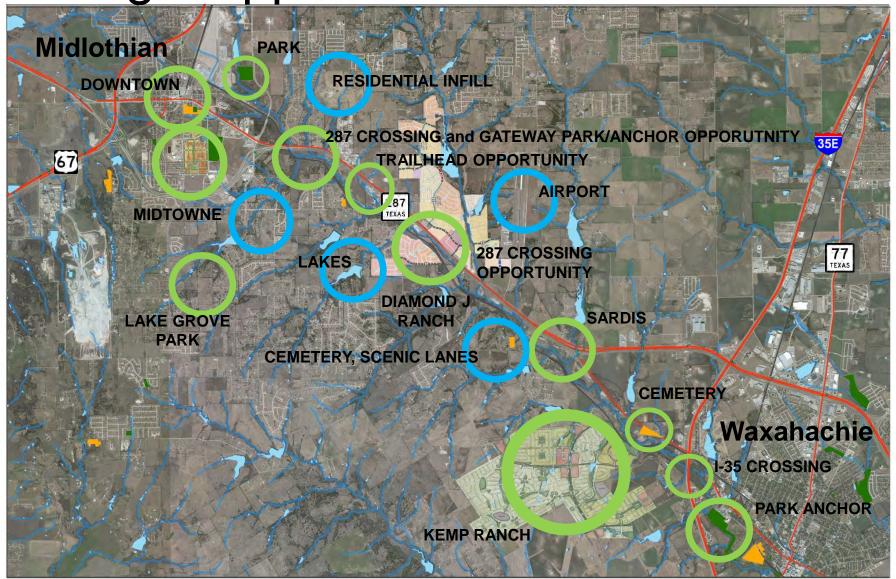
8.000



Summary Analysis: Community Access

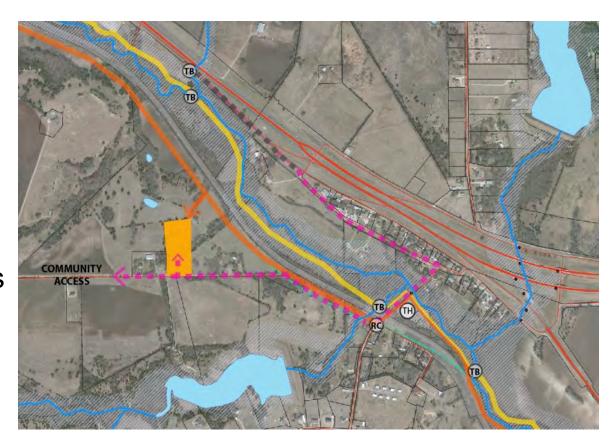


Linkage Opportunities



Exploring Detailed Alignments

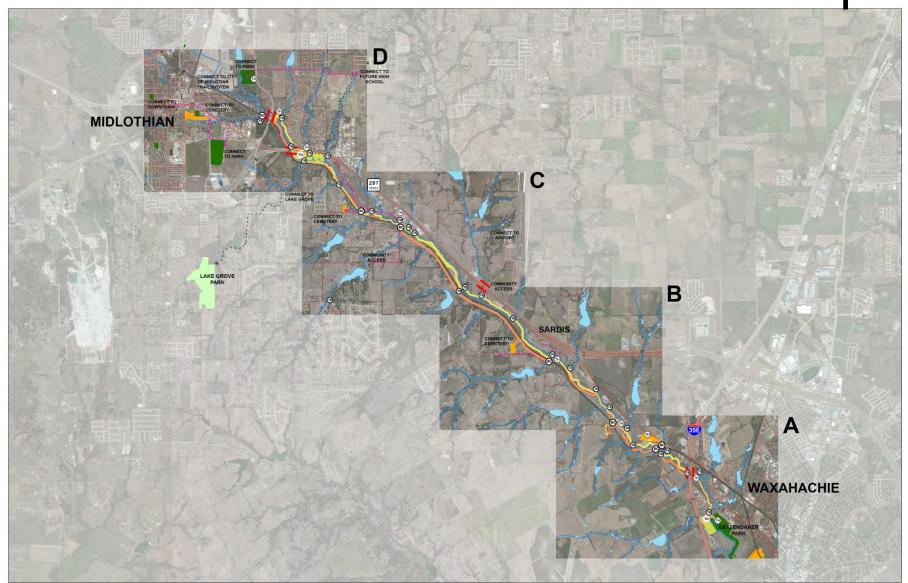
- Generally, yellow route maximizes creek views and adjacency
- Orange route more closely follows rail r.o.w. where feasible
- Optional spur linkages to resources and community access
- Connections to the city trail systems



Legend

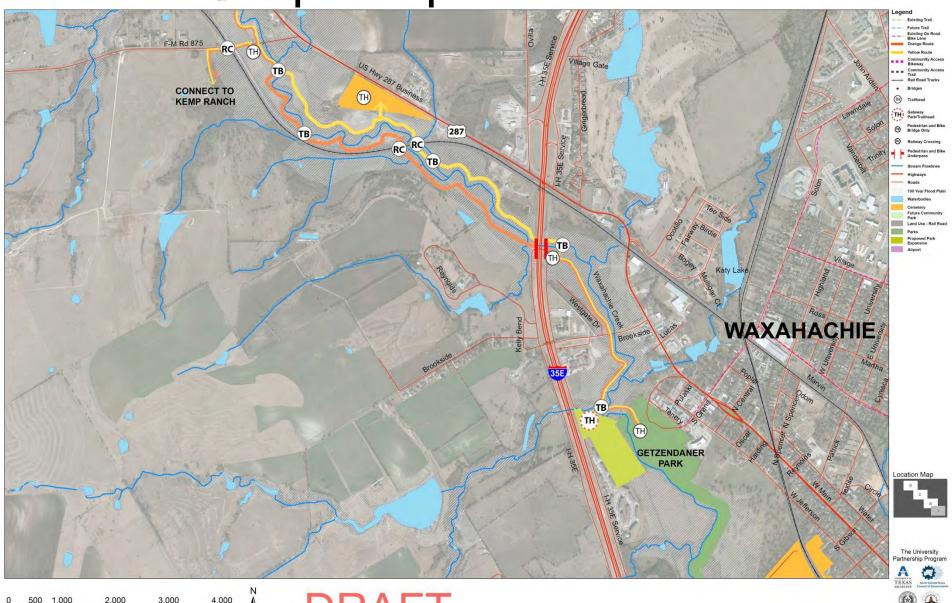
- Orange Route
- Yellow Route
- TH) Trail Head
- **TH** Gateway park/trailhead
 - (B) Pedestrian and Bike Bridge only
- Pedestrian and Bike underpass
 - RO Railway Crossing
- Community Access Bikeway
- ■ | Community Access
- Trail
 Proposed Park
 Expansion

Midlothian-Waxahachie Trail Concepts

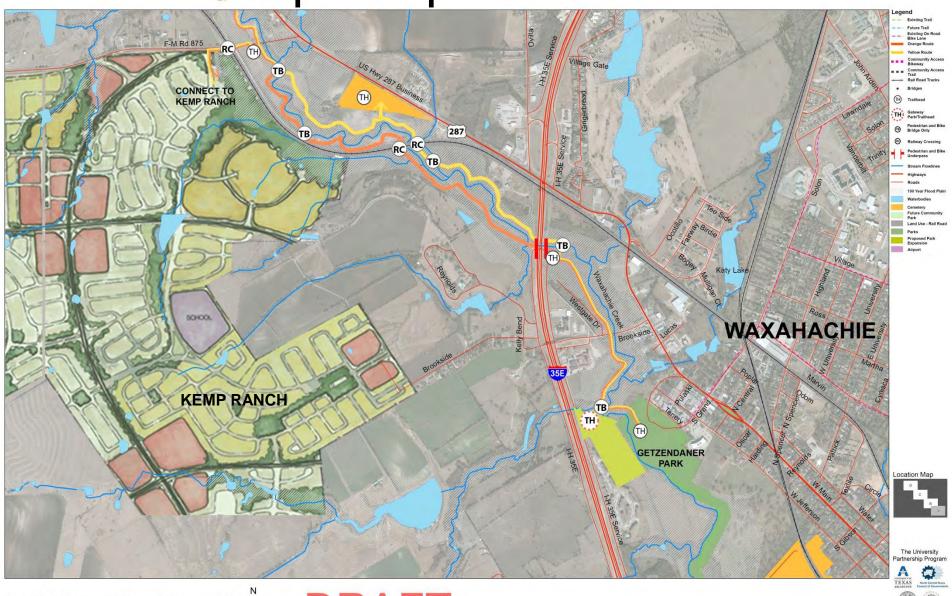




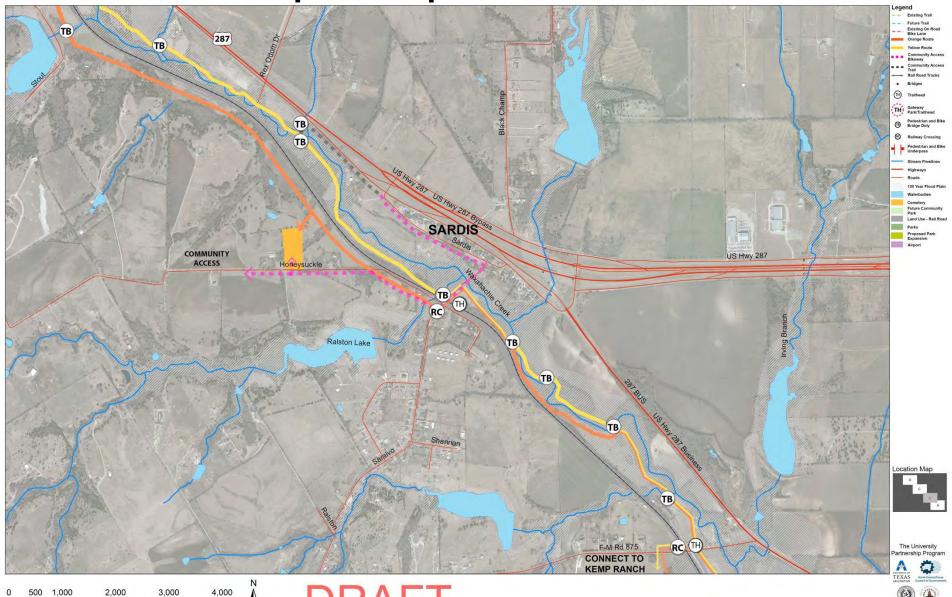
Trail Concept Map A



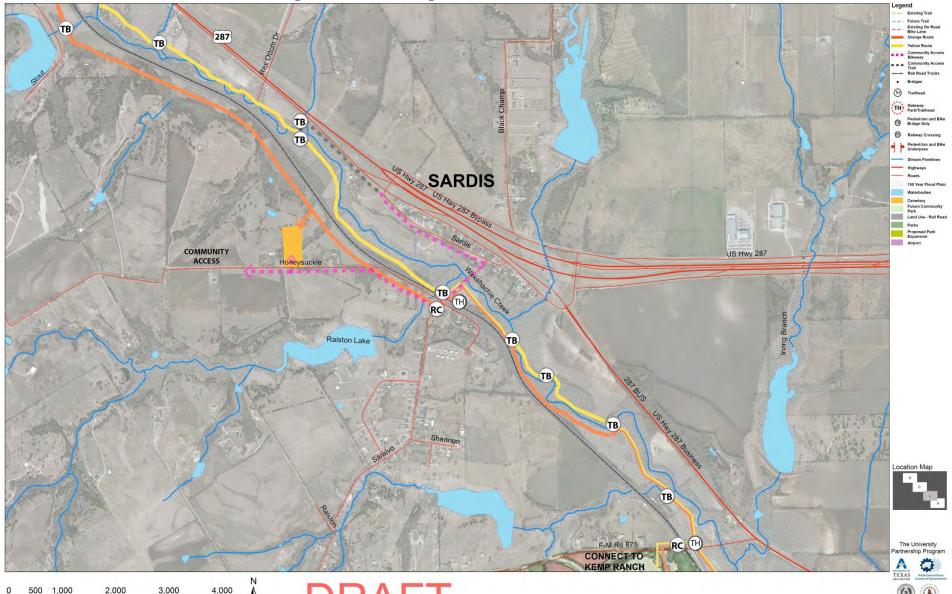
Trail Concept Map A



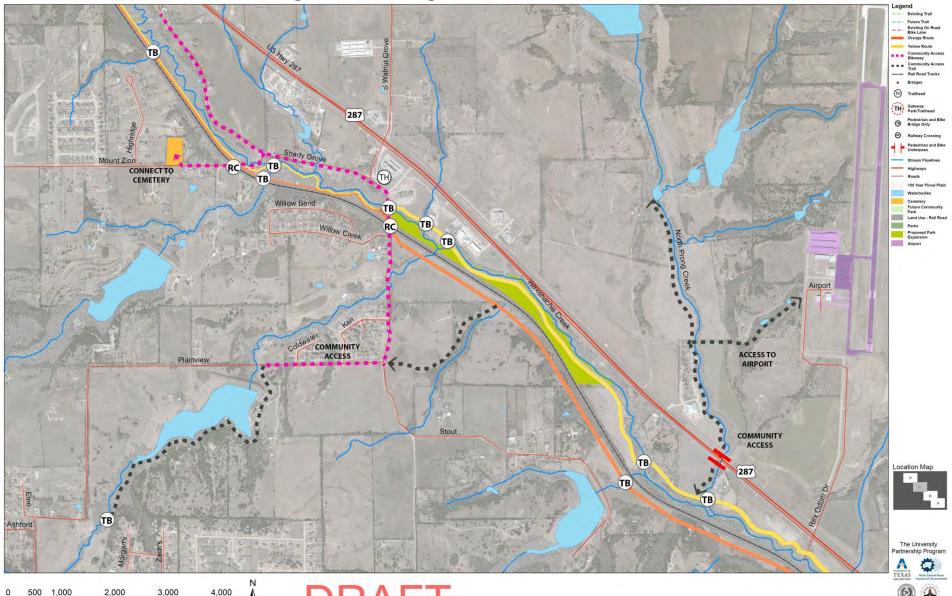
Trail Concept Map B



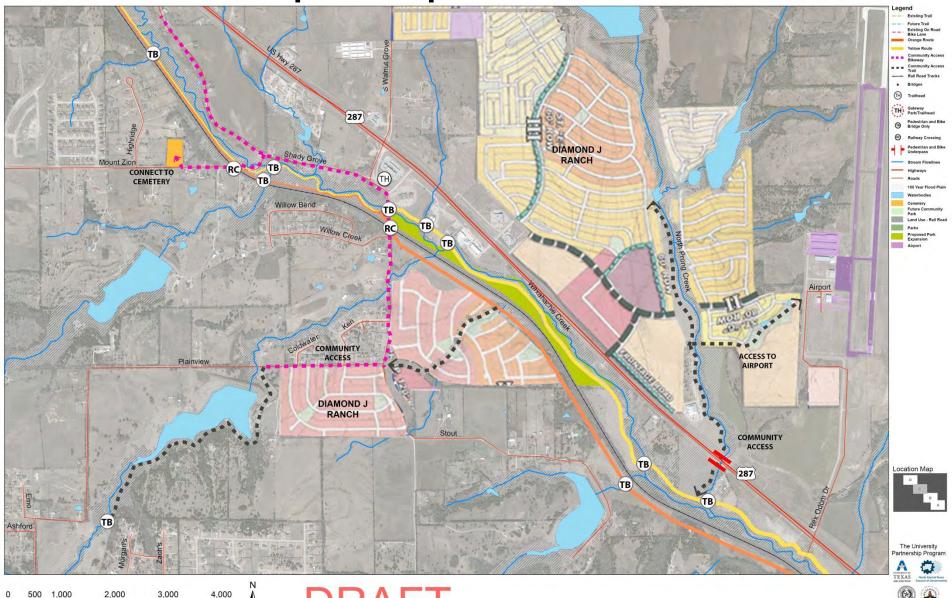
Trail Concept Map B



Trail Concept Map C



Trail Concept Map C



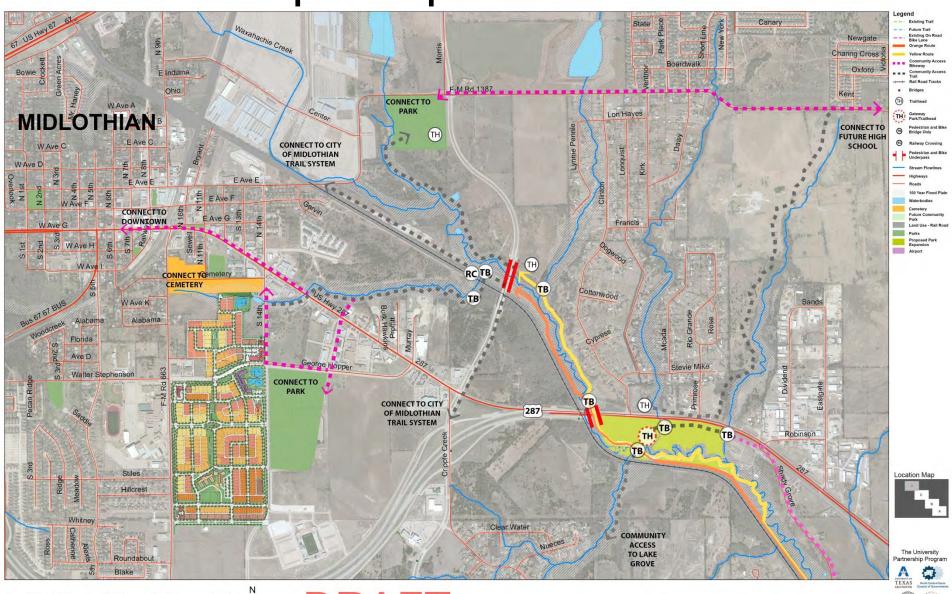
Trail Concept Map D



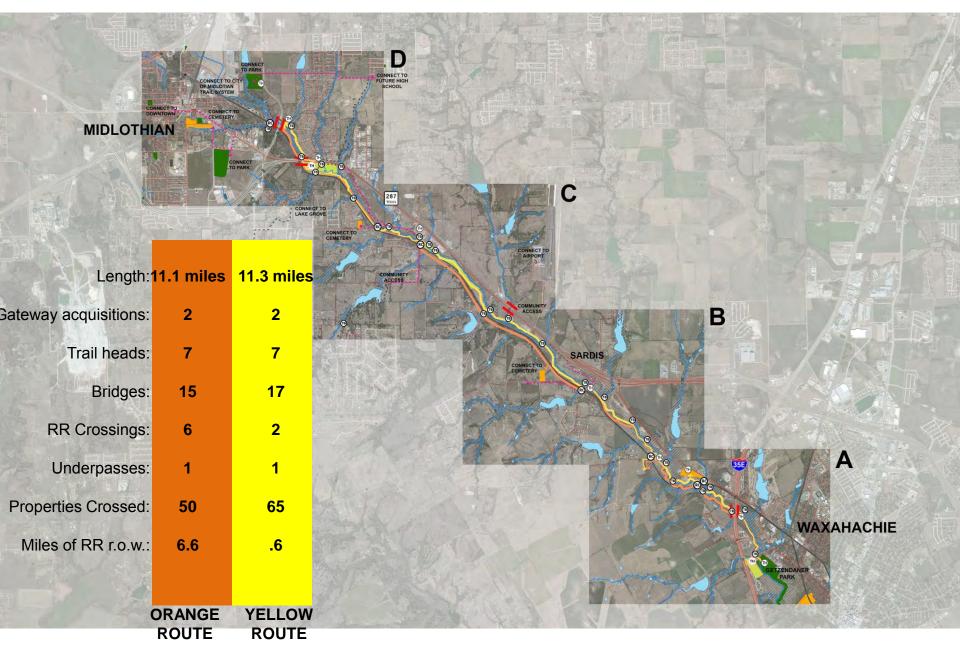
Trail Concept Map D

1.000

2.000







Key Issues: What we need to know

- Alternative main trail routings:
 - Yellow route?
 - Orange route?
 - Hybrid/mixed?
- "Community Access" routes:
 - Extent and destination
- Future parkland and easement opportunities
 - Gateway parks
 - Function of trail (high speed vs. recreation)
 - Scenic value/character of trail experience
- What do we take forward?

Next Steps

- Today's feedback
- Revisions based on feedback
- Opinion of concept level budget
- Implementation strategies
- Draft report

Acknowledgements

North Central Texas Council of Governments
The University of Texas

Ellis County
City of Midlothian
City of Waxahachie

The University of Texas at Arlington

Program in Landscape Architecture, School of Architecture and The Institute of Urban Studies, The School of Urban and Public Affairs











Key System Elements: Quantifications

Length:	11.1 miles	11.3 miles
Gateway acquistions:	2	2
Trail heads:	7	7
Bridges:	15	17
RR Crossings:	6	2
Underpasses:	1	1
Properties Crossed:	50	65
Miles of RR r.o.w.:	6.6	.6
	ORANGE ROUTE	YELLOW ROUTE