NCTCOG'S MAP YOUR EXPERIENCE PUBLIC COMMENT TOOL

Amy Johnson NCTCOG Public Meeting August 6, 2021

BACKGROUND

Transportation Department serves as the Dallas-Fort Worth region's MPO 12 counties, >7 million population

Last year forced us to get creative with virtual tools

















LAUNCH



Initially created to engage the public at in-person community events

Became important online strategy as in-person events were cancelled

Beta tested from March to August 2020



Publicized through public involvement channels

- Department's monthly online input opportunities
- Social media (Facebook & Twitter accounts)
- Newsletter articles
- Press release

ABOUT MAP YOUR EXPERIENCE



Online mapping tool to gather public comments



Users click on a point and describe an issue they experience as users of the region's transportation system at that location



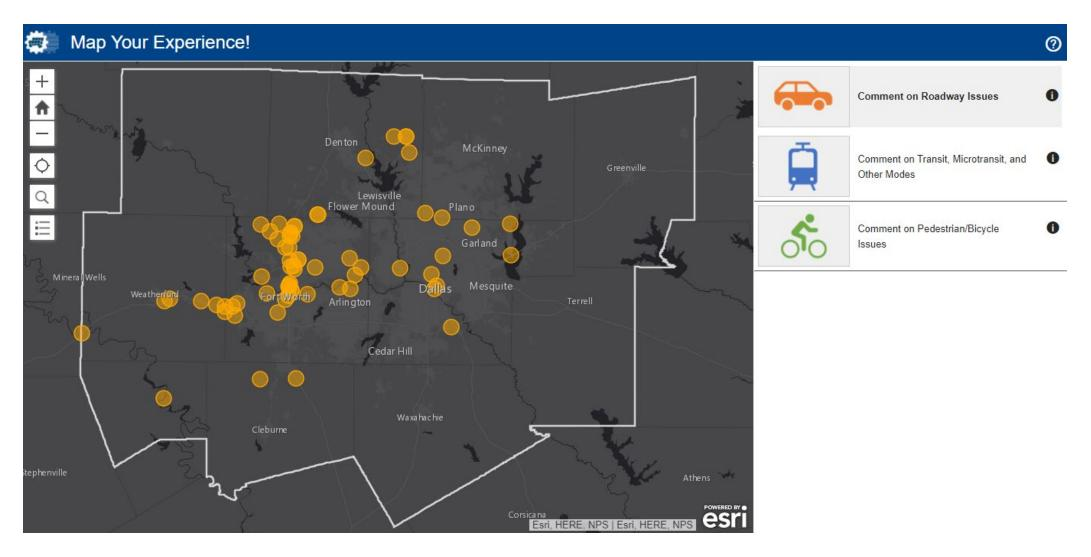
Focus on regional issues, not specific projects; desire to quantify needs holistically



Designed to provide input to multiple planning initiatives



HOW IT WORKS



CATEGORIES		
Traffic	Stops/Stations	Lanes, Stripes, Markings
Signal Timing	Shelters	Sidewalk/Trail Availability
Parking	Connections	Sidewalk/Trail Condition
Freight/Delivery	Service Frequency	Traffic Signals
Road Condition	Travel Time	Crosswalks
Safety	Facility Condition	Safety
Noise Pollution	Safety	Lighting
Air Pollution	Lighting	Other
Other	Other	

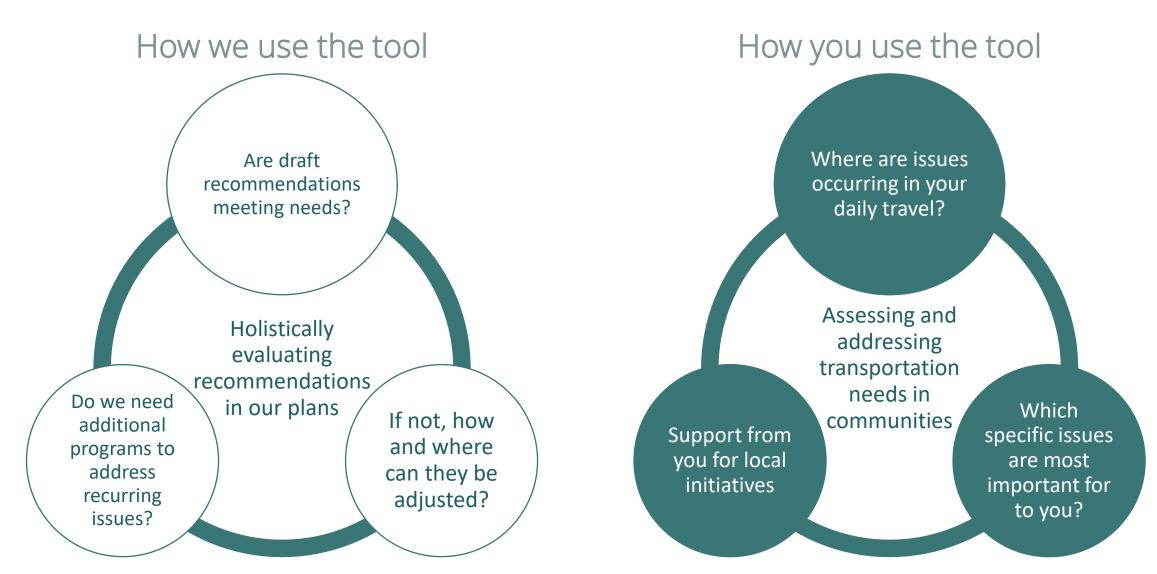
WHY MAP YOUR EXPERIENCE?

We need to hear from you, so we can plan for everyone!

The more voices we have, the more representative of the community.

Available 24/7, online, anytime! Allows more options for you to choose how to engage in the planning process.

APPLYING RECEIVED COMMENTS



WHAT DO WE DO WITH YOUR COMMENTS?



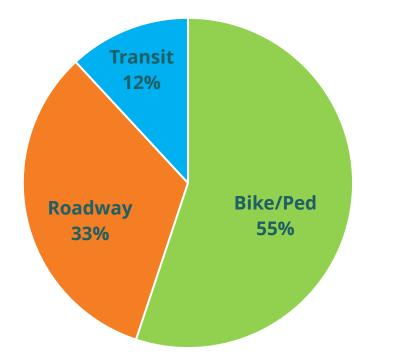
Holistically evaluate policy, program, and project recommendations in our plans Are draft recommendations and programs meeting needs? Are we missing important issues? Do we need additional programs to address recurring issues?



Share comments with other local entities and stakeholders, like transit agencies and cities

WHAT PEOPLE ARE SAYING

Breakdown of Comments by Mode



Bike/Ped Categories

- 1. Sidewalk or trail availability (96)
- 2. Safety (43)
- 3. Lanes, stripes, or markings (16)

Roadway Categories

- 1. Traffic (47)
- 2. Safety (22)
- 3. Road condition (15)

Transit Categories

- Stops/stations (16)
 Other (12)
- 3. Travel time (4)

WHAT PEOPLE ARE SAYING

Missing sidewalks

Connections to lakes, trails, and transit

Traffic due to lack of signals, turn lanes, or alternate routes

Concerns over new construction

Transit connections to places that don't already have it

Add options to connect homes to shopping, airports, and special events

Sidewalk or Trail Availability Traffic Safety Safety Lanes, Stripes, or Markings Stops/Stations Road Condition Signal Timing Crosswalks Other 20 40 Number of Comments

Top Ten Comment Categories

Access the dashboard through our website! www.nctcog.org/MapYourExperience

ONGOING WORK TO PROCESS YOUR COMMENTS

Continuous processing of incoming comments through existing public comment framework ESPAÑOL Spanish translation

Dashboards and other summary tools

Tweaks and adjustments interface as

adjustments to interface as needed

Additional promotion of tool through Mobility 2045 Update public involvement processes

Contact Us

www.nctcog.org/MapYourExperience

transinfo@nctcog.org

Amy Johnson Senior Transportation Planner ajohnson@nctcog.org (817) 704-5608

Carli Baylor

Communications Coordinator cbaylor@nctcog.org (817) 608-2365

James McLane

Senior Information Analyst jmclane@nctcog.org (817) 704-5636