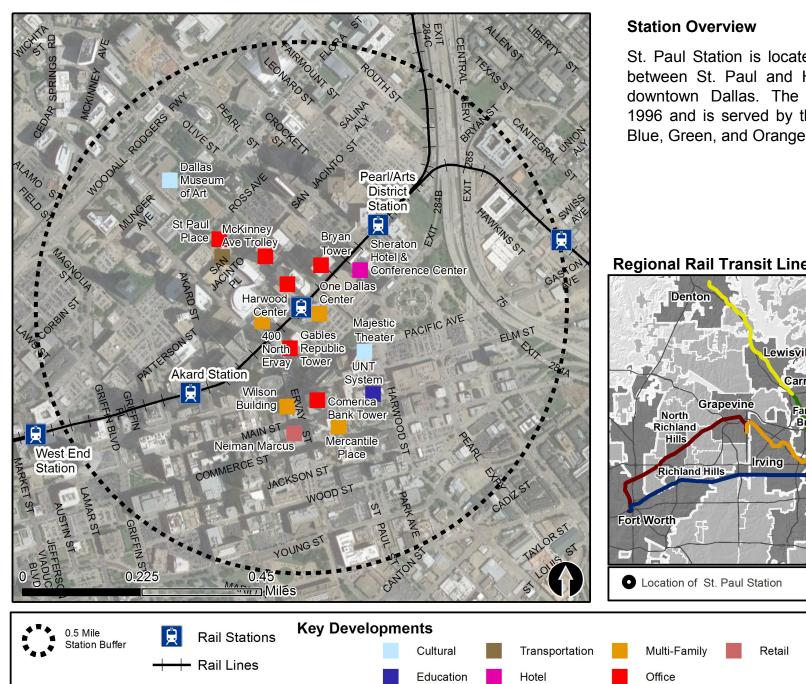
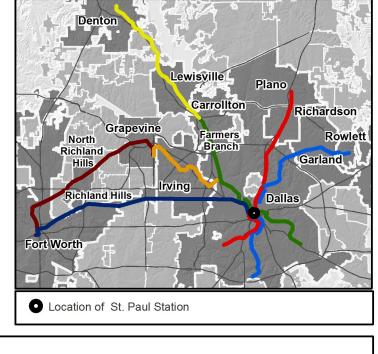
## **Rail Station Fact Sheet – St. Paul Station**





St. Paul Station is located on Bryan Street, between St. Paul and Harwood Streets in downtown Dallas. The station opened in 1996 and is served by the DART Rail Red, Blue, Green, and Orange Lines.

### **Regional Rail Transit Lines**



### **Rail Station Fact Sheet – St. Paul Station**



Address	
City	Dallas
Agency	Dallas Area Rapid Transit
	Red Line, Blue Line, Green Line,
Rail Line(s)	Orange Line
Corridor	Central Business District
Year Opened	1996
Park & Ride Spaces	405

#### Ridership<sup>1</sup>

2015 Avg. Weekday	5,353
2015 Avg. Saturday	1,648
2015 Avg. Sunday	1,202

### 2014 On-Board Transit Survey: Access Mode to Station<sup>2</sup>

Bike	0.0%
Drive Alone	0.7%
Carpool	0.1%
Walk	74.2%
Drop Off	9.3%
Other	0.0%
Transit Transfer	15.7%

#### **Station Area Plans and Studies**

Title	Downtown Dallas 360
Publisher	City of Dallas
Year	2011
Web Location	http://www.downtowndallas360.com/

Demographics <sup>3</sup>	
Total Population	16,29
Population Density (pop/sq. mile)	4,37
Average Median Age	34
Average Median Income	\$76,221.4
Housing <sup>3</sup>	
Total Housing Units	10,769
Housing Density (units/sq. mile)	2,88
Percent Occupied	87%
Percent Owner-Occupied	16%
Percent Renter-Occupied	84%
Commute To Work <sup>3</sup>	
Percent Automobile	76.0%
Percent Drive Alone	69.7%
Percent Carpool	6.3%
Percent Transit	5.7%
Percent Bike	0.4%
Percent Walk	10.7%
Percent Other	0.9%
Percent Work from Home	6.2%
Percent Zero-Vehicle Households	5.4%

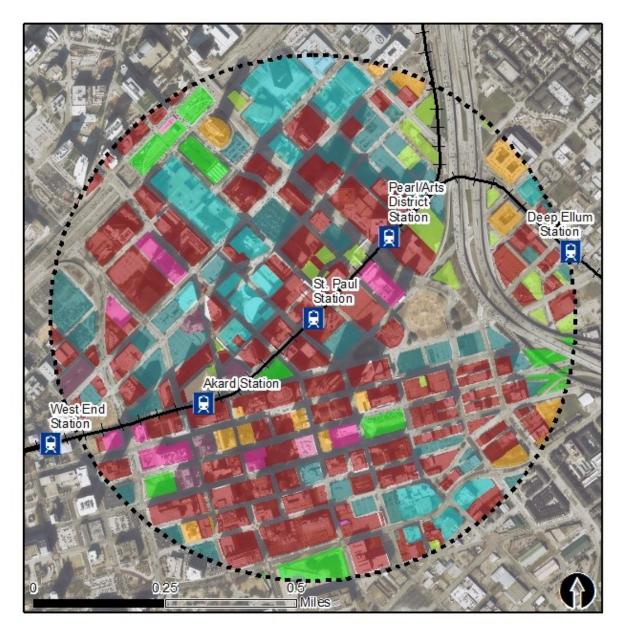
# Traffic Survey Zone 2017 Employment Forecast<sup>2</sup> Total Jobs 167.487

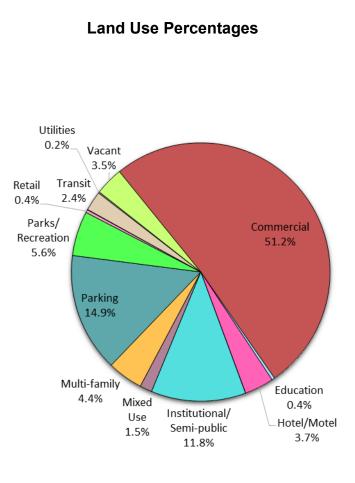
TOTAL JODS	107,407
Job Density (jobs/sq. mile)	115,040

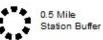


# Land Use (2016) – St. Paul Station









R

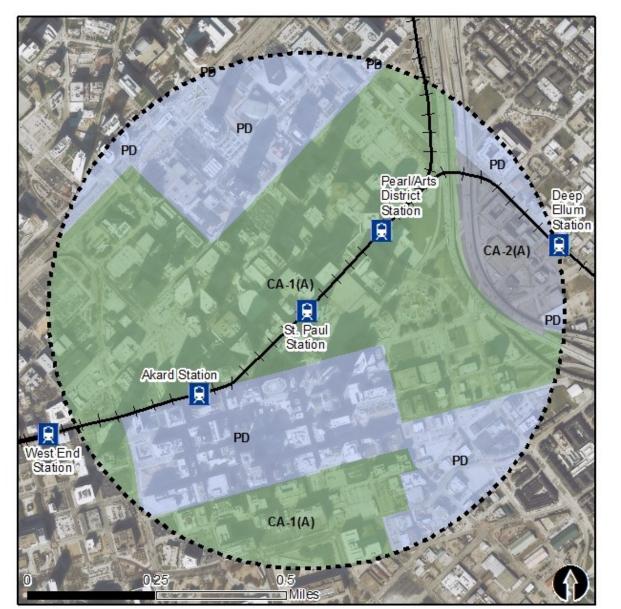
Rail Stations + Rail Lines

# Zoning (2016) – St. Paul Station

0.5 Mile

Station Buffer





Rail Stations + Rail Lines

### **Zoning Districts**

CA-1(A), CA-2(A) – Central Area

PD – Planned Development

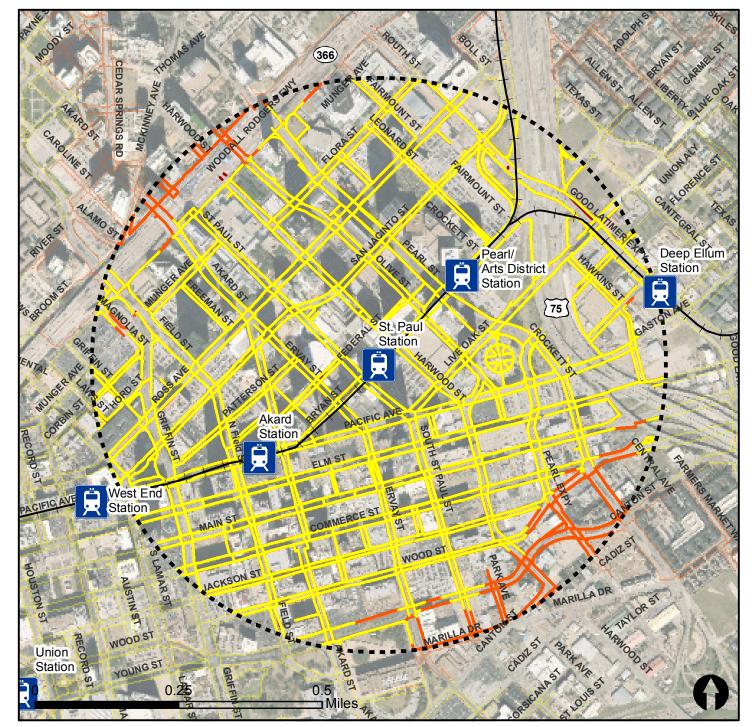
For more information on zoning, please visit the City of Dallas Zoning website at:

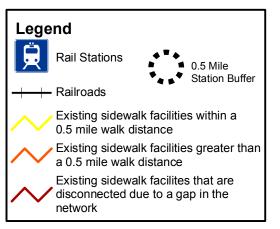
http://gis.dallascityhall.com/zoningweb/

### Pedestrian Routes to Rail - St. Paul Station

Last Updated: February 2015





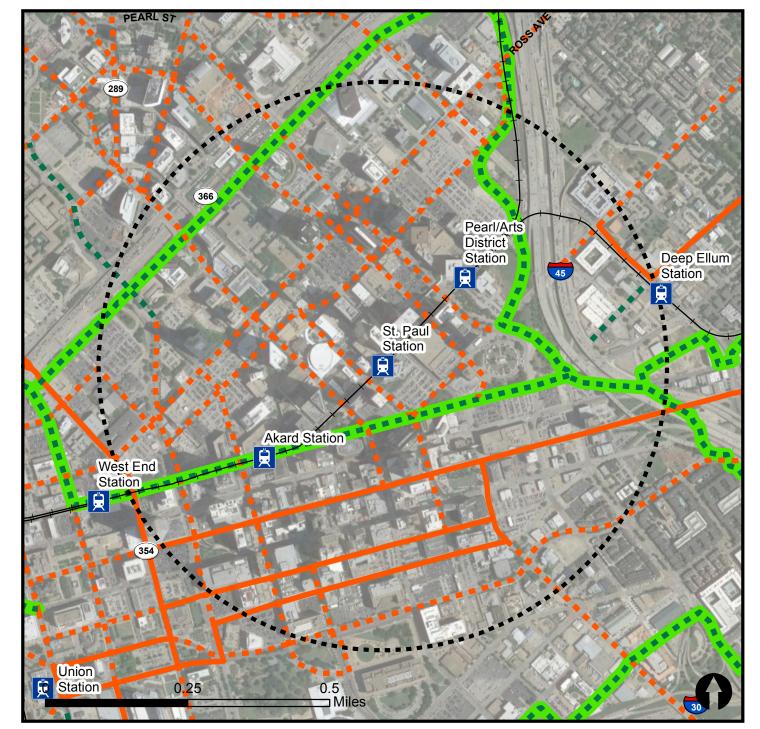


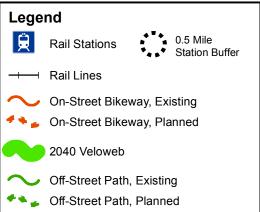
### **Project Overview**

The Pedestrian Routes to Rail study identifies all existing pedestrian facilities within a half-mile radius of existing light rail and commuter rail stations in the Dallas-Fort Worth region based on 2014 data. ArcGIS Network Analyst tool was used to identify continuous facilities that are less than or greater than a half-mile actual walking distance to a station. The maps also reflect existing facilities that are disconnected due to gaps or other barriers not allowing a continuous pedestrian route to a station. The maps do not reflect the condition or ADA compliance of the existing infrastructure. More information on the Routes to Rail study and methodology is available at: nctcog.org/RoutesToRail

# Bicycle Routes to Rail - St. Paul Station







### **Project Overview**

The Bicycle Routes to Rail study identifies all existing and planned bikeways in proximity to existing or under-construction light rail and commuter rail stations in the Dallas / Fort Worth region based on 2016 data. The maps reflect off-street paths (trails) and streets designated by local adopted master plans for dedicated bikeways (e.g. bike lanes, cycle tracks) located on the street. In accordance with the Texas Transportation Code, bicyclists have a right to the road. As such, the map does not reflect other roadways around the station that may have signed bike routes or by state law may be used by bicyclists. More information about the Routes to Rail study and methodology is available at: nctcog.org/RoutesToRail

