Grapevine GIS Projects & Infrastructure: Keeping the Map Current



BETSI CHATHAM, GIS MANAGER

- BACKGROUND HISTORY
- COLLABORATION RELATIONSHIP
- IDENTIFY INTEGRATION STEPS
- ARCGIS ONLINE MIGRATION
- INFRASTRUCTURE PLANNING
- DATA INTEGRITY
- ARCGIS FIELD MAPS
- ARCGIS SURVEY123



BACKGROUND HISTORY

- Pre-1999 City of Grapevine utilized contractors for GIS
- 1999 Grapevine GIS established
- Early 2000s Public Works GIS established
- Database Silos (on-prem & off-prem)
- Licensing Centralized
- Separate ArcGIS Online Organizations
- WHERE WAS THE TRUSTING RELATIONSHIP???





COLLABORATION RELATIONSHIP

- Initiated monthly technical & management meetings
- Off loaded data & projects to appropriate GIS staff
- Develop & adopt map standards
- GIS desktop & laptop tier standards
- Discuss Enterprise GIS software & products









COLLABORATION RELATIONSHIP



BETSI CHATHAM, GISP
GIS MANAGER



MICHAEL ROGERS, GISP
GIS ANALYST



LARRY BLAKE
GIS TECHNICIAN



ADI LEBRON, GISP
GIS ENGINEER SPECIALIST



EMMA LEARY
GIS TECHNICIAN



PAULINA HRUSKOCI GIS INTERN

GRAPEVINE GIS PARTNERS IN CRIME

IDENTIFY INTEGRATION STEPS

- Reduce costs of infrastructure and licensing
- ArcGIS Online migration
- Centralized on-prem infrastructure
- Proposed Grapevine GIS & Public Works integration
- IT & PW Directors APPROVED





ARCGIS ONLINE MIGRATION

- AGO Organizations
 - Grapevine GIS Small Government Enterprise License Agreement
 - Public Works GIS separate @ \$10K annual cost
- AGO Migration
 - 50 PWGIS AGO Users migrated to Grapevine GIS AGO
 - PWGIS 60+ Content items migrated
 - \$10K annual savings





INFRASTRUCTURE PLANNING

- Database Silos (on-prem & off-prem)
- Centralized on-prem infrastructure
- Migrate Public Works GIS off 3rd party supported servers
 - Databases to on-prem ArcGIS Enterprise
 - \$30K annual savings
- ArcGIS Pro 3.0 deployment
 - GIS desktop & laptop tier standards





DATA INTEGRITY

- 25 Years of Data
- Data maintenance anyone?
- Redundancy of datasets
- 10 Enterprise Geodatabases
- Identify low-hanging fruit
- Geometry, schema & topology
- Fieldwork

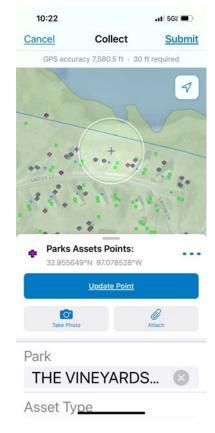


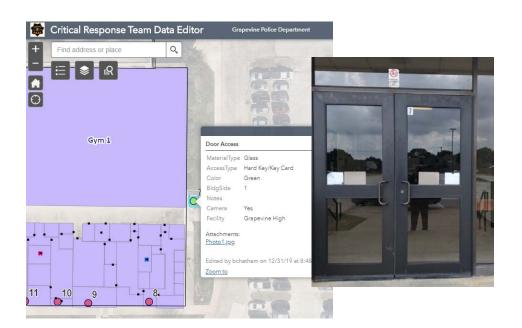


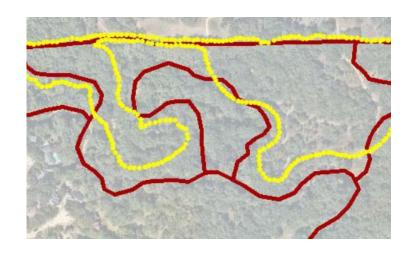


ARCGIS FIELD MAPS

- New & old feature classes
- ArcGIS Tracker
- Aged data as reference
- Collect & QA/QC
- Condition of features
- Geotagged photos









ARCGIS SURVEY123

GFD Life Jacket Field Count Used to conduct field counts of life jackets	
Your Name*	
Date*	
1/3/19	
Time*	
○ 10:21	
Location*	
Lakeview	
Oak Grove	
Meadowmere	
Rockledge	
Sandbass	

and then the p	lenable Grapevine business owners to post their business operating capacity oublic can view in the <u>Shop Local: Open Food & Services in Grapevine</u> web ap VID-19 pandemic.
Fill out only in: * indicates a re	formation applicable to business. equired field.
What type	of business are you entering?*
-Please Selec	cit- ▼
Business N	ame*
Business A	ddress*
Business M	ap Location*
Business M	ap Location* ntify an accurate business location, please identify on the map via address
Business M In order to ide	ap Location* ntify an accurate business location, please identify on the map via address drop
Business M In order to ide search or pin of	ap Location* ntify an accurate business location, please identify on the map via address
Business M In order to ide	lap Location* ntify an accurate business location, please identify on the map via address drop Tasw
Business M In order to ide search or pin of	lap Location* ntify an accurate business location, please identify on the map via address drop Highland The Colony Lewisville Lewisville

City of Grapevine Comm	unity A
windshield assessment of our comm	nunity
Staff Name*	
Date*	
iii 5/1/2023	
Quadrant*	
-Please select-	•
Street Name*	
Street Name	
Street Condition*	
-Please select-	*
Street Striping Condition*	
-Please select-	-



SUCCESS IS WHAT YOU MAKE IT!!!

- Build trusting relationships
- Identify integration business goals
- Propose business cases including ROIs
- Data integrity one feature class at time
- Utilize Esri's mobile platform





THANK YOU & HAPPY TRAILS QUESTIONS?



BCHATHAM@GRAPEVINETEXAS.GOV