Automated Vehicle Program: Data Sharing Projects Evaluation Criteria

Surface Transportation Policy Committee

Thomas J. Bamonte
North Central Texas Council of Governments
April 28, 2017

Automated Vehicle Program Funding Summary

Texas AV Proving Ground Network

- UTA campus/streets \$350,000
- Second AV shuttle deployment \$250,000
- I-30 test corridor (Managed Lanes 3.0) \$1M

Transportation data infrastructure

- Traffic signal data sharing \$250,000
- Transportation data sharing (Waze/511DFW) -\$250,000
- "Mover" prototype \$575,000

Traffic Signal Data Project



Multiple Data Sharing Options





TRAFFIC TECHNOLOGY SERVICES







Evaluation Criteria

Eligibility Requirements

- 1. Public entity with jurisdiction over traffic signals
- 2. Public entity is willing to make its traffic signal data accessible to developers, universities, NCTCOG, other public entities, etc. consistent with regional policies/practices

Evaluation Criteria

Evaluation Criteria

Amount requested [10%]

Quality of proposed technical solution [60%]

- Number of traffic signals made accessible
- Number on Routes of Significance
- Traffic volumes served by traffic signals
- Connectivity w/other data-sharing jurisdictions
- Ability to share data w/multiple parties

Can implement solution in timely fashion [30%]

Waze/511DFW Data Sharing Project





Data Infrastructure: Regional Approach



1. What Information to Share

Planned road closures

Special events likely to impact traffic

Road closures due to weather or other incidents

RAFT #2

2. With Whom to Share Information

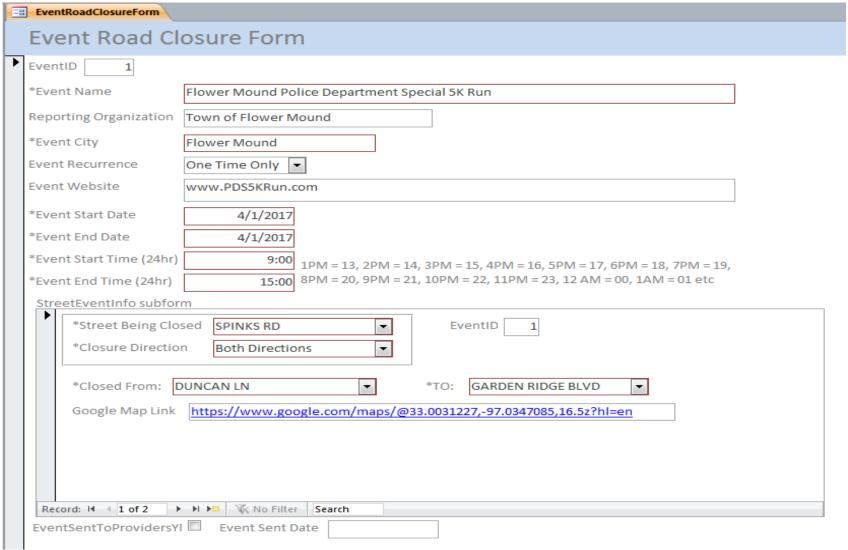
Waze/Google Maps: Closures@Google.com

Inrix: Support@Inrix.com

HERE: HERE Traffic Alerts@here.com

DRAFT #2 10

3. How to Share



Additional Positive Proposal Elements

1. Join the Waze Connected Citizens Program: https://www.waze.com/ccp

2. Coordinate transportation data sharing with 911 Operations

3. Utilize .xml data feeds

DRAFT #2 12

Evaluation Criteria

Eligibility Requirements

- 1. Public entity with jurisdiction over highways/streets or transit system
- 2. Public entity is willing to make its highway and traffic or transit conditions data accessible to developers, universities, NCTCOG, other public entities, etc. consistent with regional policies/practices

Evaluation Criteria

Evaluation Criteria

Amount requested [10%]

Quality of proposed technical solution [60%]

- Routes of Significance in community
- Traffic volumes
- Population
- Connectivity
- Ability to share data with multiple parties
 Ability to implement proposed solution in a timely fashion [30%]

Recommendation

Approve evaluation criteria for traffic signal data sharing and Waze/511DFW projects

Contact Information

Thomas J. Bamonte, Program Manager

tbamonte@nctcog.org

469-600-0524

@TomBamonte

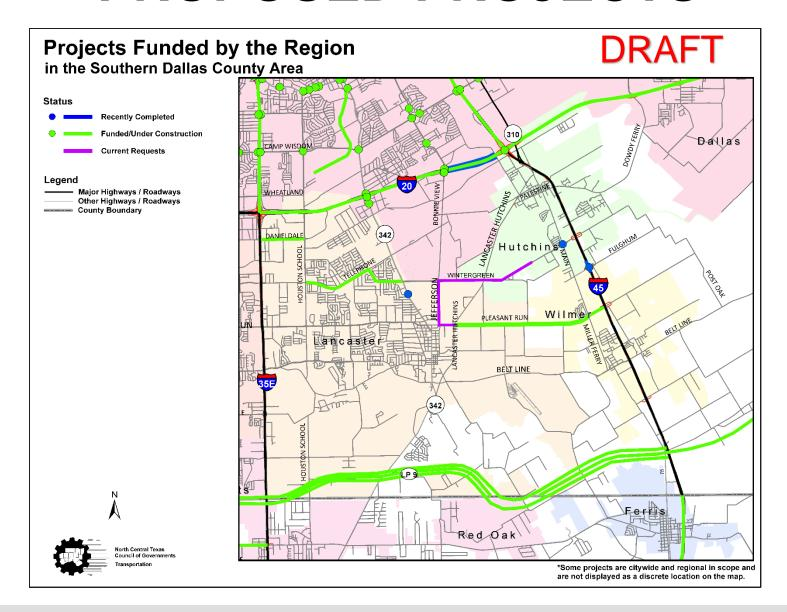
SOUTHERN DALLAS COUNTY PARTNERSHIP

SURFACE TRANSPORTATION TECHNICAL COMMITTEE
APRIL 28, 2017

BACKGROUND

- A partnership is proposed between Dallas County, the City of Lancaster, the City of Hutchins, and the Regional Transportation Council (RTC) to assist in funding two projects in southern Dallas County:
 - Jefferson Avenue/Pleasant Run Road
 - Wintergreen Road
- These projects have important regional benefits:
 - Provide connections to intermodal facilities
 - Provide connection to IH 45
 - Future connection to Loop 9
 - Provides backbone for future freight rail improvements and investments in the area

PROPOSED PROJECTS



PROPOSED FUNDING PARTNERSHIP

DRAFT

(\$ in Millions)

Location	Fiscal Year	Description	RTC	City of Lancaster	City of Hutchins	Dallas County	Total Funding
Jefferson Avenue/ Pleasant Run Road	2019	Widen 2 to 4 Lanes	\$8.42	\$1.04	\$0.00	\$1.04	\$10.50
Wintergreen Road	2019	Widen 2 to 4 Lanes	\$9.58	\$1.96	\$2.00	\$3.96	\$17.50
Total			\$18.00	\$3.00	\$2.00	\$5.00	\$28.00

BENEFITS OF PARTNERSHIP

- Strategic partnership with regional partners
- Leverages local and federal funding
- Improves access to intermodal facilities
- Improves access for Environmental Justice communities

ACTION REQUESTED

- Recommend the RTC to approve the proposed funding partnership with Dallas County, City of Lancaster, and City of Hutchins for roadway projects in southern Dallas County.
- Administratively amend the 2017-2020 Transportation Improvement Program (TIP)/Statewide Transportation Improvement Program (STIP) and other planning/administrative documents to incorporate these changes.

TIMELINE

November 2016

Coordination with County and Cities

-March 2017

April 2017

Public Meetings

STTC Action

May 2017

RTC Action

August 2017

Inclusion in the 2017-2020 TIP/STIP

CONTACT

Adam Beckom, AICP
Principal Transportation Planner
(817) 608-2344
abeckom@nctcog.org

Christie Gotti
Senior Program Manager
(817) 608-2338
cgotti@nctcog.org

Amanda Long-Rodriguez
Transportation Planner
(817) 608-2367
along@nctcog.org



DEVELOPMENT OF THE 2019-2022 TIP

Information and **Upcoming Schedule**

Surface Transportation Technical Committee

April 28, 2017







2019-2022 Transportation Improvement Program for North Central Texas

PROCESS

- 1. Review all existing projects and solicit additional locally funded projects
- 2. Make needed adjustments to existing projects (staging, funding, scope)
- 3. Develop revised project listings
- 4. Balance project listings to estimated revenue
- 5. Conduct Mobility Plan and Air Quality review
- Solicit public review (process, draft listings, final listings)
- 7. Finalize project listings and submit to partners

MEETING EXPECTATIONS

- Meetings to discuss individual projects will be:
 - In-Person
 - Conference Calls
 - "Clustered"

Who needs to attend?

- Project managers that can answer questions about the status of projects in question
- Fiscal managers to answer questions about expenditures, agreements, and invoicing
- Texas Department of Transportation (TxDOT) staff will be present to help set realistic expectations regarding timing and process

MEETING EXPECTATIONS:

Project Status Update

Information is needed by phase

- Engineering
- Environmental
- Right-of-Way (ROW)
- Utilities
- Construction/Implementation

Start and End dates

- Estimated dates if phase has not started
- Actual dates if phase has been started
- Dates provided must be realistic given the realities of project implementation steps

Local Match availability

• When will the local match be available? (If required)

MEETING EXPECTATIONS:

Project Financial Information

Status of Agreements

- Local Project Advance Funding Agreements (LPAFA) with TxDOT
- Interlocal agreements with North Central Texas Council of Governments (NCTCOG)

Invoicing

- Timely billings to TxDOT (Federal/State funds)
- Monthly reporting to the Revenue and Project Tracking System (RAPTS) for Regional Toll Revenue (RTR) projects

MEETING EXPECTATIONS:

Requests for Project Modifications

- Venue for requesting:
 - Changes to Scope or Limits
 - Funding Changes
 - Advancing or delaying a project (subject to financial constraint)
 - Requests for additional funding will be taken during the meetings, and reviewed against funding availability
 - Cost savings at project completion
 - Certain changes may or may not be possible depending on expenditure levels
 - Changes to Implementing Agency

FOCUS AREAS

- ❖ Projects on the 10 Year Milestone Policy List
- Projects on the Federal Highway Administration (FHWA) Inactive List
- ❖ Projects on the FHWA Preliminary Engineering (PE) Audit List
- ❖ Projects in the Transportation Alternative Program (TAP)
- Projects requesting to be placed in the first year of the new TIP (FY 2019)

TIMELINE/ACTION TABLE

May-Aug 2017	Meeting with implementing agencies
Jun 2017-Jan 2018	Data input, financial constraint, and analysis
Feb 2018	Draft listings- STTC information
Mar 2018	Draft listings- RTC information
	Public meetings- draft listings
Apr 2018	Final listings- STTC action
May 2018	Final listings- RTC action
Summer 2018	Final document to TxDOT
Aug 2018	Anticipate TxDOT Commission approval
	(for STIP)
Oct 2018	Anticipate federal/State approval (STIP)

Questions/Comments?

Adam Beckom, AICP

Principal Transportation Planner Ph: (817) 608-2344 <u>abeckom@nctcog.org</u>

Heather Haney

Transportation Planner
Ph: (817) 695-9266
hhaney@nctcog.org
(**Denton, Wise, Parker**)

Amanda Long-Rodriguez

Transportation Planner
Ph: (817) 608-2367
<u>along@nctcog.org</u>
(Dallas, Kaufman, Ellis)

Christie Gotti

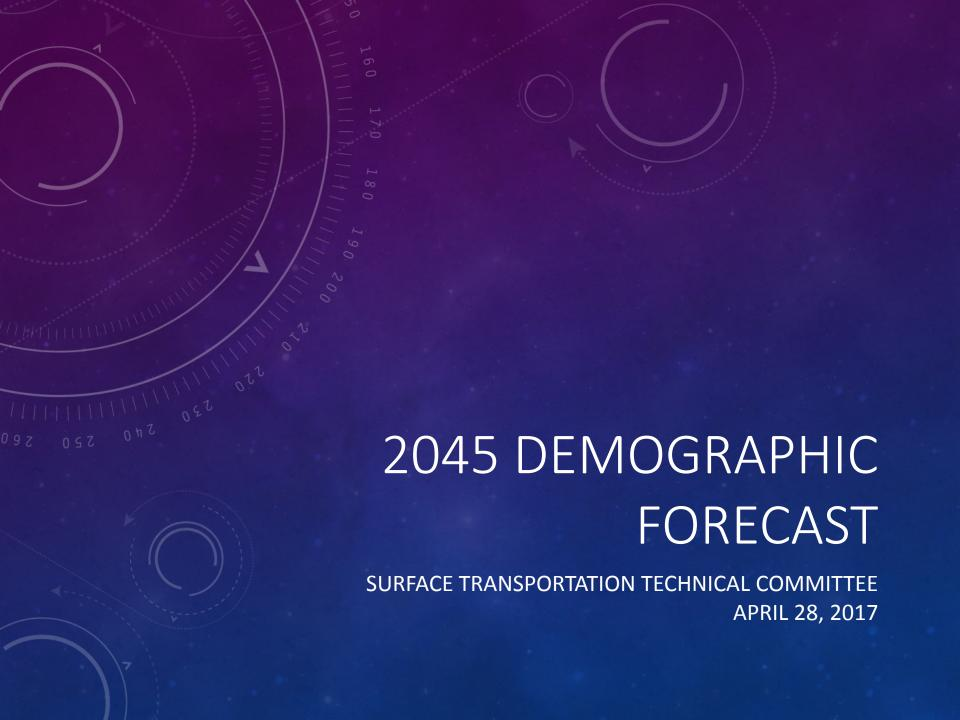
Senior Program Manager Ph: (817) 608-2338 cgotti@nctcog.org

Brian Dell

Transportation Planner
Ph: (817) 704-5694
bdell@nctcog.org
(Tarrant, Hood, Johnson)

Gregory White

Transportation Planner
Ph: (817) 608-2378
gwhite@nctcog.org
(Collin, Hunt, Rockwall)



BACKGROUND

The demographic forecasts provide a common base for regional planning and resource allocations. The forecasts are widely used by cities, counties, and partner agencies.

- Demographic forecasting process at NCTCOG is a data-driven analytical approach with input/feedback from stakeholders
- Aggregate (region/county) and disaggregate (traffic survey zone) levels
- Current demographic forecast is through the year 2040 and was adopted by the NCTCOG Executive Board in May of 2015

Need for 2045 Demographics

AIR QUALITY CONFORMITY:

EPA Adequacy on Latest Motor Vehicle Emission Budgets (MVEB)

 $NO_x = 130.77$ tons per day

VOC = 64.91 tons per day

Conformity Deadline = November 23, 2018

New 2015 Ozone Standard Nonattainment Designations October 2017
 Conformity Deadline = Late 2018 – Early 2019

TRANSPORTATION IMPROVEMENT PROGRAM (TIP):

Inventory 2019-2022 Surface Transportation Projects

METROPOLITAN TRANSPORTATION PLAN (MTP) UPDATE:

- Incorporate Projects funded from the 85th Texas Legislative Session
- Account for Most Recent Project Development Initiatives, including HB20 10-Year Planning Effort
- Incorporate Modern Day "People Mover" Systems
- Ensure Environmental Documentation Consistency
- Address of New Federal and State Performance Measures

2045 FORECAST METHODOLOGY BUILD FROM ADOPTED 2040 FORECAST

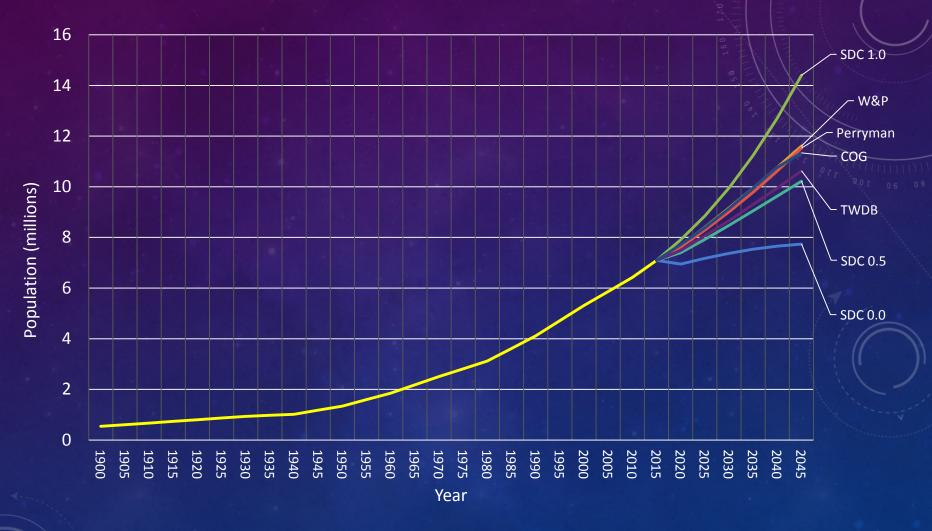
- Determine 2045 Control Totals
- Growth in each county based on extrapolation of year 2005 through year 2040 trend
- Build and Execute Urbanization Model to 2045
 - Utilize observed LandSat imagery tracking development patterns and vacant land
 - Utilize same Future Land-use Plans as 2040 Forecast
 - Use the current 2040 Forecast footprint to predict 2040 to 2045 change
- Local Government/Agency Review
- Executive Board adopts 5-year extension only

CONTROL TOTALS



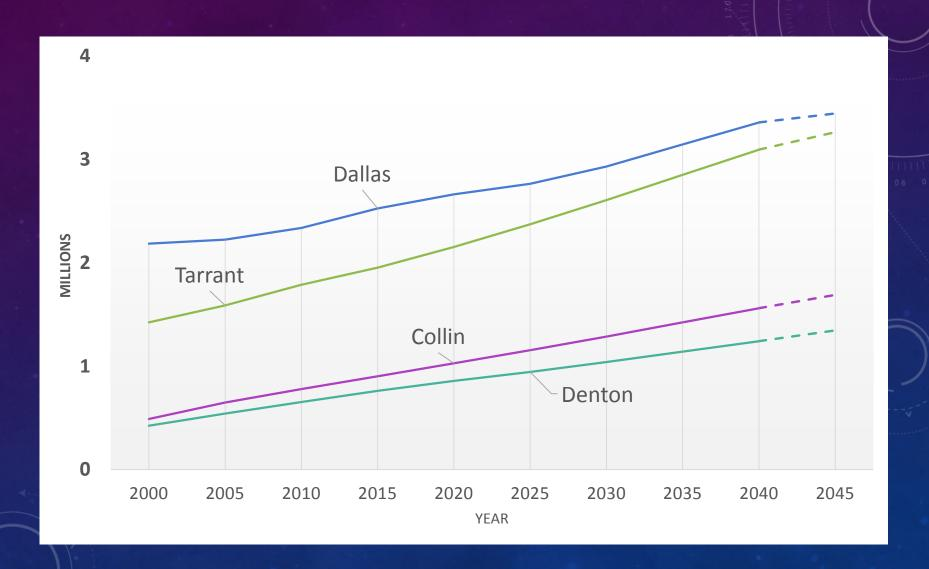
Note: Historical figures are total population. Projected figures are household population.

CONTROL TOTALS - POPULATION



COG – North Central Texas Council of Governments Perryman – The Perryman Group SDC – Texas State Data Center (State Demographer) TWDB – Texas Water Development Board W&P – Woods & Poole Economics, Inc. 1900 – 2015 Data: US Census Bureau, NCTCOG

2045 CORE COUNTY POPULATION GROWTH



2045 COUNTY POPULATION FORECAST

County	2005	2040	2045	2040 - 2045 Change	2040 - 2045 % Change
Collin	647,831	1,560,421	1,689,170	128,749	8.3%
Dallas	2,224,183	3,357,469	3,445,189	87,720	2.6%
Denton	541,622	1,241,681	1,346,314	104,633	8.4%
Ellis	128,123	283,898	300,955	17,057	6.0%
Hood	45,934	81,578	85,739	4,161	5.1%
Hunt	80,978	131,022	134,291	3,269	2.5%
Johnson	138,231	252,521	262,868	10,347	4.1%
Kaufman	86,119	210,097	224,205	14,108	6.7%
Parker	98,950	195,286	206,811	11,525	5.9%
Rockwall	59,578	166,357	181,561	15,204	9.1%
Tarrant	1,587,173	3,094,649	3,263,616	168,967	5.5%
Wise	54,568	101,865	105,796	3,931	3.9%
Total	5,695,295	10,676,844	11,246,516	569,672	5.3%

COUNTY POPULATION GROWTH SHARES

				Share of
			2040 - 2045	2040 - 2045
County	2040	2045	Growth	Growth
Collin	1,560,421	1,689,170	128,749	22.6%
Dallas	3,357,469	3,445,189	87,720	15.4%
Denton	1,241,681	1,346,314	104,633	18.4%
Ellis	283,898	300,955	17,057	3.0%
Hood	81,578	85,739	4,161	0.7%
Hunt	131,022	134,291	3,269	0.6%
Johnson	252,521	262,868	10,347	1.8%
Kaufman	210,097	224,205	14,108	2.5%
Parker	195,286	206,811	11,525	2.0%
Rockwall	166,357	181,561	15,204	2.7%
Tarrant	3,094,649	3,263,616	168,967	29.7%
Wise	101,865	105,796	3,931	0.7%
MPA	10,676,844	11,246,516	569,672	100.0%

TIMETABLE

- January-February 2017
 - Select Control Totals
 - Finalize 2040 to 2045 Urbanization Model
- March-April 2017
 - Develop 2045 Forecast
 - Conduct internal review
- May-June 2017
 - Local Review
- July 2017
 - Incorporate Local Review feedback
- August 2017
 - Executive Board Approval

LOCAL REVIEW

- Local input is a critical part of the process
- Modeling process incorporates future plans (gathered in 2013)
- Local review of the output provides additional information that NCTCOG staff can use to refine forecasts
- Review of 2045
 - Builds off existing forecast, so emphasis is on 2040-2045 change
 - NCTCOG will furnish city's share of change for each TSZ

SUPPORTING RESOURCES

- Demographic Data
 - US Census Bureau
 - Texas State Data Center (State Demographer)
 - NCTCOG Annual Population Estimates
- Employment Data
 - US Bureau of Economic Analysis
 - US Census Bureau
 - NCTCOG Small-area Estimates Program
- Development/Land Use
 - NCTCOG Development Monitoring, Land Use Inventories, Ortho Photos, various GIS Data Layers (e.g. water, slope, elevation, roads)
 - US Geological Survey/NASA Satellite Imagery
 - Local Governments Comprehensive Plans, Developments, Land Use

2045 FORECAST CONTACTS

Mark Folden

Research and Information Services

817 608 2387

mfolden@nctcog.org

Donna Coggeshall

Research and Information Services

817 685 9168

dcoggeshall@nctcog.org

Arash Mirzaei

Transportation

817 695 9261

amirzaei@nctcog.org

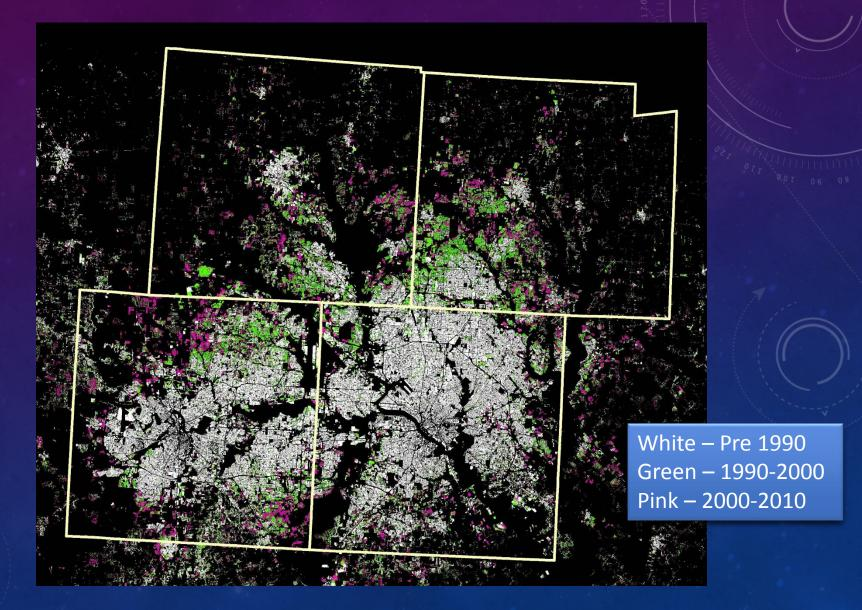
Dan Kessler

Transportation

817 695 9248

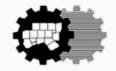
dkessler@nctcog.org

2045 DEMOGRAPHIC FORECAST



LEGISLATIVE UPDATE

Surface Transportation Technical Committee April 28, 2017



Rebekah Hernandez North Central Texas Council of Governments

Upcoming Dates of Interest

- May 8 Last Day for House Committees to Report House Bills
- May 11 Last Day for House to Consider House Bills on 2nd Reading
- May 20 Last Day for House Committees to Report Senate Bills
- May 29 Last Day of Session, Sine Die
- June 18 Last Day Governor Can Veto Bills

State Budget

SB 1 General Appropriations Bill, Passed Both Chambers, Conference Committee Announced

SENATE PASSED SB 1

\$217.7B in All Funds

\$106.3B in State Spending

\$28.4B Total TxDOT

Delays \$2.5B Proposition 7 Transfer

Includes HSR Rider

\$71M/year for TERP

HOUSE PASSED SB 1

\$218.2B in All Funds

\$106.8B in State Spending

\$28.4B Total TxDOT

Uses Rainy Day Fund for Other Purposes (Not Transportation)

No HSR Rider

\$118M/year for TERP

Air Quality

LIRAP/LIP

- **HB 2321** Modernizes, Adds Flexibility to LIRAP/LIP Full House Approved 4/27/17 (SB 2003)
- **HB 402** Expands LIP projects; 90% of Funds Generated Returned to County (applies to Harris Co.) Passed House 4/6/17

Emissions

• **HB 2568, 2569** Limits or Eliminates the Motor Vehicle Emissions Inspection – Passed House Committee 4/27/17, Pending 4/18/17

TERP

• **SB 26** Updates TERP, Extends Expiration Date – Senate Approved 3/14/17, Referred to House Committee 4/18/17

High-Speed Rail

- SB 977 Prohibits State
 Money for Private HSR;
 Senate Approved 4/18/17
- SB 979 Property Owner Repurchase Property if Not Used for HSR; Senate Approved 4/18/17
- SB 981 Compatibility of HSR Train Technology; on Senate Intent Calendar

SB 975 Security Requirements for HSR; Senate Approved 4/24/17

SB 980 Prohibits State
Funds for HSR Unless Lien
Secures Repayment;
Committee Approved
4/10/17

HB 3440 Interim
Committee on HSR
Development; Pending in
Committee 4/12/17

CDAs

HB 2861

Statewide CDA Bill

- IH 30 From IH 35W to East of Fielder Rd.
- IH 635E From U.S. Highway 75 to IH 30
- IH 35E From IH 635 to U.S. Highway 380
- Plus Others Throughout the State

Passed House Transportation Committee 4/20/17, Reported From Committee 4/27/17

Transit

SB 385

Requires Voter Approval of Local Acceptance and Use of Federal Funds for Commuter Rail Projects, and to Include In Transportation Plan

Passed Senate Committee, First Placed on Senate Intent Calendar 3/28/17, Placed on Senate Calendar for 5/1/17

Additional Topics of Interest

Safety

- **SB 1588** Ending Safety Inspection Approved in Senate Committee 4/27/17
- **SB 88** Prohibiting Red Light Cameras Passed Full Senate 3/29/17
- **HB 62** Texting while Driving Passed Full House 3/16/17

Automated Vehicles

• **SB 2205** Research/Testing of Automated Vehicle Driving Systems, Passed House Floor 4/27/17

TxDOT Sunset Bill

 SB 312 Passed Senate, Left Pending in House Committee 4/26/17

Contact Information

Rebekah Hernandez

Communications Coordinator

rhernandez@nctcog.org (817) 704-2545

Amanda Wilson, AICP

Program Manager Community Outreach

awilson@nctcog.org

(817) 695-9284

www.nctcog.org/trans/legislative

High-Speed Rail Station Planning Update

Surface Transportation Technical Committee
April 28, 2017

Kevin Feldt



DFW Core Express Service

Current NCTCOG Efforts

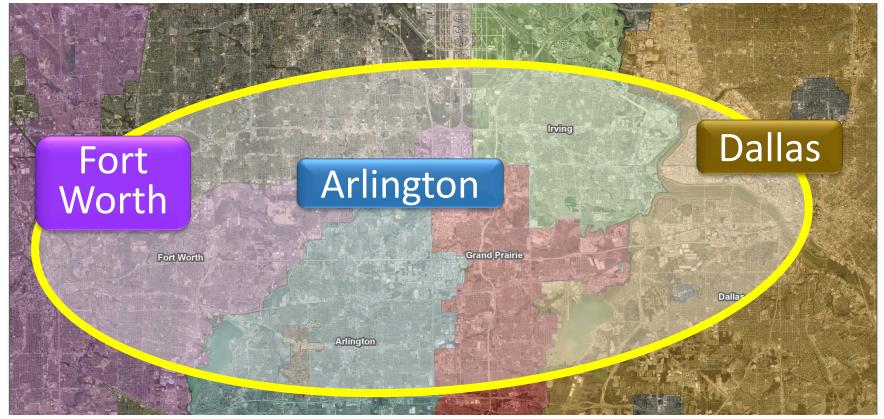
- Investigating Alignment Alternatives
- Assisting in Environmental Process Completion
- **Local Governance Entity**
- Three Station Area Planning Studies





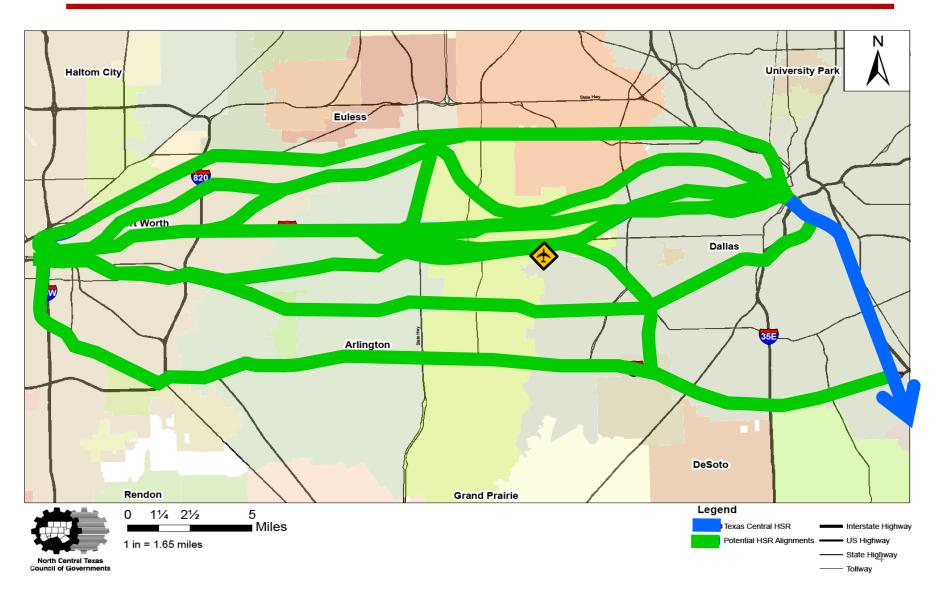
NCTCOG Role

Identify Best Alignment
Coordinate with Consultants on Best Station Location

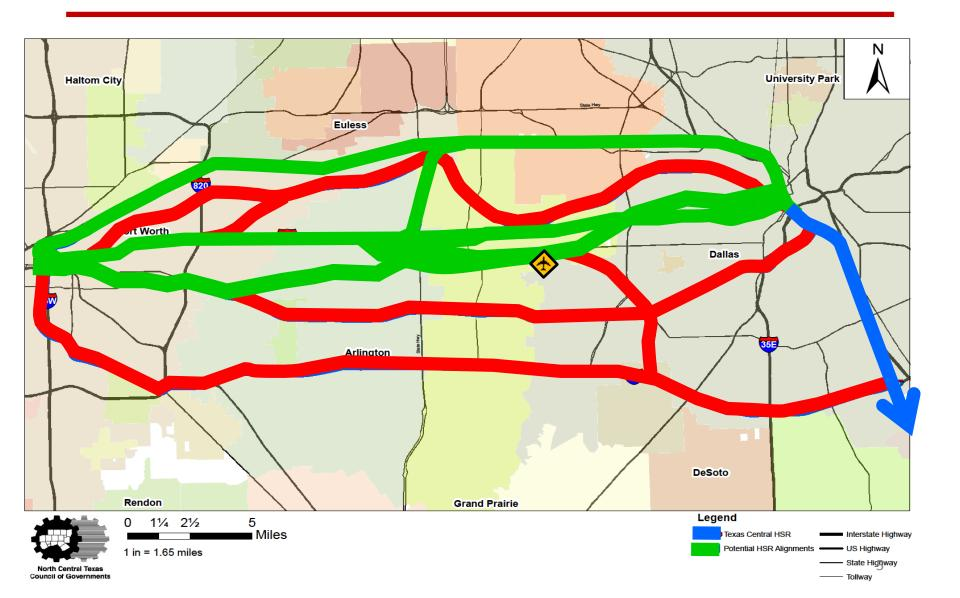




Alignment Corridors Analyzed



Candidate Corridors



Analysis Criteria

Corridor Length

Percent on or Adjacent to Transportation Facility

Percent Adjacent to Residential

Public Facilities Affected within 100 Feet

Percent Above 125 Miles Per Hour

Adjacent to Former Joint Naval Air Station

Meets One-Seat Ride Policy

Meets Three-Station Policy



Consultant Role

Identify Best Station Location
Coordinate with NCTCOG on Best Alignment





Arlington Station Area Study

Study Conducted for the City of Arlington Current Study Efforts

Analyzing Possible Station Locations





Property Owners/Developers

Arlington Business Leaders

FWTA and DART

Coordinating with NCTCOG Alignment Analysis Efforts Completion Expected July 1



Arlington Station Location Criteria

Complimentary Land Uses

Private Sector Participation

Joint Development Opportunities

Site Visibility

Nearby Parking Availability

Ease of Acquisition

Alignment

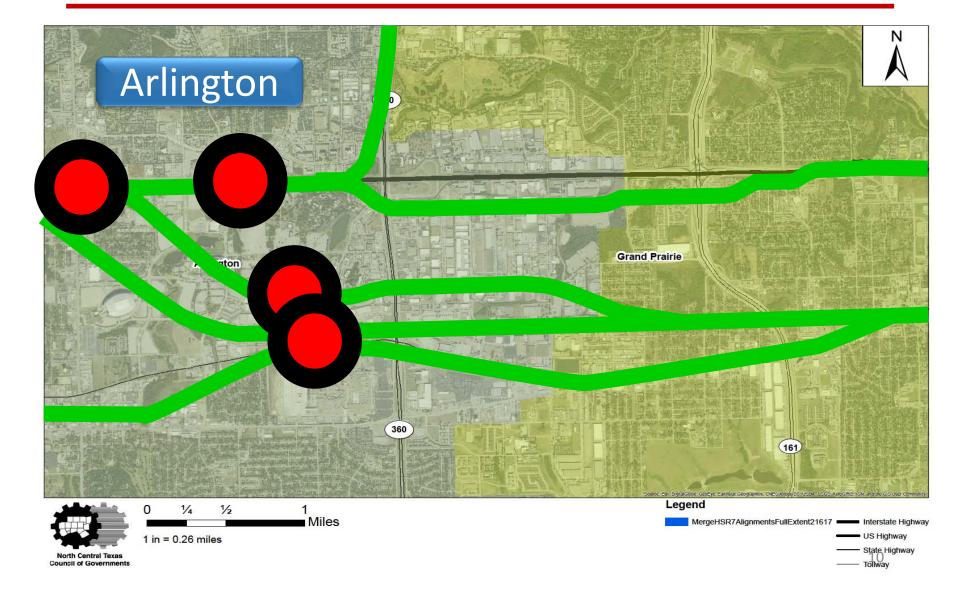
Existing ROW?

Impacts to Existing Land Uses





Potential Arlington Station Areas



Fort Worth Station Area

Study Conducted for the City of Fort Worth
Study Efforts

FORT WORTH

Analyzing Possible Station Locations

Completed Stakeholder Input Meetings

City of Fort Worth and Tarrant County Elected Officials

Fort Worth Housing Solutions (Butler)

Sundance Square and Downtown Business Leaders

FWTA

Coordinating with NCTCOG Alignment Analysis Efforts
Completion Expected July 1



Fort Worth Station Location Criteria

Alignment Options

Land Availability and Ownership

Existing Infrastructure Compatibility

Environmental Justice

Station Area Context

Public Plan Consistency

Partnership Potential

Economic Development Opportunities

Mobility Plan Policies and Recommendations





Potential Fort Worth Station Areas





Next Steps

Continue Coordination with Local Governments

NCTCOG to Complete Alignment Study

Complete Analysis

Develop Recommendations


Present Recommendations





Questions?

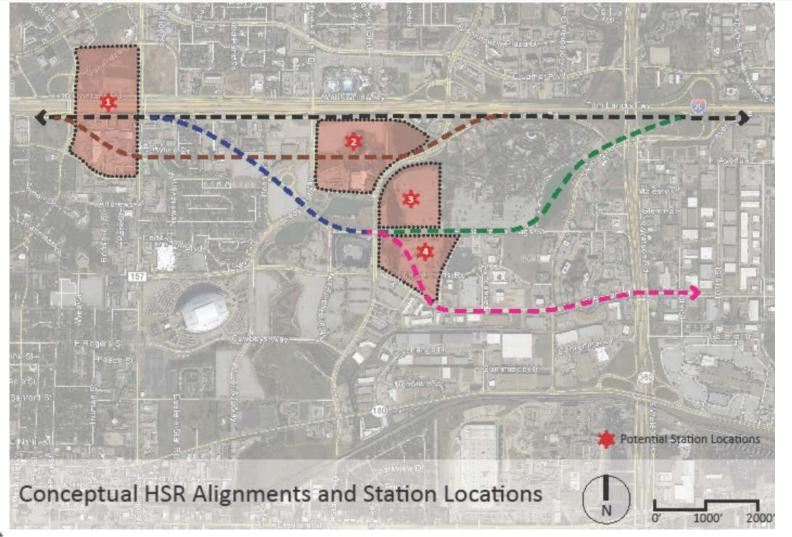
Kevin Feldt, AICP
Program Manager
kfeldt@nctcog.org
(817) 704-2529







Potential Arlington Station Areas





Mobility 45

Surface Transportation Technical Committee
April 28, 2017

Kevin Feldt



Important Dates

Action	Mobility 2040	Mobility 45	Mobility 45 Amendment
RTC Adoption	March 9, 2016	June 14, 2018	~ June 2020
Conformity Determination	November 23, 2016	*November 23, 2018	~ November 2020
Comments	Additional funding Policy bundle emphasis	Take advantage of required conformity New performance measures Emerging Technologies and trends	TBD

^{*} Expected date based on previous determination



Why New Mobility Plan?

New AQ Budgets Found Adequate 11/23/2016

Must Have Conformity Determination Using New Budgets Within 2 Years (11/23/2018)

Best to Restart 4-Year Mobility Plan Clock Simultaneously



New Mobility Plan

New Base Year – 2018

New Horizon Year – 2045



Air Quality (AQ) Conformity Determination

November 23, 2018 (Deadline)

Environmental Documentation Consistency

Consistency with 10-Year Plan

FAST Act Requirements

85th Texas Legislative Session Outcomes



New Features

Revenue Forecast



→ 2045 Demographics

Federal and State Performance Measures

Updated Policies, Programs, and Projects



Mobility 2045

Will Include Projects Requiring Federal or State Funds Through 2021

On- and Off-System Projects Using Federal or State Funds – Coordinate with TxDOT



Emerging Technologies

Automated Vehicle Implementation

Data Sharing

"For Hire" Private Transportation Role

Modern "People Movers"

Shared Vehicles – Flying and Otherwise



Freight

New Federal Funding Sources (FAST Act)

Critical Freight Corridors

Consistency with TxDOT Freight Plan

- Highway Projects
- Multimodal Projects

Regional HAZMAT Routes



NCTCOG Coordination

TxDOT

- Dallas, Tarrant, Paris Districts
- Central Office

Transportation Authorities

- NTTA
- FWTA, DCTA, DART
- Small Transit Providers
- **➡** Local Governments
 - **Public**



Parallel Activities

2019-2022 TIP

Air Quality Conformity



2019-2022 TIP

Transportation Improvement Program (TIP)

Federal and State Mandated Inventory of Transportation Projects

Contains Projects Funded with Local, State, and Federal Funding Sources

Covers Four Years of Available Funding

Updated on a Quarterly Basis

Re-Developed Every Two Years




The TIP Funds the First 4 Years of the MTP





TIP Development Process

- 1. Review all Existing Projects and Solicit Additional Locally Funded Projects
- 2. Make Needed Adjustments to Existing Projects (Staging, Funding, Scope)
- 3. Develop Revised Project Listings
- 4. Balance Project Listings to Estimated Revenue
- 5. Conduct Mobility Plan and Air Quality Review
- 6. Solicit Public Review (Process, Draft Listings, Final Listings)
- 7. Finalize Project Listings and Submit to Partners





TIP Timeline

Meet with Implementing Agencies	
Data Input, Fiscal Constraint, Analysis	
STTC and RTC Information – Draft Listings	
Public Meetings – Draft Listings	
STTC Action – Final Listings	
RTC Action – Final Listings	
Final Document to TxDOT	
Anticipate TxDOT Commission Approval	
for Statewide TIP (STIP)	
Anticipate Federal/State Approval (STIP)	
•	



Air Quality (AQ) Conformity

Analysis Years

- 2018 (base year)
- New 2015 Ozone NAAQS Attainment Year:

(Designation/Classification Announced October 2017)

- 2021 (if classified "marginal") or
- 2024 (if classified "moderate")
- 2027
- 2037
- 2045 (horizon year for MTP)



Schedule

Milestone	Date
Partner Project Revision Deadline	August 31, 2017
Mobility 2045 Draft	April 1, 2018
Public Involvement	April 9, 2018
2019-2022 TIP (STTC Action)	April 27, 2018
2019-2022 TIP (RTC Action)	May 10, 2018
Mobility 2045 and AQ Conformity (STTC Action)	May 25, 2018
Mobility 2045 and AQ Conformity (RTC Action)	June 14, 2018
Air Quality Conformity DOT Determination Deadline	November 23, 2018



Next Steps

Public Meetings

- May 9 Richardson
- May 10 NCTCOG
- May 15 North Richland Hills

RTC Kick-off

May 11

Conformity Pre-Analysis Conference Call

May 18

Transportation Partner Project Submittal Training



Questions?

Dan Lamers

Senior Program Manager dlamers@nctcog.org (817) 695-9263

Kevin Feldt

Program Manager kfeldt@nctcog.org (817) 704-2529

Mitzi Ward

Principal Planner mward@nctcog.org (817) 695-9272

mobilityplan@nctcog.org



FLEETS FOR THE FUTURE UPDATE AND BOOTCAMP INVITATION

Surface Transportation and Technical Committee April 28, 2017







Project Overview

Focuses on reducing the incremental costs of alternative fuel vehicles (AFVs) and supporting infrastructure.



National Partnership



Mid-America Regional Council (MARC)

- · Greater Kansas City: 1.8 million
- · Mo. and Kan. bi-state: 8.842 million

Metropolitan Washington COG (MWCOG)

- · District of Columbia: 4.7 million
- · Suburban Md., northern Va.: 14.376 million

Metropolitan Area Planning Council (MAPC)

- · Greater Boston: 4.732 million
- Mass, 6,547 million

North Central Texas Council of Governments (NCTCOG)

- Dallas-Fort Worth: 6.603 million
- Texas: 25.145 million

Pima Association of Governments (PAG)

- Tucson: 980,263
- Ariz.: 6.392 million

Clean Cities Coalition outreach areas:

New York, Ohio, Utah, Washington

Considerations of AFV Deployment

Advantages

Feasibility

Total Cost of Ownership Approach

Sustainability Initiatives

High Utilization Rates

Use of Central
Parking
Facilities

Importance of Maintenance Costs

Return on Investment

Lower Fuel Prices

Route Predictability

Regional Cooperative Procurement

Focusing on local public fleets

Organizing the cooperative procurement of select vehicles to obtain volume discounts that fleets could not access individually

Releasing a vehicle bid Request for Proposals (RFP) to confirm vehicle specs with unique tiered-volume pricing

Regional Cooperative Procurement Anticipated Vehicles



Propane Vehicles



Electric Vehicles (EV)

Plug-In Hybrid Electric Vehicles (PHEV)



Natural Gas Vehicles

Regional Cooperative Procurement Anticipated Process

Fleet signs "soft commitment" with NCTCOG

Summer 2017



NCTCOG pools vehicle purchase commitments from participating fleets

Late September 2017



NCTCOG procures vehicles through vehicle bid contract to obtain volume discounts

October 2017



Each participating fleet coordinates directly with vendor for purchase order

November 2017



Attend Our Fleets for the Future Bootcamp

When: May 24, 2017 from 10 am - 2 pm

Where: North Central Texas Council of

Governments (NCTCOG) in Arlington



Lunch will be provided!

Regional Cooperative Procurement How to Get Involved

Action Steps:

- Share Opportunity with Procurement and Fleet Staff
- 2. Evaluate Fleet Possibilities and Budget for Fiscal Year 2018
- 3. Complete the Soft Commitment Form









Bailey Muller

Air Quality Planner

bmuller@nctcog.org

817-695-9299

Lori Clark

Principal Air Quality Planner

Iclark@nctcog.org

817-695-9232

Website: www.nctcog.org/f4f







CLEAN AIR ACTION DAY JUNE 23, 2017

Surface Transportation Technical Committee

Whitney Vandiver, Communications Coordinator



April 28, 2017



What is Air North Texas?



A public awareness campaign that encourages residents of North Texas to make clean air choices

Composed of a coalition of regional organizations committed to improving the air in North Texas



Air North Texas aims to generate a consistent regionwide brand that promotes behavioral and lifestyle changes that impacts our health and the environment


Challenge Actions



Do at least one thing to help improve air quality on Friday, June 23, 2017

Example actions are:

- Carpool
- Take lunch to work
- Use mass transit
- Bike or walk
- Combine errands
- Telecommute
- Avoid idling
- Maintain vehicle



More at www.airnorthtexas.org/cleanairactionday

How STTC Members Can Participate on June 23



Carpool to the June STTC meeting

Join the June STTC meeting remotely instead of attending in person (more details to come)

Become an Air North Texas partner and bring signed partner agreement to June 23 STTC meeting or submit to airnorthtexas@nctcog.org

Implement a Clean Air Action Day Challenge at your organization

Challenge Overview



Challenge each department within your organization to participate in Clean Air Action Day

The department within your organization with the highest percentage of participation will be recognized

Organization with the highest participation will receive recognition

Challenge Implementation



Notify Air North Texas staff that you will be implementing a challenge at your organization by June 5, 2017, with the following information:

- Organization/entity
- Challenge contact person
- Number of departments

- Number of employees
- Brief description of your challenge to be implemented
- Rewards you plan to provide

You may request Clean Air Action Day Challenge artwork, materials, template notification email, etc. from Air North Texas staff at airnorthtexas@nctcog.org.

Additional details for challenge implementation will be provided through email.

Air North Texas Partners































































American Lung Association NCTCOG

- DFW Region Brookhaven College

City of Anna

City of Arlington

City of Bedford City of Cedar Hill

City of Dallas

City of Denton

City of Fort Worth

City of Grand Prairie

City of Grapevine

City of Kennedale

City of Mesquite

City of North Richland Hills

City of Plano

City of Richardson

Cedar Valley College

DART

DCTA

DFW Airport

Health and Wellness Alliance for Children

Hood County

Insta-brite Technologies

The North Texas Commission

Dallas County

Parker County

Tarrant County

TxDOT – Dallas District

TxDOT – Fort Worth District

U.S. Green Building Council - North Texas Chapter

University of North Texas Health Science Center

University of Texas at

Arlington

UT Southwestern

The-T

Contacts



Whitney Vandiver Communications Coordinator 817-704-5639

wvandiver@nctcog.org

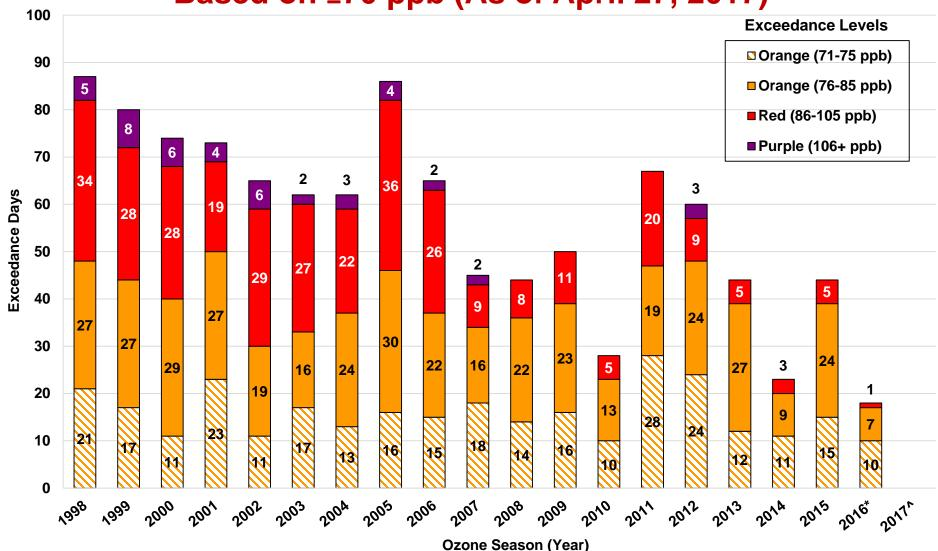
Mindy Mize
Program Manager
817-608-2346
mmize@nctcog.org

airnorthtexas@nctcog.org

www.airnorthtexas.org

EIGHT-HOUR OZONE HISTORICAL TRENDS





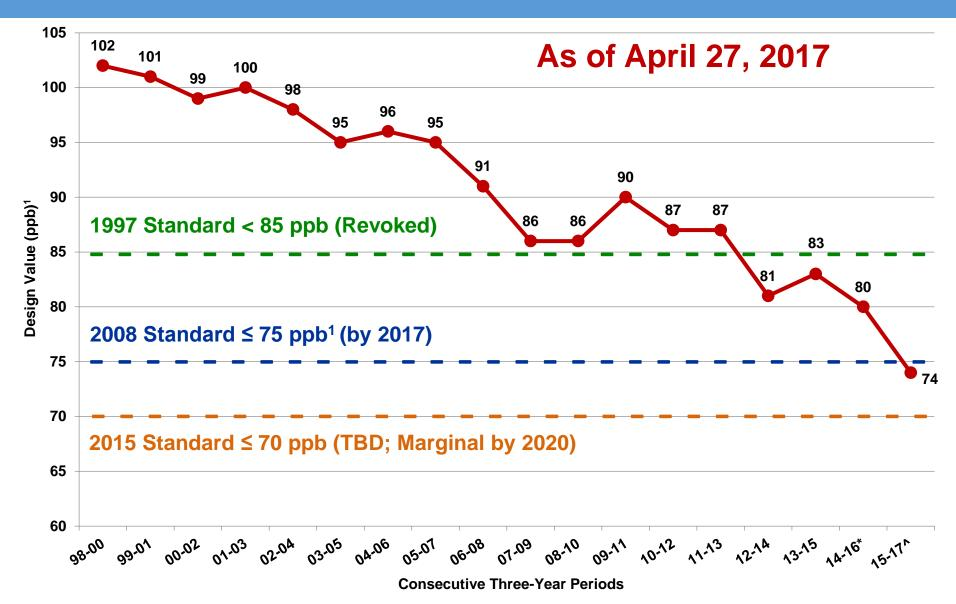
Exceedance Level indicates daily maximum eight-hour average ozone concentration. Exceedance Levels are based on Air Quality Index (AQI) thresholds established by the EPA for the for the revised ozone standard of 70 ppb.

*Data not certified by TCEQ.

^Not a full year of data.

Source: TCEQ, http://www.tceq.state.tx.us/cgi-bin/compliance/monops/8hr_monthly.pl
ppb = parts per billion

EIGHT-HOUR OZONE HISTORICAL TRENDS



¹Attainment Goal - According to the US EPA National Ambient Air Quality Standards, attainment is reached when, at each monitor, the Design Value (three-year average of the annual fourth-highest daily maximum eight-hour average ozone concentration) is equal to or less than 70 parts per billion (ppb). *Data not certified by the Texas Commission on Environmental Quality.

^Not a full year of data. Source: NCTCOG TR Dept