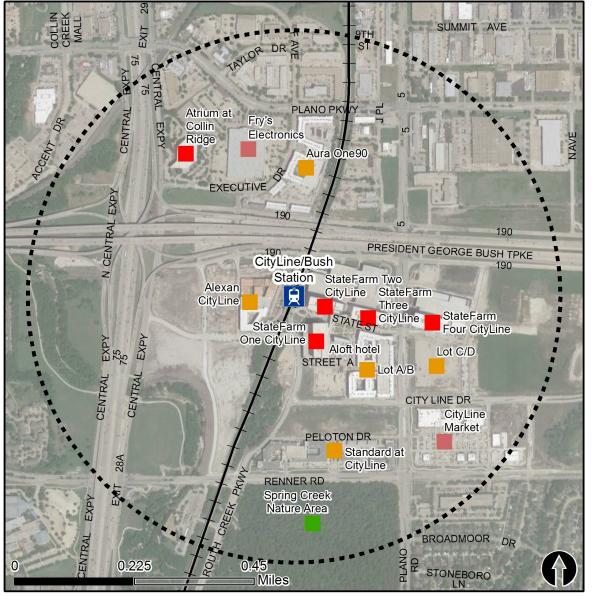
Rail Station Fact Sheet – CityLine/Bush Station

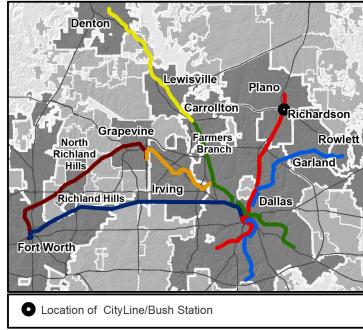





Station Overview

CityLine/Bush Station is located just south of the President George Bush Turnpike and east of US 75 in Richardson. The station opened in 2002 and is served by the DART Rail Red Line and rush hour weekday trips of the Orange Line.

Regional Rail Transit Lines





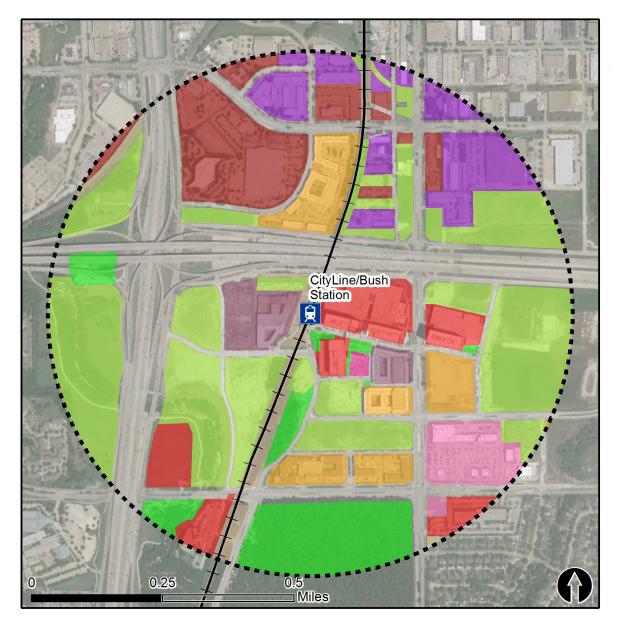
Rail Station Fact Sheet – CityLine/Bush Station



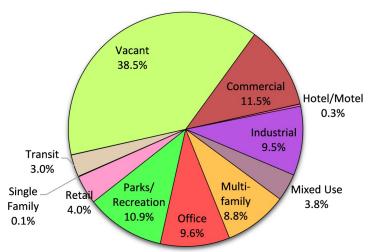
Station Characteris	tics ¹	Station Area Characteristics (1/2 mile radius)	
Address	1300 E. President George Bush Highway	Demographics ³	
City	Richardson	Total Population	8,439
Agency	Dallas Area Rapid Transit	Population Density (pop/sq. mile)	1,342
Rail Line(s)	Red Line, Orange Line	Average Median Age	37
Corridor	North Central (NC)	Average Median Income	\$75,888.00
Year Opened	2002		
Park & Ride Spaces	1,193	Housing ³	
		Total Housing Units	3,497
Ridership ¹		Housing Density (units/sq. mile)	556
2015 Avg. Weekday	1,282	Percent Occupied	92%
2015 Avg. Saturday	422	Percent Owner-Occupied	47%
2015 Avg. Sunday	247	Percent Renter-Occupied	53%
2014 On-Board Trai	nsit Survey: Access Mode to Station ²	Commute To Work ³	
Bike	1.6%	Percent Automobile	87.5%
Drive Alone	49.1%	Percent Drive Alone	80.2%
Carpool	1.5%	Percent Carpool	7.3%
Walk	9.8%	Percent Transit	1.5%
Drop Off	25.3%	Percent Bike	0.0%
Other	0.0%	Percent Walk	1.4%
Transit Transfer	12.7%	Percent Other	2.1%
		Percent Work from Home	7.4%
Station Area Plans and Studies		Percent Zero-Vehicle Households	3.9%
Title	Advisory Services Panel Report: A Plan for Transit Oriented Development; Richardson, TX		
Publisher	Urban Land Institute	Traffic Survey Zone 2017 Employment Forecast ²	
Year	2000	Total Jobs	28,327
Web Location	http://www.cor.net/todplans	Job Density (jobs/sq. mile)	6,674

Land Use (2016) - CityLine/Bush Station

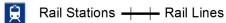




Land Use Percentages

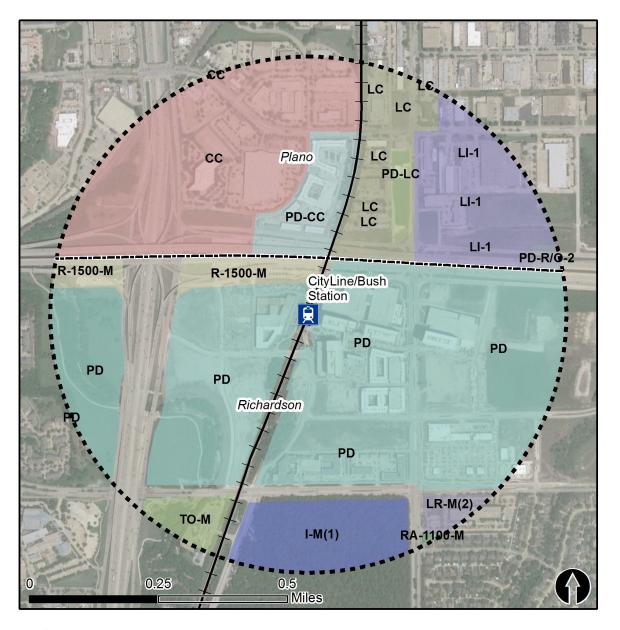






Zoning (2016) – CityLine/Bush Station





Zoning Districts

Plano

CC - Corridor Commercial

LC - Light Commercial

LI-1 - Light Industrial 1

PD – Planned Development

R/O-2 - Retail/General office

Richardson

I-M(1) – Industrial

LR-M(2) - Local Retail

PD - Planned Development

R-1500-M - Residential

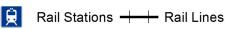
RA-1100-M – Residential Attached

TO-M – Technical Office

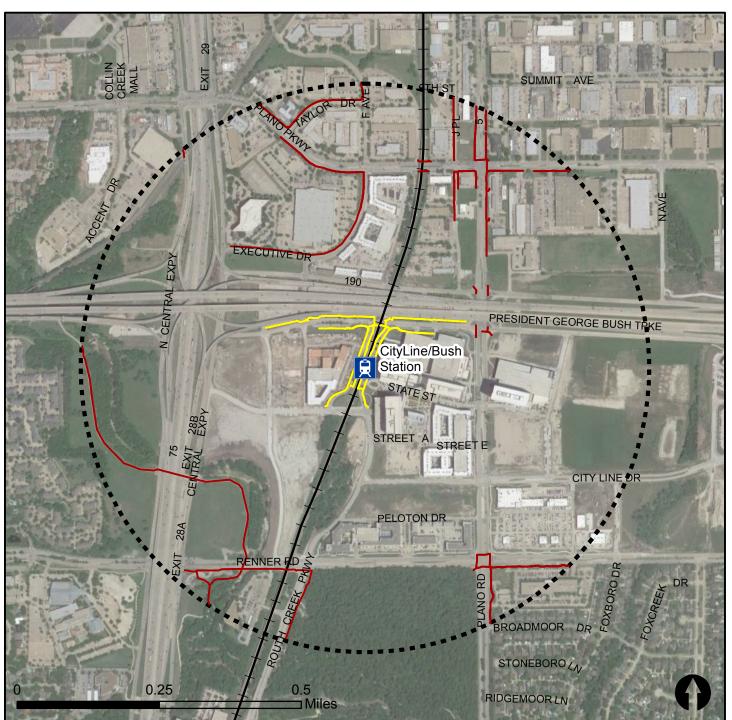
For more information on zoning, please visit the City of Richardson Planning & Zoning website at: https://www.cor.net/index.aspx?page=328

City of Plano Planning & Zoning website at: http://www.plano.gov/1259/Zoning-Ordinance





Pedestrian Routes to Rail - CityLine/Bush Station Last Updated: February 2015









Rail Stations



Station Buffer





Existing sidewalk facilities within a 0.5 mile walk distance



Existing sidewalk facilities greater than a 0.5 mile walk distance

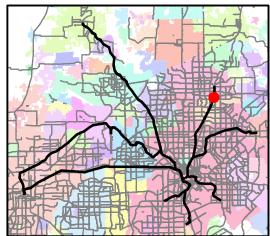


Existing sidewalk facilities that disconnected due to a gap in the

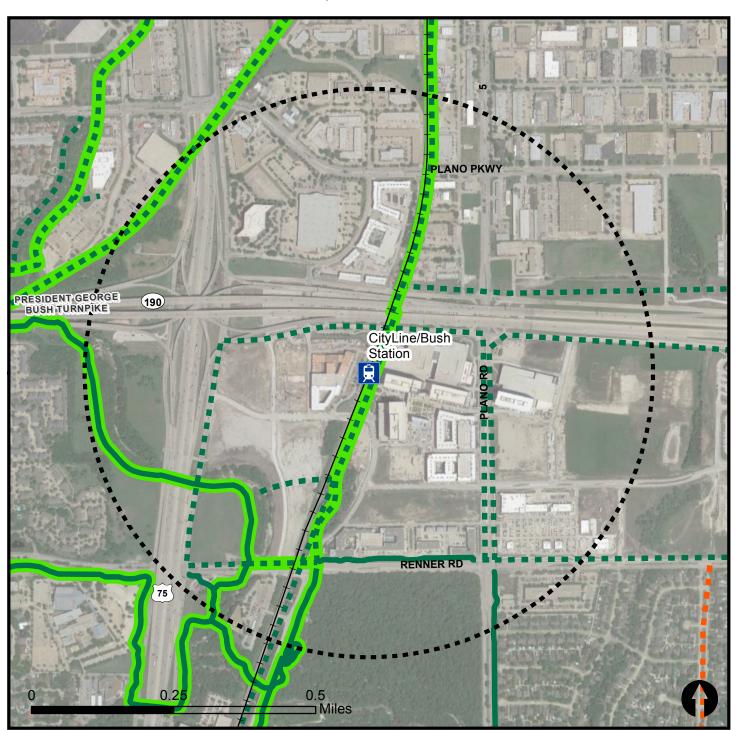
Project Overview

The Pedestrian Routes to Rail study identifies all existing pedestrian facilities within a half-mile radius of existing light rail and commuter rail stations in the Dallas-Fort Worth region based on 2014 data. ArcGIS Network Analyst tool was used to identify continuous facilities that are less than or greater than a half-mile actual walking distance to a station. The maps also reflect existing facilities that are disconnected due to gaps or other barriers not allowing a continuous pedestrian route to a station. The maps do not reflect the condition or ADA compliance of the existing infrastructure. More information on the Routes to Rail study and methodology is available at:

nctcog.org/RoutesToRail



Bicycle Routes to Rail - CityLine/Bush Station Last Updated: October 2016





Legend



Rail Stations





Rail Lines



On-Street Bikeway, Existing



On-Street Bikeway, Planned



2040 Veloweb



Off-Street Path, Existing



Off-Street Path, Planned

Project Overview

The Bicycle Routes to Rail study identifies all existing and planned bikeways in proximity to existing or under-construction light rail and commuter rail stations in the Dallas / Fort Worth region based on 2016 data. The maps reflect off-street paths (trails) and streets designated by local adopted master plans for dedicated bikeways (e.g. bike lanes, cycle tracks) located on the street. In accordance with the Texas Transportation Code, bicyclists have a right to the road. As such, the map does not reflect other roadways around the station that may have signed bike routes or by state law may be used by bicyclists. More information about the Routes to Rail study and methodology is available at:

nctcog.org/RoutesToRail

