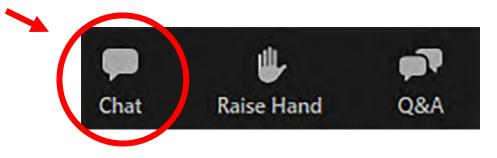
## Welcome

The Southern Dallas County Transit Study public meeting will begin shortly.

Please enter your name and organization in the chat box.



### **THANK YOU**



North Central Texas Council of Governments

## **How to Participate**

There are a few ways you can participate in today's meeting.

- Raise Hand
  - Virtually raise your hand to notify a team member that you have a question.
  - We will unmute you to ask it live or we will message you through Chat if you prefer for a team member to ask it on your behalf.

### – Q&A

 Type your question in Q&A to be answered by a member of our team. <text>

### **POLLING QUESTION**

### What city do you live in?

- A. Cedar Hill
- B. DeSoto
- C. Duncanville
- D. Lancaster
- E. Dallas
- F. Other surrounding city





North Central Texas Council of Governments (NCTCOG)

# SOUTHERN DALLAS COUNTY TRANSIT PLANNING STUDY

PUBLIC MEETING

SEPTEMBER 24, 2020





### **SPEAKERS**

- Katrina Keyes K Strategies
- **Dan Kessler** NCTCOG, Assistant Director of Transportation
- Shannon Stevenson NCTCOG, Senior Program Manager Transit Management and Planning
- Andrew Ittigson AECOM

### AGENDA

- Welcome/Introductions
- Study Purpose and Scope
- Current State of Transit in Southern Dallas County
- Demographic Information and Market Analysis
- Existing Freight Services
- Next Steps

### **STUDY PURPOSE**

- Develop a comprehensive approach for planning and strategic implementation of transit and mobility services in Southern Dallas County focused on:
  - Internal and regional connections
  - Increased transportation options and innovation
  - People and goods movement
  - Implementation strategies
  - Feasible funding options
  - Private sector participation

www.sdctransitstudy.com



### PREVIOUS PLANNING EFFORTS

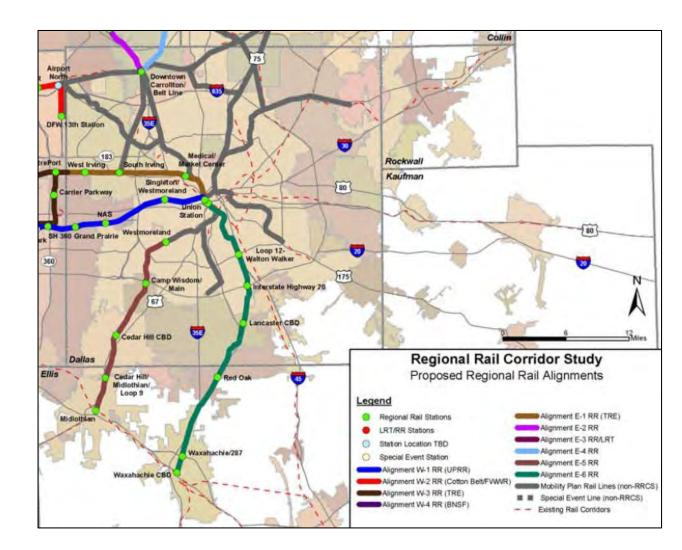
Many previous planning studies focused on bringing passenger rail to the area

Using Freight Railroads for ROW

High Capital Cost

Lower Frequency

High Passenger Capacity





### **TYPES OF MOBILITY IMPROVEMENTS IN THE NEAR TERM**

Image: state in the state in the

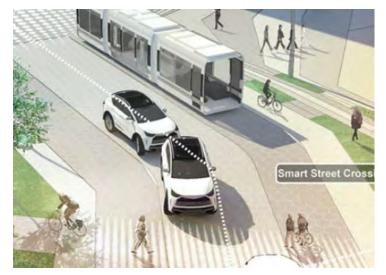
Whim covers all your journeys













# What is our Study Area?

#### **Southern Dallas County**

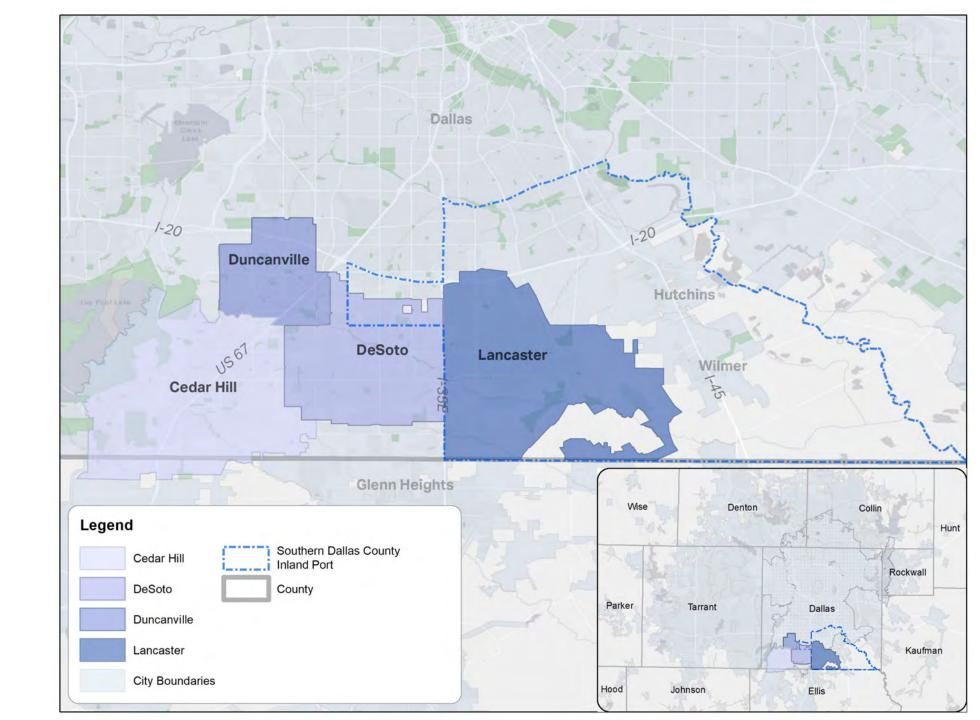
#### Cities:

- Cedar Hill
- DeSoto
- Duncanville
- Lancaster
- Best Southwest Cities Partners
  - Hutchins
  - Wilmer

#### Southern Dallas County Inland Port

#### **Transit Agencies**

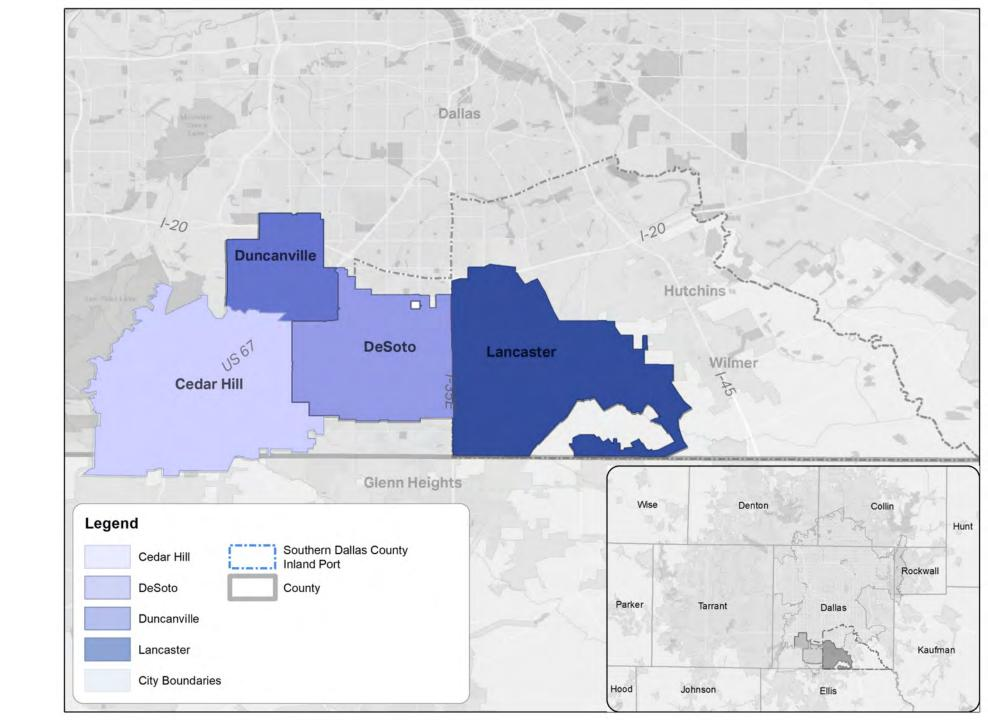
- DART
- STAR Transit



# What is our Study Area?

### Cities:

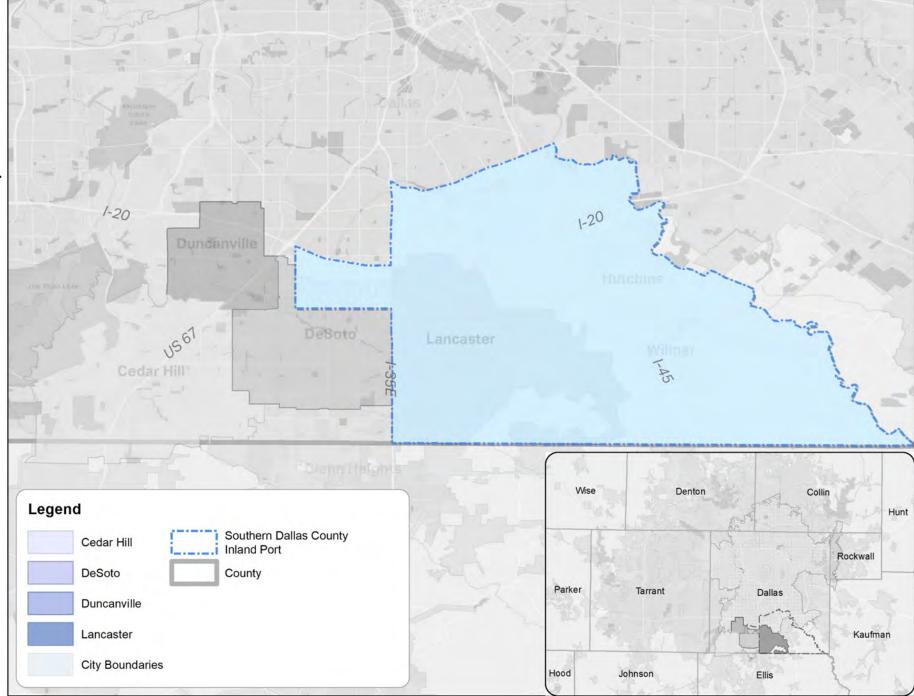
- Cedar Hill
- DeSoto
- Duncanville
- Lancaster



# What is our Study Area?

### Southern Dallas County Inland Port

 Includes Hutchins, Wilmer and portions of Lancaster and DeSoto

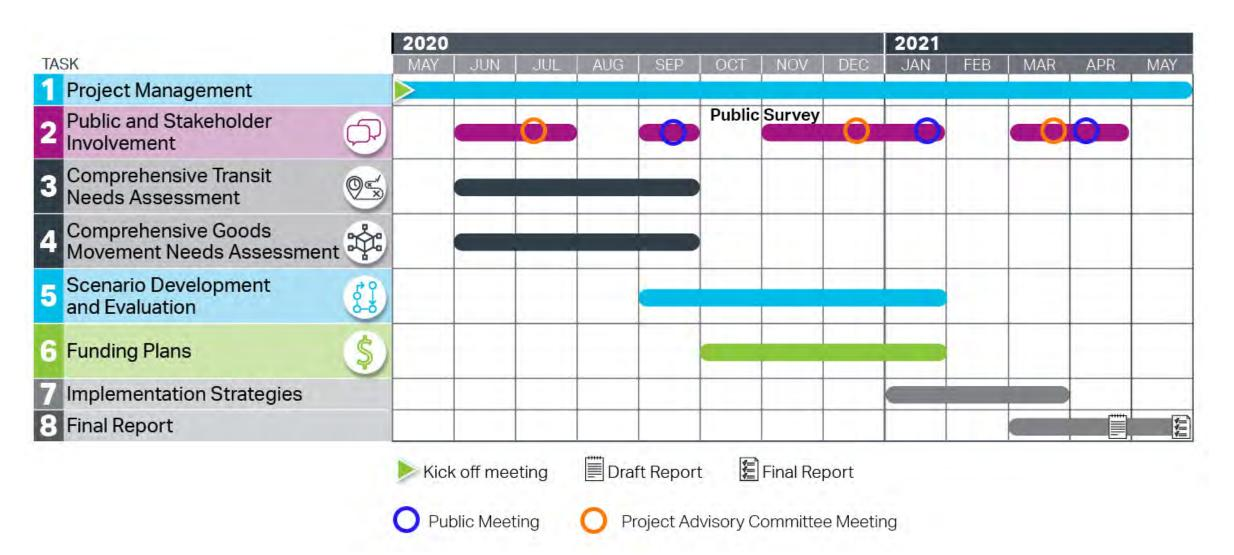


### **STUDY PURPOSE**

Public/Stakeholder Engagement	<ul> <li>Project Advisory Committee</li> <li>Public engagement via partner agencies</li> </ul>		
Comprehensive Transit Needs Assessment	<ul> <li>Existing transit systems/planned improvements</li> <li>Transit service needs and market assessment</li> </ul>		
Scenario Development and Evaluation	<ul> <li>Ranging from minimum improvement to maximum visionary</li> <li>Focused on near-term solutions and conceptual cost development</li> </ul>		
Funding Plan	<ul> <li>Identify full range of revenue sources</li> <li>Provide input on legislature-enabled funding sources</li> </ul>		
Implementation	<ul> <li>Strategy for governance structure</li> <li>Any strategies for consideration by Legislature</li> </ul>		



### **SCHEDULE**





### WHY THIS STUDY AND WHY NOW?

- Limited transit and mobility options in Southern Dallas County
  - Improve mobility within Southern Dallas County
  - First/last mile connections
  - Regional connections
- Growing job center of distribution centers, manufacturing operations, retail, higher education, medical and professional services
- Develop scenarios for near term implementation
- Opportunity to address impacts of COVID-19 on transportation in the area



### **PUBLIC ENGAGEMENT**

- PAC Meetings
- Public Meetings
- Project Website and Social Media
- Online Survey





Stay Connected. www.sdctransitstudy.com

**AECOM Virtual Public Meeting Tool** 



### **POLLING QUESTION**

Which do you consider the most important transportation issue in your city?

- A. Getting to and from work
- B. Lack of transportation options
- C. Traffic
- D. Pedestrian safety
- E. Other



### **PREVIOUS STUDIES**

# SOUTHERN DALLAS COUNTY TRANSIT STUDY

### **RECENT STUDIES / TRANSPORTATION MANAGEMENT ASSOCIATION**

#### **City Plans**

- Cedar Hill Comprehensive Plan, 2008
- DeSoto Comprehensive Plan, 2015
- DeSoto Strategic Public Transportation Planning Study, 2011
- Duncanville Comprehensive Plan, 2017
- Duncanville Mainstreet Plan
- Lancaster Airport Sector Plan and LanPort Zoning District and Development Standards, 2008

#### **International Inland Port of Dallas Plans**


- Southern Dallas County Infrastructure Analysis, 2012
- International Inland Port of Dallas (IIPOD) Update, 2015
- IIPOD Competitive Assessment and Opportunities Study task 1: Existing and Projected Cargo Volumes

#### **Dallas Regional Chamber**

• Southern Dallas Inland Port Employer and Employee Survey

#### NCTCOG

- Regional On-Board Survey, 2014
- UNT Dallas Area Context Sensitive Transportation Study, 2011





### **NCTCOG ACCESS NORTH TEXAS**

### 2018 Plan Background & Strategy

Identify strategies to improve transportation access for seniors, individuals with disabilities, and individuals with lower incomes

Specify strategies to increase efficiency, eliminate duplication, and mitigate risk

Meet federal and state requirements

Approved by the Regional Transportation Council in March 2018

### Access North Texas Plan Recommendations

Availability	Affordability		
Address Gaps in Service	Increase affordability of fares for individuals most in		
Explore non-traditional ways to deliver public	need		
transit	Integrate transit funding sources		
	A due co cu		
Simplicity	Advocacy		
Improve seamlessness for regional trips	Recruit influential champions for public transit		

www.AccessNorthTexas.org



### **NCTCOG ACCESS NORTH TEXAS**

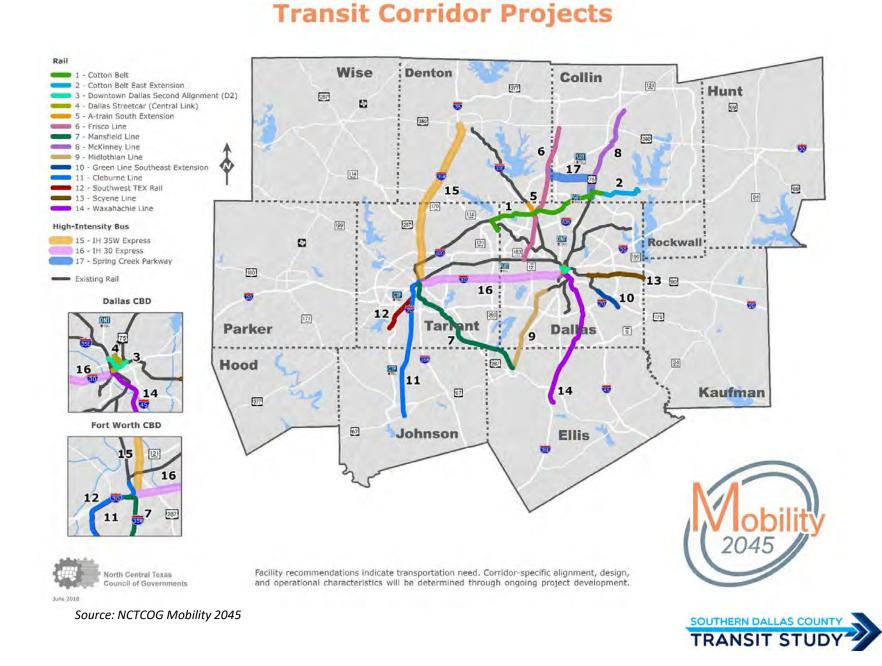
### Dallas County Strategies

Assess community needs	Expand service	Expand transit for underserved populations	Utilize local partnerships	Improve coordination between providers
Continue travel training	Continue targeted marketing	Embrace a no- wrong-door approach	Integrate funding for efficient, affordable transit	Work with 2-1-1
	Provide transit information in multiple languages	Support champions of public transportation	Increase accessibility of bus stops and paths to transit	



### MOBILITY 2045 TRANSIT RECOMMENDATIONS

- The MTP recommended studying additional transit corridors including:
  - 9: Midlothian Line
  - 14: Waxahachie Line





Southern Dallas County Inland Port Transportation Management Association

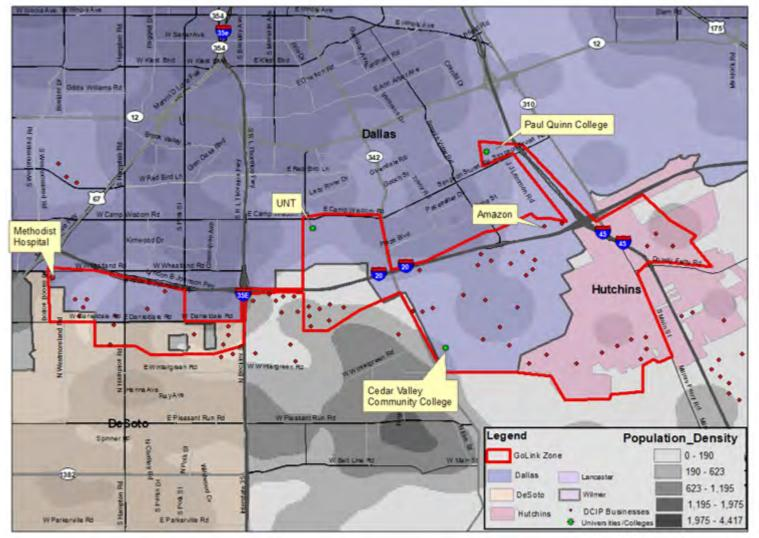
## WHAT IS THE TRANSPORTATION MANAGEMENT ASSOCIATION (TMA)?

- Formed in 2018 by public and private partnership to provide transportation opportunities throughout the Inland Port
  - Transit and mobility projects to connect employees to employers within the Inland Port area
- Membership formed by employers, developers, building owners and local governments from the services
- Funded through a one-time NCTCOG CMAQ grant and membership dues



### **INLAND PORT TRANSPORTATION MANAGEMENT ASSOCIATION (TMA)**

 Potential Go Link Zone for on-demand transit service in the Inland Port Area Option A: GoLink and Inland Port Rides For Member Cities Only

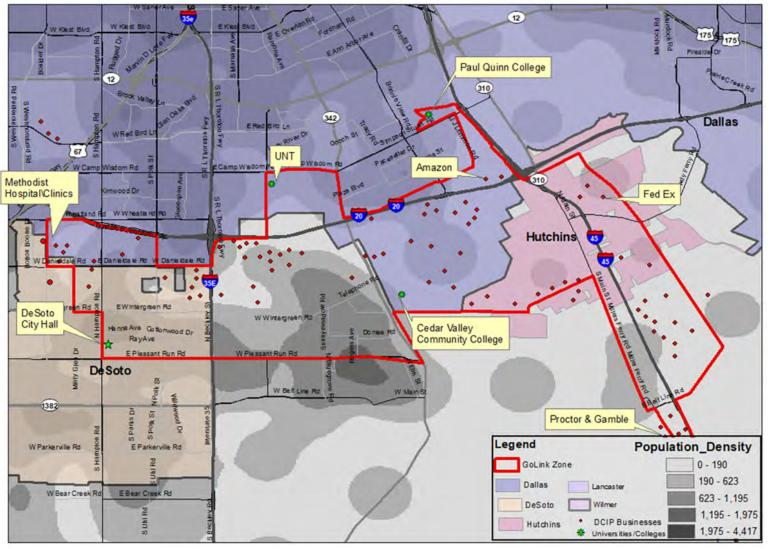


Source: Southern Dallas County Inland Port TMA



### **INLAND PORT TRANSPORTATION MANAGEMENT ASSOCIATION (TMA)**

 Potential Go Link Zone for on-demand transit service in the Inland Port Area Option B: GoLink and Inland Port Rides for all Cities and Businesses



Source: Southern Dallas County Inland Port TMA



### **TRANSIT SERVICE PROVIDERS IN THE STUDY AREA**





Fixed route, GoLink, light rail and express bus services in the area

www.dart.org

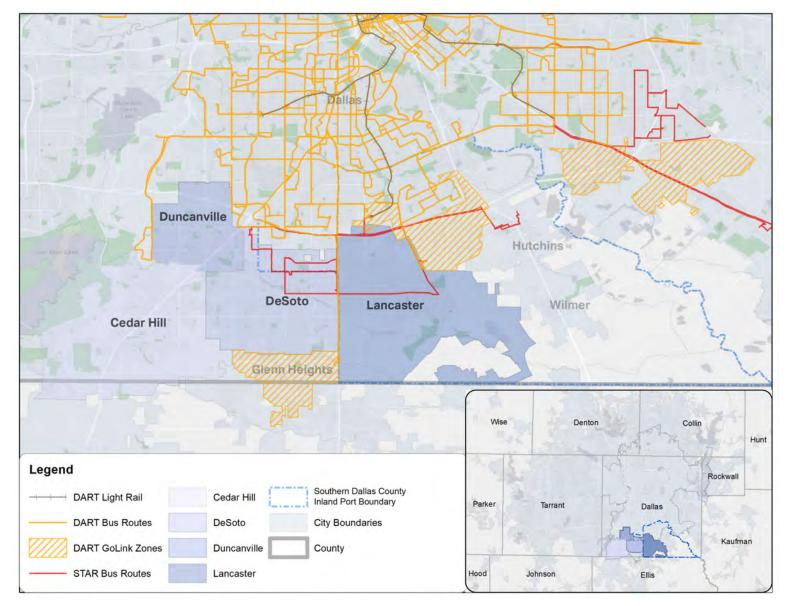
Fixed route and on-demand service in Desoto, Lancaster and Hutchins with connections to DART UNT-Dallas station

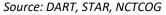
www.startransit.org



### TRANSIT SERVICE IN THE STUDY AREA

- DART bus and light rail are adjacent to cities in the study area, and provide service to the UNT Dallas Blue Line Station in the Southern Dallas County Inland Port
- Star Transit has two fixed routes that travel east-west in the study area

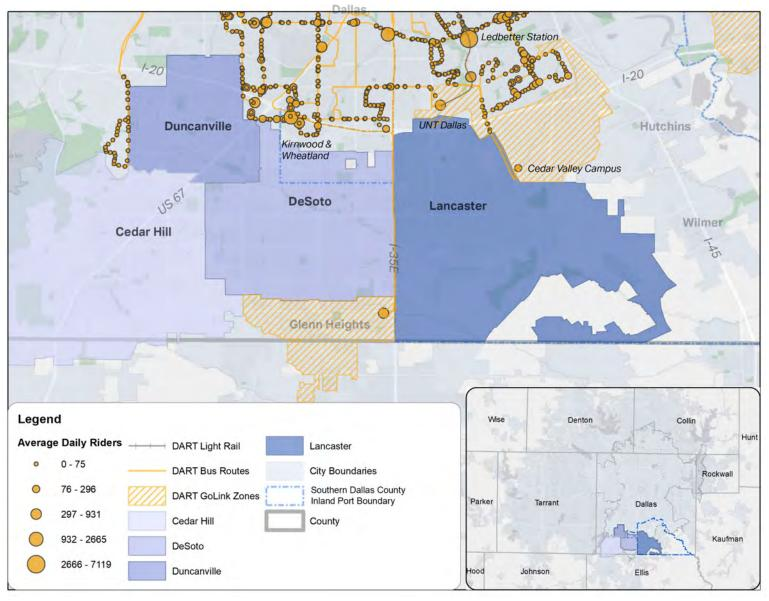






### DART STOPS AND LRT STATION- BOARDINGS

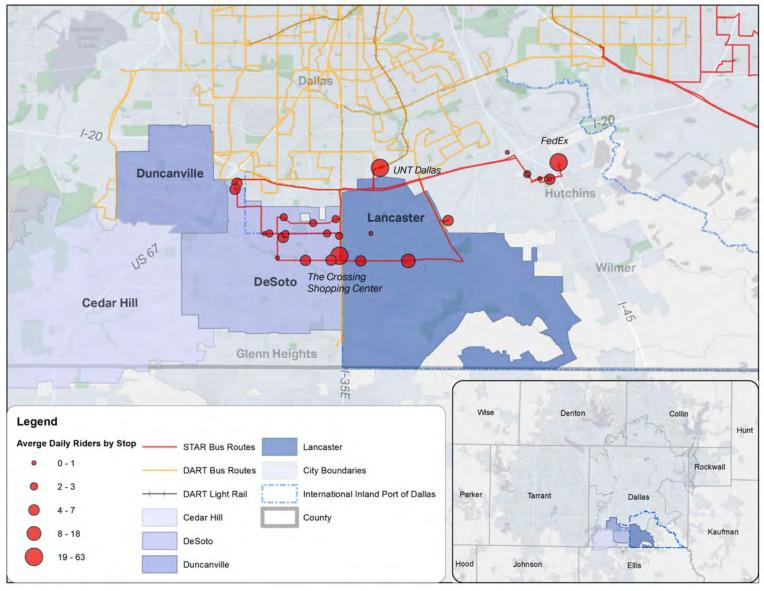
- DART bus routes have key stops at UNT Dallas, Cedar Valley Campus, Methodist Charlton Medical Center that see high ridership
- DART's express bus in Glenn
   Heights also has high ridership
   compared to some stations near
   the study area.





### **STAR TRANSIT BUS STOPS -BOARDINGS**

- STAR Transit sees highest ridership bus stops at key destinations:
  - FedEX Facility (Hutchins)
  - UNT Dallas
  - The Crossing Shopping Center





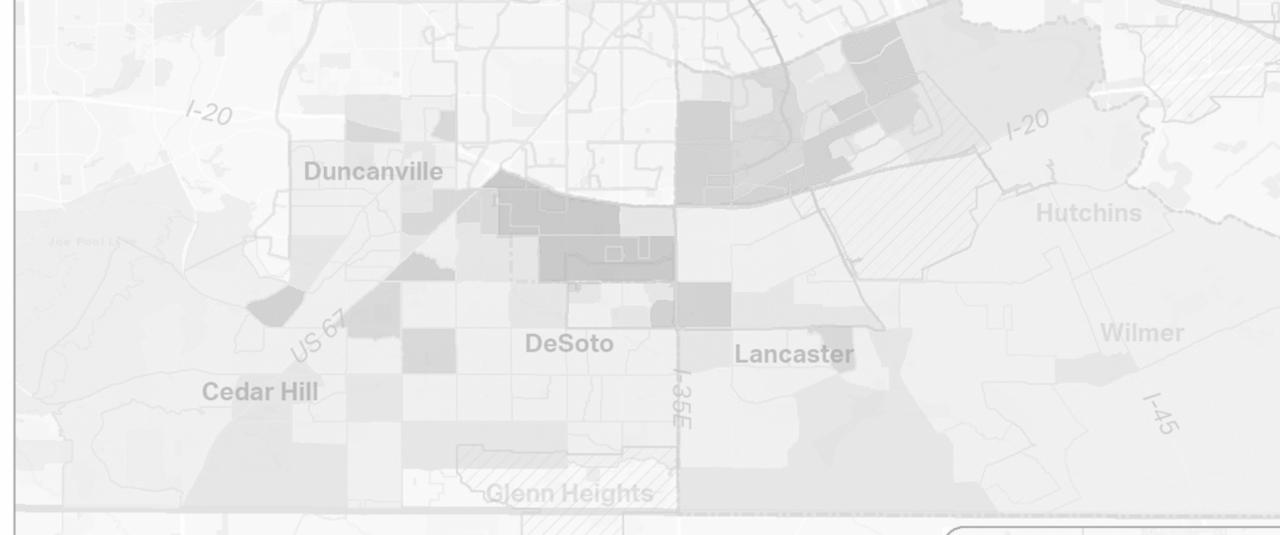
### **POLLING QUESTION**

How important is the availability of transit service to you?

- A. Very important
- B. Somewhat important
- C. Not important

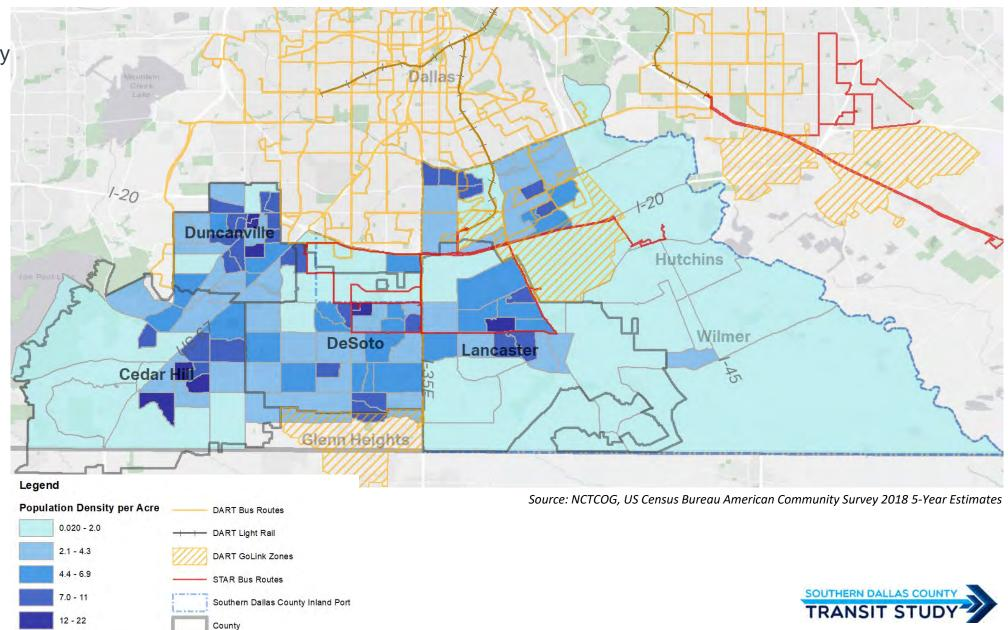


### DEMOGRAPHIC PATTERNS AND TRAVEL TRENDS



#### **POPULATION DENSITY – STUDY AREA**

- Highest population densities in the study area are primarily along major transportation thoroughfares
  - US 67
  - I-20
  - I-35
- Notably the Inland
   Port Area has lower
   population density



### **Employment Density and Employers with over 100 Employees by Industry**

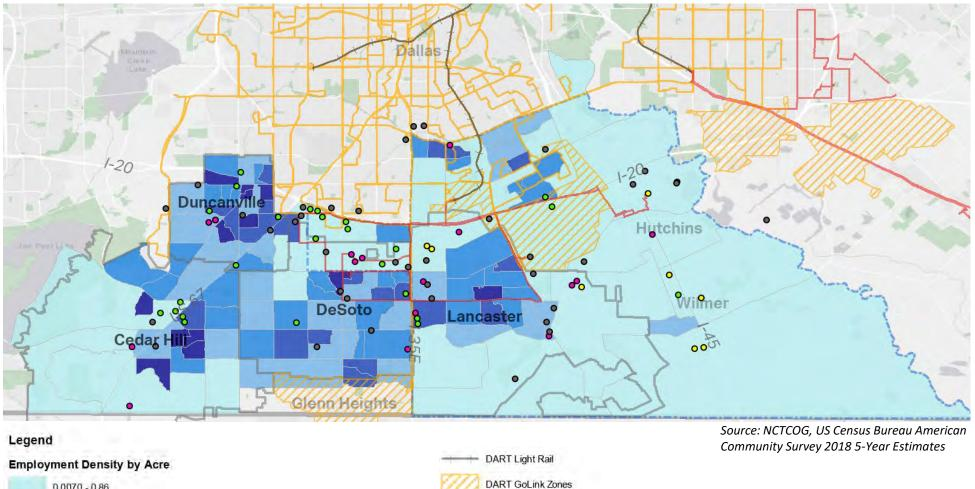
All Other NAICS

Retail Trade

Manufacturing

Transportation, Warehousing, Postal Service

- Similar to population density, we see pockets of high employment density near major thoroughfares
- This information provides insight into the location of major employers
- This is not a complete accounting of employers in the study area



STAR Bus Routes

**DART Bus Routes** 

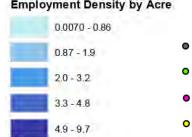
County

Southern Dallas County

SOUTHERN DALLAS COUL

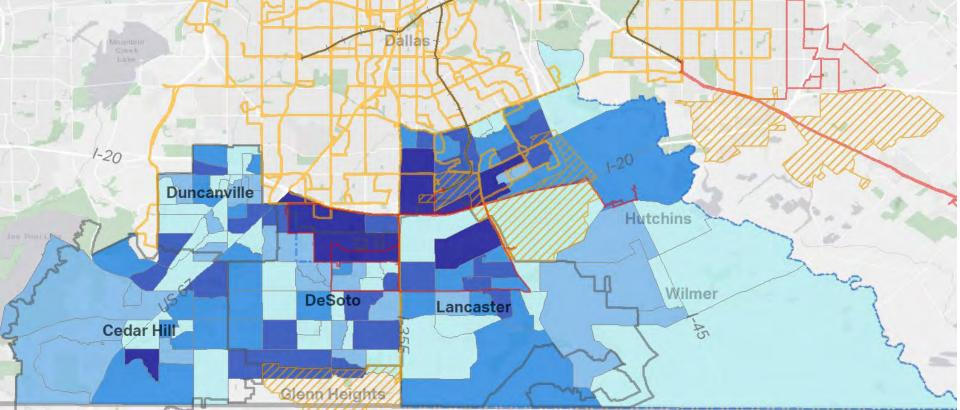
TRANSIT STU

Inland Port Boundary



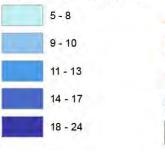
### TRANSIT DEPENDENCY INDEX

- Overlays U.S. Census demographic data:
  - Youth Population Under 24
  - Elderly Population
     Over 65
  - Persons with income below poverty
  - Persons with a disability
  - Households with no vehicle access
- These transit indicators combined provide guidance on potential locations with a high need for transit and mobility alternatives to single occupant vehicles



#### Legend

Transit Dependency Index \_\_\_\_\_ DART Light Rail



DART GoLink Zones

**DART Bus Routes** 

STAR Bus Routes

Southern Dallas County Inland Port Boundary

County

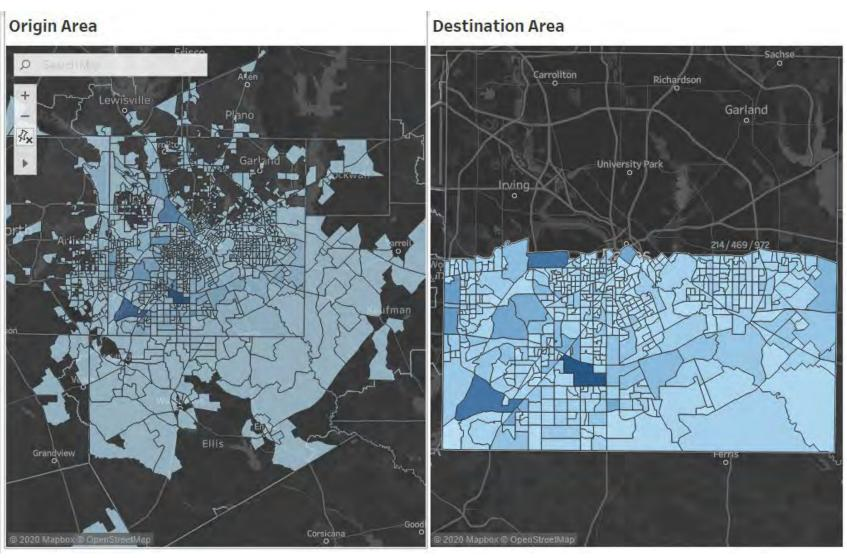
----

Source: NCTCOG, US Census Bureau American Community Survey 2018 5-Year Estimates



### **TRAVEL TRENDS**

- These maps show trends in trips to work.
- Many originate in Ellis, Kaufman, and Tarrant County. However, most (Dark Blue) originate in the Study Area
- Dark shades represent the highest destinations including block groups in Cedar Hill, Duncanville and DeSoto.



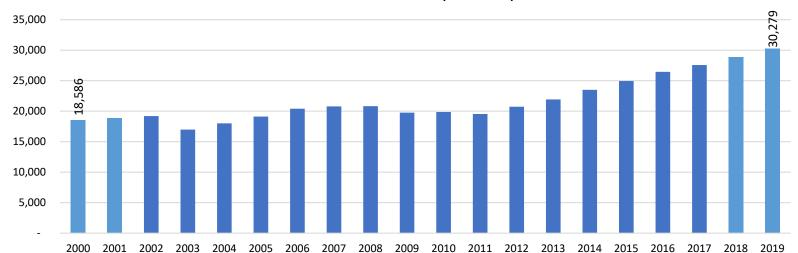
Source: NCTCOG, US Census Bureau American Community Survey 2018 5-Year Estimates

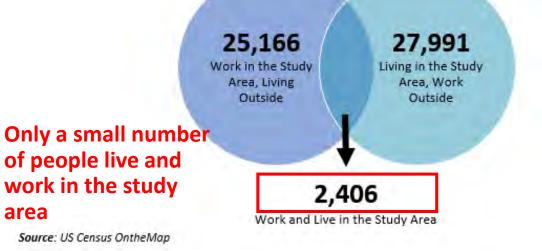




### **EMPLOYMENT TRENDS**

- Since 2010 the Southern Dallas County Inland Port has had annual job growth of 4.8 percent
- The Inland Port accounts for 3 percent of the county's resident labor force and almost 2 percent of Dallas County's job market



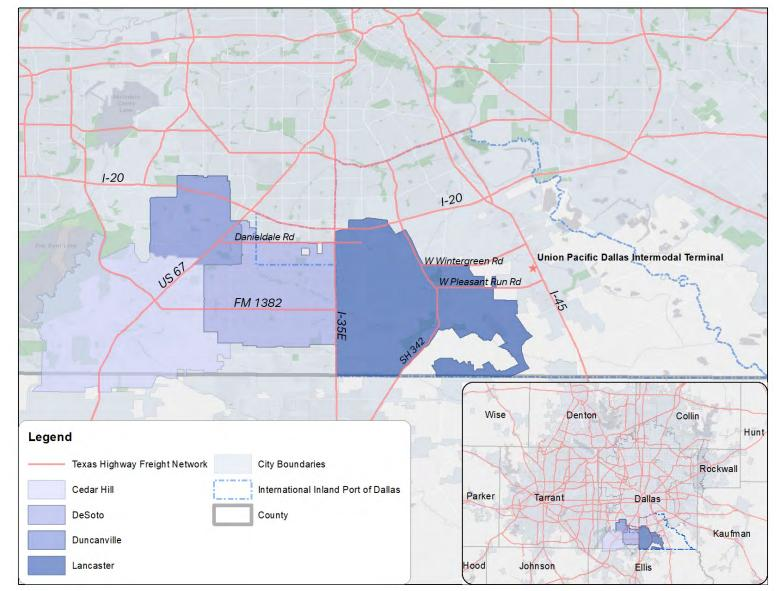


#### Inland Port Total Jobs (2000-2019)

### **FREIGHT NETWORK**

Major Freight Corridors in the study area are:

- I-20
- US 67
- I-35E
- I-45
- FM 1382
- SH 342
- There are few east/west roadway options for goods movement in the study area



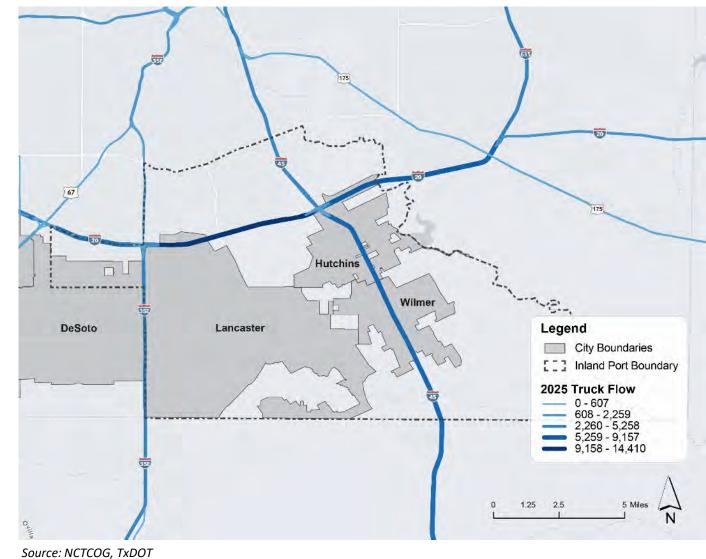




#### **FREIGHT SERVICES**

- Truck travel is anticipated to increase by 3 fold in Dallas County putting strain on existing roadway infrastructure by the year 2025
- I-20 and I-45 in the study area are anticipated to significantly increase in freight usage

Truck Flows near the Southern Dallas County Inland Port in year 2025





### **POLLING QUESTION**

### Do you live AND work within the Study Area? (Cedar Hill, DeSoto, Duncanville, Lancaster, Southern Dallas, Wilmer, Hutchins)

- A. Yes
- B. No



### **PLAN OUTCOMES**

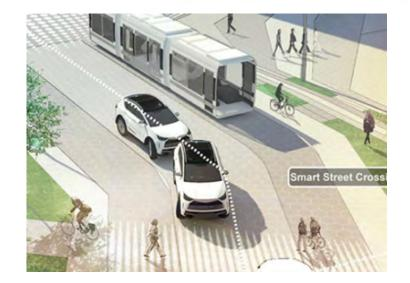
### Scenarios will likely include multimodal mobility strategies













### **IMPACTS of COVID-19**

- Potential for less transit demand in the near-term
  - Fewer total trips generated
  - Social distancing concerns
  - Greater use of technology
  - Less roadway volume (less congestion)
- Possible funding implications
- Possible land use implications
- Long-term implications unknown



### **NEXT STEPS**

- Introduction of Scenario Planning
  - Potential Mobility and Transit Solutions
- Online Survey in the Fall
- Public Meeting in January 2021

#### **PLAN OUTCOMES**

# We need your input!

The plan, with your input, will provide recommendations for transit solutions near-term and long-term in Southern Dallas County.











### **CONNECT WITH THE PROJECT**

- Project Website: <u>www.sdctransitstudy.com</u>
  - View project information, sign up for email updates or submit comments.
- Project Facebook: <a href="http://www.facebook.com/sdctransitstudy">www.facebook.com/sdctransitstudy</a>
  - "Like" the page to stay informed about upcoming public meetings.
- Project Email: <a href="mailto:sdctransitplan@gmail.com">sdctransitplan@gmail.com</a>
  - Email us questions or comments.
- Project Phone Line: (469) 749-7541
  - No access to the Internet? Call us to ask a question or to request to be added to the project mailing list.



### **QUESTIONS**

Dallas 1-20 1-20 Duncanville Hutchins -US 67 DeSoto Lancaster Wilmer 1-45 Cedar Hill ------**Glenn Heights** Wise Denton Collin Legend Hunt Southern Dallas County Cedar Hill Inland Port Rockwall DeSoto County Parker Tarrant Dallas Duncanville Lancaster Kaufman **City Boundaries** Hood Johnson Ellis



# **THANK YOU!**

www.sdctransitstudy.com

