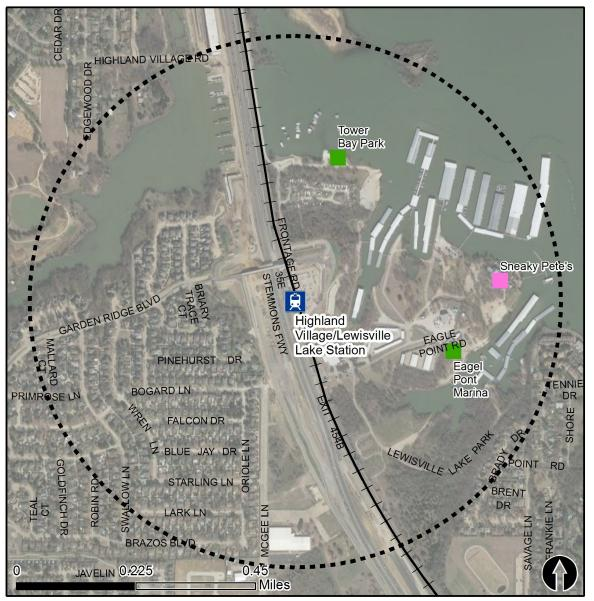
Rail Station Fact Sheet – Highland Village/Lewisville Lake Station

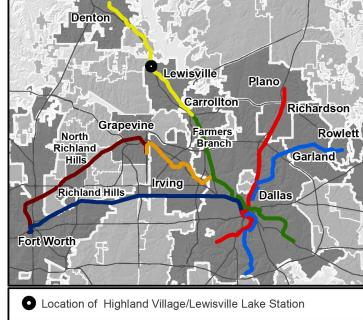


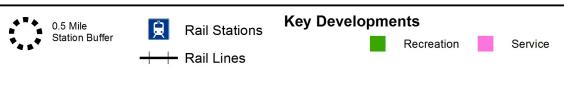


Station Overview

Highland Village/Lewisville Lake Station is located on the IH 35 E Northbound Frontage Road at Garden Ridge Boulevard in Lewisville. The station opened in 2011 and is served by the DCTA A-train.

Regional Rail Transit Lines





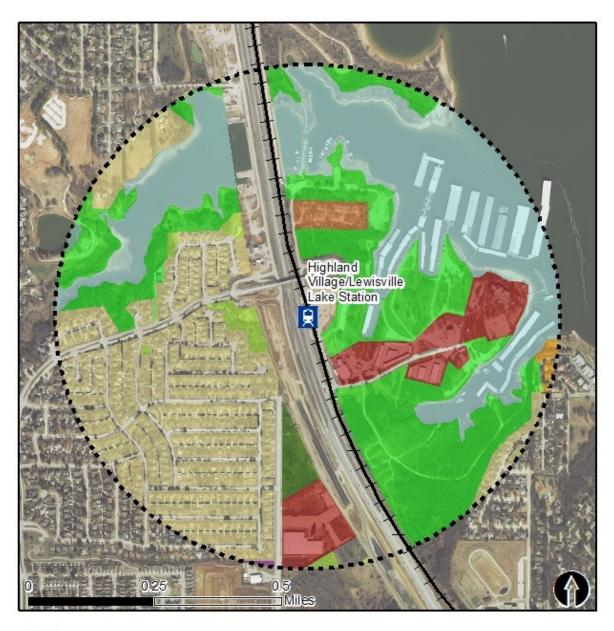
Rail Station Fact Sheet – Highland Village/Lewisville Lake Station



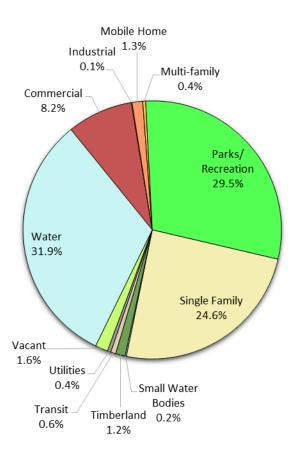
Station Characteris	stics ¹	Station Area Characteristics (1/2 mile radius)	
Address	2998 N. Stemmons Freeway	Demographics ³	
City	Lewisville	Total Population	6,716
Agency	Denton County Transportation Authority	Population Density (pop/sq. mile)	2,498
Rail Line(s)	A-train	Average Median Age	46
Corridor	DCTA A-train	Average Median Income	\$98,714.75
Year Opened	2011		
Park & Ride Spaces	134	_Housing ³	
		Total Housing Units	2,476
Ridership ¹		Housing Density (units/sq. mile)	921
2015 Avg. Weekday	151	Percent Occupied	95%
2015 Avg. Saturday	29	Percent Owner-Occupied	86%
2015 Avg. Sunday	N/A	Percent Renter-Occupied	14%
2014 On-Board Tra	nnsit Survey: Access Mode to Station ²	Commute To Work ³	
Bike 0.0%		Percent Automobile	92.6%
Drive Alone	42.9%	Percent Drive Alone	85.9%
Carpool	21.7%	Percent Carpool	6.7%
Walk	18.8%	Percent Transit	0.0%
Drop Off	16.5%	Percent Bike	0.0%
Other	0.0%	Percent Walk	0.4%
Transit Transfer	0.0%	Percent Other	0.0%
		Percent Work from Home	7.0%
Station Area Plans and Studies		Percent Zero-Vehicle Households	0.7%
Title	Lewisville Lake Master Plan		
Publisher	City of Lewisville	Traffic Survey Zone 2017 Employment Forecast ²	
Year	2009	Total Jobs	1,276
	http://www.ecodevlewisville.com/		
Web Location	special_initiatives/lewisville-lake	Job Density (jobs/sq. mile)	252

Land Use (2016) – Highland Village/Lewisville Lake Station

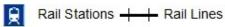




Land Use Percentages

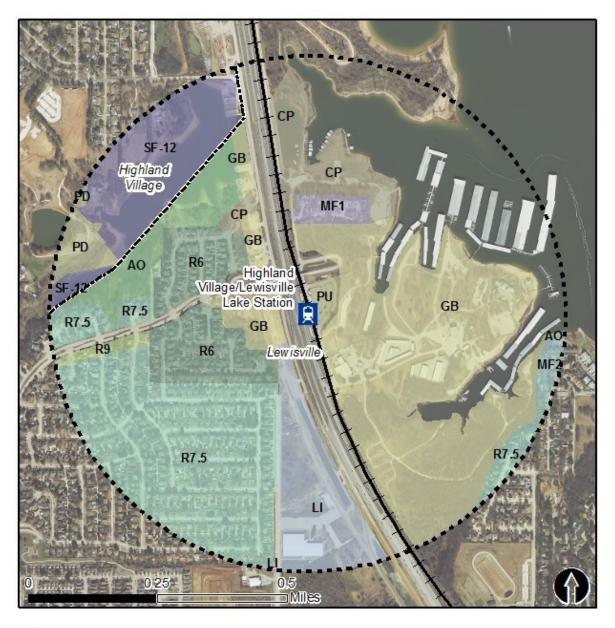






Zoning (2016) – Highland Village/Lewisville Lake Station





Zoning Districts

Lewisville (2014)

AO – Agriculture Open Space

CP - City Park

GB – General Business

LI – Light Industrial

MF-1 – Multi-family

PU - Public Use

R# – Single Family

Highland Village (2014)

PD – Planned Development

SF-12 - Single Family

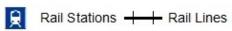
For more information on zoning, please visit the City of Lewisville Zoning Ordinance at:

http://www.cityoflewisville.com/index.aspx?page=650

City of Highland Village Zoning at:

http://www.highlandvillage.org/index.aspx?NID=447

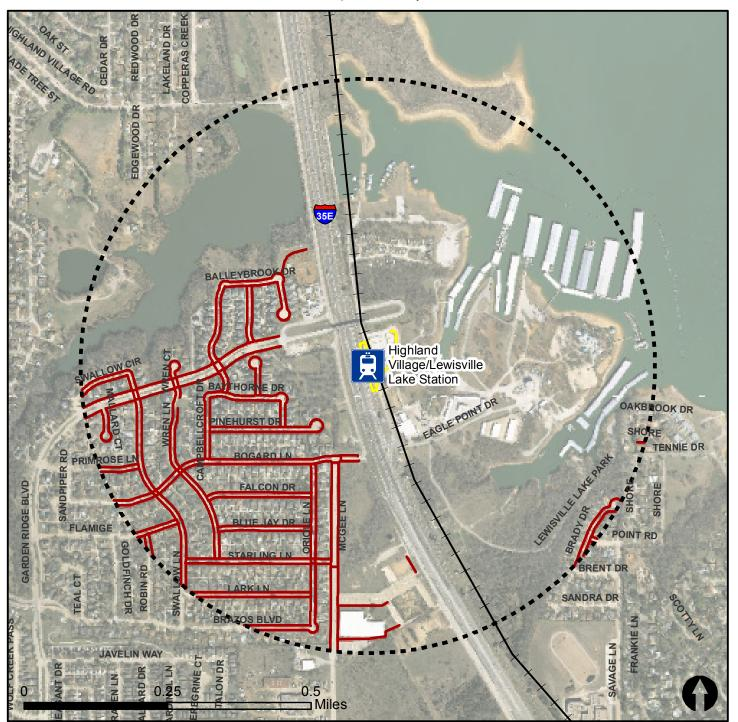




Pedestrian Routes to Rail - Highland Village/Lewisville Lake Station

North Central Texas Council of Governments

Last Updated: February 2015

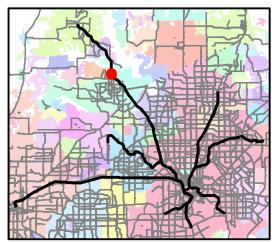




Project Overview

The Pedestrian Routes to Rail study identifies all existing pedestrian facilities within a half-mile radius of existing light rail and commuter rail stations in the Dallas-Fort Worth region based on 2014 data. ArcGIS Network Analyst tool was used to identify continuous facilities that are less than or greater than a half-mile actual walking distance to a station. The maps also reflect existing facilities that are disconnected due to gaps or other barriers not allowing a continuous pedestrian route to a station. The maps do not reflect the condition or ADA compliance of the existing infrastructure. More information on the Routes to Rail study and methodology is available at:

nctcog.org/RoutesToRail



Bicycle Routes to Rail - Highland Village/Lewisville Lake Station Last Updated: October 2016









Rail Stations





→ Rail Lines



On-Street Bikeway, Existing



On-Street Bikeway, Planned



2040 Veloweb



Off-Street Path, Existing



Off-Street Path, Planned

Project Overview

The Bicycle Routes to Rail study identifies all existing and planned bikeways in proximity to existing or under-construction light rail and commuter rail stations in the Dallas / Fort Worth region based on 2016 data. The maps reflect off-street paths (trails) and streets designated by local adopted master plans for dedicated bikeways (e.g. bike lanes, cycle tracks) located on the street. In accordance with the Texas Transportation Code, bicyclists have a right to the road. As such, the map does not reflect other roadways around the station that may have signed bike routes or by state law may be used by bicyclists. More information about the Routes to Rail study and methodology is available at:

nctcog.org/RoutesToRail

