North Central Texas Watershed Stakeholder Webinar

March 19, 2020



www.nctcog.org/WaterResources



Online Tool to Streamline Permittee Responsible Mitigation

North Central Texas Council of Governments North Central Texas Watershed Stakeholder Meeting March 19, 2020



North Central Texas Council of Governments

AUTHORITY FOR COMPENSATORY MITIGATION

- Mitigation for the discharge of dredge or fill material into Waters of the US
- Section 404 of the Clean Water Act
- 40 CFR Part 230 Compensatory Mitigation for Losses of Aquatic Resources; Final Rule
- Administered by US Army Corps of Engineers (USACE) Regulatory Division
- Not related to National Pollutant Discharge Elimination System program, which is authorized under Section 402 of the Clean Water Act

MITIGATION BANKING VS. PRM

- 2008 Final Rule identifies the preferred means for mitigating impacts as the purchase of credits from an established mitigation bank. Mitigation bank owner is responsible for maintaining the bank.
- Not all areas are served by a mitigation bank.
- Permit applicants may seek permission from USACE to conduct permittee responsible mitigation (PRM).
- PRM may be approved if it provides a greater ecological benefit than a mitigation bank or if no bank credits are available.
- The permittee is responsible for maintaining the site, and credits will not be sold to mitigate impacts beyond those created by the permittee. A PRM site is not a mitigation bank.

PRM PARTIES

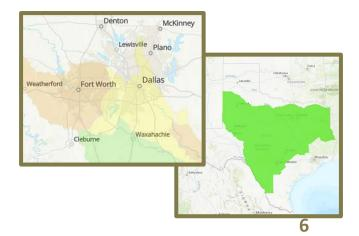
Willing landowner – agrees to allow restoration work; agrees to conservation easement if private property *or* develops integrated natural resources management plan if government property

Permit applicant – has mitigation need; responsible for enhancing or restoring function of stream, wetland, or riparian area at PRM site; monitors site for at least 5 years; conducts adaptive management as needed

Third-party land trust – holds conservation easement in perpetuity

PRM DATABASE

- Connects willing landowners and permit applicants
 - Landowners enter information about their property
 - Permit applicants enter mitigation needs and identify landowners who could be PRM partners
- Identifies Area of Applicable Use for impact location
- Covers area compatible with the US Army Corps of Engineers, Fort Worth District



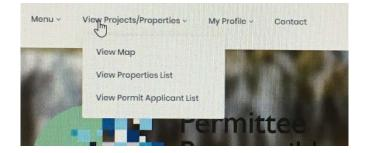
PRM DATABASE LINKS

- Glossary
- USACE Regulatory In-lieu Fee and Bank Information Tracking System
- USACE pre-application meeting request form permit applicants should submit this to seek permission to use PRM
- Land trusts and conservation easement information

PRM DATABASE DEMONSTRATION

<u>http://prmd.nctcog.org/</u>

Note that users create a sign-in as a property owner or a permit applicant, but the same user can add locations for property available and/or for mitigation needs by clicking the "View Projects/Properties" dropdown and selecting "View Properties List" or "View Permit Applicant List"





CONTACTS

Kate Zielke Principal Transportation Planner <u>kzielke@nctcog.org</u> 817-608-2395

Technical Questions EandD@nctcog.org

NCTCOG photo illustration

Nonpoint Source Program

The goal of the grant program is to

- restore impaired waterbodies
- protect waterbodies

Voluntary Program



Achieve your water quality goals

Stakeholder Driven

Texas Nonpoint Source Program

Texas State Soil and Water Conservation Board

- Silviculture
- Agriculture





Texas Commission on Environmental Quality

- Urban work that is not required under MS4 management plans
- Other e.g., septic systems, riparian restoration

Watershed Protection Plans

A voluntary, comprehensive planning document that is developed with stakeholder input

Provides management measures to reduce nonpoint source pollution

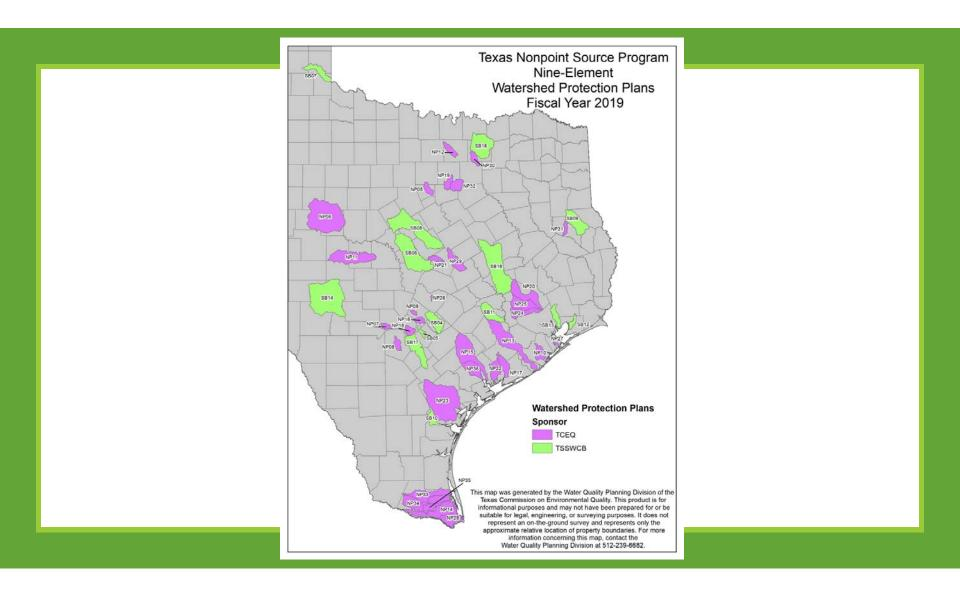


Texas Watershed Protection Plans

Meets the Nine Elements listed in EPA's Handbook for Developing Watershed Plans

- 23 accepted in Texas
- 15 in development by TCEQ in 2019





Project Types

Implementation of the Texas Nonpoint Source Management Program

Development of Watershed Protection Plans

Implementation of Watershed Protection Plans

Implementation of the Nonpoint Source Management Program

Projects in areas without watershed protection plans


Data collection

Education programs




Development of Watershed Protection Plans

Monitoring Modeling Stakeholder coordination Writing of the plan



Restoration



Protection

Implementation of Watershed Protection Plans



Best Management Practices

Education and Outreach



Targeted Areas

Proposals prioritizing implementation activities within targeted areas will have a higher priority over proposals that do not address strategic targeting.

NEW!

Funding for Projects

TCEQ awards approximately \$2.5 million Clean Water Act Section 319(h) funds annually

Project Funds are 60% Federal/40% Match

Project Costs Range approximately \$50,000-\$700,000 (federal)



Matching Funds for Projects

Sources can include: Cash Salaries In-kind Volunteer hours Lab analysis CRP Monitoring

Questions about match?



We can help!

Building Partnerships



State agencies Counties Cities River Authorities Public Universities Nonprofit Organizations Councils of Governments

319(h) Application Process and Grant Cycle

Competitive application process opens online in early summer.

Announcement posted to the Nonpoint Source listserv. (Don't forget to sign up!)

Approximately 12 months from proposal to project kick off.



Examples of Implementing Watershed Protection Plans

Low Impact Development and Riparian Education in the Geronimo Creek watershed

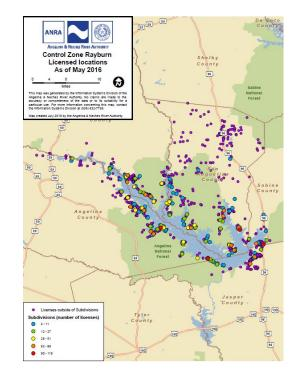




Examples of Implementing Watershed Protection Plans

Septic system repair/replacement and database creation for Lake Sam Rayburn





Examples of Implementing Watershed Protection Plans

Pet waste stations and riparian enhancement on Upper Cibolo Creek





Education and Outreach

Stakeholder involvement through:

Trainings and workshops

Publications

Public Service Announcements

Events



How does the Nonpoint Source Program benefit you?

Mobilization of stakeholders to implement local priorities

Expands funding opportunities

Water quality improvements/restoration

Water quality protection



More information about the Texas Nonpoint Source Program

www.tceq.texas.gov/waterquality/nonpoint-source

<u>nps@tceq.texas.gov</u>

Don't forget to sign up for the TCEQ Nonpoint Source listserv to receive information about upcoming grant opportunities!

Water Quality and Wildlife Conservation



NORTH CENTRAL TEXAS WATERSHED STAKEHOLDER MEETING - NCTCOG

ERIK ORSAK, ARLINGTON TEXAS ECOLOGICAL SERVICES OFFICE, USFWS

MARCH 19, 2020



Congress determined that threatened and endangered species "have "esthetic, ecological, educational, historical, recreational, and scientific value to the Nation and its people."

.. (and economic value)

Endangered species = in danger of extinction

throughout all or a significant portion of its range.

Threatened – likely to become endangered in the

foreseeable future.



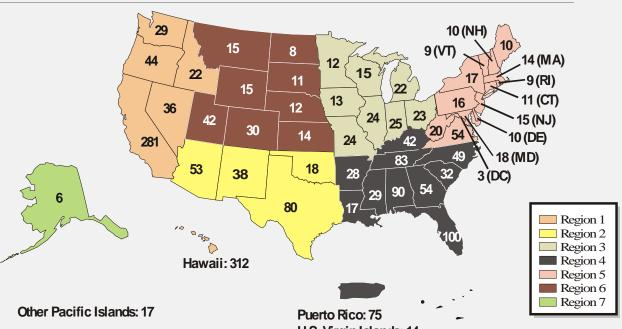
Louisiana Pine Snake – proposed Threatened in 2016

Endangered Species Act of 1973

Purpose: To conserve endangered and threatened species and the ecosystems on which they depend

Species Hot Spots

- Currently 1661 endangered and threatened species in U.S. (943 plants, 718 animals)
- Texas ranks 6th for most species listed (1st is Hawaii)
- Reflects diverse habitat across 10 ecoregions from High Plains in west Texas to Pineywoods of east Texas; Coastal marshes, etc.
- Over half of 718 animals listed as threatened or endangered in U.S. are <u>aquatic dependent</u>



U.S. Virgin Islands: 14

Focal Species in North Texas

Endangered

whooping crane

- red-cockaded woodpecker
- interior least tern 1985
- American burying beetle
- golden-cheeked warbler
- smalleye shiner
- sharpnose shiner 2014

Threatened

- piping plover
- geocarpon minimum 1987
- Arkansas River shiner 1998
- Neches River rose-mallow
- red knot 2014

- **Candidate & Species of Concern with Status Review Pending**
- 1967 lesser prairie-chicken
- 1970
- 1990
- east Texas mussels
- 2014
 - Texas kangaroo rat
 - western chicken turtle (FY24)
- 1985

Species Removed

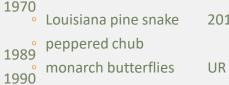
- Texas emerald dragonfly 2020 petition withdrawn
- 2013 Rough-stemmed aster 2020 petition withdrawn
 - black-capped vireo 2018 delisted

- UR (listed as threatened in 2014; overturned in court 2015)
- 2016 (proposed threatened, R4 lead)
 - UR (FY18)
 - (FY20, R3 lead)
- UR (FY20; LA pigtoe, TX heelsplitter)
- UR (FY20)
- (FY23)





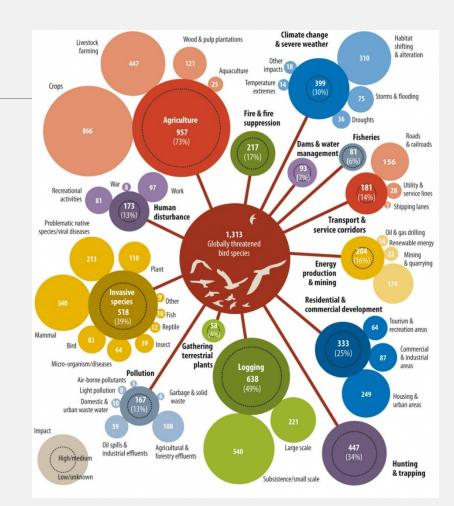




- Texas screwstem

Threats to Endangered Species

- Habitat Modification (e.g., fire suppression)
- Habitat Destruction
- Pollution
- Invasive Species
- Climate Change
- Exploitation/Overharvest
- Hunting, Poaching, Illegal Trade



The Anthro-Eco Relationship



- ■With population growth and development comes an increase in changes to land use, increased competition for resources (↑ demand for drinking water supply, ↑ wastewater discharges)
- •Stream function and health (4) are a reflection of stressors (2) from various land uses within the watershed (1).
- Remaining populations of rare species often found in relatively undisturbed watersheds with fewer stressors

Transforming Ecosystems

- Chemical contaminants are pervasive and diverse (<u>Gilliom et al. 2007</u>; <u>Loos et al. 2009</u>; <u>ORD 2011</u>).
- There are more than 80,000 chemicals registered for use in global commerce today (ORD 2011)
- in the U.S., pesticides or their degradates were detected in each of over 1000 streams analyzed for contaminants (<u>Gilliom et al. 2007</u>).
- there are over 1300 "Superfund" Sites in the U.S. (<u>http://www.epa.gov/superfund/sites/npl/status.htm</u>) and 287 active NRDAR cases (<u>NRDAR 2015</u>) where contaminant cleanup and restoration are being implemented.
- Chemical contaminants, including metals, pesticides, nutrients, PCBs, and PAHs, have reduced biodiversity in many ecosystems (<u>Clements et al. 2000</u>; <u>McMahon et al. 2012</u>; <u>Beketov et al. 2013</u>).
- These biodiversity losses often result in reduced environmental health, ecosystem functions, and ecosystem services (<u>Carpenter et al. 1998; Carlisle and Clements 2003; McMahon et al. 2012; Halstead et al. 2014</u>), the latter of which are ecosystem functions that provide benefits to humans (<u>Dobson et al. 2006;Cardinale et al. 2012</u>).

Source: Rohr et al. 2016

"We are trying to balance human needs/activities with water quality, water quantity, and wildlife protection goals."



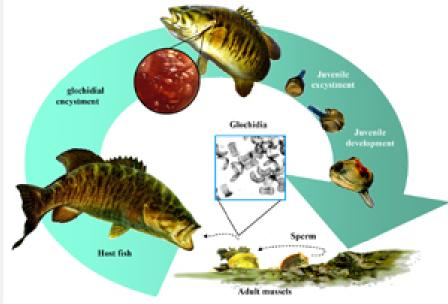
Case Study: Freshwater mussels

North America and Texas are rich in mussels

- At ~297 species of freshwater mussels, the U.S. has highest diversity of Unionid mussels worldwide
- In the U.S., 21 species have gone extinct and ~91 federally protected
- Texas has ~52 species of freshwater mussels; most river basins in east Texas have over 25 species
- In mussels in Texas are currently under review or have been proposed for listing by the FWS
- The Texas hornshell was listed as endangered in 2018
- Austin ESFO completed status review of 6 Central Texas Mussels; awaiting action at headquarters (includes Texas fawnsfoot, Texas pimpleback, Guadalupe orb, Texas fatmucket, Guadalupe fatmucket, and false spike)
- Draft East Texas Mussel SSA is currently out for peer and partner review, with a RTM scheduled for late April

Freshwater mussel life history

- Males release sperm into the water column, which is taken in by females through a siphon to fertilize eggs
- •Females brood developing eggs and embryos (early glochidia) in gill pouches
- Released glochidia encyst to the gills, face, or fins of the host fish
- After development, juveniles are released from the host
- Juveniles must settle on appropriate substrate
- Mussels are filter feeders (help clean water)
- Sedentary, benthic dwelling organisms; generally longlived and slow-growing (estimates for TH 4-10 yrs; 20-40 yrs for LP)



Designed by: Shane Hanksa

Louisiana pigtoe Pleurobema riddellii

Petitioned to list in 2007, substantial 90-day finding published in 2009

Species Needs:

- Water quality and quantity sufficient to meet life history needs (mussels and host fish)
- Prefer low to moderate stream flows (0.3 1.4 m/s)
- Substrate: riffles of cobble and rock; sand, gravel, woody debris
- Spawn in summer and brood through winter
- Host fish: red shiner, blacktail shiner, bullhead minnow





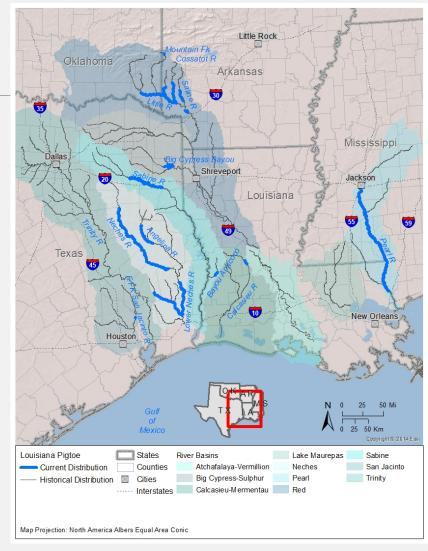
Louisiana pigtoe

Historical (black) and Current Distribution (blue)

• Historically endemic to 10 River Basins in AR, LA, OK, MS, and TX

 14 Populations (Focal Areas) remain in 7 Basins (based on live/recent dead observed since 2000)

River Basin	State	Population	Length of Occupied Reach (miles)
Red	AR	Mountain Fork	2.3
	AR/OK	Little River /Rolling Fork	103.6
	AR	Cossatot River	41.9
	AR	Saline River	27.9
	AR	Lower Little River	8.5
Big Cypress-Sulphur	TX	Big Cypress Bayou	32.3
Calcasieu-Mermentau	LA	Upper Calcasieu River	9.9
Pearl	LA/MS	Pearl River	280.8
Sabine	TX	Sabine River	86.8
	LA	Bayou Anacoco	9.1
Neches	TX	Angelina River	53.2
	TX	Neches River	203.0
	TX	Lower Neches River	160.4
San Jacinto	TX	East Fork San Jacinto	1.3



Threats (to mussels and host fish)

•Habitat Modification – decline of mussels is primarily due to habitat loss and degradation

- Altered hydrology activities like groundwater pumping, reservoirs, and various discharges change natural flow regimes; resulting in permanent increases or decreases to baseflows, amplifying max & min flows, causing an increase in stream drying during low flows or scouring from high-flow runoff events
- Siltation/sedimentation changes to hydrology can cause erosion, increased movement and deposition of sediments, and streambank collapse; sedimentation can bury & smother mussel beds
- Impoundments/barriers to fish & mussel movement dams, diversions, reservoirs, crossings = habitat fragmentation; may cause local extirpations of host fishes
- Pollution point and non-point sources degrade water quality; cause changes to basic water chemistry (DO, salinity, temp) and increased contaminant input. Can cause acute and chronic toxicity (e.g., deposit Persistent Bioaccumulative and Toxic (PBT) Chemicals in sediment). Influence of point source discharges (e.g., municipal wastewater) on WQ is > during low flows
- Climate change more extreme weather events; more intense droughts/floods; future likely to be hotter and drier; exacerbates other threats; hotter temps will likely translate into less dilution for point source pollutants; the toxicity of many pollutants also increases at higher temperatures


Direct Mortality – predation, collection (personal or scientific), bait for recreational fishing

Invasive species – can alter nutrient cycling (zebra), impact water quality (feral hogs)



Reservoirs

- Reservoirs built 1° for flood control and raw water supply
- Hydrology is permanently altered upstream and downstream, hence ecology is altered (e.g., fish community);
- •Altered flow regime river no longer manages storm flows naturally (expanding into floodplain).
 - Storm releases ↑ max flows, cause erosion & scouring downstream
 - As flows are held back to conserve water in summer, downstream flows are reduced
- Basic water chemistry changes downstream, most notably to water temperature, but also dissolved oxygen, nutrient cycling, and other parameters
- Bulk of suspended sediments trapped in lake; reduced deposition downstream under normal operations
- Forms barrier to host fish movement and mussel dispersion; populations isolated
- Lower aquatic diversity downstream, mussels often absent



Lake Livingston (Trinity River)

Water Quality

(Example of point-source pollution)

Wastewater Outfalls by Texas River Basin

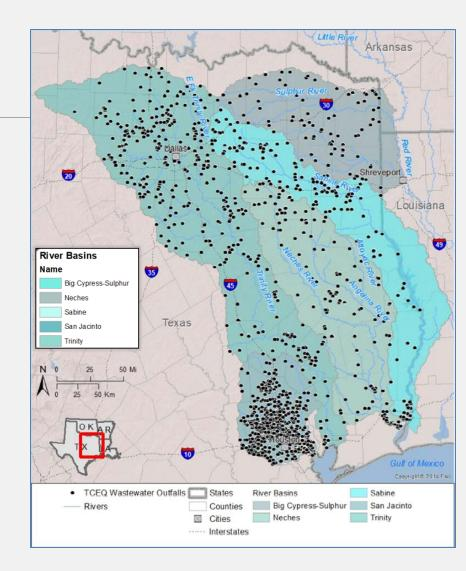
San Jacinto		1052 outfalls
Trinity		386 outfalls
Neches		218 outfalls
Sabine		191 outfalls
Big Cypress/Sulphur	89 outfalls	

• Water chemistry near outfall significantly altered

Increased nutrients, algae, higher risk of toxicity

and accumulation of persistent pollutants

- Discharges 24/7, 365 days (altered baseflows); zone of impact will vary based on volume of discharge and base flows
- Level of impact will vary by volume of ww discharged and volume of baseflows in river; cumulative impact is significant
- Reduced mussel survival and growth for at least 3.85 km downstream (Nobles and Zhang 2015); based on flows at Wilbarger Creek (~ 2 MGD) in Central Tx



Description	Raw Sewage- AVE	Secondary Effluent AVE	O ₃ Low Dose 2.5 mg/L	O ₃ Medium Dose	\mathbf{O}_3 High Dose
Analyte	ppt	ppt	ppt	ppt	ppt
Hydrocodone	218	240	ND	ND	ND
Acetaminophen	43750	ND	ND	ND	ND
Caffeine	97800	51	ND	ND	ND
Erythromycin-H ₂ O	285	133	ND	ND	ND
Sulfamethoxazole	590	841	3.1	ND	ND
Fluoxetine	<25	18	ND	ND	ND
Pentoxifylline	46	ND	ND	ND	ND
Meprobamate	739	332	140	63	42
Dilantin	94	154	17	3.4	ND
TCEP	453	373	427	352	334
Carbamazepine	99	210	ND	ND	ND
DEET	413	188	39	10	3.4
Atrazine	251	ND	ND	ND	ND
Oxybenzone	2925	6	8.2	ND	1.5
Estriol	240	ND	ND	ND	ND
Ethynylestradiol	<25	ND	ND	ND	ND
Estrone	<25	ND	ND	1.1	ND
Estradiol	49	ND	ND	ND	ND
Testosterone	110	ND	ND	ND	ND
Progesterone	103	ND	ND	ND	ND
Androstenedione	684	ND	ND	ND	ND
lopromide	37	22	6.2	2.0	ND
Ibuprofen	11950	19	1.1	ND	ND
Diclofenac	28	54	ND	ND	ND
Triclosan	1590	85	112	50	72
Galaxolide	1680	1169	46	ND	ND

Example: chemical complexity of municipal wastewater effluents $(O_3 = treatment by$ ozonation for removal of emerging contaminants; ND = non-detect)

Strategy for Municipal Wastewater

Prioritize – limited staff and resources, so focus on large volume dischargers in areas of highest concern to T&E species

Partnerships - work with Partners

- review permits & comment to TCEQ and EPA with concerns
- note violations

Avoid – if possible, work with City to locate outfalls away from sensitive areas and critical habitat; most protective

Minimize – if can't avoid, ask permittee to:

- Monitor, report, and evaluate priority pollutants
- WET water flea and fathead minnow chronic toxicity tests
- Weight of evidence approach to assess risks moving forward; evaluate and adaptively manage
- Encourage use of Best Available Technologies (BATs) for ww treatment

Mitigate – if injury is unavoidable, look for ways to benefit the species





U.S. Fish & Wildlife Service

IPaC Information for Planning and Consultation

Powered by ECOS - the Environmental Conservation Online System

<u>https://ecos.fws.gov/ipac/</u>

Tools - IPAC

Online resource to evaluate
FWS resources located near
your project

IPaC is a project planning tool which streamlines the USFWS

environmental review process

GET STARTED

LOG IN

Need an updated species list?

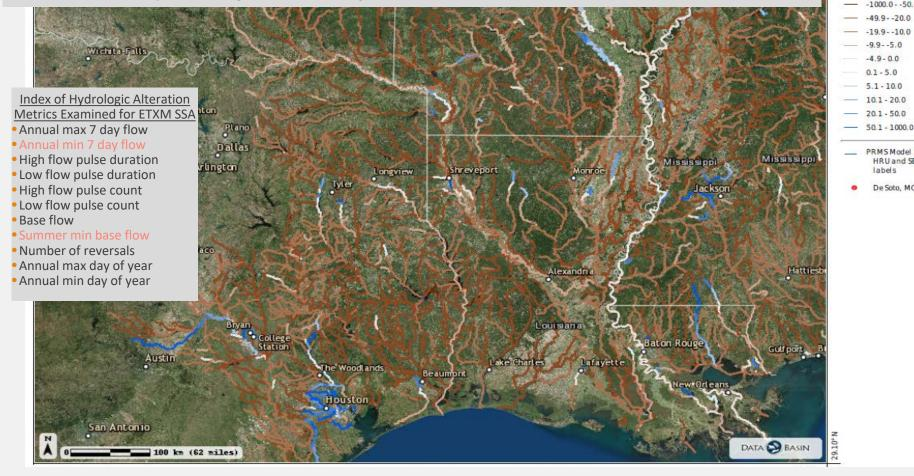
Integrate the environmental review process into your project design

Quickly and easily identify USFWS managed resources and suggested conservation measures for your project.

TOOLS - Assessing Climate Change using PRMS (Precipitation Runoff Modelling System)

- Model funded by the FWS and developed by USGS to evaluate changes to hydrology based on historical observations, potential climate projections, and changes to land cover for the period 1952 – 2099
- •Study area included the entire southwestern U.S., which was divided into HRUs (hydrologic response units)
- •The PRMS computes flow generated locally on each HRU for each time step. These flow units are directed to stream segments (SEGs) for flow aggregation.
- •52 streamflow metrics (Index of Hydrologic Alteration (IHA metrics)) were calculated based on daily model flow outputs.
- •The streamflow metrics were selected to describe streamflow conditions believed to be most helpful in defining the suitability for each river or stream to support sustaining populations of priority aquatic species
- •Model available here: https://gcpolcc.databasin.org/maps/c3423bb56f9c44c4bcd478a092ed3c28/active

Displaying % median Future Change in Annual Min. 7 day flow (dark red >50% decrease to dark blue >50% increase); Model output is average of 2045-2075 (goal of ~2060).



Legend

Annual Min 7 Day Flow Displaying: DL3 -Median % Future

Difference -1000.0 - -50.0 -49.9 - - 20.0 -19.9 -- 10.0 -9.9--5.0

-4.9-0.0 0.1 - 5.0 5.1-10.0

10.1 - 20.0

labels

PRMS Model Domain

HRU and SEG with

De Soto, MO 63020, USA

Guiding Principles

- Science sound science is the foundation for decision-making and guides natural resource management
- Partnerships cooperation over conflict; leverage capacity by working with State, Federal, and local communities to protect water quality and meet conservation goals.
- Prevention invest in early detection and intervention to minimize impacts of potentially harmful and protect trust resources

Questions?











Visit <u>www.fws.gov</u> or contact <u>erik_orsak@fws.gov</u> for more information

Comments or Announcements?

Thank you!

Staff Contacts:

- Elena Berg
 - Environment and Development Planner
 - eberg@nctcog.org
 - 817-608-2363

- Tamara Cook
 - Senior Program Manager of Environment and Development
 - tcook@nctcog.org
 - 817-695-9221

- Cassidy Campbell
 - Senior Environment and Development Planner
 - ccampbell@nctcog.org
 - 817-608-2368

- Edith Marvin
 - Director of Environment and Development
 - Emarvin@nctcog.org
 - 817-695-9211