

Life Connected.

UTILIZING GIS TO PROMOTE GROWTH AND PLAN FOR THE FUTURE

21st Annual Public Works Roundup

GIS MANAGER, OGI COLAKOVIC

CIVIL ENGINEER, CATHERINE ODURO

PUBLIC WORKS DIRECTOR, ANDREW FIGUEROA

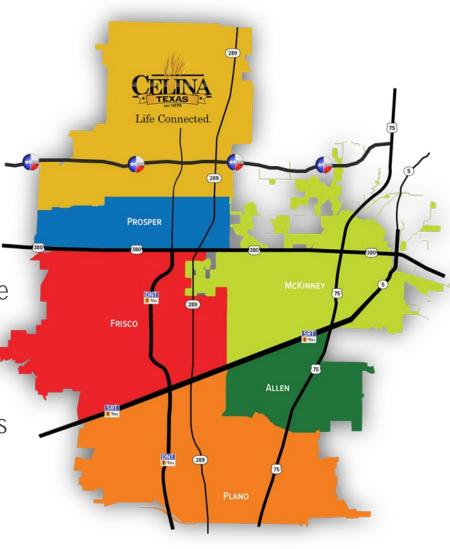
SEPTEMBER 17, 2020

LOCATION

Centered at the intersections of the Dallas
 North Tollway, Collin County Outer Loop, and Preston Road.

 Celina's ultimate growth boundary is 78 square miles – the 2nd largest footprint of any Collin County city (bigger than Plano & Frisco).

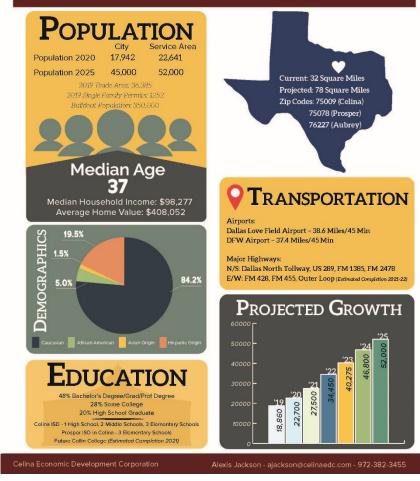
 Celina will be the only city besides Dallas to have 10 miles of Dallas North Tollway within its boundary.



DEMOGRAPHICS

- Celina's current population is 22,641. That number is expected to grow to over 50,000 by 2025 and 200,000 by 2040.
- Celina's ultimate buildout is approximately 378,000.
- Celina's median household income is \$98,277, with an average home value of \$391,991.
- Over 50% of residents have a Bachelor's, graduate, or professional degree.



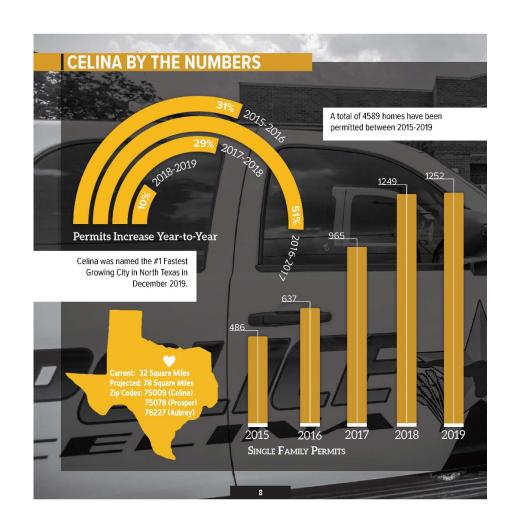


Updated 2020



GROWTH

- Celina 2017 Issued Permits 965
- Celina 2018 Issued Permits 1249
- Celina 2019 Issued Permits 1252
- A total of 4589 homes have been permitted between 2015 – 2019
- As of today Celina has done 1180 permits in 2020 and is projected to finish the year at over 1600 permits.






Life Connected

Servant Leadership in Practice

- Our Core Values: Excellence, Community, Integrity, Service
- Fiber connectivity throughout 100% of Celina.
- Embedded Mobility Framework in Downtown Master Plan.
- Forward-looking Trails and Parks Plans emphasize biking, enhanced landscaping, and extensive trails.

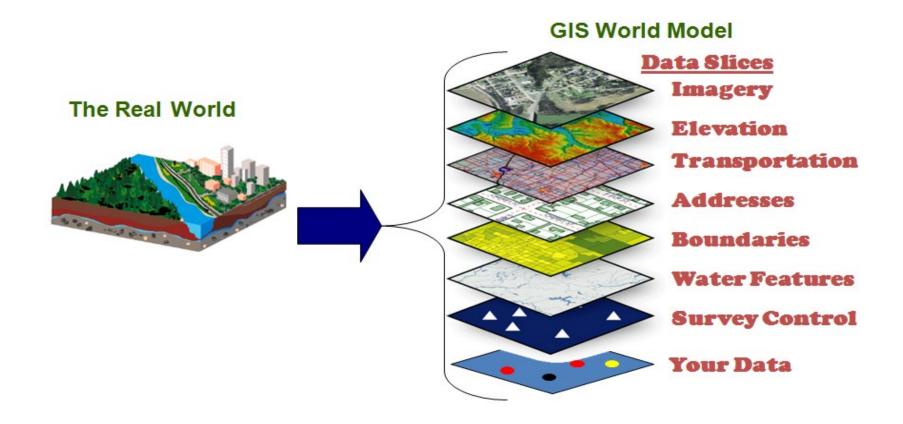


How would you define GIS?





Role of GIS?






Celina & GIS

- GIS Department was established in January of 2018
- GIS is part of Development Services
- GIS currently has one personnel member
- Adding additional team member Fiscal Year 2020-21



Overview of GIS


- Internal Service
 - Development Services
 - Engineering
 - Public Works
 - Marketing
 - Public Safety
 - Economic Development
- External Service
 - Citizens
 - Contractors
 - Developers
 - Builders



Celina Pre GIS



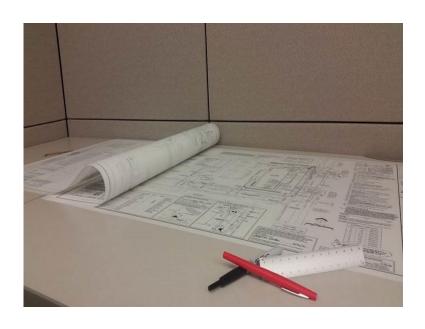
 Difficulty locating existing infrastructure



Staff efficiency limited by using alternative methods



Celina Pre GIS-Cont.



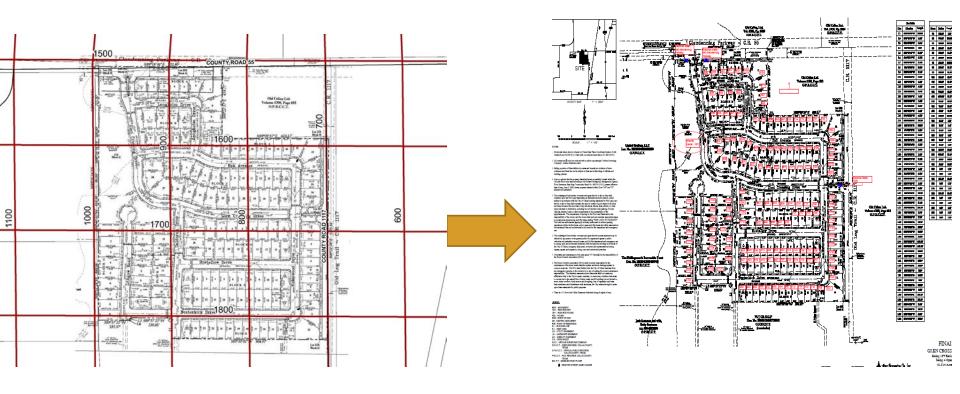
Prolonged plan review



Lack of electronic filing of record drawings



Celina Pre GIS-Cont.



• 911 headache / disorganized address plats



Introduction of GIS



- ORGANIZE, ORGANIZE, ORGANIZE!
- **ACCURATE Data is CRITICAL!**
- Understanding Departmental Needs
- Creation of in house GIS System
- Creation / maintenance of database structures



GIS Continued

- 911 Address & Road Database Management
- Infrastructure Focus
 - Water
 - Wastewater
 - Stormwater
- Public Safety Support



GIS Continued

- Creation of a GIS Portal
- Use of ArcGIS Online
- Integration of a GIS Server





Creation of a GIS Portal





Heavy ArcGIS Online Presence



All In One Interactive Web Mapping Application



Arts&Parks Story Map



Capital Improvement Projects



Celina Drive Times



Celina Marketing Brochure



Celina Points of Interest Web Mapping Application



Celina Resident Dashboard



City Limits & ETJ (1)



Downtown Eateries. **Brewery & Winery**



EDC Interactive Map Web Mapping Application



EDC Map 2020 (i)



Existing & Potential (i) School Sites



Fiber Providers



Future Land Use Plan



Web Mapping Application

(i)



Multi-Family Locations





(i)

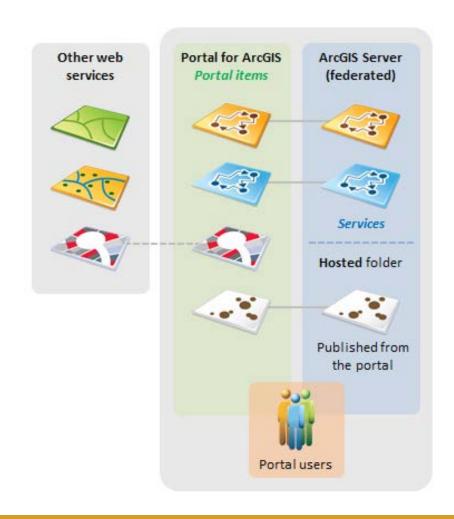




Integration of a GIS Server

Publish services

- Create web maps
- Develop custom web applications



GIS in Engineering & Public Works

- Create web applications to support daily operations
- Organize as built / record drawings
- Create web applications to support field crews

Integration of Cityworks



Web Applications

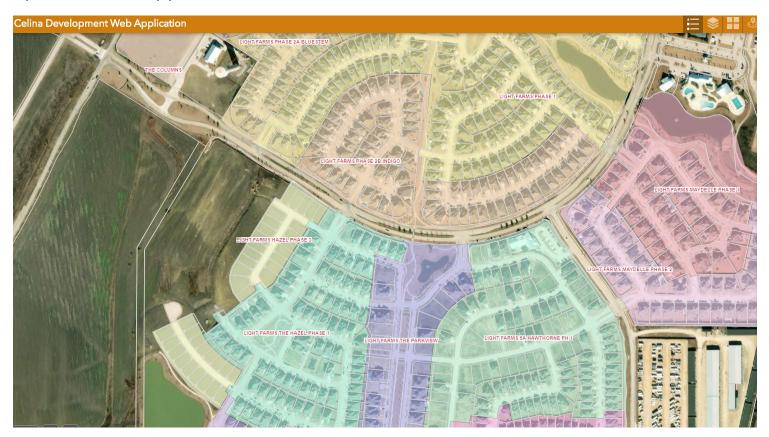
Internal Web Application





Web Applications

Development Web Application

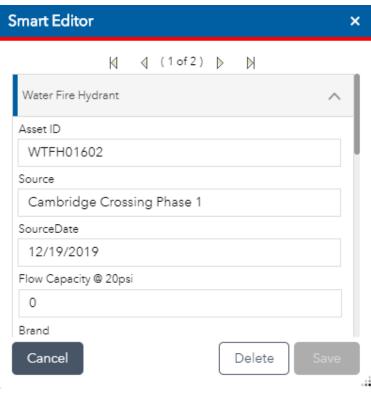




Web Applications

Public Works Field Crew Web Application

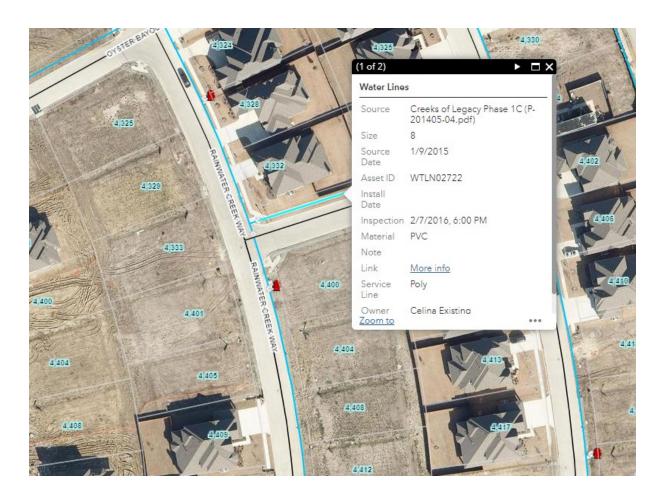






As Built / Record Drawings

- Links to plans in GIS
- Plans attached to water / sewer / storm infrastructure





As Built / Record Drawings

Plans access on City Website

Record Drawing

P = Multi-utility plans

R = Roadway plans

SD = Storm drain plans

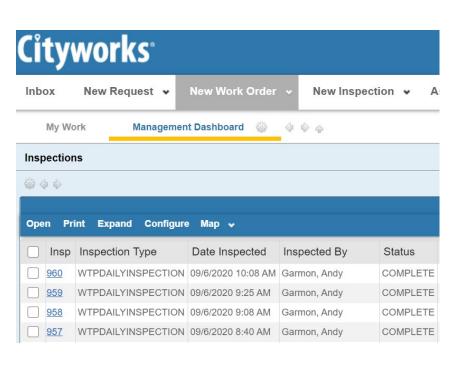
SS = Sanitary sewer plans

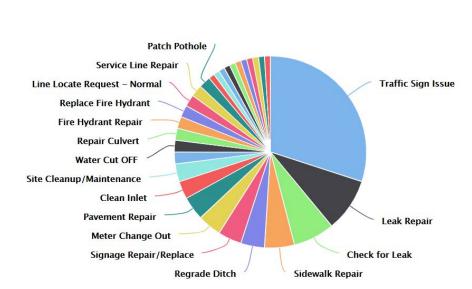
W = Water plans

	On File	Plan Number	Engineer	Plan Type
P - Multi-Utility Plans				
Willock Hill	Yes	P-198403-01	Jerry L. Lehew and Associates	Construction
Winn Addition II	Yes	P-198509-01	McNamara Engineering Company	Construction
Estates on Preston	Yes	P-199308-01	Boyle Engineering	Construction
Morgan Lakes Estates	Yes	P-199502-01	The Nelson Corporation	Construction
Preston Meadow - Phase 1	Yes	P-199604-01	Geer Surveying and Engineering	Construction
North Preston Lakes - Phase 1	Yes	P-199606-01	Greg Edwards	AsBuilt
North Preston Lakes - Phase 2	Yes	P-199612-01	Greg Edwards	AsBuilt



Integration of Cityworks





Work Orders - Open By Description



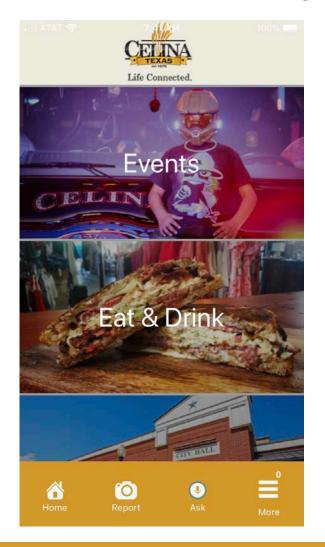
All in One City Application

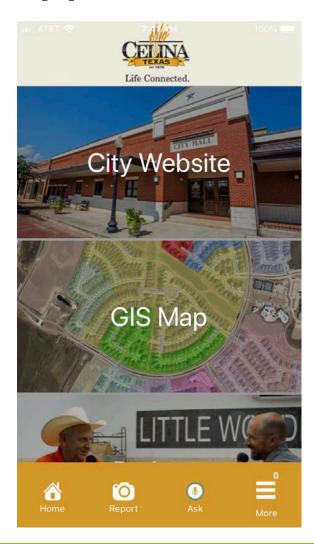
Automate internal workflows

- Creation of service requests & integration with Cityworks
- Marketing tool



All in One City Application

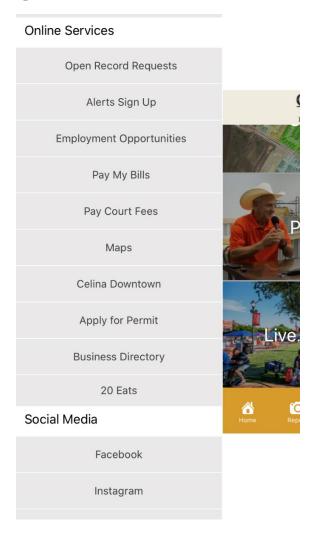








All in One City Application

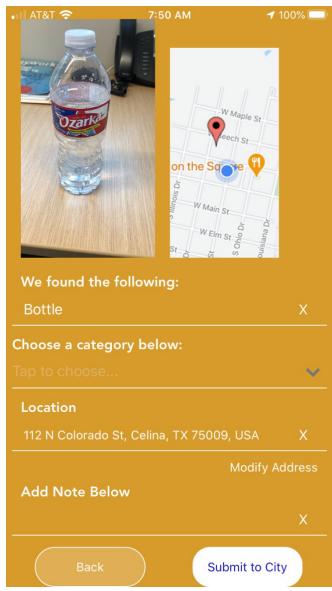




Service Requests

- Direct link between the app & Cityworks
- Direct link between the app & designated email







Service Requests

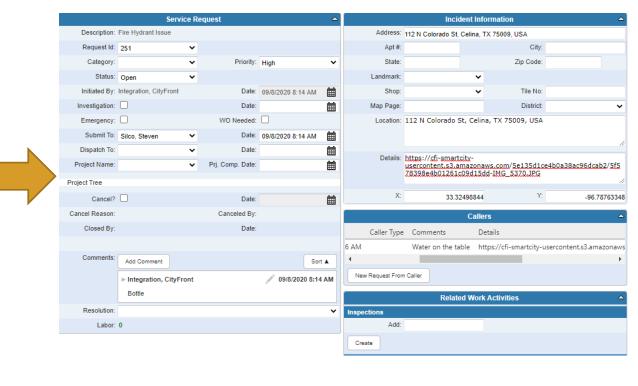
Your submission has been received. If you would like to follow-up on the request, please reference case

Case Number

251

Thanks for making Celina a community families and businesses want to call home.







Service Requests Demo



Current Challenges

- Keeping up with the demand
- Internal communication

Optimizing workflows



Looking towards the future

Geo Event Server

Integrating Public Safety (cars, cameras, floor plans)

Connecting all departments with GIS







Life Connected.









