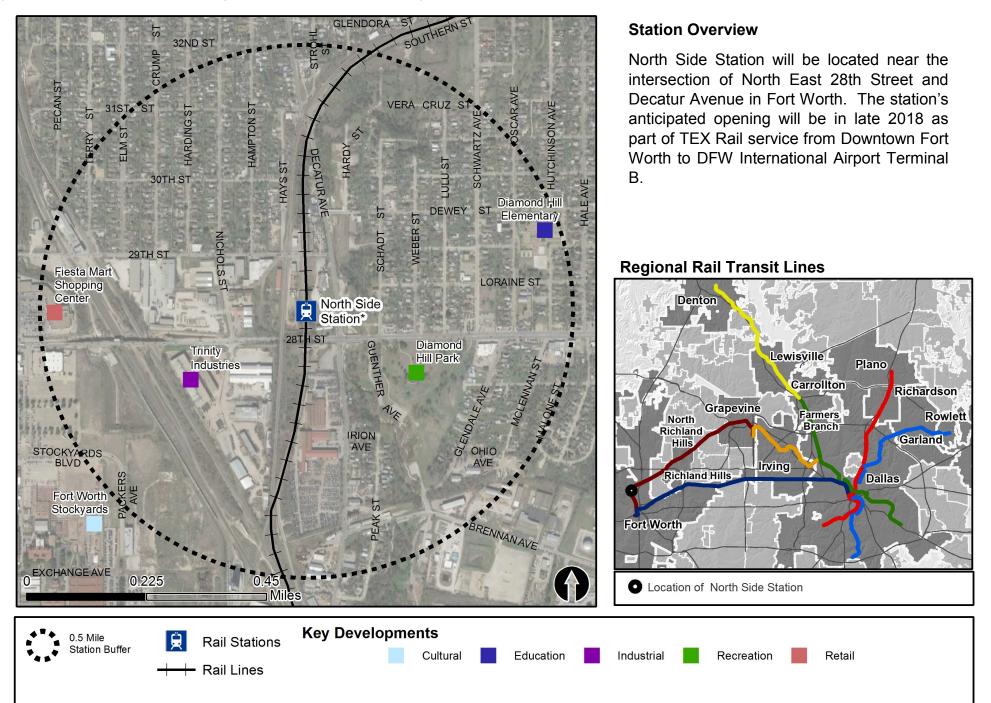
Rail Station Fact Sheet – North Side Station*



(*station under construction with anticipated start of service in late 2018)



Rail Station Fact Sheet – North Side Station*

(*station under construction with anticipated start of service in late 2018)

Station Characteristics¹

Address	2901 Decatur Avenue
City	Fort Worth
Agency	Fort Worth Transportation Authority
Rail Line(s)	TEX Rail
Corridor	TEX Rail
Year Opened	2018
Park & Ride Spaces	125

Ridership¹

2015 Avg. Weekday	N/A
2015 Avg. Saturday	N/A
2015 Avg. Sunday	N/A

Bike	N/A
Drive Alone	N/A
Carpool	N/A
Walk	N/A
Drop Off	N/A
Other	N/A
Transit Transfer	N/A

Station Area Plans and Studies

Title

Publisher

Year

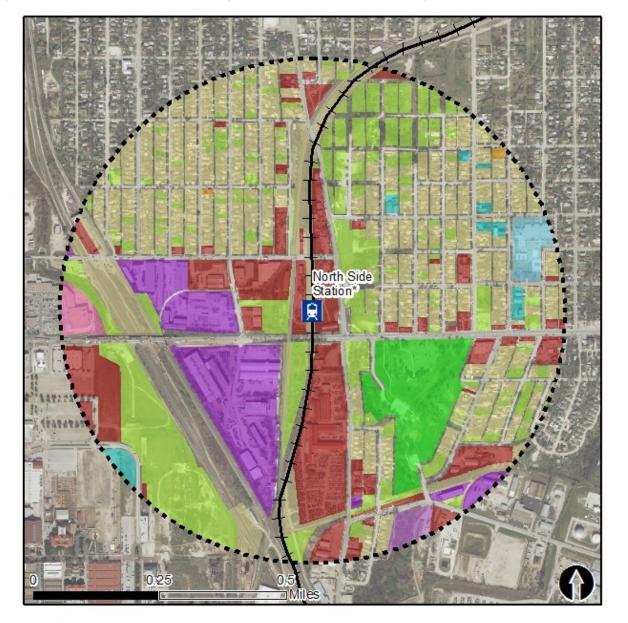
Web Location

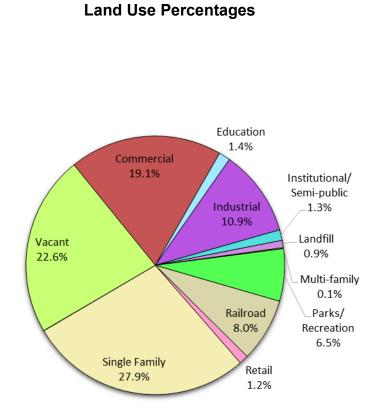


Demographics ³	
Total Population	8,006
Population Density (pop/sq. mile)	3,063
Average Median Age	28
Average Median Income	\$35,762.60
Housing ³	
Total Housing Units	2,277
Housing Density (units/sq. mile)	871
Percent Occupied	89%
Percent Owner-Occupied	60%
Percent Renter-Occupied	40%
Commute To Work ³	
Percent Automobile	97.2%
Percent Drive Alone	76.4%
Percent Carpool	20.8%
Percent Transit	0.3%
Percent Bike	0.0%
Percent Walk	0.3%
Percent Other	2.0%
Percent Work from Home	0.3%
Percent Zero-Vehicle Households	8.0%
Traffic Survey Zone 2017 Employment F	orecast ²
Total Jobs	3,785
TOTAL JODS	5,705

Land Use (2016) – North Side Station* (*station under construction with anticipated start of service in late 2018)





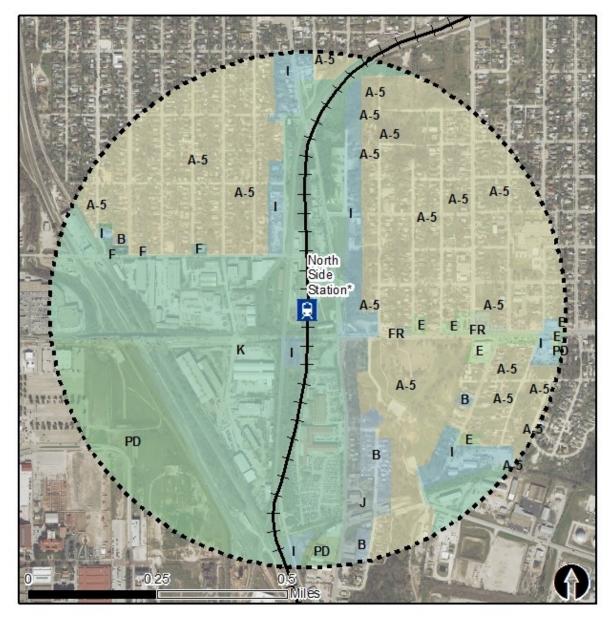


0.5 Mile Station Buffer

R Rail Stations + Rail Alignment

Zoning (2016) – North Side Station*

(*station under construction with anticipated start of service in late 2018)

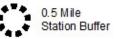




Zoning Districts

- A-5 One-Family Residential
- B Two-Family Residential
- E Neighborhood Commercial
- ER General Commercial Restricted
- F General Commercial
- FR General Commercial Restricted
- G Intensive Commercial
- I Light Industrial
- J Medium Industrial
- K Heavy Industrial
- PD Planned Development

For more information on Fort Worth zoning, please visit: <u>http://fortworthtexas.gov/</u>planninganddevelopment/zoninginfo.aspx



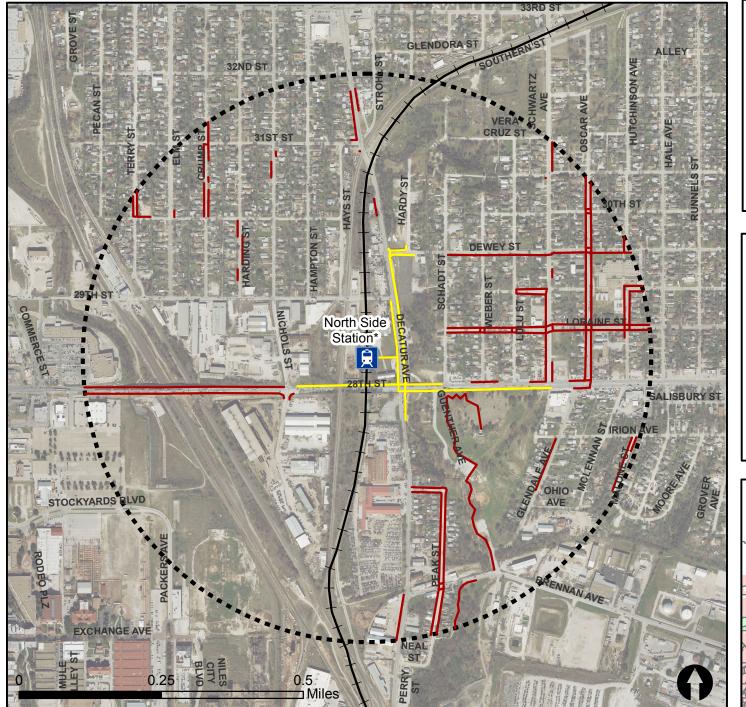
Θ

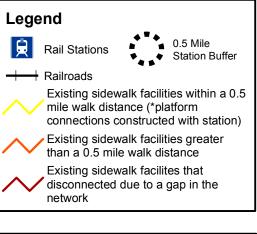
Rail Stations +++ Rail Lines

Pedestrian Routes to Rail - North Side Station*



Last Updated: October 2016 (*Station under construction with anticipated start of service in late 2018)

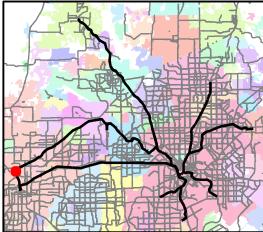




Project Overview

The Pedestrian Routes to Rail study identifies all existing pedestrian facilities within a half-mile radius of existing light rail and commuter rail stations in the Dallas-Fort Worth region based on 2014 data. ArcGIS Network Analyst tool was used to identify continuous facilities that are less than or greater than a half-mile actual walking distance to a station. The maps also reflect existing facilities that are disconnected due to gaps or other barriers not allowing a continuous pedestrian route to a station. The maps do not reflect the condition or ADA compliance of the existing infrastructure. More information on the Routes to Rail study and methodology is available at:

nctcog.org/RoutesToRail



Bicycle Routes to Rail - North Side Station



0.5 Mile Station Buffer

