TOD2

(Trails - the Other TOD)

urban trails for walking, running and bicycling

- + enhanced streetscapes
 - + on-street bikeways
- = significant value to the D-FW region

Sue Hounsel, AICP, HDFP, EDFP
Economic Development District Manager
City of Dallas
Office of Economic Development

W.J. 'Bud' Melton III

Special Projects

Planning & Landscape Architecture

Halff Associates, Inc.

and here's why

first, a little about us:

Sue Hounsel, AICP, HDFP, EDFP Economic Development District Manager City of Dallas Office of Economic Development

- with Dallas Office of Economic Development since 2002
- focused on tax increment finance and public improvement districts (TIFs and PIDs)
- before moving to Dallas, with Cities of Houston and Austin in planning and economic development
- member of American Institute of Certified Planners (AICP)
- board member of the Council of Development Finance Agencies (CDFA)
- Housing Development Finance Professional (HDFP) and Economic Development Finance Professional (EDFP) certifications from National Development Council (NDC)
- Bachelors degree in Social Science from Michigan State University
- Masters in City Planning from Georgia Tech,
- including a Graduate Certificate in Real Estate






a little about us:

Bud Melton

Special Projects

Halff's Planning & Landscape Architecture Division


- specializing in bicycle and pedestrian mobility since the early 1980's
- 25 years as VP/Principal at Bowman-Melton Associates, Inc. Bicycle and Pedestrian Planners
- began working on off-street trails with Dr. Albert Halff's firm in 1995
- Greater Dallas Planning Council board member since 2012 / past officer and task forces chair
- joined Halff's Planning & Landscape Architecture division full time in February 2016
- Urban Land Institute since 2016 appointee to ULI's TOD Product Council and technical panel expert
- also serve on Advisory Council for Masters in Landscape Architecture Program at UT Arlington's College
 of Architecture, Planning and Public Affairs (CAPPA); and for DISD's CityLab High School Foundation
- involved with numerous multiuse trails and bikeway projects in the region.









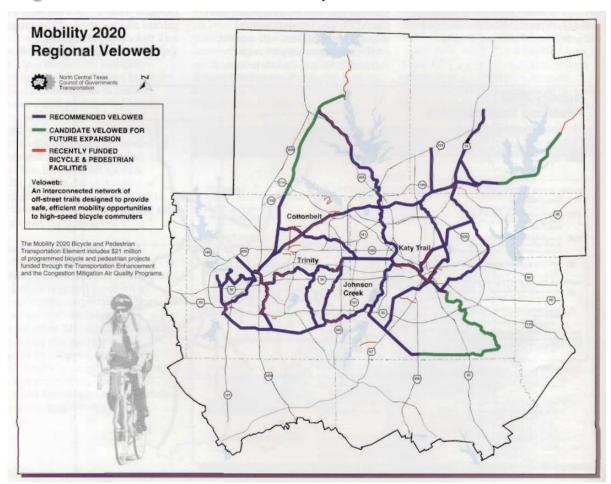




The *initial* "Regional Veloweb" vision:

North Central Texas Council of Government's earliest bikeway vision was in response to a 1991 Congressional funding authorization – and was **adopted in 1996**

1996



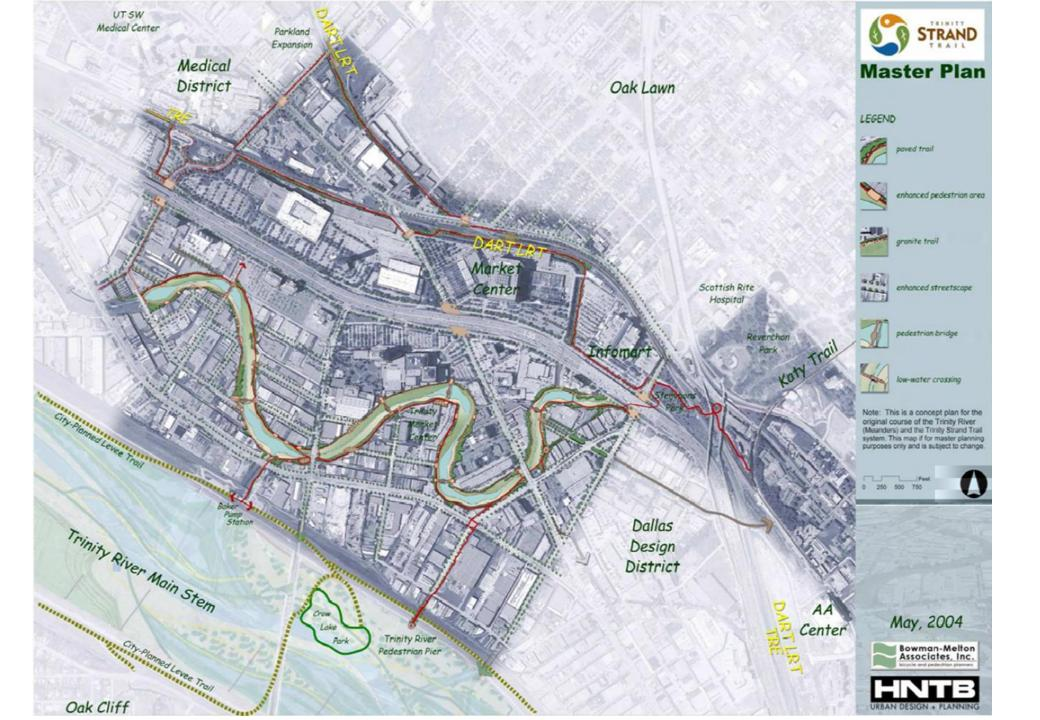
"a 435-mile interconnected network of off-street trails"

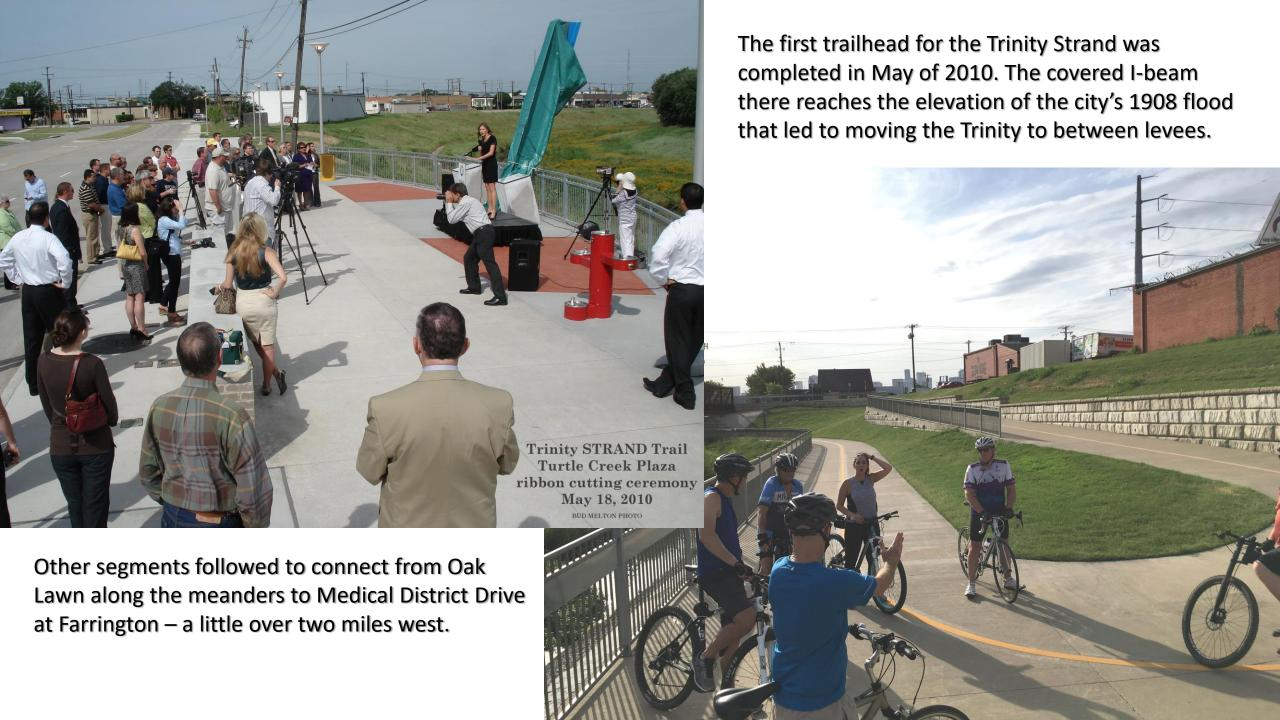






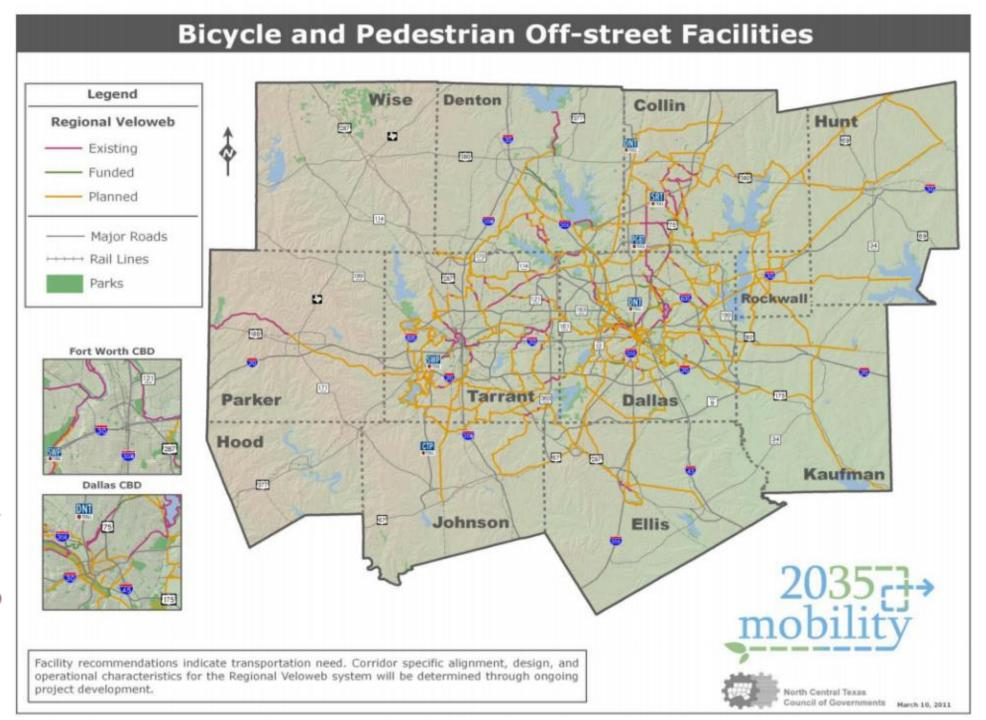






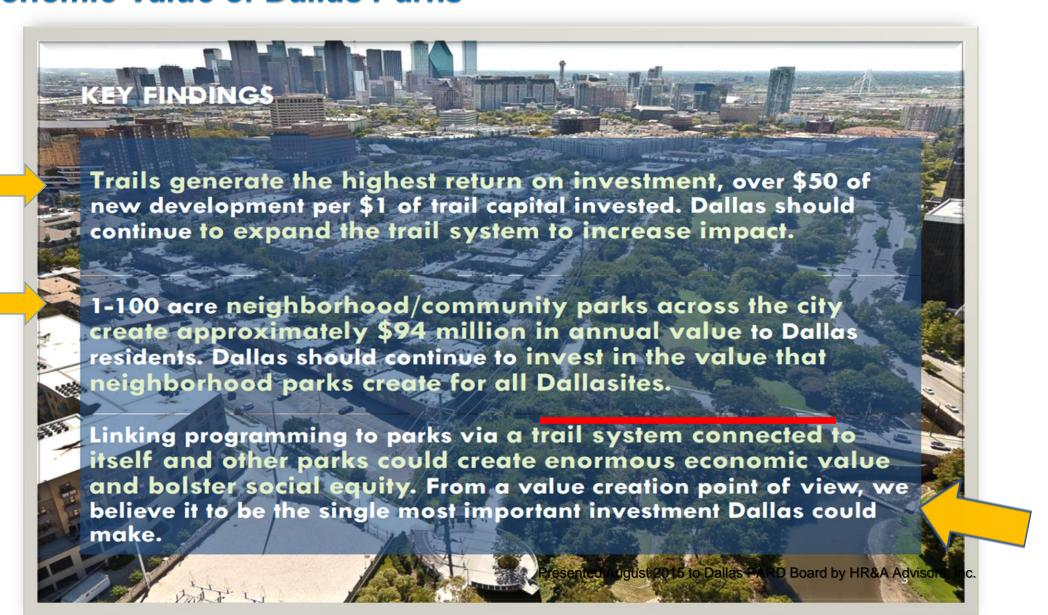
adopted
2011
(post great recession!)

"a 644-mile interconnected network of off-street trails" and connections to Rail Transit






from a 2015 study: *Economic Value of Dallas Parks*



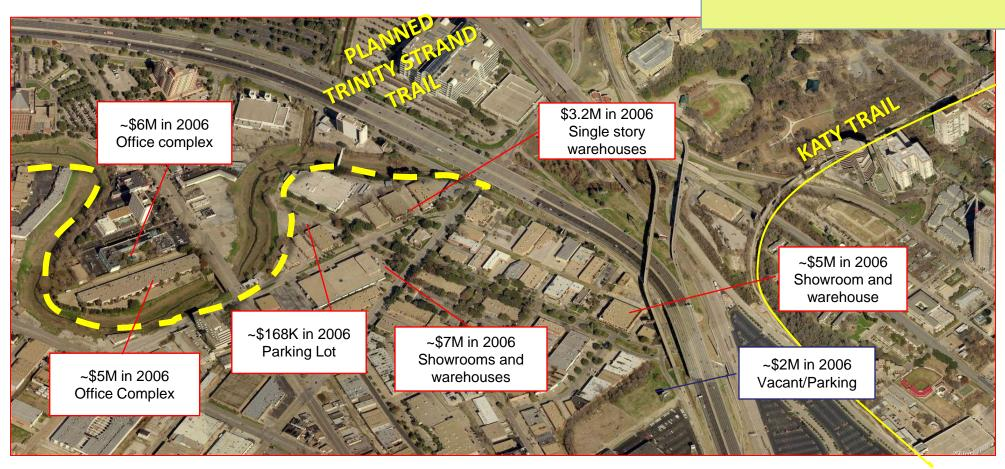






Economic Impact: Dallas Design District/Trinity Strand - circa 2006

Subject properties 2006 value: \$8.2M



2 Subject properties

2006 value: ~8.2M combined

2017 value: ~\$132M (+\$124M private)

11:1 ROI (\$11M public)

All inventoried nearby properties

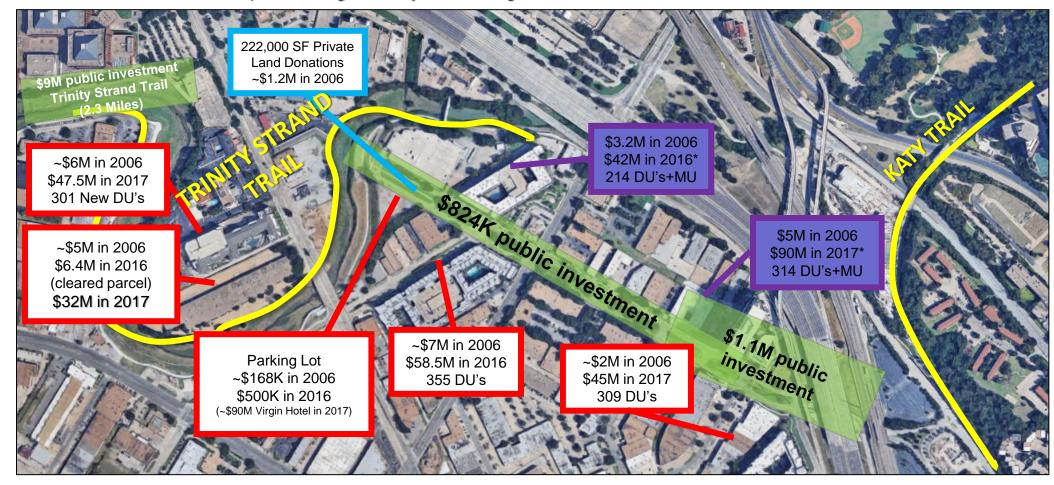
2006 value: ~\$28.4M 2016/17 value: ~\$427M **15:1 ROI and growing!**

Total of \$11M Public Investment!


2016/17

Economic impact – Dallas Design District/Trinity Strand

*2 Sustainable Development Program Projects totaling \$1.9M in Public Funds



Meddlesome - in a good way!



City of Dallas – Edison / Hi Line Stemmons Underpass

Project Description

- The Hi Line Residential Mixed Use Development enhances
 Edison Street and the Hi Line Stemmons Underpass to
 Victory DART & TRE Stations and the Katy Trail, providing
 Dallas with a vertical mix of quality multifamily residences
 above flexible ground-floor office, retail & restaurant space.
- The development is situated at Edison Street between Stemmons and Hi Line Drive – and includes improvements beneath IH-35 and across N. Houston Street.
- The development creates 2.57 acres of dense urban infill, plus enhances nearly 4,000 LF of public sidewalk infrastructure connecting the Dallas Design District beneath Stemmons to Victory District, DART/TRE and Katy Trail.
- Provides 312,809 SF of gross rentable LEED Certified residential space, a 32,000 SF tree-shaded green-roof deck area, plus 29,000 square feet of flexible commercial space.

Project Creates:

- 314 residential units
- 130 new jobs

Total Funding Request: \$1,438,829








Public Sponsor: City of Dallas

Private Sponsor: Lower Oak Lawn Investment, LP





Incoming...

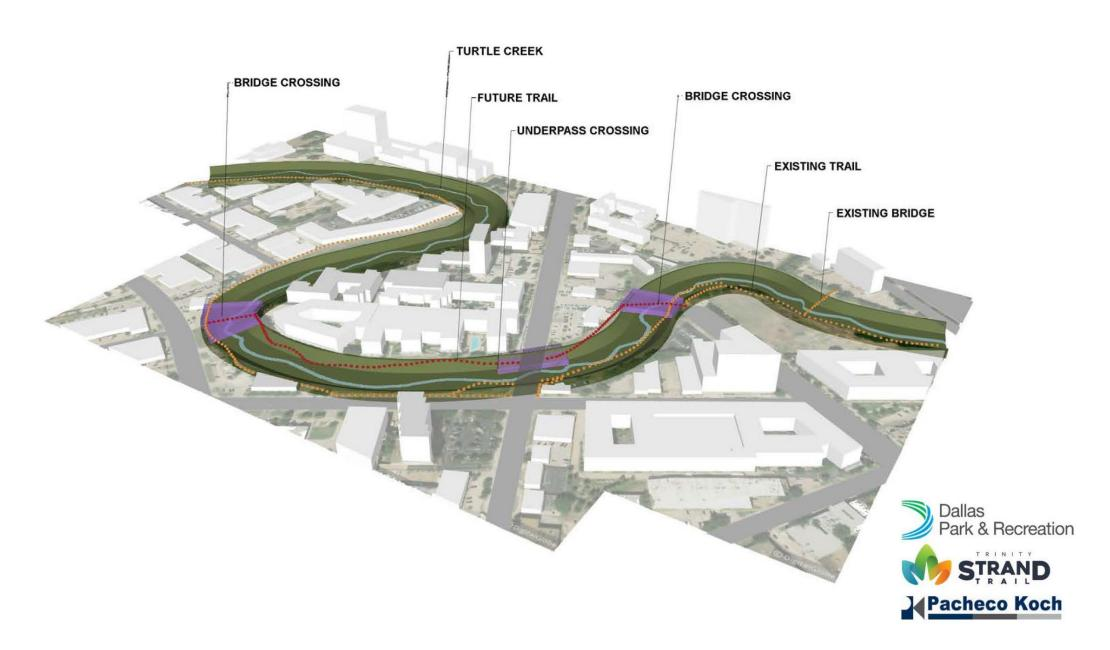




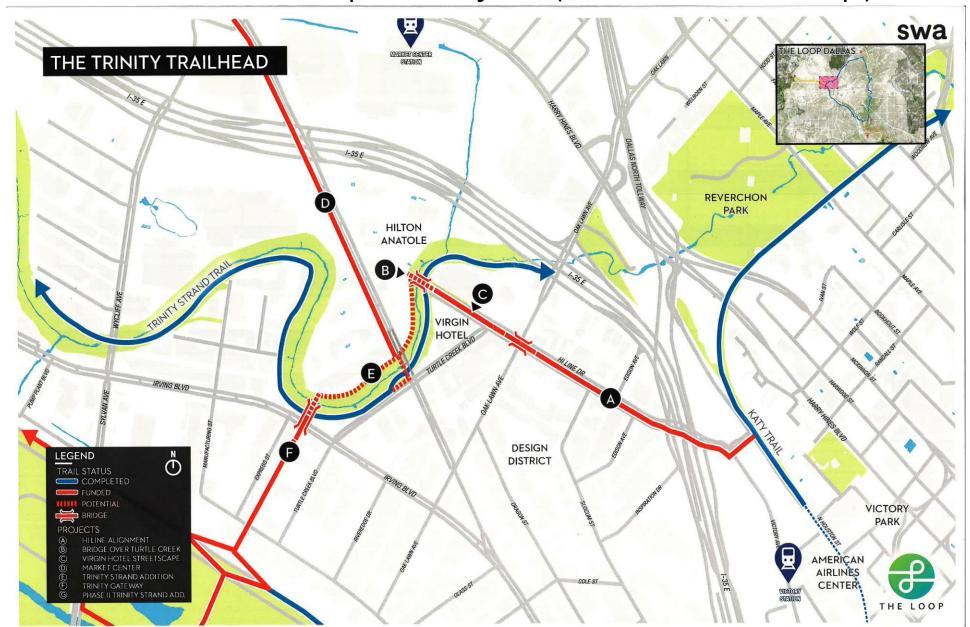
Design District – Expanding Trail Connections

- Building on investments by the City, the Circuit Trail Conservancy (CTC), Dallas County, and NCTCOG with Phase I & II of the Trinity Strand Trail, Hi-Line Drive pedestrian improvements and the Hi-Line Connector project, the Design District TIF District has earmarked \$7 million for the "Trinity Strand Trail Hi-Line Span" project.
- The scope includes 1) a pedestrian bridge at the Hi Line Drive trail head to span across Turtle Creek and a connector trail segment from the western side of the new bridge to Market Center Boulevard, and 2) a connector trail segment from Market Center Boulevard to Irving Boulevard.

TST Hi-Line Span Project Conceptual Design

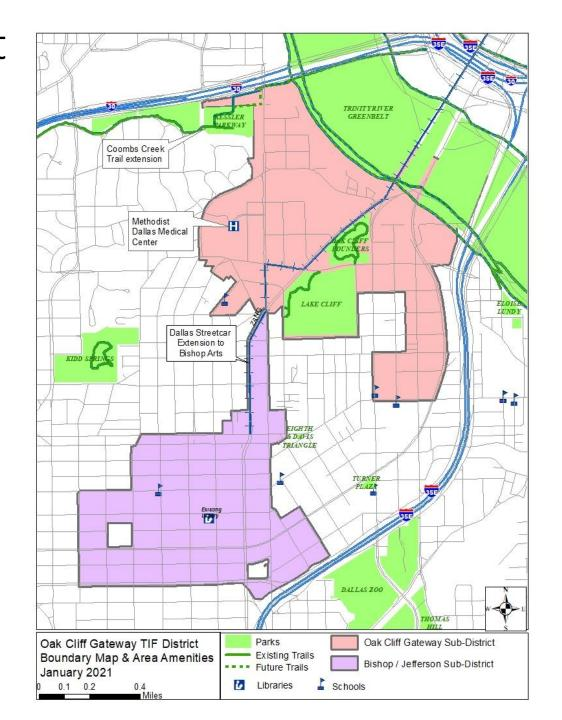


TST Hi-Line Span Project (B & E on the map)



Oak Cliff Gateway TIF District Expansion

- In 2014, the District was expanded to create a new Bishop/Jefferson Sub-District that links the original district to the Dallas Streetcar (segments completed 2014-2016) and a revitalizing neighborhood mixed-use district
- The TIF District and Streetcar are proximate to other amenities including historic Lake Cliff Park and the expanding Coombs Creek Trail.

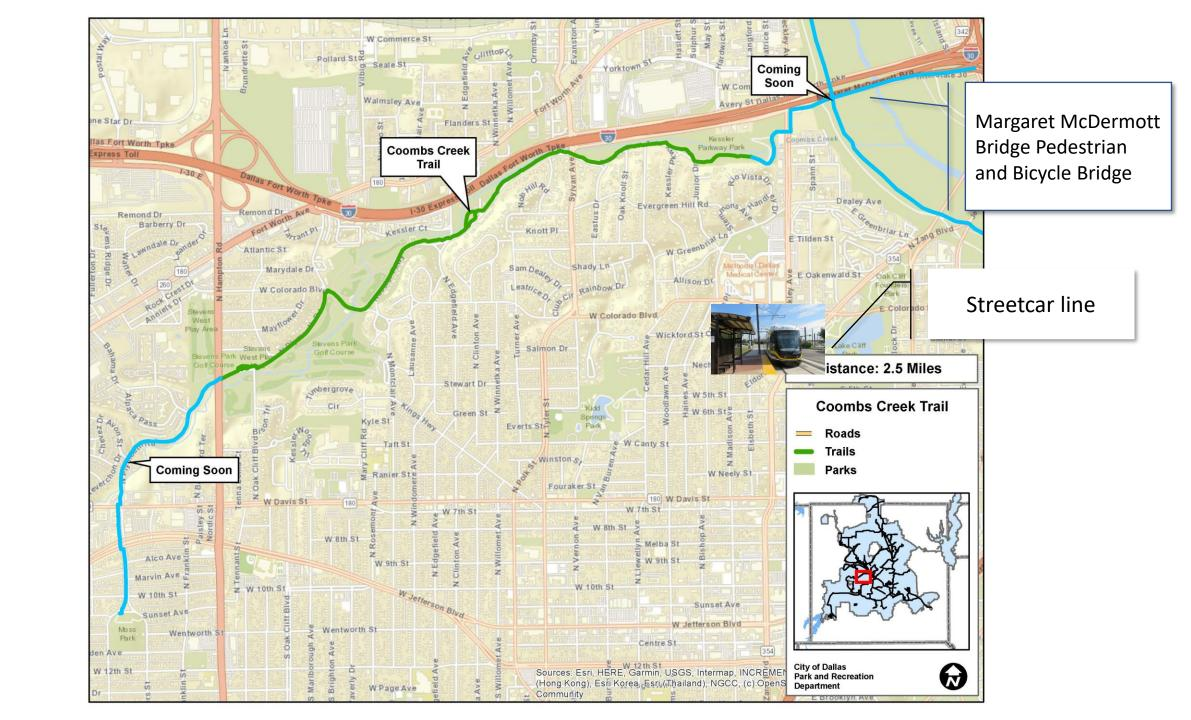


Progress Made

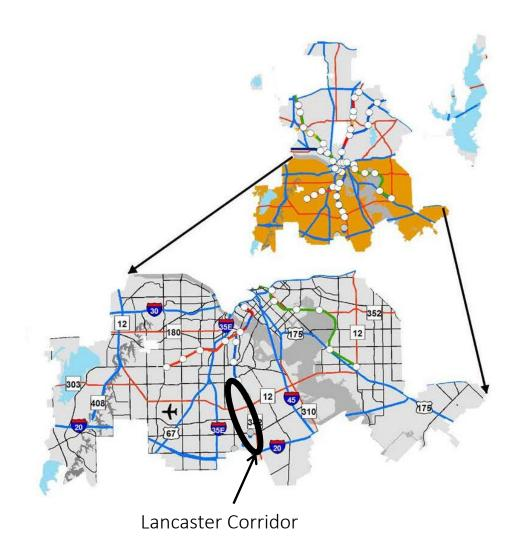
- Major developments have occurred along the Streetcar line including the "Victor Prosper" mixeduse project.
- As part of a TIF funding agreement, the developer created a public plaza with an enhanced Streetcar canopy.
- A coffee shop and restaurant have opened adjacent to plaza.



Source: Alamo Manhattan



TOD TIF District — Lancaster Corridor



Southern Dallas

- 169 square miles; larger than Boston, Miami, and San Francisco combined
- Mostly low-density residential
- 78% of area is "Highly Distressed"
- 60% of City's land base, but only 15% of tax base

Lancaster Corridor

- Highest priority within Southern Dallas
- Minimal new investment over last 40 years
- Poverty rate of 41%; Median Income 48% area median

Project Site Conditions

- Underdeveloped at transit stop
- Two rundown motels, body shops, vacant retail
- Need for land assembly

Lancaster Urban Village – Catalyst Project



Before

- Underdeveloped site at transit stop
- Across the street from VA Hospital
- Rundown motels, vacant retail, and auto repair shops



After

- Transit-focused development
- 193 mixed-income housing units
- 14,000 SF of retail

Lancaster Urban Village – Pedestrian Enhancements





4315 Innovation Center



Before

- Vacant, former Urban League Building
- Across the street from VA Hospital
 & adjacent to Lancaster Urban
 Village.





After

- Renovated for Dallas College & UNT Dallas office & training programs.
- Pending tenants for a café and restaurant with outdoor patio.
- Improved streetscape connections

Partnerships & Collaborations

- Design review has been an important component to the City's economic development projects. Currently all TIF projects will go through a design review process supported by the City's Planning and Urban Design staff.
- Projects are initially reviewed by staff before being presented to the Urban Design Peer Review Panel (UDPRP), an independent group with members appointed by the City Manager in a volunteer capacity comprised of professionals in the design, engineering, and related fields.



Partnerships & Collaborations

- Interdepartmental collaboration among City staff in the Office of Economic Development, Planning and Urban Design, Housing, Transportation, and Public Works has been critical to the success of many projects.
- Partnerships with Dallas County, DART, and NCTCOG along with private sector partners interested in high quality development are key to create more vibrant, pedestrian and bicycle friendly communities.

1,883 mi. TL 455 mi. — Existin Funded

BUILT!

---- Existing 455 Miles

- Funded 143 Miles

Planned 1,285 Miles

Total 1,883 Miles

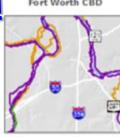
adopted

2018

(22-YRS. after first envisioned!

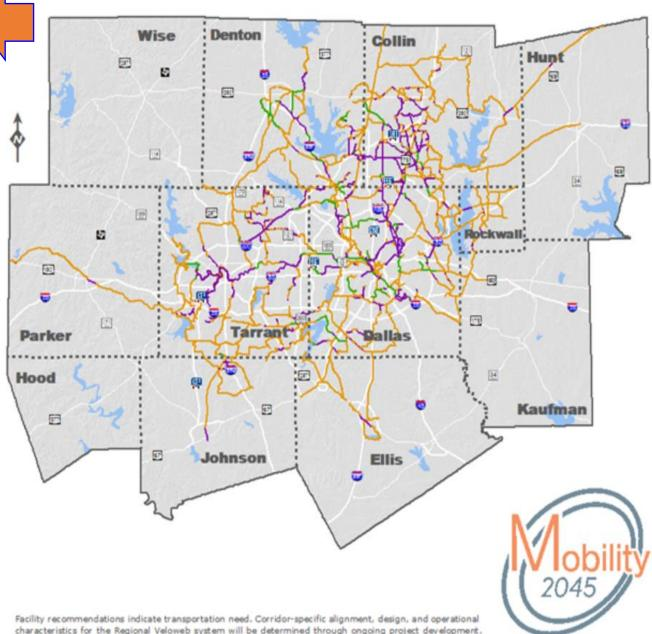


Fort Worth CBD





Regional Veloweb



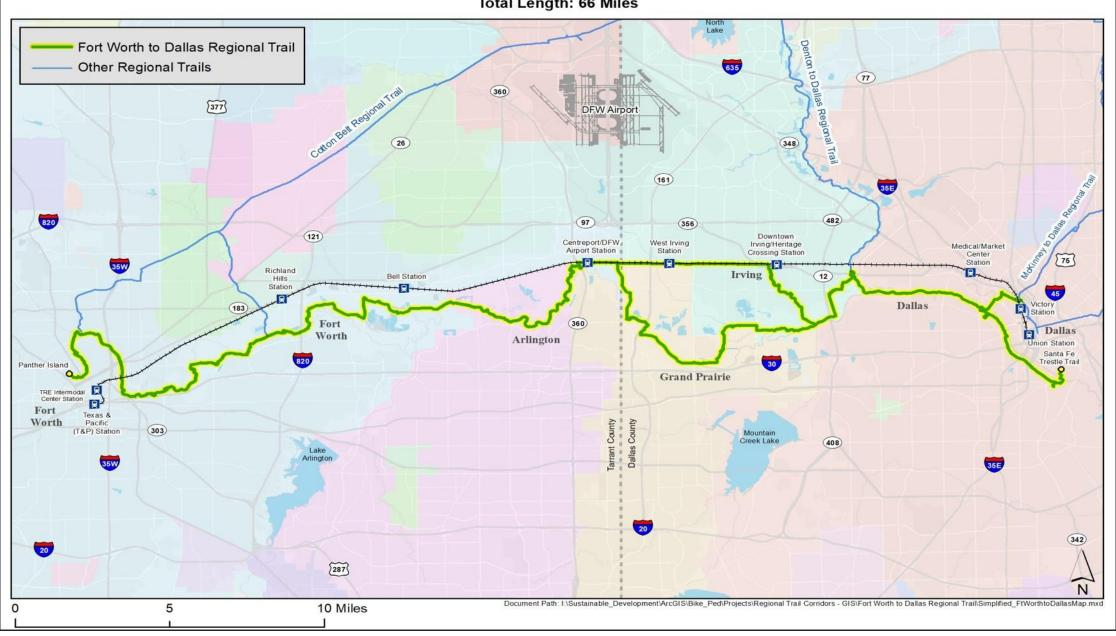
characteristics for the Regional Veloweb system will be determined through ongoing project development.



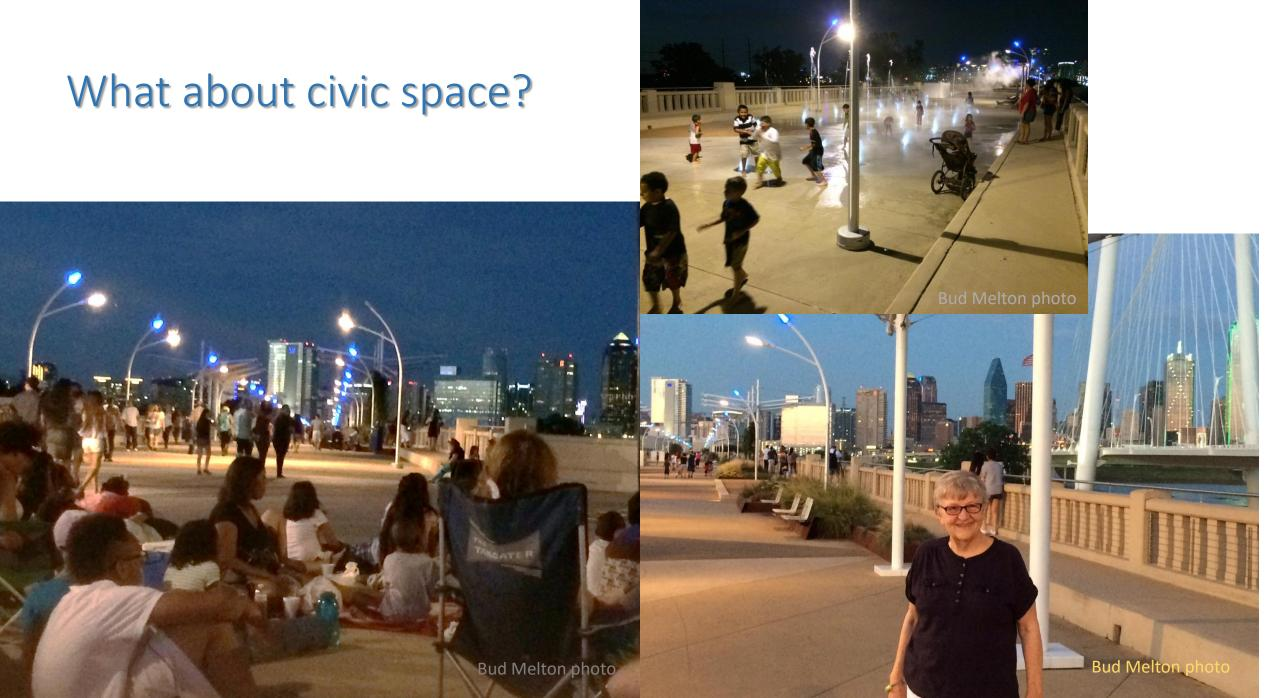
... Dallas! From Fort Worth to A FW-D Mobility Innovation! Fort Worth to Dallas Trail Connection: Pulling the Region Together Rall Stations Funded by 2014 TAP (North Central Texas)

Fort Worth to Dallas Regional Trail Corridor

Total Length: 66 Miles







...reflections on what's behind us, and what lies ahead?



QUESTIONS?

Sue Hounsel, AICP, HDFP, EDFP
District Manager
City of Dallas
Office of Economic
Development
sue.hounsel@dallascityhall.com

Bud Melton, Special Projects
Planning & Landscape
Architecture
bMelton@Halff.com

Bud Melton photo from 2007 Capital Metropolitan Transportation Authority Rail-With-Trail Feasibility Study