### Pickett wants to end Texas car emissions tests

Marty Schladen, USA Today Network Austin Bureau 4:22 p.m. MT March 7, 2017

AUSTIN — The chairman of the Texas House Committee on Environmental Regulation wants the federal government to allow Texas to stop emissions testing of cars and trucks in the 17 counties where it's required.

State Rep. Joe Pickett, D-El Paso, on Tuesday said he planned to write to U.S. Environmental Protection Agency Administrator Scott Pruitt arguing that because of advances in fuels and engine efficiency, the testing is yielding diminishing benefits in terms of air quality.

"The fact that today's automobiles are more fuel efficient, more reliable, and tailpipe emission standards are in some cases an order of magnitude more stringent than they were even a decade ago has prompted me to inquire about lessening the burden on the driving public in Texas given the reduced benefit of an emissions-testing program," a draft of the letter says.

To support his case, Pickett points to 2016 figures from the Texas Commission on Environmental Quality showing that less than 6 percent of the 1 million vehicles tested failed.

However, others are concerned that those numbers will deteriorate if the testing requirement is dropped.

"You have a population that knows it has to get their vehicles inspected," Michael Morris, transportation director for the North Central Texas Council of Governments, said during a committee hearing Tuesday.

Morris argued that if people don't maintain emission controls on their vehicles, it will make it more difficult for areas like his to attain federal clean-air standards.

In addition to the Dallas-Fort Worth region, El Paso and the Houston-Galveston region don't meet certain clean-air standards. The Austin-Round Rock area requires testing as part of a voluntary agreement with the federal government to comply with stricter standards in the future.

Texas has a federally approved "state-implementation plan" to come into compliance with federal clean-air standards. In his letter, Pickett is asking the EPA to allow modifications to the plan that would enable Texas to end emissions testing requirements for vehicles.

"I just don't think it's worth doing anymore," he said in an interview.

In the affected counties, Texas requires testing of vehicles whose model years are 2 to 24 years old.

Performance on the test gets poorer the older the vehicle is, according to TCEQ data. For example, 13.5 percent of 1992 vehicles tested in 2016 failed, while only 2 percent of 2014 vehicles did.

Pickett said performances will continue to get better because of the improving technology with which vehicles are built. He added that it's not worth the \$200 million a year Texans are paying to find an increasingly small portion of vehicles that don't pass.

"I understand that automobiles pollute," he said. "If 100 percent of them pass, it's still a fact that automobiles pollute."

However, there are hidden costs from not cleaning up as much air pollution as possible, said Tom "Smitty" Smith, director of the Texas office of Public Citizen.

He said that in Houston, research has correlated bad air quality to increased visits to the emergency room for respiratory ailments. For a child, an average such visit costs \$3,300, Smith said.

Marty Schladen can be reached at 512-479-6606; <u>mschladen@gannett.com</u>; @martyschladen on Twitter.

#### RESOLUTION NO. 10275

A RESOLUTION OF THE CITY COUNCIL OF GARLAND, TEXAS URGING THE 85<sup>TE</sup> TEXAS LEGISLATURE TO PROVIDE FUNDING FOR THE RECONSTRUCTION OF IH-635 EAST FROM US HIGHWAY 75 TO AND INCLUDING THE IH-30 INTERCHANGE; IMPLORING THE 85<sup>TH</sup> LEGISLATURE TO AUTHORIZE ALL NECESSARY MEANS TO EXPEDITE THAT PROJECT; AND PROVIDING AN EFFECTIVE DATE.

WHEREAS, the segment of IH-635 that passes through or alongside the city limits of Garland was built in the early 1970s and has remained in essentially the same configuration since those days despite an exponential increase in the amount of traffic using that road, which now handles approximately 199,952 vehicles per day;

WHEREAS, through the considerable efforts of state and local leaders, Texas Department of Transportation officials and others over the years, the Western portion of IH-635 between IH-35 and US-75 and the Southeastern portion of IH-635 between IH-30 and US-80, have now been improved and updated to meet the needs of the area, to the benefit of the Dallas region and the people and businesses within it;

WHEREAS, by equal measure and for the same reasons, the Eastern portion of IH-635 from US-75 to IH-30 needs to be improved in the same manner to increase the number of lanes, to increase the carrying capacity of the road, to improve pavement conditions, to provide continuous frontage roads (something that segment of IH-635 has never had in its nearly 50 years of existence), and to provide a new interchange with IH-30;

WHEREAS, improvements on adjacent portions of IH-635 East have created significant additional traffic volume, creating business-choking congestion that has the Dallas area ranked in studies as having the worst congestion in Texas and 16th in the world;

WHEREAS, transportation mobility is critical to the retention and growth of the economic base of North Texas and to maintaining Texas' position as the growth engine of the United States;

WHEREAS, the need for the reconstruction of IH-635 East is now urgent and further delay will risk permanent damage to the region;

WHEREAS, the Texas Department of Transportation has prepared a design for the reconstruction of IH-635 East that is now 90% complete and will shortly be ready to be bid for construction;

WHEREAS, it has been reported that there may be insufficient

Proposition 1 and Proposition 7 funds generated to complete the IH-635 East reconstruction, or that the Texas Legislature may reduce the amount of funds available to be used for projects such as the IH-635 East reconstruction, either of which could delay the project by several years and could delay the necessary reconstruction of the IH-635 to IH-30 interchange;

WHEREAS, no scheme of prioritization of available or predicted funding for the North Texas Region, even if politically possible, would be sufficient to ensure the reconstruction of IH-635 East without significant delays;

WHEREAS, other funding mechanisms for IH-635 East are available and may be viable and that do not shift unknown burdens onto Garland taxpayers or otherwise impose undue costs on the City which could further delay the project;

WHEREAS, the people of Texas have, by their votes on road funding propositions, indicated their desire to fund and prioritize such projects;

WHEREAS, because the people have spoken, it is incumbent on the elected officials within this State to make projects like IH-635 East an immediate reality by approving all necessary funding and funding tools, by providing such other approvals as may be necessary, and by removing whatever roadblocks to funding may currently exist; and

WHEREAS, the Council of the City of Garland, Texas, has previously adopted resolutions supporting the reconstruction of IH-635 from US-75 to IH-30 over the course of the last several sessions of the Texas Legislature;

NOW, THEREFORE, BE IT RESOLVED BY THE CITY COUNCIL OF THE CITY OF GARLAND, TEXAS:

#### Section 1

That the City Council urges the  $85^{\rm th}$  Texas Legislature to take prompt action to allow for the immediate funding and the immediate reconstruction of IH-635 from US-75 to IH-30 and that such action be completed during this current legislative session.

#### Section 2

That the City Council urges the 85th Texas Legislature to allow for the immediate funding of the IH-635 reconstruction by the most economically viable and expedient means, including the mechanisms

of Proposition 1 funds, Proposition 7 funds, Federal funding, other State funding; or a Comprehensive Development Agreement for the entire length of the IH-635 East reconstruction from US-75 to IH-30, inclusive of the IH-30 interchange.

#### Section 3

That this Resolution shall be and become effective immediately upon and after its adoption and approval.

PASSED AND APPROVED this the 7th day of March, 2017.

CITY OF GARLAND, TEXAS

Mayo

ATTEST:

City Secretar



# DALLAS DISTRICT PROBLESS

Monthly Report on Dallas District Projects and Topics

COLLIN CO. | DALLAS CO. | DENTON CO. | ELL'IS CO. | KAUFMAN CO. | NAVARRO CO. | ROCKWALL CO

# SPRING INTO SAFETY

**DALLAS** — Springtime in Texas means bluebonnets, barbeques, baseball and safety.



Each spring, TxDOT launches several safety campaigns, all with the intent to save lives. Several have already started with more on the horizon. Here's a look at a few upcoming campaigns.

#### Plan While You Can

Later this month, the Dallas District will continue the agency's push to spread awareness on the dangers of driving drunk, especially during spring break, when there is typically an uptick in alcohol-related crashes.

Each year during spring break, there are nearly 500 crashes in Texas involving young drivers (17-34 years of age) under the influence of alcohol. TxDOT is working to reduce those numbers through "Plan While You Can," a campaign that coincides with spring break and an increase in driving under the influence (DUI) patrols statewide.

The campaign is a multi-city tour featuring an interactive dodgeball game that used gaming technology to replicate the effects of alcohol on a person's reflexes. The campaign will make a stop at the Dallas St. Patrick's Day Parade on March 11.

#### **Share the Road**

The "Share the Road" campaign will visit Dallas and appeared at events around the state during the month of May. Thousands





Two recent TxDOT awareness and safety campaign posters.

TxDOT graphics

of visitors to these events will be asked to sign a pledge to share the road and look twice for motorcycles, and also earn the chance to win prizes, such as tickets to local events.

In Texas last year, crashes killed 494 motorcyclists. Over the past five years, nearly 2,500 motorcyclists have been killed in the Lone Star state.

### **Click It or Ticket**

TxDOT's "Click It or Ticket" campaign, a national education and enforcement program sponsored by the National

Highway Traffic Safety Administration, will visit Dallas in May. The 15th annual "Click It or Ticket" campaign is a push to remind Texans about the importance of wearing seatbelts.

Law enforcement officials statewide are participating in the "Click It or Ticket" campaign to increase safety belt use. All drivers and all passengers in the vehicle must be properly restrained or run the risk of a fine up to \$250.

Continued on back page

0712\_020617

SH: STATE HWY. FM: FARM TO MARKET CR: COUNTY RD. CS: CITY ST. SL: STATE LOOP SP: SPUR BUS: BUSINESS VA: VARIOUS LET PROJECTED COMPLETED

### **FEBRUARY 2017 LET PROJECTS**

CSJ NUMBER	HWY	LIMITS	TYPE OF WORK	EST. (M)	B1D (M)	(%)	EST, TOTAL COSTS (M)"	CONTRACTOR	
0197-05-056	US 175	US 175 at FM 1895 and SL 12 at Scyene Rd.	Improve traffic signals	\$0.40	\$0.29	-27.95	\$0.32	Durable Specialities, Inc.	1
0197-02-118	US 175	Lake June Road to I-20	Wb frontage road mill, con- crete full depth repair, over- lay & pavement markings	\$2.01	\$1.51	-24.89	\$1.71	Austin Bridge & Road, Inc.	2
2981-01-007	FM 2932	FM 741 to FM 148	Reconstruct existing pave- ment and add shoulders	\$5.46	\$4.01	-26.46	\$4.59	Oldcastle Materials Texas, Inc.	3
			FEBRUARY 2017 TOTAL	\$7.87	\$5.81	-26.13	\$6.62		
*Est. Total Proj. Cost	s includes estir	mated PE. ROW.	DISTRICT FY ACCUMULATIVE LETTINGS	\$160.15	\$147.19	-8.09		3	
E&C. Indirect Costs and Potential Change Order Costs at the time of bid.			LLAS DISTRICT FY LETTING VOLUME CAP		\$594.42				

### MARCH 2017 PROJECTED LETTING PROJECTS (SUBJECT TO CHANGE)

CSJ NUMBER	HWY	LIMITS	TYPE OF WORK	EST. (M)	
0047-06-159	US 75	Dallas County Line to Telephone Road	Full depth concrete repair	\$0.77	1
0047-06-160	US 75	I-635 to President George Bush Turnpike	Clean and paint concrete barrier and walls	\$0.73	2
0091-03-025	SH 289	FM 1461 to north of BUS 289C	Landscape treatment of medians	\$1.79	3
"Not mapped			тот	AL \$3.29	

### COMPLETED CONSTRUCTION PROJECTS (FROM FEBRUARY 1 - 28, 2017)

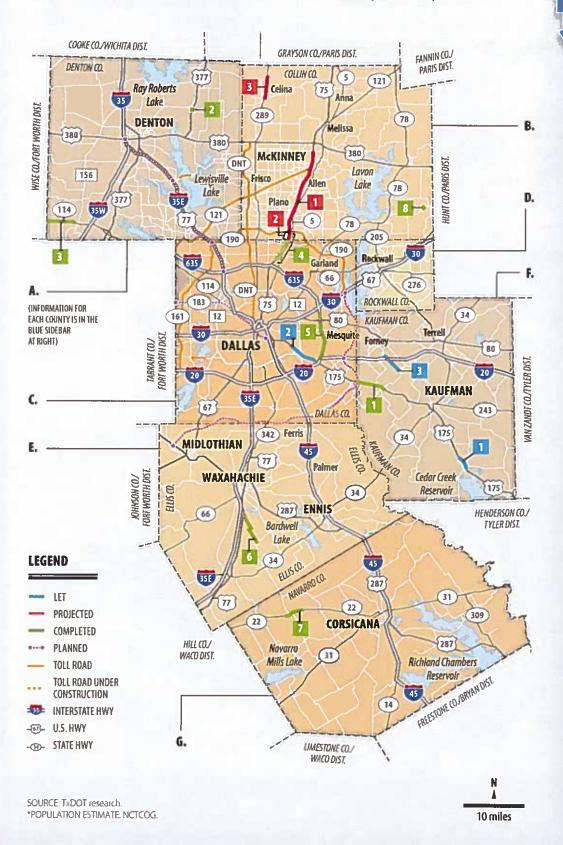
CSJ NUMBER	HWY	LIMITS	TYPE OF WORK	DATE COMPLETED	COST (M)	
0197-03-071	US 175 Dallas County Line to East of FM 148 Pavement Repair, Mill, Ove Marking		Pavement Repair, Mill, Overlay & Pavement Marking	2/22/2017	\$1.91	1
0081-06-037	US 377	At FM 428/Spring Hill Rd, in Aubrey 0.01 mi.	Traffic Signal Improvement	2/10/2017	\$0.95	2
0353-02-029	SH 114	Wise County Line to west of FM 156	Widen 2 Lane to 4 Lane Divided Rural	2/22/2017	\$28.61	3
0047-07-206	US 75	Frontage roads in Richardson from Midpark to President George Bush Turnpike (SH 190)	Intersection Improvement	2/9/2017	\$0.99	4
2374-02-136	IH 635	I-635 from I-20 to I-30/ I-20 from I-45 to I-635	Installation of Full ITS System	2/10/2017	\$6.59	5
1451-01-023	FM 55	0.14 mi south of Nash Howard Rd. to US 77	Provide Additional Paved Surface Width	2/6/2017	\$4.98	6
0121-04-026	SH 22	At Curve in Blooming Grove	High Friction Surface Treatment, Texture Shoulders and Centerline	2/10/2017	\$6.43	7
0619-01-023	FM 6	At Sabine Creek	Replace Bridges & Approach	2/24/2017	\$3.49	8
			•	TOTAL	\$53.95	

SOURCE: Texas Department of Transportation.

TxDOT graphics

### DALLAS DISTRICT PROJECTS MAP

Colored and numbered boxes correspond with the charts on page 2 and show projects that have let in February, are projected to let in March or have recently been completed.





### DALLAS DISTRICT TOTALS

VEHICLE REGISTRATION | 3,806,303
\*POPULATION ESTIMATE | 4,551,670
LANE MILES | 10,493.628

### A. | DENTON COUNTY

VEHICLE REGISTRATION: 603,332
\*POPULATION ESTIMATE: 758,370
LANE MILES: 1,488.733

### **B.** COLLIN COUNTY

VEHICLE REGISTRATION: 729,624
\*POPULATION ESTIMATE: 897,510
LANE MILES: 1,373.829

### C. DALLAS COUNTY

VEHICLE REGISTRATION: 2,064,783

\*POPULATION ESTIMATE: 2,478,740

LANE MILES: 3,366.158

### D. ROCKWALL COUNTY

VEHICLE REGISTRATION: 82,515
\*POPULATION ESTIMATE: 89,660
LANE MILES: 346.368

### E. ELLIS COUNTY

VEHICLE REGISTRATION: 165,813
\*POPULATION ESTIMATE: 164,960
LANE MILES: 1,523,910

### F. KAUFMAN COUNTY

VEHICLE REGISTRATION: 109,180
\*POPULATION ESTIMATE: 113,530
LANE MILES: 1,201.810

### G. NAVARRO COUNTY

VEHICLE REGISTRATION: 51,056
POPULATION ESTIMATE: 48,900
LANE MILES: 1,192.820

# TxDOT's 2017 Statewide Awareness and Safety Campaigns Begin

Continued from Cover Story

TxDOT began participating in the "Click It or Ticket" campaign in 2002. At that time, only 76.1 percent of Texans used their seat beits.

Today, Texas is one of 16 states that have achieved at least a 90 percent statewide seat



The latest "Click It or Ticket" logo.

belt use rate. The hallmark of the campaign is a special enforcement period, when state

troopers, police officers and sheriff's deputies give extra focus to ticketing drivers and passengers who aren't buckled up.

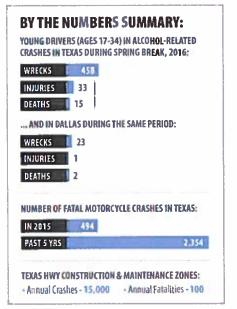
#### **Work Zone Awareness**

In April, the Dallas District will launch its Work Zone Awareness campaign during a joint press conference with the Fort Worth District and the Texas Department of Public Safety.

Each year in Texas, there are approximately 15,000 crashes and more than 100 people killed in highway construction and maintenance zones.

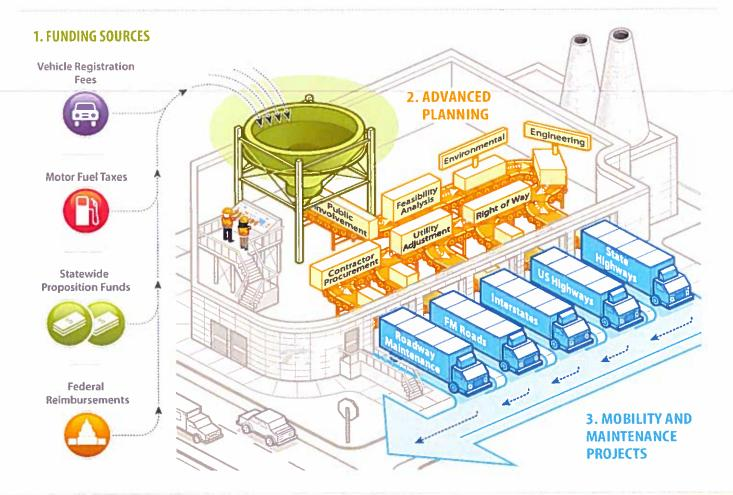
Motorists traveling through work zones make up the majority of fatalities, and in Texas, there can be as many as 2,500 active work zones at any given time.

For more on previous and upcoming campaigns, visit www.txdot.gov.



SOURCE TXDOT

TxDOT graphic







TEXAS DEPARTMENT OF TRANSPORTATION 4777 E. Highway 80 Mesquite, TX 75150-6643 FOR MORE INFORMATION: 214-320-4480 dalinfo@txdot.gov www.txdof.gov



#### REPORT A POTHOLE:

Visit www.txdot.gov/contact-us/formhtml?form= Report a Pothole or call 800 452.9292. Progress report can be downloaded at http://www.txdot.gov/ inside-txdot/district/dallas/progress.html



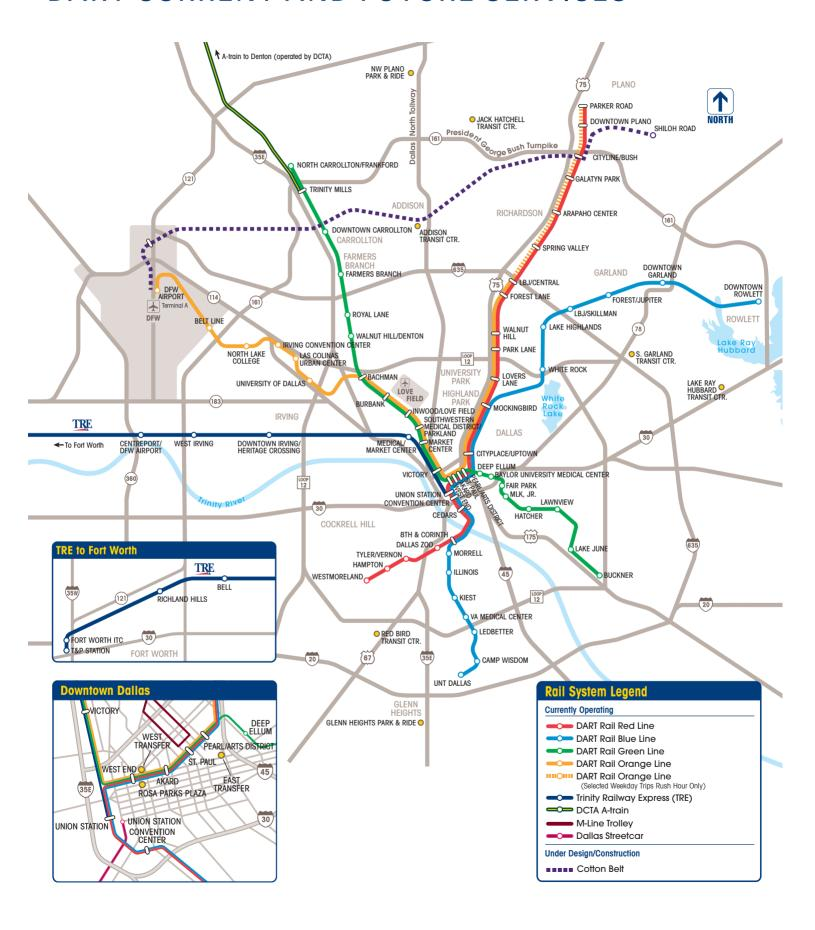
### DALLAS AREA RAPID TRANSIT

Progress Report FY 2016



BUILT TODAY. FOR TOMORROW.

### DART CURRENT AND FUTURE SERVICES



# **Contents**

Planning Efforts Focus on the Future	2
Cotton Belt Will Connect Cities, Airport	3
Second Rail Alignment is Needed Downtown	4
Platform Extensions Will Increase Capacity by 33%	5
Dallas Streetcar Rolls into Bishop Arts District	5
Partnerships Expand Transportation Options	6
Transit Drives Local Economic Boom	7
Rail Fuels Transit-Oriented Development	8
New Stations Make College More Accessible	10
Riders Influence Bus Route Changes	11
Technology Engages Customers, Improves Travel Experience	12
Light Rail Expands in Southern Dallas	14
Agencies Partner to Implement Positive Train Control	15
Where Public Transportation Goes, Community Grows	16



#### On the Cover

In October, DART opened a three-mile extension of the Blue Line from a renovated Ledbetter Station to UNT Dallas Station, expanding transportation options in southern Dallas and improving access to the growing university campus.

# **DART Board** of **Directors**

<b>Faye Moses Wilkins</b>
Plano, Farmers Branch
Chair

# **Richard Carrizales** *Dallas*

Vice Chair

# **Gary Slagel**Richardson, University Park, Addison, Highland Park Secretary

# Jerry Christian Dallas Assistant Secretary

Sue Bauman

Dallas

### Mark C. Enoch Garland, Rowlett, Glenn Heights

## **Pamela Dunlop Gates** *Dallas*

# **Tim Hayden**Carrollton, Irving

## Jonathan R. Kelly Garland

### **Patrick Kennedy** *Dallas*

# **Michele Wong Krause**Dallas

## **Amanda Moreno**Dallas

# Rick Stopfer *Irving*

# **William Velasco II**Dallas, Cockrell Hill

## Paul N. Wageman Plano

# Planning Efforts Focus on the Future

Financial and system plans outline growth and maintenance



(Above) With the late-2016 arrival of 46 new coaches, which will be used primarily on Express routes, DART has replaced its entire fleet of buses with vehicles fueled by compressed natural gas.

(Left) DART prioritizes repairs to the existing infrastructure, such as the replacement of worn-out light rail tracks in Downtown Dallas.

For more than 30 years, DART has combined vision and prudence to become one of the largest and fastest-growing public transit systems in the country. DART's Transit System Plan and 20-Year Financial Plan provide the framework by which the agency balances the scope of projects with available funding.

DART updates its financial plan every year. The current Fiscal Year 2017 20-Year Financial Plan identifies funding for several key priorities for the agency, including:

- Implementation of bus service changes based on the Comprehensive Operations Analysis
- Platform extensions on the Red and Blue lines
- Expediting development of regional rail service on the Cotton Belt rail corridor
- Construction of D2: Dallas Central Business District Second Light Rail Alignment

### Planning and prioritizing projects

The agency is updating its long-range transit system plan. Since DART's adoption of the 2030 Transit System Plan in 2006, the region has continued to experience rapid growth.

The 2040 Plan will focus on sustaining the DART System for current and future customers and provide a blueprint for projects and programs through 2040. Since regional growth trends and mobility needs extend beyond the DART Service Area, the 2040 Plan also will identify regional opportunities to expand transit and mobility choices.

### Maintaining a state of good repair

DART has practiced key elements of transit asset management since it began in 1983. Board financial standards mandate that DART balance the expenses of operations, asset replacement and capital expansion with available revenues in the 20-Year Financial Plan. The financial standards also call for an asset condition assessment every five years.

The 20-Year Financial Plan includes over \$2.6 billion devoted to State of Good Repair asset maintenance and replacement, which constitutes almost 49 percent of the total 20-year capital expenditures.

DART worked diligently with the Federal Transit Administration, other key transportation authorities and the American Public Transportation Association to craft national guidelines for transit asset management practices. FTA now has published its Transit Asset Management Final Rule, based substantially on the best practices DART has employed.

The agency is developing a formal transit asset management plan and replacing its maintenance and project management systems.

Learn more:

DART.org/financialinformation DART.org/2040

# **Cotton Belt Will Connect Cities, Airport**

### Rail service would bridge region

The shortest distance between two points now is authorized for development.

Rail riders traveling between Plano, Richardson, Addison, Carrollton, North Dallas and Dallas/Fort Worth International Airport will be able to bypass the trip through Downtown Dallas with completion of the Cotton Belt regional rail line, now scheduled to open in 2022.

DART owns 54 miles of right of way from north Fort Worth to downtown Wylie, which originally was owned by the St. Louis Southwestern Railway and commonly known as the Cotton Belt. The agency has long planned to develop regional rail service along the 26-mile eastern portion of the corridor, but because of the 2008-09 recession, the agency deferred the project to after 2030.

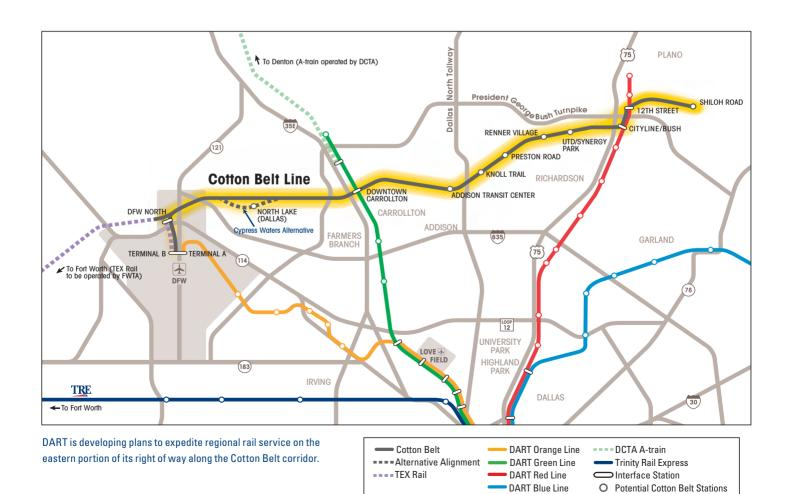
Cities and other stakeholders along the Cotton Belt asked DART to expedite the project. By identifying regional funding sources and reducing the scope, the agency has an opportunity to accelerate the schedule by more than 10 years. The plan is contingent upon federal funding and environmental clearance.

The east-west-oriented Cotton Belt will intersect stations along the Red, Green and Orange lines and provide long-awaited rail service to the town of Addison. Travelers on the Fort Worth Transportation Authority's TEX Rail commuter line will be able to connect to DART's Cotton Belt at DFW Airport.

"We are very excited about the Cotton Belt project," Addison Mayor Todd Meier said. "It will help take our economic development boom to the next level, connecting us even more completely to our region and bringing us the transit part of our transit-oriented development for Addison Circle."

DART is pursuing a loan from the Federal Railroad Administration's Railroad Rehabilitation & Improvement Financing (RRIF) program to finance the project. If the agency can obtain a RRIF loan, it would come at a substantially lower interest rate than conventional tax-exempt debt.

Learn more: **DART.org/cottonbelt** 



# Second Rail Alignment is Needed Downtown

D2 line will increase capacity, flexibility

In May 2013, a three-alarm fire broke out on the sixth floor of a 10-story building located along the downtown rail corridor across from West End Station. When the Dallas Fire Department ran hoses across the light rail tracks to better access the building, DART had to suspend downtown light rail operations.

The agency deployed bus shuttles while the fire was fought and cleaned up. For four hours, from late morning to just before afternoon rush, no trains could get in or out of downtown, affecting the entire light rail system.

All four DART Rail lines converge on a single set of tracks through the city's Central Business District. Although convenient and cost-effective, the design creates a bottleneck that impacts rail service – not just downtown, but throughout the 93-mile light rail network.

#### Adding a corridor

For the thousands of riders and employers who count on DART Rail to connect them to their destinations, traveling by train will become more reliable with the addition of the Dallas Central Business District Second Light Rail Alignment – or D2, as the new line is known.

D2 will enable DART to redistribute its four rail lines between two downtown rail corridors. If an incident or malfunction disrupts service along one alignment, some trains could be diverted to the other corridor to keep people moving.



The D2 project is a critical element of DART's efforts to add core capacity and expand access to light rail in the Downtown Dallas Central Business District.

#### **Building D2 as a subway**

The DART Board originally approved a plan to build D2 as primarily at-grade (street level or ground level) light rail. During the development phase, stakeholders told the agency that an underground transit solution makes the most sense for the Downtown Dallas community.

Now that D2 is being redesigned as a subway, the agency is refining the Locally Preferred Alternative (LPA) to reflect the most viable underground option. Building a subway changes the scope of the D2 project significantly: shifting the timeline, increasing the cost and adding complexity to both project development and engineering.

DART depends on federal funding to finance large capital planning projects like D2. To take advantage of current federal funding possibilities, the agency must solidify the new LPA route by June 2017 and submit a revised project plan to the Federal Transit Administration by September.

The agency is seeking funding for D2 from the Core Capacity category of FTA's Capital Investment Grant program. DART is advancing a program of interrelated projects that consists of D2, the platform extensions project and a central streetcar link in Downtown Dallas, which combined would add significant core capacity and enhance access to the DART System.

Learn more: **DART.org/D2** 

# Platform Extensions Will Increase Capacity by 33%

# Lengthening stations will allow longer trains on all lines

The Platform Extensions Project will extend and/or raise portions of the platforms at 28 Red Line and Blue Line stations to accommodate three-car trains, which will increase passenger capacity while maintaining train frequency.

DART built shorter platforms at the nonaerial stations on the Red and Blue lines located outside of downtown, which were all constructed before 2004. Since then, the agency has built new stations to the longer specification and lengthened the platforms downtown.

Constrained to two-car trains on Blue, Red and Orange line service, DART is limited to

moving 36 light rail vehicles per hour in each direction through downtown. With longer platforms, the agency could operate three-car trains on all rail lines, or 48 vehicles per hour – a 33 percent increase in capacity.

The Texas Department of Transportation has given the agency \$60 million for the project. Likewise, the Federal Transit Administration reallocated \$9.6 million in Capital Investment Grant funds from fiscal years 2014, 2015 and 2016 to DART for these extensions.

DART has requested \$49 million in Core Capacity Grant funding in the FY 2017 federal budget for this project. With congressional approval of this vital funding, DART can begin work in 2018 with completion by 2021.



Lengthening and/or modifying platforms at 28 original Red and Blue line stations will enable DART to operate longer trains on all lines during the busiest hours.

# Dallas Streetcar Rolls into Bishop Arts District



The recent extension of the Dallas Streetcar is attracting new development and making it easier to take transit between the Bishop Arts District and Downtown Dallas.

### Transit complements neighborhood's urban lifestyle

The Bishop Arts District is on a new track since DART and the city of Dallas opened the second phase of the Dallas Streetcar on Aug. 27.

Now the thriving shopping and nightlife district, which originally was built around trolley lines, has a streetcar stop for the first time since the 1950s. The entertainment destination – packed full of restaurants, galleries, taverns and boutiques – also is known for limited parking.

In April 2015, DART began service on the first phase of the city-owned Dallas Streetcar line, which was partly funded by \$26 million

in Federal Transit Administration TIGER grants. Dallas contracted with DART to design, build, operate and maintain the vehicles and system.

Pennsylvania-based Brookville Equipment Corp. manufactured the modern streetcars, which fit in with the pedestrian-friendly nature of the neighborhood.

DART currently is working with Dallas on the Central Streetcar Link, which will expand modern streetcar service from Union Station to the M-Line Trolley, linking places like the Kay Bailey Hutchison Convention Center and Omni Dallas Hotel with the Downtown Dallas Central Business District and Uptown.

Learn more:

**DART.org/dallasstreetcar** 

# **Partnerships Expand Transportation Options**

# Customers can pair private services with public transit

To solve transportation challenges creatively, DART has formed public-private partnerships with several companies to help people get where they want to go.

### Toyota grant subsidizes Collin County taxi service

When Texoma Area Paratransit Service stopped operating in Allen, Fairview and Wylie in late 2015, some senior citizens and people living with a disability were left to find other ways to get to medical appointments and run errands.

With money provided by the cities and an emergency 90-day grant from the North Central Texas Council of Governments (NCTCOG), DART began administering interim service on Feb. 29, 2016, via its paratransit contractor, MV Transportation, Inc. MV used dedicated DART-owned vans and dedicated drivers.

Learning of the earlier service shutdown, Toyota Motor North America, Inc. – which is relocating its headquarters to West Plano – announced a \$1 million grant to continue service after the initial period.

In October 2016, DART moved to a taxi-based service to reduce operating costs. The service, rebranded Collin County Rides (CCR), is available to eligible registrants in the three cities, who can travel to or from any location within Collin County and the Downtown Rowlett Station.

Beyond subsidizing service, the Toyota grant has made possible technological fine-tuning, future program growth, transportation innovation and transit planning for Collin County.



Eligible residents in Allen, Fairview and Wylie can use DART's Collin County Rides taxi service to reach medical appointments, run errands or access the DART System.

### Ride and car sharing make transit viable

Following a successful trial in 2015, DART continues to expand its relationships with ride-sharing services Uber and Lyft. In conjunction with DART, these services solve the first- and last-mile transportation to buses and trains.

"If we are going to persuade more people to ride public transportation, we must consider the entire trip and not just DART's part," DART President/Executive Director Gary Thomas said.

DART also has partnered with Zipcar to bring self-service, on-demand car sharing access to transit riders. Zipcar leases parking spaces at the Mockingbird and Inwood/ Love Field stations.

To make trip planning easier, customers can access the Uber, Lyft and Zipcar apps through DART's free GoPass mobile-ticketing app.



DART riders can connect to Zipcars located at the Mockingbird and Inwood/Love Field stations to drive to places not easily reached by transit.

Learn more: **DART.org/CCR** 

# **Transit Drives Local Economic Boom**

UNT study illustrates impact on cities, region



DART Rail has catalyzed growth at CityLine/ Bush Station. The massive CityLine development, anchored by State Farm's regional hub, sits adjacent to the station.

Transit-oriented development (TOD) is breathing energy into the cities served by DART. From Richardson to Irving and beyond, DART is fueling a new lifestyle with real dividends.

A recent study confirms it: More than \$7 billion in economic activity is being generated by projects completed or planned near DART Rail stations between 2014 and 2015, according to the Economics Research Group at the University of North Texas. A 2014 study from UNT identified \$5.3 billion in transit-oriented development near DART Rail stations between 1996 and 2013.

By contrast, the entire 93-mile light rail system was built at a cost of \$5.5 billion.

The regional economic benefit takes many forms. The new 2014-2015 activity could create more than 43,000 jobs – resulting in nearly \$3 billion in wages, salaries and benefits.

Further, the projects completed or under construction during the two-year study period already have generated \$69 million in state and local tax revenue. The study predicts potential spending for planned or proposed developments could produce another \$160 million in state and local tax revenue.

"Increased property values and the revenues generated from that are ways Dallas and the other DART cities are benefiting from our investment," Dallas Mayor Mike Rawlings said.

"DART has created new connections to attract developers to fertile areas for investment. We see that transformation in all parts of our city and are excited to see what's next."

In North Texas, TOD has meant new mixed-use developments, a revitalized Downtown Dallas and reborn suburban downtown districts. Corporate campuses also are strategically locating next to DART Rail.

"The investment and development activity around DART stations proves the wisdom of regional leaders in building a regional transit network," said Michael Carroll, Ph.D., director of the UNT Economics Research Group team.

Learn more: **DART.org/economicdevelopment** 

# Rail Fuels Transit-Oriented Development

# North Texas cities see benefits of DART investment

More than 7,000 jobs and over \$1 billion in investment: this is the potential impact of just one transit-oriented development project in Irving.

Hidden Ridge is being developed, in part, by Verizon, a Fortune 500 company employing about 2,000 people at its existing campus. The Irving City Council approved rezoning an adjacent 110-acre property in April 2016.

That decision is paving the way for an expansive mixed-used development that the city expects will add more than 3 million square feet of office space, 1,200 residential units, a high-rise hotel and 85,000 square feet of retail and restaurant space.

Pioneer Natural Resources plans to develop a 750,000-square-foot headquarters on 35 acres in the development. The company expects to break ground this spring, eventually relocating 1,090 staff members and hiring an additional 320 people.

A signature piece of the Hidden Ridge project will be a new DART station, Carpenter Ranch.

The Hidden Ridge project is expected to be fully built by 2025. Irving City Councilman and former DART Board Chairman John Danish said rail continues to deliver high energy and tremendous interest in his city.

"Irving was founded in 1903 as a railroad station, and still today, rail continues to drive much of Irving's growth," Danish said. "Everywhere you look in Irving, and particularly in Las Colinas along the DART corridor, you see cranes and construction."





(Above) Plans for Verizon's Hidden Ridge development include more than 3 million square feet of office space, 85,000 square feet of retail, a full-service hotel, residential apartments and homes.

(Left) During Orange Line construction, DART built infrastructure for the future Carpenter Ranch Station that will service the Hidden Ridge area.

### State Farm anchors CityLine project

In Richardson, the \$1.5 billion CityLine project continues to grow. This dynamic mixed-use development features restaurants, entertainment and retail space. It also is home to the State Farm complex, which occupies about 2 million square feet of leased space and employs some 8,000 people.

"State Farm chose this area for its regional hub because of the benefits it provides to the company, our current and future employees and our customers," spokesman Chris Pilcic said. "We know many new hires appreciate having multiple transportation options. We have a number of employees utilizing DART to get to work and we suspect more will use transit options in the future."

Nearly 30,000 people live or work in the CityLine development.

### Revitalization reshapes Downtown Garland

Garland continues to attract more people and businesses to its downtown area and to improve the quality of life for residents.

The city is working on the next phase of mixed-use development through a partnership with Oaks Properties, taking advantage of the proximity to Downtown Garland Station. The City Center project will add 153 apartment units next to City Hall to the 188 existing units built in 2009 at Oaks 5th Street Crossing.

"The arrival of the DART Blue Line in Downtown Garland in 2002 helped spark new life into our city's core with transitoriented development, increased visibility of our arts venues and historic assets, and new eateries and nightspots in downtown," Garland Mayor Pro Tem Scott LeMay said.



The city-owned Patty Granville Arts Center and Oaks Properties' 5th Street Crossing apartments launched the development taking place near Downtown Garland Station.



The Village of Rowlett is a mixed-use development under construction one block from Downtown Rowlett Station and will include housing, retail and the municipal library.


### Village of Rowlett will add housing, retail downtown

Progress continues on the \$30 million Village of Rowlett project that will introduce a mix of residential, retail and commercial development.

"Rowlett is successfully creating the sustainable, energized and walkable downtown our community has long envisioned," Rowlett Mayor Todd Gottel said. "Downtown Rowlett Station is very much a part of this vision and is a key element in attracting quality development."

# **New Stations Make College More Accessible**

Transit helps reduce commuting costs



(Above) UT Dallas and DART recently renewed their Comet Cruiser shuttle agreement, with routes that connect the campus to CityLine/Bush Station and the community.

(Left) Eligible DCCCD students can receive a free local DART GoPass, which will reduce the transportation barrier for many people wanting to advance their education.

DART has a bus stop or rail station within walking distance of more than 30 trade schools, colleges and universities, making it possible to progress from community college to a doctoral degree without owning a car.

#### **DCCCD offers free GoPass**

Student success is a priority for the Dallas County Community College District. The DCCCD Board of Trustees approved \$1.2 million to provide free local DART passes for eligible students at all DCCCD colleges, beginning with the Spring 2017 semester.

"Transportation is a big barrier for many of our students, and our partnership with DART to provide a Student GoPass to those who are eligible is one way to remove that obstacle," said Dr. Joe May, DCCCD chancellor. "We know that removing barriers gives students a chance to go to college, earn a credential and start a career."

Several other colleges participate in DART's Higher Education Pass Program, including Southern Methodist University, The University of Texas at Dallas, UNT Dallas College of Law and The University of Texas Southwestern Medical Center.

### UNT Dallas incorporates DART Rail into campus

In October 2016, DART opened UNT Dallas Station on the Blue Line, giving students an easier way to reach campus by transit. During the design phase, the agency conferred with officials at the University of North Texas at Dallas to ensure that the new station complemented the growing campus's master plan.

In July, UNT Dallas broke ground on its first residence hall, which is scheduled to open this fall. Students who live on campus will be able to use DART to run errands, reach jobs or explore the area without a car.

### UT Dallas shuttle connects campus to community

At The University of Texas at Dallas, located in Richardson, the Comet Cruiser Route 883 connects the campus to the rest of the DART System via CityLine/Bush Station,

as well as to nearby apartments and shopping destinations. Public transit is a lifeline for many students who don't have vehicles. And for faculty, staff and students looking to reduce commuting costs, the shuttles create a viable travel alternative.

"As we examined the infrastructure of our rapidly growing university, we decided to take a multimodal approach to transportation and parking," said Dr. Calvin D. Jamison, UT Dallas vice president for administration. "I think we've created a positive, comprehensive model of how to use public transit to move individuals on and off an urban college campus."

DART also has shuttle partnerships with SMU and UT Southwestern.

Learn more: DART.org/collegepass DART.org/students

# Riders Influence Bus Route Changes

Review process evaluates



Garland resident Bradley Smith decided several years ago not to own a car, but that doesn't keep him from getting to the job he loves in Las Colinas.

"I prefer not to own a vehicle, so I live where I know DART service is available," Smith said.

Smith takes Bus Route 283 from Garland to Downtown Dallas. From there, he catches the Orange Line to Irving Convention Center Station. He walks or bikes the remaining few blocks to his job.

According to Rob Smith, DART's assistant vice president for service planning and development, the agency considers riders like Bradley when evaluating the overall effectiveness of its bus system. Geography, demographics and regulatory considerations factor in as well.

"We make it a priority to ensure that service changes do not disproportionately affect lower-income and minority communities," Rob Smith said.

DART has begun implementing service changes based on the Comprehensive Operations Analysis of the bus network to ensure that bus routes go where customers need them most.

DART has just completed a two-year evaluation of all bus services. The purpose of the Comprehensive Operations Analysis was to:

- determine effectiveness of all bus routes
- improve route ridership and productivity
- increase route and system efficiency

"Service planning is an art, not a science. It's important that our routes reflect the needs of all of our riders," Smith said.

Some changes recommended by the COA were implemented in 2016. For example, Bus Route 385, which previously circulated between the Lake Ray Hubbard Transit Center and a major retailer located at I-30 and Chaha Road, now connects with the Downtown Rowlett Station, Baylor Scott & White Medical Center-Lake Pointe in Rowlett, which previously had only on-call service, now is served by Bus Route 887.

Other changes resulting from the COA will be phased in throughout 2017 and beyond.

# **Technology Engages Customers, Improves Travel Experience**

### **DART** innovates for next-level service

Solar-powered bus shelters, touchscreen kiosk trip-planning and mobile ride-sharing integration are some of the technological advances that will help riders reach their destinations safely and efficiently.

### GoPass app to expand car-sharing integration

Plan a trip. Purchase a transit pass. Summon a driver for the last leg of a journey – all without leaving the GoPass app. That soon will be possible, thanks to a \$1.2 million grant to DART from the Federal Transit Administration.

DART will use this grant to more fully integrate ride-sharing services into its GoPass ticketing app. The free app, which was introduced in September 2013, has been downloaded more than 500,000 times.

"This grant will allow us to provide more seamless integration with companies like Uber, Lyft and Zipcar, making our app that much more powerful," DART Chief Financial Officer David Leininger said.

The grant is from FTA's Mobility on Demand Sandbox Demonstration Program. This program is part of a larger research effort to support transit agencies and communities as they integrate new mobility tools like smartphone apps, bike and car sharing, and demand-responsive bus and van services.



DART is developing the next generation of its GoPass mobile ticketing app, which not only will connect customers to ride-sharing services, but allow them to pay for those trips, too.

### Electric buses make for cleaner air

Soon, North Texans will see a different kind of bus on the streets of Dallas, DART is awaiting delivery of seven all-electric Proterra EV buses. The agency received a \$7.6 million grant from FTA's Low or No Emission Vehicle Deployment Program to purchase the vehicles and the infrastructure to charge and maintain them.

The electric buses are slated to be used on D-Link, a route that connects arts, dining, cultural and entertainment destinations in Downtown Dallas and surrounding districts.

The Proterra EV buses, which should arrive in 2017, will join the electric light rail trains as zero-emission vehicles in DART's transit fleet. The electric battery technology is similar to that used on the Dallas Streetcar.





DART is working with its vendor to test an advanced version of its solar-powered bus shelter that features digital signs with bus arrival times, lighted windscreen signs and security cameras.

### Bus shelters enhance customer communications

DART is testing an innovative shelter design with added communications for bus customers. The agency has deployed three so far as a pilot program: one in southern Dallas, one in northern Dallas and a third in Irving.

"We targeted high-traffic areas to test the enhanced bus shelters," said Jennifer Jones, DART planning and development project manager II. "We've gotten a lot of positive feedback from our customers and will continue to evaluate other areas that may be a good fit."

These shelters maximize the use of solar power. Electronic signage lets customers know the estimated arrival time of their bus without having to use their smartphone or call customer service. Security cameras add a safety feature. The shelters even have back-lit signs, which offer the potential for advertising revenue.



In the Bishop Arts District, a solar-powered light tops the bus stop pole to brighten the area and draw the bus operator's attention to waiting customers.



A touch-screen kiosk at Dallas Love Field airport helps travelers plan trips using DART services.

### Touchscreen map connects travelers to transit

Passengers can figure out the best way to their destination with a new interactive kiosk near baggage claim at Dallas Love Field airport. DART worked with CHK America to develop the kiosk.

"This intuitive touchscreen technology makes it easier for our customers to explore their transit options and choose the mode or modes of transportation that best suits their needs," said Nevin Grinnell, DART vice president and chief marketing officer.

### Solar power illuminates bus stops

DART has more than 60 solar-powered LED-lit bus stops located in areas with limited ambient light, good ridership and safety concerns. The agency hopes to install more solar lights at stops to better draw the bus operators' attention.

In the Bishop Arts District, DART installed a more advanced version. Called the Bright-Up PV-Stop, the solar-powered light is located at a bus stop in a well-shaded spot along Route 723 Bishop Arts Service. The Bright-Up unit improves security with dusk-to-dawn lighting as well as a flashing beacon for stop recognition.

# **Light Rail Expands in Southern Dallas**

# Blue Line extension brings new opportunities

As single-family neighborhoods and vacant land entice redevelopment, southern Dallas is emerging as an opportune destination for transit-focused economic growth.

DART paved the way to new destinations and opportunities on Oct. 24 with a three-mile extension of the Blue Line farther into South Oak Cliff. Two new stations at Camp Wisdom and UNT Dallas, as well as an updated Ledbetter Station, make the community more accessible.

"This extension goes to a part of our community that is in need of more transportation choices," DART President/ Executive Director Gary Thomas said. "Residents along this section of the line gain improved access to the region."

### **Connecting higher education**

The Blue Line extension brings light rail to a sector of Dallas known as the Education Corridor, enabling more people to discover the academic programs offered at the University of North Texas at Dallas, Paul Quinn College and Cedar Valley College.

"Mobility matters to college students," UNT System Chancellor Lee Jackson said. "Rail lines don't move after they open, and students can make their plans to commute to campus, save money and study while riding, knowing that the service will be there no matter how long their student days last."

### **Helping Dallas grow south**

Time and again, DART proves that public transit is more than moving people. DART transforms communities.

The Blue Line extension empowers residents of southern Dallas and nearby cities to explore the employment, housing, health care and entertainment destinations accessible by DART.

"When you build a rail system, as we have done here in Dallas, neighborhoods stabilize," U.S. Rep. Eddie Bernice Johnson said at a ribbon-breaking ceremony. "When people have a way to get to work and back home at a reasonable cost, they can be stable. And the advantage of that is crime goes down, families are more stabilized, and children don't have to move from school to school."

City and community leaders are optimistic that the combination of available land and improved transportation options will make the area attractive to investors.

"Southern Dallas is our city's greatest opportunity for growth," Mayor Mike Rawlings said. "That's not just because of the inventory of land available for development, but also the quality of the people who live, work and learn there. This DART extension is a critical piece of the city's vision."

Learn more: **DART.org/SOC3** 



The new UNT Dallas (left) and Camp Wisdom (above) stations give residents of southern Dallas improved access to the DART System and establish anchors for future development.

# Agencies Partner to Implement Positive Train Control

DART and FWTA divide efforts for the Trinity Railway Express



Since the commuter rail line shares track with other railroads, DART and FWTA must install a positive train control system on the Trinity Railway Express corridor that is capable of preventing collisions and derailments.

Congress passed the Rail Safety Improvement Act of 2008, as amended, which requires Class 1 and commuter railroads to implement positive train control (PTC) systems by the federally mandated deadline of Dec. 31, 2018.

DART and the Fort Worth Transportation Authority (FWTA) jointly own the Trinity Railway Express. The TRE shares a 34-mile corridor with Amtrak and freight railroads, including BNSF, DGNO, FW&W and Union Pacific. The two transit agencies have selected the I-ETMS PTC technology that is designed to be interoperable with all of the TRE's tenant railroads.

PTC technology is capable of automatically controlling train speeds and movements.

PTC system design requirements include prevention of:

- train-to-train collisions
- overspeed derailments
- incursions into established work zone limits
- movement of a train through a main line switch in the wrong position

DART is obtaining the required radio spectrum, purchasing the radios and installing the fiber-optic line along the TRE route between Union Station in Dallas and the T&P Station in Fort Worth. FWTA is responsible for the design and installation of the dispatch and back-office systems, equipment installations on the trains and wayside units, systems integration and TEX Rail-specific items.



# Where Public Transportation Goes, Community Grows

Here's what service-area city officials say about DART's impact on their communities.



"We are very excited about the Cotton Belt project. It will help take our economic development boom to the next level, connecting us even more completely to our region and bringing us the transit part of our transit-oriented development for Addison Circle."

**Addison Mayor Todd Meier** 



"DART's Green Line to Downtown Carrollton provides fundamental support for our developmental initiatives. The light rail becomes especially useful during large-scale events, such as our Festival at the Switchyard, and helps to meet the goal of merging Carrollton's past and present."

Carrollton Mayor Matthew Marchant



DART service in our community connects our residents to jobs, education, medical services and entertainment throughout the region – affordably, conveniently and reliably. It's more than infrastructure; our investment in DART is a long-term investment in our city's vitality.

Cockrell Hill Mayor Luis D. Carrera



"Increased property values and the revenues generated from that are ways Dallas and the other DART cities are benefiting from our investment. DART has created new connections to attract developers to fertile areas for investment. We see that transformation in all parts of our city and are excited to see what's next."

**Dallas Mayor Mike Rawlings** 



"The sky is the limit when it comes to projects in and around Farmers Branch Station on the Green Line. Mustang Station, a multifamily housing development, has completed the first phase and is ready to start on the second. Nearby, 29 patio homes have been built and sold in the station area. We've opened a the new Farmers Branch Market directly adjacent to the platform. The DART station is a powerful center of activity that will be a huge boost for Farmers Branch."

Farmers Branch Mayor Bob Phelps



"The arrival of DART's Blue Line in Downtown Garland in 2002 helped spark new life into our city's core with transit-oriented development, increased visibility of our arts venues and historic assets, and new eateries and nightspots in downtown. Our Forest/Jupiter Station also is serving as a catalyst for future development opportunities. Garland's roots first developed because of the railroad. It's only fitting that our growth toward the future should be inspired by rail traffic, too!"

Garland Mayor Pro Tem Scott LeMay



Since DART's inception in 1983, the city of Glenn Heights has enjoyed a strong partnership with DART. As the only city south of Dallas offering DART services, we are proud to meet the transportation needs of our citizens. The recently introduced Blue Line extension is a solid attraction for the city moving forward and we are optimistic that we will see improved levels of customer service.

### Glenn Heights Mayor Leon P. Tate



"Proactively meeting today's divergent needs of its member cities while giving visionary care toward expanding its transportation system are integral components of DART's success into the future."

Highland Park Mayor Joel T. Williams III



"Everywhere you look in Irving, and particularly in Las Colinas along the DART corridor, you see cranes and construction. Transit-oriented development, when complete, will deliver 23 projects that include 15,000 residential units and nearly 11 million square feet of retail and office space. Additionally, we have much more construction planned along the DART and TRE lines in Irving. So, more than a century after the city's founding as a rail station, rail continues to deliver high energy and tremendous interest."

### Irving City Councilman John Danish



"DART drives the pulse of Downtown Plano and has ignited a true renaissance. As a result, downtown has emerged as a vibrant destination for shopping, dining and cultural art experiences. The energy is palpable every time the train approaches Downtown Plano Station and you hear the bells and see the lights at the crossing."

### Plano Mayor Harry LaRosiliere



"In July 2002, Richardson became the first city outside of Dallas to welcome DART Light Rail and today our community benefits from four stations. Since then, access to DART has had a tremendous and positive impact on our community, spurring transit-oriented developments such as the \$1.5 billion CityLine project. Through such developments, light rail clearly has helped bring quality jobs, attracted new dining, shopping and entertainment venues, contributed significantly to the city's tax base and fostered dynamic, walkable neighborhoods that enhance Richardson's overall quality of life."

### Richardson Mayor Paul Voelker



"Rowlett is successfully creating the sustainable, energized and walkable downtown our community has long envisioned. Downtown Rowlett Station is very much a part of this vision and is a key element in attracting quality development. For example, Bankhead Brewing Co. opened a new restaurant with an amazing outdoor patio next to Rowlett's downtown water tower. The \$34 million mixed-use Village of Rowlett project, which also will house the Rowlett Library when completed in 2017, can be directly attributed to the availability of DART Light Rail!"

### **Rowlett Mayor Todd Gottel**



"With a constant focus on improving mobility throughout North Texas, DART and its member-city partners are integral components of the region's overall efforts to sustain area infrastructure, spur economic growth and cultivate more livable communities."

University Park Mayor Olin Lane Jr.



Dallas Area Rapid Transit P.O. BOX 660163 Dallas, TX 75266-0163



#### **Nevin Grinnell**

Vice President Chief Marketing Officer

### **Morgan Lyons**

Assistant Vice President External Relations

#### Linda Webb-Mañon

Senior Manager **External Communications** 

#### Lyle Miller

Senior Manager Creative Services

### **Denise Johnson**

Manager Customer Information and Production

#### Writers

Krystal-Rose Agu Donn Coburn Karen Ptacek Linda Webb-Mañon

### **Christine Wilson**

Senior Graphic Designer

### **Photographers**

Lupe Hernandez Reginald Loftin

#### **Connect with DART**

Customer Information (routes & schedules) 214.979.1111

**DART Administrative Offices** 214.749.3278

### To subscribe or update your subscription, contact us:

Online: www.DART.org/publications

**Phone:** 214.749.3249

Marketing Department Mail:

Dallas Area Rapid Transit

P.O. Box 660163 Dallas, TX 75266-7203