
# What's new with the USGS National Geospatial Program







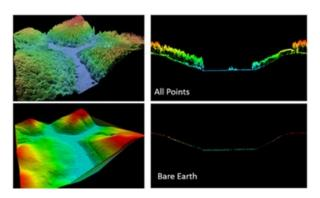
Claire DeVaughan NCTCOG Regional GIS Meeting December 10, 2019



### 3D Elevation Program (3DEP)

- Goal to complete acquisition of nationwide lidar (IfSAR in AK) by 2023 to provide the first-ever national baseline of consistent high-resolution elevation data both bare earth and 3D point clouds collected in a timeframe of less than a decade
- Address the mission-critical requirements of 34 Federal agencies, 50 states, and other organizations documented in the National Enhanced Elevation Assessment
- ROI 5:1, conservative benefits of \$690 million/year with potential to generate \$13 billion/year
- Leverage the capability and capacity of private industry mapping firms
- Achieve a 25% cost efficiency gain by collecting data in larger projects
- Completely refresh national elevation data holdings with new products and services







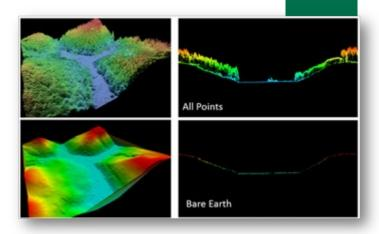


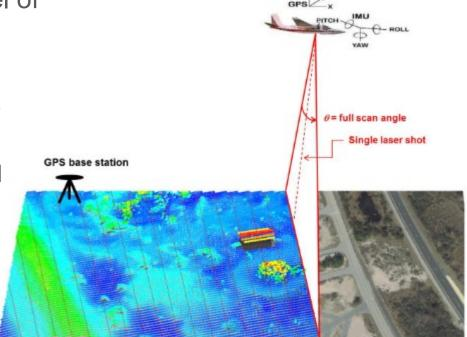


#### What is Lidar?

#### Light Detection and Ranging (lidar)

- Collected by high-altitude aircraft
- Onboard sensor records reflections of a pulsed laser beam as billions of individual points (a "point cloud")
- Point cloud represents 3D model of the earth
- Lidar products include:
  - Lidar point cloud (earth surface and objects on it)
  - Digital Elevation Model or DEM (bare earth surface)










#### **Lidar Products**


**Lidar Point Clouds** 






#### **Lidar Products**

Digital Elevation Models (DEMs)











#### **Lidar Benefits**

Supports a broad range of applications and decisions that depend on elevation data

- Flood risk management
- Infrastructure and construction management
- Natural resources conservation
- Agriculture and precision farming
- Water supply and quality
- Wildfire management, planning and response
- Geologic mapping
- Forest, river and stream management
- Aviation safety
- Archaeological studies





#### **USGS Leads 3DEP**

- USGS manages 3DEP on behalf of a broad partner community that includes Federal, state, local and tribal governments, private sector, and non-profit groups
  - Over 200 partners have contributed funding since 2015
  - From 2015-2018, USGS funded 33% of costs for data acquisition, processing, and management, while partners funded 67% of data acquisition
- USGS manages the overall program and data lifecycle
  - Leads governance and partnerships
  - Manages projects
  - Conducts quality checks
  - Produces standard data products
  - Delivers copy of data to funding partners
  - Publishes data in The National Map
  - Designs future generations of 3DEP based on user needs

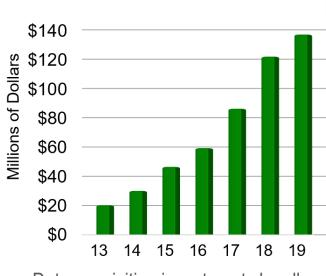




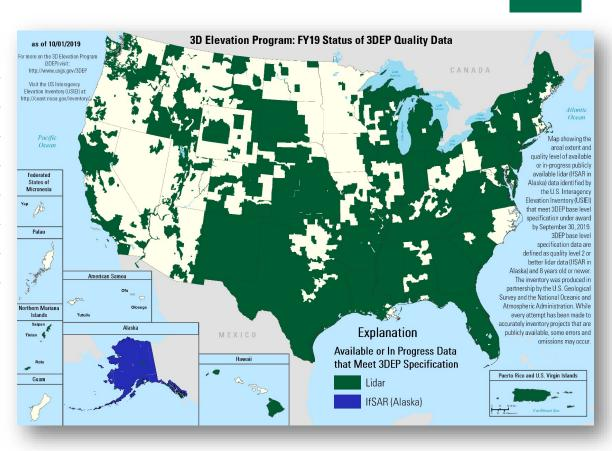
#### 3DEP Status – End of Fiscal Year 2019

Data are available or in progress for 67% of the Nation

\*includes lidar and AK IfSAR



Data acquisition investments by all partners, by fiscal year

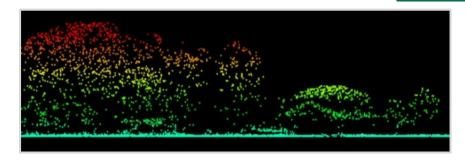








#### **3DEP Products**


- Lidar point cloud
- 1-meter DEM
- 10-meter seamless national DEM
- 30-meter seamless national DEM



Lidar Point Cloud



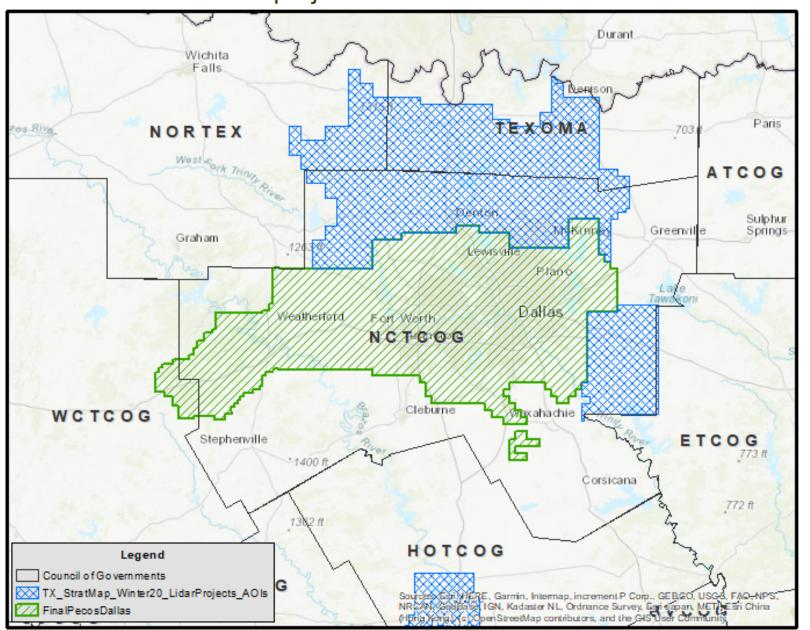




30-meter DEM 10-meter DEM 1-meter DEM

### \_\_ 3DEP

#### NCTCOG area lidar projects – FY19 & 20





### Accessing and Using 3DEP Products

#### https://nationalmap.gov/3dep/

HOME

WHAT IS 3DEP?

GOVERNANCE

COLLABORATION AND PARTNERSHIPS

PROGRAM BENEFITS AND USES

STANDARDS AND SPECIFICATIONS

#### DATA & TOOLS

3DEP Product News

3DEP National Indexing Scheme




Access to 3DEP Products and Services



All 3DEP products are available, free of charge and without use restrictions. To download 3DEP products, please visit The National Map Viewer at the link below

Download Data Link



The National Map includes several data download and visualization services, as well as "how to" videos, a Metadata Lineage Reporter map application designed to help users find lidar source data for all 3DEP lidar-derived products, and other tools.

Learn More

About 3DEP Products and Services

National Map- Service Endpoints

National Map Products and Services Training Videos

3DEP Demonstration Elevation Viewer

USIEF (U.S. Interagency Elevation Inventory)

NOAA Digital Coast Data

Seasketch (U.S. Federal Mapping Coordination Site)

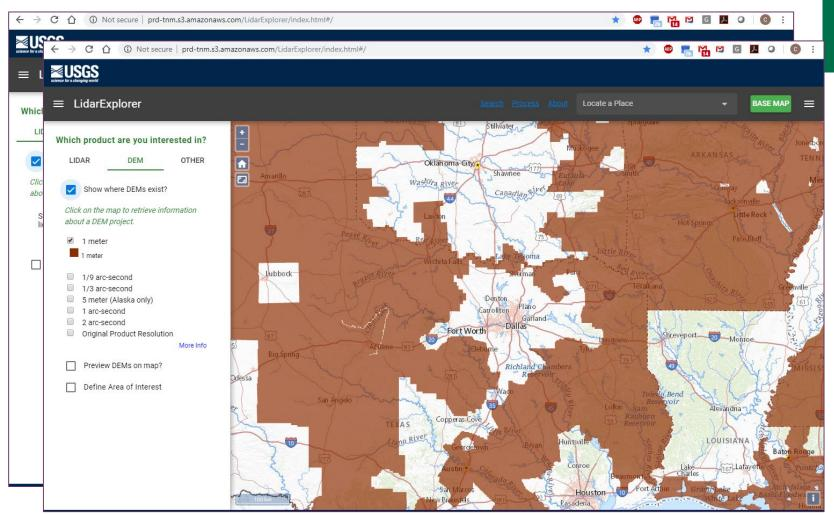






### + USGS LidarExplorer

https://prd-tnm.s3.amazonaws.com/LidarExplorer/index.html







# + 3DEP Point Cloud as Amazon Public Dataset

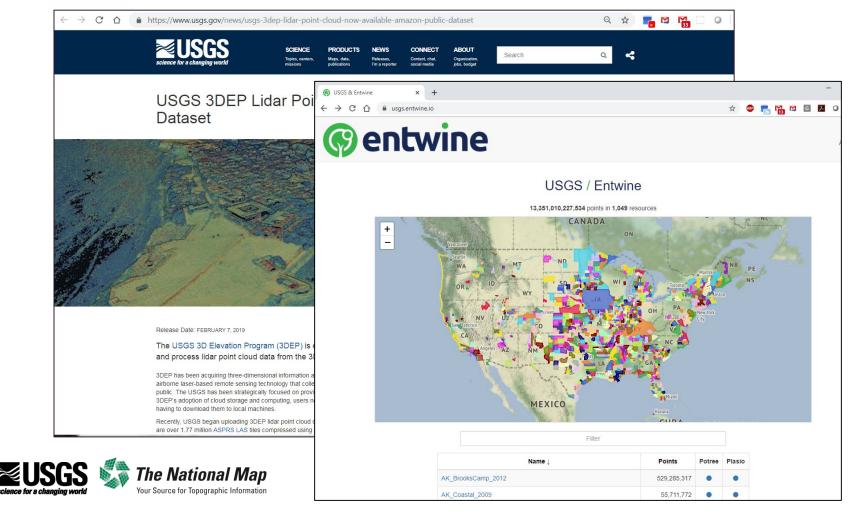
#### "Point cloud via the cloud"


- Users now have the option to work with massive lidar point cloud datasets without having to download them to local machines
- ■The data are now part of the Open Data registry provided by AWS, similar to the Landsat archive (in a 2-year period initially)
- ■Hobu, Inc. and USACE collaborated with the Amazon Web Services (AWS) Public Datasets team to organize these data as Entwine Point Tile (EPT) resources:
  - EPT enables 3D Visualization as well as optimized processing direct from the cloud
- Registry info: <a href="https://registry.opendata.aws/usgs-lidar/">https://registry.opendata.aws/usgs-lidar/</a>
- ■USGS is now uploading 3DEP lidar point cloud data into an Amazon s3://usgs-lidar "Requester Pays" bucket



# + 3DEP Point Cloud as Amazon Public Dataset

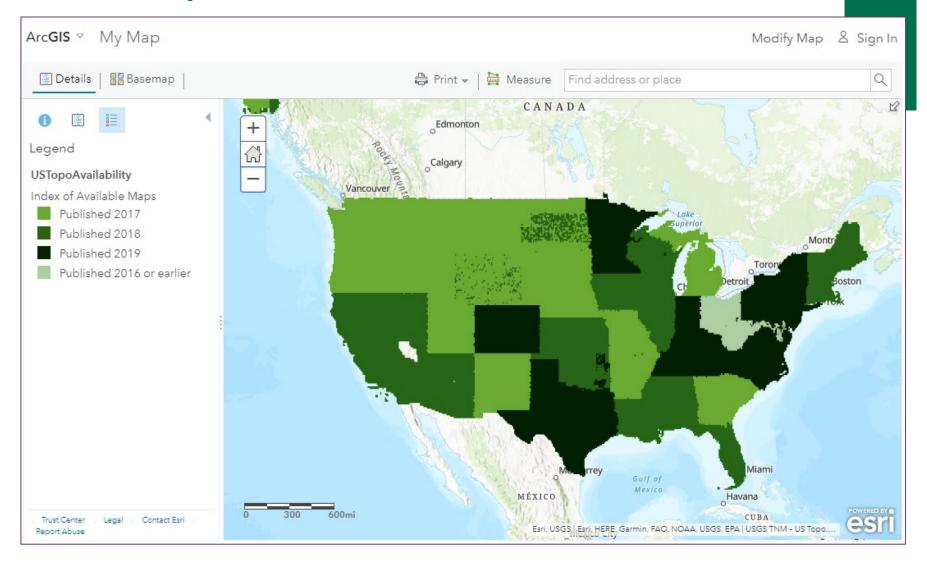
Visualization of USGS 3DEP Lidar Point Clouds as EPT with Potree and Plasio: <a href="https://usgs.entwine.io/">https://usgs.entwine.io/</a>







#### + US Topo Status - 12/3/19







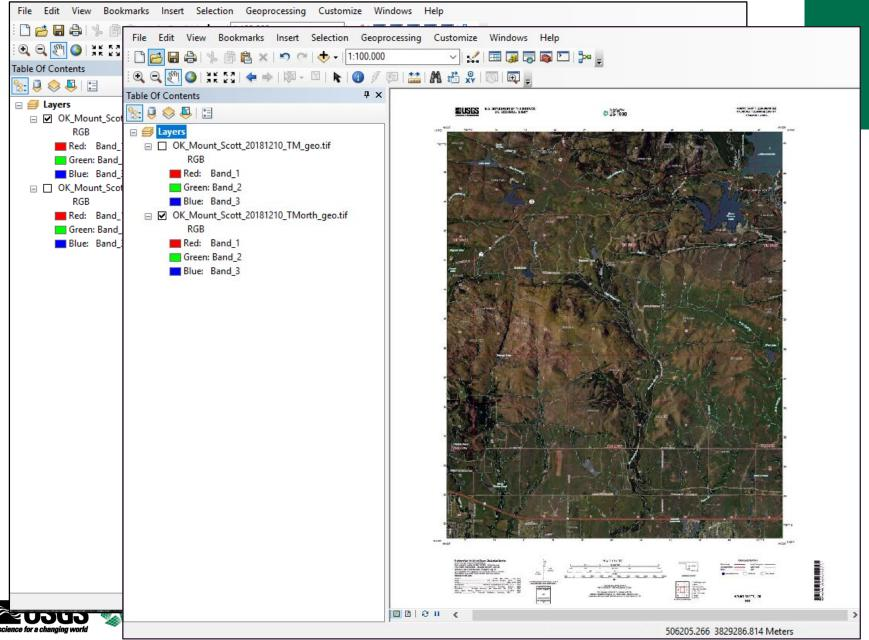
#### US Topo Access

- ■Both the US Topo series and HTMC maps are offered as GeoPDFs through The National Map and the USGS Store. However, additional formats are now offered through topoView: <a href="https://ngmdb.usgs.gov/topoview/">https://ngmdb.usgs.gov/topoview/</a>
  - GeoTIFF compressed, 300 dpi TIFF image format, with embedded georeferencing information so that the map can be used directly in a GIS. The GeoTIFFs are generated at true scale, allowing users to plot the map at the intended map scale in cases where a hard copy is needed.
  - JPEG The high-resolution JPEGs, or 'Browse JPEG' format are useful for getting a quick view of the map in order to find place names or simply explore the map area without the need for downloading a large file.
  - KMZ The KMZ format is a compressed form of the KML format which is used for displaying the maps in Google Earth.





## +US Topo in GeoTIFF

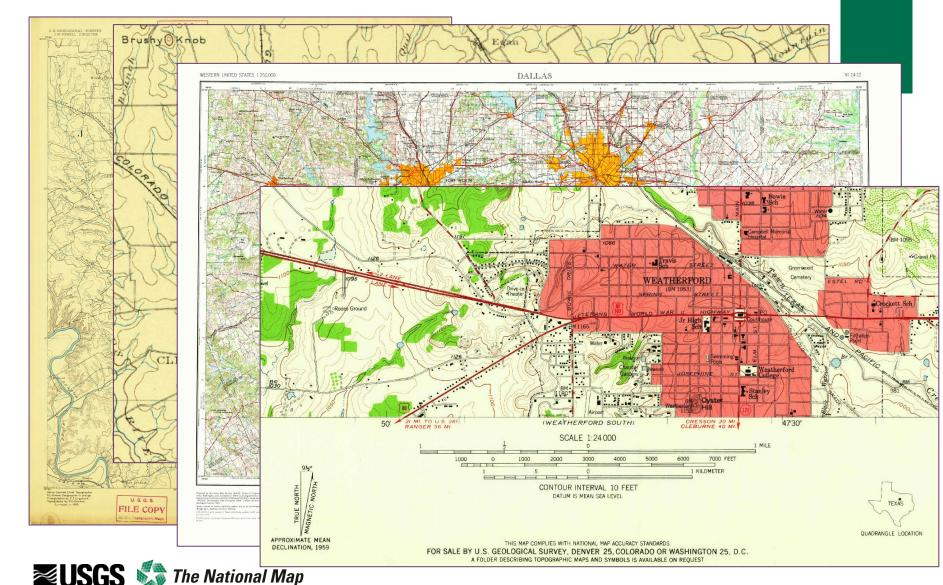


Historical Topographic Maps (HTMC)

Preserving the Past

Your Source for Topographic Information

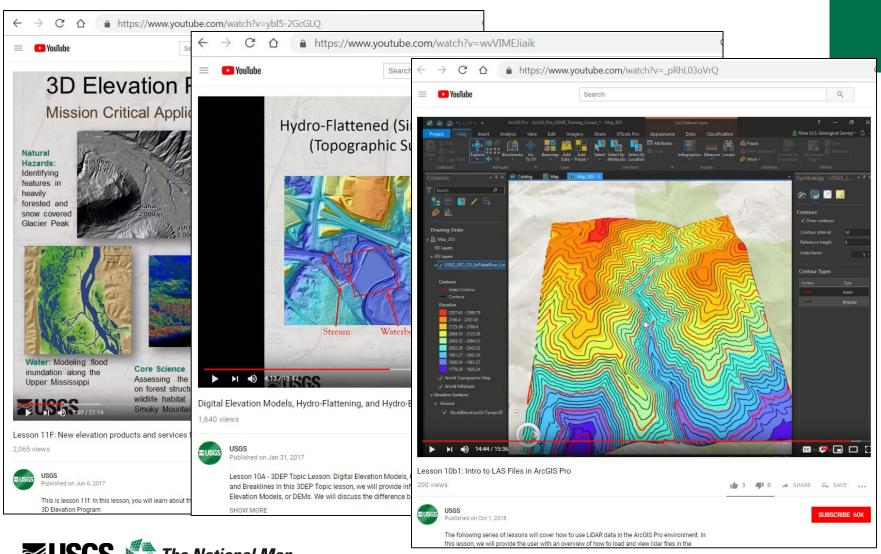
https://ngmdb.usgs.gov/topoview/





### National Map Training Videos

https://www.usgs.gov/NGPvideos







### Thank you!

Claire DeVaughan

National Map Liaison for Texas, Oklahoma, and Utah

512-927-3583

cdevaugh@usgs.gov

