#### To the Mayor and Members of the City Council



SUBJECT: CITY OF FORT WORTH DRONE USE

Page 1 of 2

The purpose of this Informal Report is to provide information regarding the advancements of drones, their benefits and the various platforms in which they are used.

At present, the following City of Fort Worth Departments are utilizing drones.

- **Police:** Owns ten drones, including small ones for indoor use. Used for Intel, surveillance, search and rescue, training and monitoring. Certain missions can provide enhanced capabilities and reduce risk to officers, while being more cost effective than helicopter use.
- Water: Owns one drone. Used for inspections and monitoring of water and sewer line infrastructure. Efficiency in discovering and correcting situations that haven't been previously observed.
- **IT Solutions:** Owns one drone. Used for inspections of radio towers. Immediate efficiency seen by the reduction of tower climbs to inspect storm damage.
- **Fire:** Owns two drones. Scout structure fires, wildfires, etc., conduct damage assessments, reconnaissance during search and rescue.

Other Departments that have expressed interest:

- Code Compliance: Detect mosquito breeding areas, identify illegal dumping areas and substandard buildings
- Park and Recreation: Inspection of parks and golf courses
- Property Management: Inspection of City property, and structures
- **Planning & Development:** Assessing the City's urban tree canopy and associated effects. Inspection of construction sites and zoning issues
- Public Events: Photography for marketing
- TPW: Inspection of runoff during flood incidents, construction projects
- Aviation: Monitoring, surveillance and inspections of facilities, property and wildlife

Drones (also known as Unmanned Aircraft Systems, UAS) are becoming more technologically advanced, translating into enhancements to safety, security and efficiency. While drones have the capability to carry payloads, current Federal Aviation Administration restrictions require visual line of sight, payloads of 55 pounds or less, and appropriate certifications (Federal Aviation Regulation Part 107 small UAS rating).

A considerable amount of work has been done to create an internal drone program for the City of Fort Worth through IT Solutions and collaborative efforts with other departments. This includes a UAS management system that will maintain pilot and equipment flight logs, the creation of an

**ISSUED BY THE CITY MANAGER** 

FORT WORTH, TEXAS

#### INFORMAL REPORT TO CITY COUNCIL MEMBERS

No.

#### To the Mayor and Members of the City Council



SUBJECT: CITY OF FORT WORTH DRONE USE

Page 2 of 2

Administrative Regulation (in draft form), and a City Ordinance (also in draft form). The purpose of the Administrative Regulation and City Ordinance would be to establish citywide policies and procedures regarding unmanned aerial systems—for City owned drones and third party operators. Department representatives, along with Legal staff, are currently reviewing these documents. Once this process is completed, the approval process will begin with the City Manager's Office.

In conversations with various CFW staff, research has shown that most of their deployment applications were met with drones that typically cost \$800 to \$2,000. Depending on the frequency of use, the option to enter into an agreement with a third-party vendor or interdepartmental agreement is also available. In our research, third party vendors usually start at \$150/hour for basic services, however they often require a four (4) hour minimum to deploy a drone for each request, bringing the minimum cost of a single drone mission to \$600.

In comparison to traditional flight operations, the efficiency of drones is also realized, as the price of manned flight typically starts at \$180 per hour in a small, fixed wing aircraft and \$2,000 per flight hour in a rotary wing.

The benefits of drone use within the various City Departments was clear to those currently using this technology. Increased situational awareness, decreased costs, and increased safety to City staff were realized with minimal impact to current operating procedures. Therefore, the City Manager's Office is recommending the continued use and support of drone use for continued improvements to safety and efficiency.

David Cooke City Manager

**ISSUED BY THE CITY MANAGER** 

FORT WORTH, TEXAS





#### Lone Star Urban Air Mobility Proving Ground

(Pre-Decisional)

North Central Texas Council of Governments (NCTCOG)

December 2018









#### Industry Day Participants

- **47** Aircraft Developers
- 23 Comm/Nav/Surveillance Providers
- 22 Integrated Automation &
- Operations Developers
   18 ATM Developers (both traditional and UAM)
- 12 Universities

**Providers** 

• 10 Fleet Operations

- 10 Test Site Representatives
- 8 Manufacturers
  - 6 Propulsion System Developers
  - **5** Media
  - 5 Federal Agencies5 Local Governments
  - 5 Airspace Designers
- 3 Vertiport Designers2 Trade Associations






#### **UAM Market Studies**

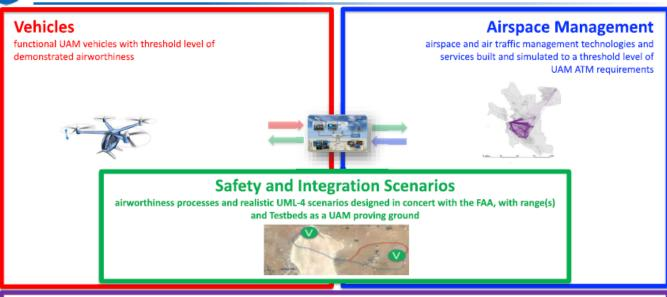
- ARMD has funded two Urban Air Mobility market studies that included several air taxi/metro models, air ambulance, and last-mile package delivery
- Studies include:
  - A range of urban areas and business models, technology requirements, legal and regulatory barriers, social acceptance issues
  - Assumptions for issues such as autonomy, batteries, weather, infrastructure, operating costs, passenger adoption rates, etc.
- Generally speaking, UAM markets were found to have viable and profitable use cases.
  - By ~2028 "air metro" could be profitable and by ~2030 result in ~750M annual passenger trips in 15 metro areas
  - Air ambulance model may not be profitable, but have high impact on public good
  - By ~2030 "last mile package delivery" could be profitable and result in ~500M deliveries annually
  - Large variability across studies based on differences in assumptions, e.g., infrastructure





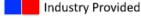


#### Grand Challenge (GC) Series Overview



#### Stakeholder Integration

societal integration and acceptance of UAM Operations including public acceptance, supporting infrastructure, operational integration, standards organizations, the local regulatory environment, etc.







18































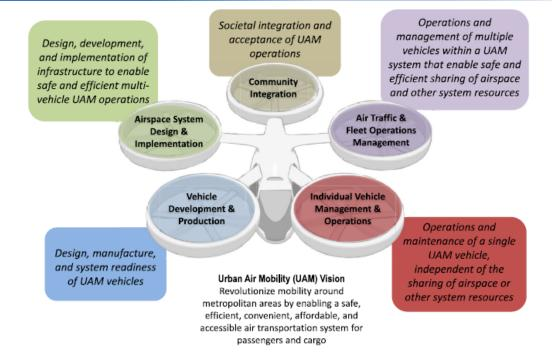








#### **UAM Vision and Framework**





































































#### Stakeholder Integration

Societal integration and acceptance of UAM Operations including public acceptance, supporting infrastructure, operational integration, standards organizations, and the local regulatory environment

Grand Challenge Relationship
Infrastructure elements such as vertiports and charging stations could be provided by stakeholders
Opportunities to perform in local communities via ranges and Test Sites. Considering surveying and other public acceptance campaign initiatives
Connectivity and infrastructure requirements for smart city initiatives, multi-modal, etc.
Strategic partnership with standards organizations to support development of a complete requirement and standards set to enable UAM vehicles, airspace, vertiports, infrastructure, etc
Local regulators will have the opportunity to assess complete lists of current local regulations and consider ways to approach legislation and long-term planning consideration for the future

8























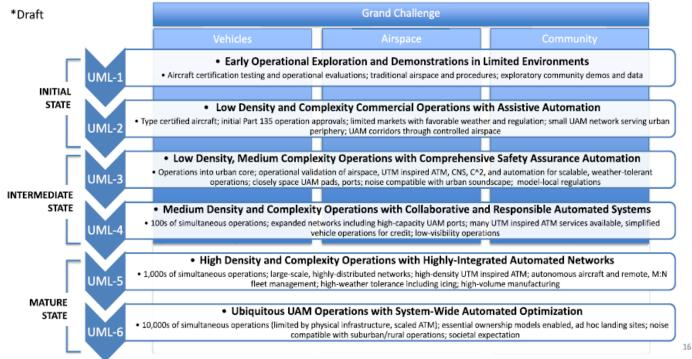








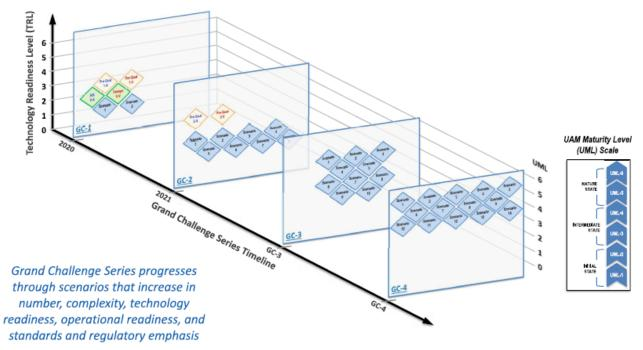
#### UAM Maturity Levels (UML)



All Information is LSUASC Proprietary

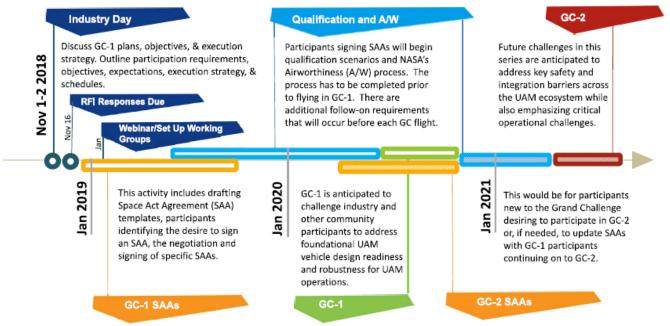


#### **Grand Challenge Series Progression**





#### NASA UAM Grand Challenge Timeline



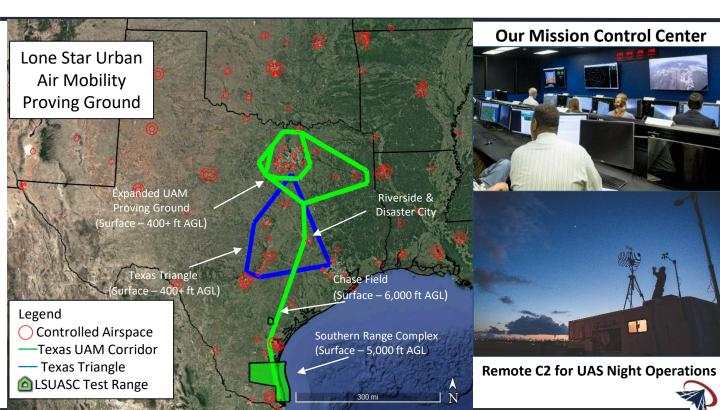
Tools

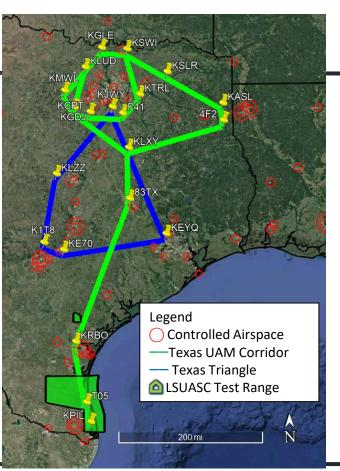
## Lone Star Urban Air Mobility Proving Ground (Snapshot)

- Goal: Provide the UAM Community of Practice, OEMs, ECOSYSTEM Vendors and Providers (DAA, C2, UTM-Like Tools, Urban Communities, User-Stake Holders) with an opportunity to begin exploring the art of the possible.
- UAM GC 1 2020 Edwards Air Force Base
  - LS UAMPG Offers OEMs and Ecosystem Providers opportunity to conduct systems and flight testing "prior" to NASA GC1
  - LS UAMPG offers NCTCOG Team opportunity to attract NASA to Texas for GC 2 and beyond



## Texas Test Ranges and Infrastructure National Class G





#### Texas UAM Corridor

KPIL – Port Isabel Cameron County Airport, Port Isabel, Texas

T05 - Charles R Johnson Airport, Port Mansfield, Texas

KRBO - Nueces County Airport, Robstown, Texas

83TX - Texas A & M Flight Test Station Airport, Bryan, Texas

KLXY - Mexia-Limestone County Airport, Mexia, Texas

KGDJ - Granbury Regional Airport, Granbury, Texas

KLUD - Decatur Municipal Airport, Decatur, Texas

KGLE - Gainesville Municipal Airport, Gainesville, Texas

KSLR - Sulphur Springs Municipal Airport, Sulphur Springs, Texas

K07F - Gladewater Municipal Airport, Gladewater, Texas

KE70 - Huber Airpark Civic Club LLC Airport, Seguin, Texas

K1T8 - Bulverde Airpark, San Antonio, Texas

KEYQ - Weiser Air Park, Houston, Texas

KLZZ - Lampasas Airport, Lampasas, Texas

KLWY - Mid-Way Regional Airport, Midlothian/Waxahachie, Texas

4F2 - Panola County Airport-Sharpe Field, Carthage, Texas

KASL - Harrison County Airport, Marshall, Texas

MWL - Mineral Wells Airport, Mineral Wells, Texas

KCPT - Cleburne Regional Airport, Cleburne, Texas

K41 - Ennis Municipal Airport, Ennis, Texas

KTRL - Terrell Municipal Airport, Terrell, Texas







## **UAS** Legislation

UAS SAFETY AND INTEGRATION TASK FORCE MEETING DECEMBER 11, 2018

## RTC Legislative Program

RTC position on UAS (*Draft – Approval expected Dec. 13*):

Support the collaboration between local governments, the military, the State and FAA to advance regulations for the safe operations of unmanned aircraft vehicles

## 86th Texas Legislature

Bill pre-filing began Nov. 12

**SB 59 (Zaffirini-D)**: Relating to certain images captured by an unmanned aircraft

Amends Texas Government Code 423.002(a): It is lawful to capture an image using an unmanned aircraft in this state:

(22) if the image is:

- (A) captured for the purpose of delivering consumer goods that were ordered through an Internet website or mobile application and the operator of the unmanned aircraft is authorized by the Federal Aviation Administration to conduct operations within the airspace from which the image is captured; and
- (B) directly related to the purpose described by Paragraph (A), including images captured for purposes of navigation or ensuring public safety.

## Questions

#### Amanda Wilson, AICP

Program Manager, NCTCOG

(817) 695-9284

awilson@nctcog.org

#### **Kyle Roy**

Communications Specialist, NCTCOG

(817) 704-5610

kroy@nctcog.org

# UAS Safety and Integration Task Force

CONTRIBUTING COMMITTEES AND WORKING GROUPS





## Working Groups

**Education and Public Awareness** 

Legislation

Training

Integration

Each Working Group will be tasked with the following:

- 1.Identifying Issues
- 2. Provide Recommendations
- 3. Who on the Task Force can act on solution?
- 4. Is the Solution Scalable?
- 5. How could the solution be funded?
- 6.Determine Working Group Leaders
- 7.Report all findings to Task Force





### Education and Public Awareness 🖨 🛗



#### Working Group Members

**Bryan Archer Candy Slocum Chad Sparks** Charles Gbadebo Jordon Carmona Karen VanWinkle Mark Hays Peter Morgan Romeo Durscher Ron Poynter Ruedi Schubarth Wayne Sanderson Wes Jurey Kenneth Bergstrom

Galaxy UAV/AUVSI North Central Texas InterLink, Inc. Bell Skystream Aerial, LLC City of McKinney **Arlington Municipal Airport** Dallas County Community College District **US Navy-FAA Liaison Officer** DJI **OnPoynt Aerial Solutions** LeTourneau University Mineral Wells Airport **UAS Werx NCTCOG** - Transportation

#### Issues

- Reckless recreational users
- Lack of Airmanship
- **Public Awareness**
- **Possible Solutions** 
  - Know Before You Fly Workshops
  - Informational Brochures





## Legislation T

#### Working Group Members

**Aaron Barth** 

**Candy Slocum** 

**Chad Sparks** 

Chuck Allen

Jamie Moore

Paul N. Wageman

Peter Morgan

Romeo Durscher

Amanda Wilson

City of Fort Worth

North Central Texas InterLink, Inc.

Bell

**American Airlines** 

**Johnson County** 

Winstead PC

**US Navy-FAA Liaison Officer** 

DJI

NCTCOG - Public Involvement

- Issues
  - Lack of Police Enforcement Power
  - Lack of Local Jurisdiction
- Possible Solutions
  - Model Ordinance
  - State Law Mirror Federal Law (New Reauthorization Language)





## Training 🔤

#### Working Group Members

**Aaron Barth** 

Candy Slocum

**Chad Sparks** 

Chuck Allen

Jamie Moore

Paul N. Wageman

Peter Morgan

Romeo Durscher

**Ernest Huffman** 

Jessica Mason

David Dean

**Kasey Cox** 

City of Fort Worth

North Central Texas InterLink, Inc.

Bell

**American Airlines** 

**Johnson County** 

Winstead PC

**US Navy-FAA Liaison Officer** 

DJI

**NCTCOG** - Transportation

**NCTCOG - Emergency Preparedness** 

NCTCOG -911

NCTCOG -911

Issues

- Lack of Trainers
- No Standardization
- Limited Labor Pool
- Possible Solutions
  - Create Standardized Training
  - Promote drone programs at all education levels
- Existing Groups
  - PSURT Committee and Team
  - UAS Werx





## Integration 🤝

#### Working Group Members

Karen VanWinkle

Michael Smith

**Chad Sparks** 

Paul Sichko

**Robbie Terrell** 

Romeo Durscher

Mark Hays

Aaron Barth

Jordon Carmona

Wayne Sanderson

Peter Morgan

Paul N. Wageman

Charles Gbadebo

**Ernest Huffman** 

**Kathrine Powers** 

**Arlington Municipal Airport** 

Bell

Bell

**DFW Airport** 

**DFW Airport** 

DJI

Dallas County Community College District

City of Fort Worth

City of McKinney

Mineral Wells Airport

**US Navy-FAA Liaison Officer** 

Winstead PC

Skystream Aerial, LLC

**NCTCOG** - Transportation

NCTCOG - Environment and Development

Issues

- Remote ID
- Flying over people
- BVLOS
- Automation
- Air Taxi Integration
- Possible Solutions
  - Flight Testing
  - Planning Studies
  - Unmanned Traffic Management
- Existing Groups
  - Lone Star UAS Center of Excellence & Innovation
  - Uber Elevate/Bell





## Meeting Schedule

#### Option 1

Working Group Kickoff Day- January 8th

**Education and Public Awareness** 

►1<sup>st</sup> Session 8-10am

#### Legislation

≥2<sup>nd</sup> Session 10-12pm

#### **Training**

≥3<sup>rd</sup> Session 1-3pm

#### Integration

►4<sup>th</sup> Session 3-5 pm





## Meeting Schedule

#### Option 2

Working Group Kickoff Week January 7th -10th

**Education and Public Awareness** 

► January 7<sup>th</sup> 10am – 12pm

#### Legislation

► January 8<sup>th</sup> 10am-12pm

#### **Training**

► January 9<sup>th</sup> 10am-12pm

#### Integration

► January 10<sup>th</sup> 10am-12pm





## Next Steps

- ➤ Working Group Participants
- ➤ Determine Working Group Leaders
- ➤ Working Group Meeting Schedule





## Questions?





## UAS Safety and Integration Initiative

**Know Before You Fly Workshops** 





## What are the Workshops?

- Six workshops for general public interested in recreational and commercial UAS operations
- Locations throughout the Dallas-Fort Worth region
- Promote FAA Know Before You Plan Resources
- Promote various regional UAS initiatives and resources
- Each workshop will last approximately 4 hours







## Workshop Content

- UAS legislative and regulatory environment
- Difference between recreational and commercial pilots
- Education on Part 107 and how it applies to the recreational user
- UAS Safety and Airspace knowledge
- Introduction to FAA's Know before you fly resources
- Introduction to FAA LAANC process
- Training resources
- Best Locations to fly





## Workshop Content

- Part 107 and how it applies to the Commercial User
- Insurance resources
- Professional UAS pilot training resources
- Market opportunities in area
- Career options in area





## Workshop Trainer Requirements

- 1. Ability to teach a minimum of six workshops
- 2. Ability to collaborate with other training companies, industry and local government
- Create course content outline
- 4. Outline should include concept for different themes for each workshop based on location
- 5. Explain the training process
- 6. Provide number of instructors
- 7. Provide qualifications for personnel/instructors





## Workshop Booklet

- Agenda
- Key information
- Pilot resources
- Sponsorship page
- Training options (sponsored pages)
- Airport contact information page





## Sponsorship Opportunities

#### Two separate sponsorship options

#### **Overarching Sponsorship**

Your company name and logo used in workshop communications

Featured as an Know Before You Fly Workshop Sponsor on the NCTCOG Website (logo - with link to sponsors website)

An exhibitor table to display your organization's materials each workshop Full page in the program

#### **Lower Tier Sponsorship**

Highlighted in Booklet



