
Building Schools, Building Communities

A School Siting and Collaboration Workshop

February 22, 2019





A Regional Perspective on School Siting and Coordination

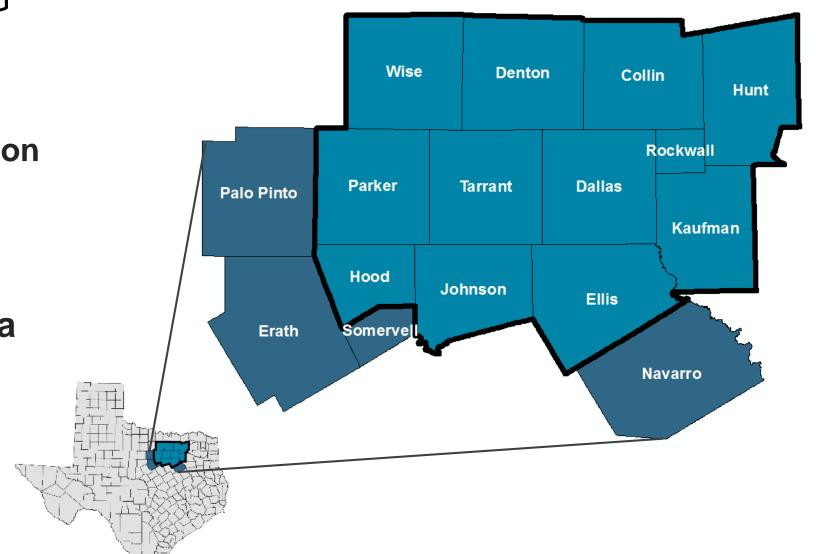
About NCTCOG

NCTCOG Region

(16 counties)

Metropolitan
Planning Area

(12 counties)



About NCTCOG

Transportation

Workforce Solutions

Aging Services

Environment & Development

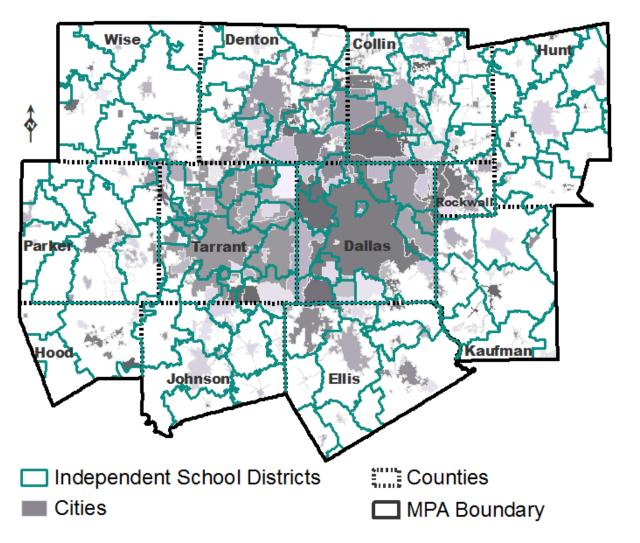
Emergency Preparedness Regional Police Academy

NCT9-1-1

Regional Training Center

Assist in regional planning, cooperation for mutual benefit, and recognizing regional opportunities.


About NCTCOG – Transportation Department



- » 12 counties
- **>> 209** cities
- » 127 Independent School Districts
- > 7.4 million people

Source: NCTCOG 2018 Population Estimates

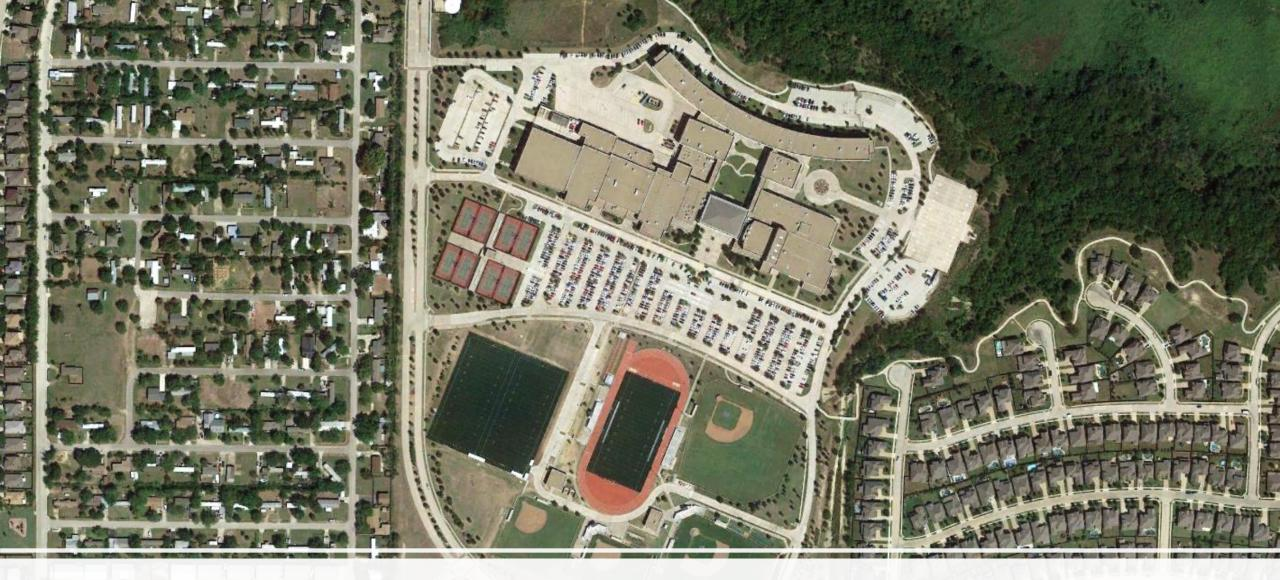
About NCTCOG - Transportation Department



First, Some Background: Recent School Siting Trends




Over the past 50 years, schools/neighborhoods have gone from looking like this...



To looking more like this.

From this...





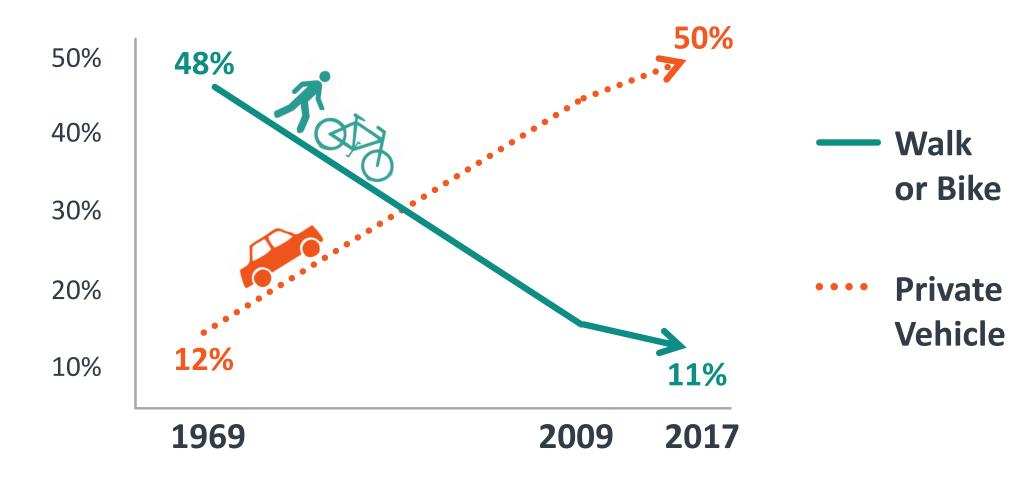
Impacts of larger school sites, disconnected from neighborhoods

- Fewer kids walk or bicycle to school
- Schools have become major traffic generators
- Students face greater traffic safety risks on their way to/from school
- Academic impacts: The lack of transportation choices can make it difficult for students without a ride to school or that want to participate in after-school activities.

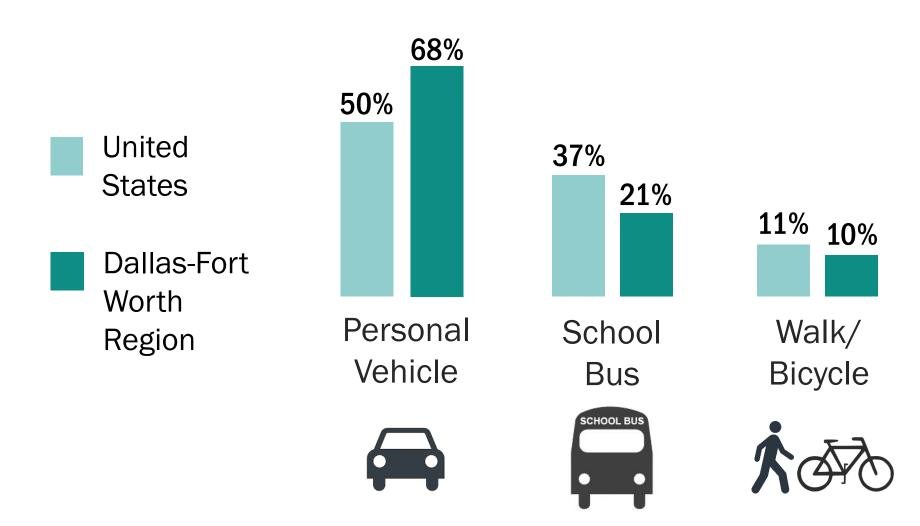


Fewer and fewer students are walking or biking to school.

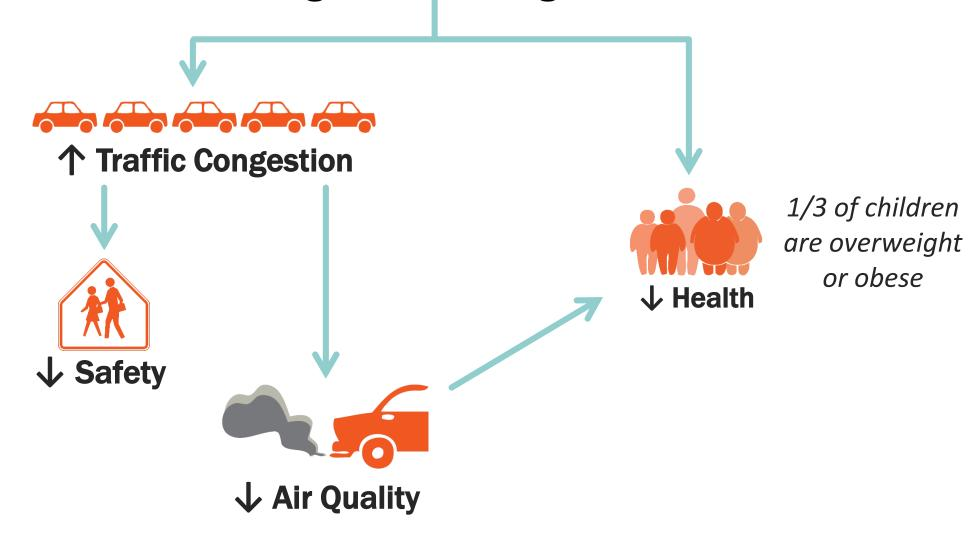
Fewer and fewer students are walking or biking to school.



How Kids Get to School in DFW



Less Walking and Biking to School





Estimated 20% of morning traffic is school-related.





Students face greater traffic safety risks.

What's the connection between schools and community?

- Schools both affect and respond to community growth.
- Schools are a major financial investment that the entire community bears.
- Schools can either work with or against a wide variety of community goals.

When school siting is not coordinated with community planning...

Side impacts = demand for new:

- Roads
- Traffic signals
- Sewer lines
- Utilities
- Other infrastructure and services

When development approvals are not coordinated with school districts...

School districts may be pushed to make rushed and ill-informed decisions about new school facilities to address overcrowding.

- Schools are not located internal to neighborhoods.
- Schools are located along major thoroughfares.

Intergovernmental Framework

School District

Enrollment projections, school facility planning, school construction

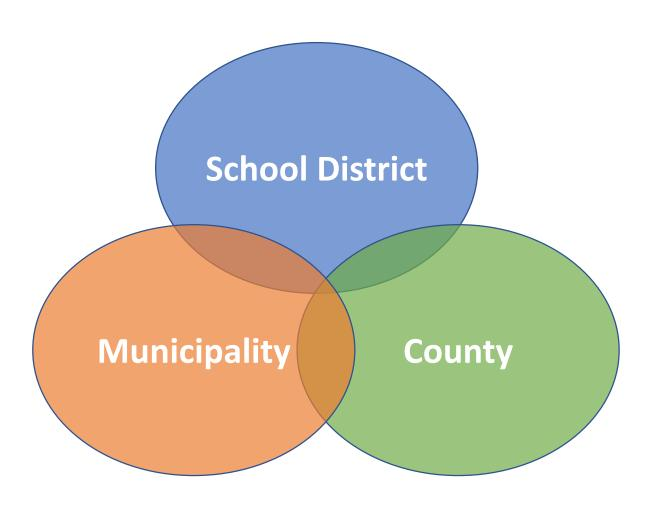
Municipality

Population projections, comp. plan, infrastructure and public facilities, subdivision and rezoning approval

County

Infrastructure and public facilities, subdivision approval

Intergovernmental Framework



Benefits of Collaboration

- School planning = neighborhood planning
- Closer link between development and school capacity
- Better connectivity between schools and adjacent neighborhoods
- Better alignment between local comprehensive plan and school facility plan
- Improved student access and safety by coordinating school construction with road and sidewalk improvements
- Co-location and joint use with other facilities (e.g., ball fields, libraries)

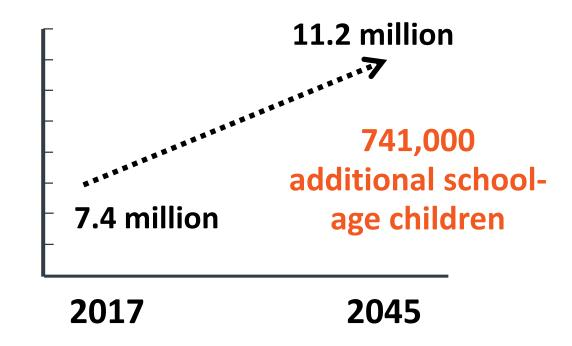
Obstacles to Collaboration

- Different objectives
- Lack of knowledge about the other agency's processes, funding streams, etc.
- Time
- Trust
- No history of working together
- Lack of leadership
- Lack of mechanism to collaborate

Opportunities

Regional Population Increase: 2017-2045

Since 2010, an average of 21 new schools have opened every year in the DFW region.



>> How will we accommodate roughly 500+ new schools by 2045?