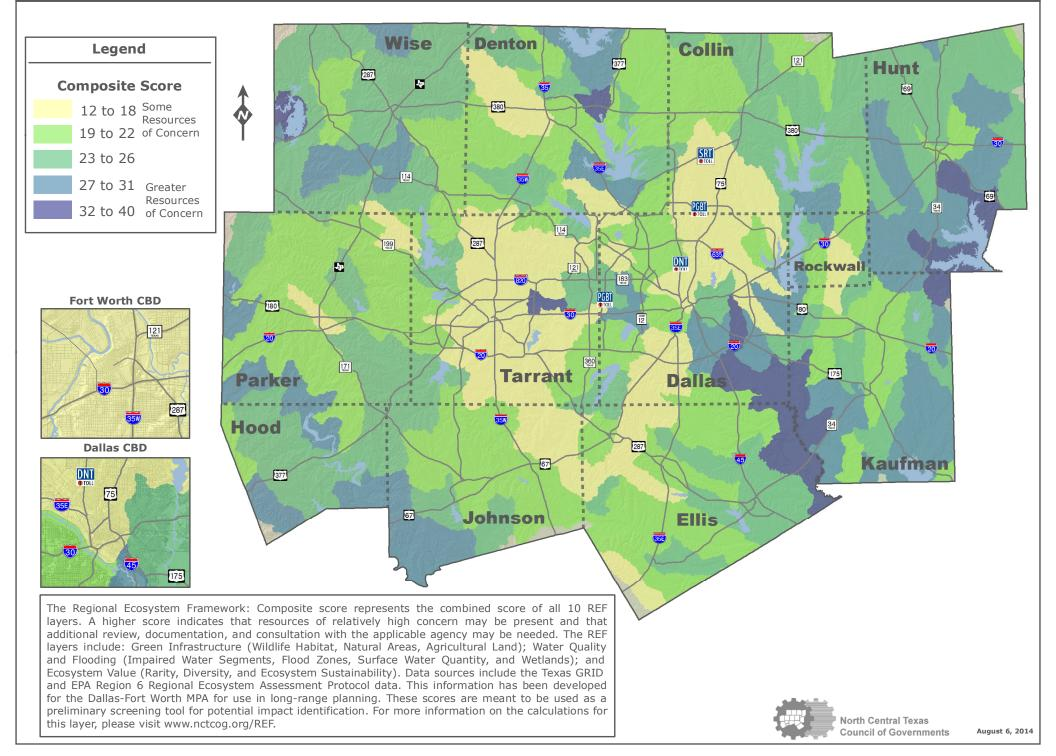
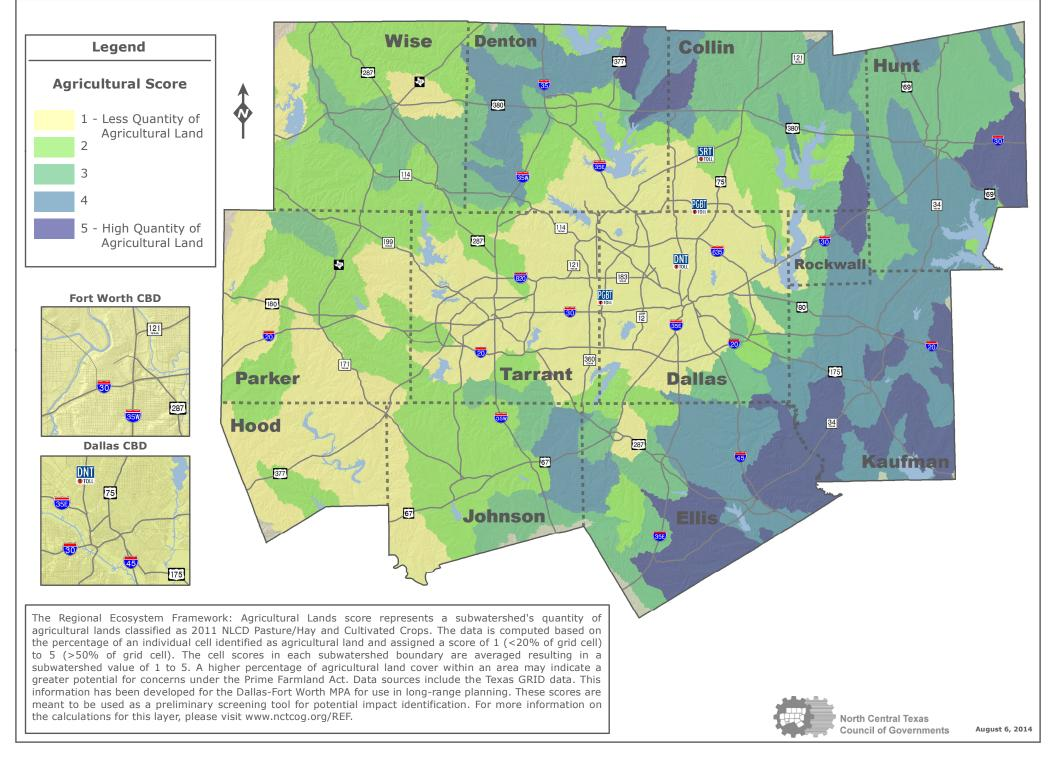
#### **Regional Ecosystem Framework: Composite**



## **Regional Ecosystem Framework: Agricultural Lands**



## **Regional Ecosystem Framework: Diversity**

Collin

121

Hunt

69

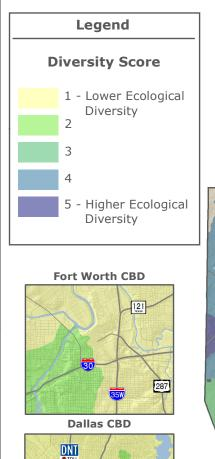
August 6, 2014

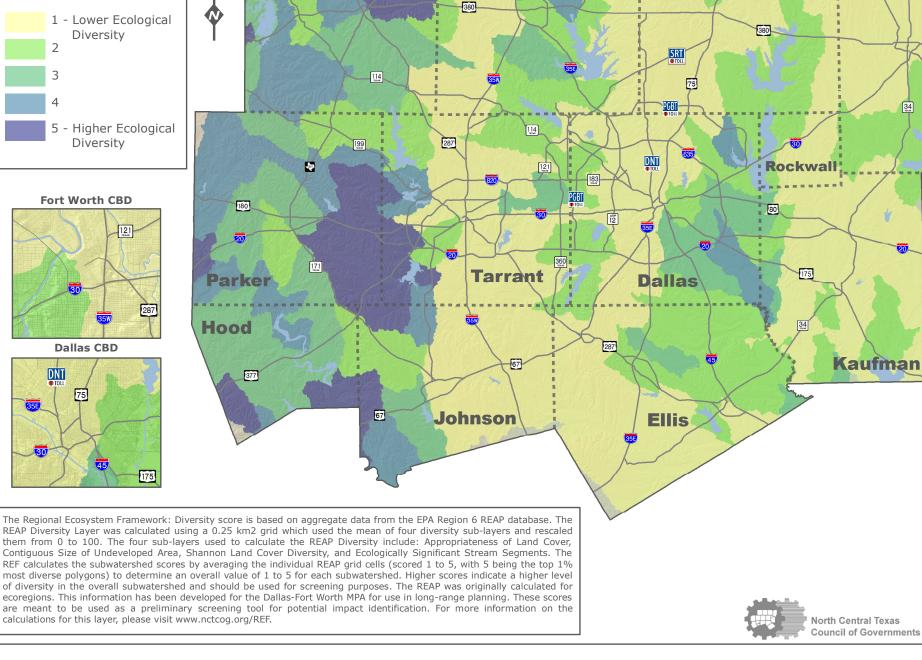
Denton

Wise

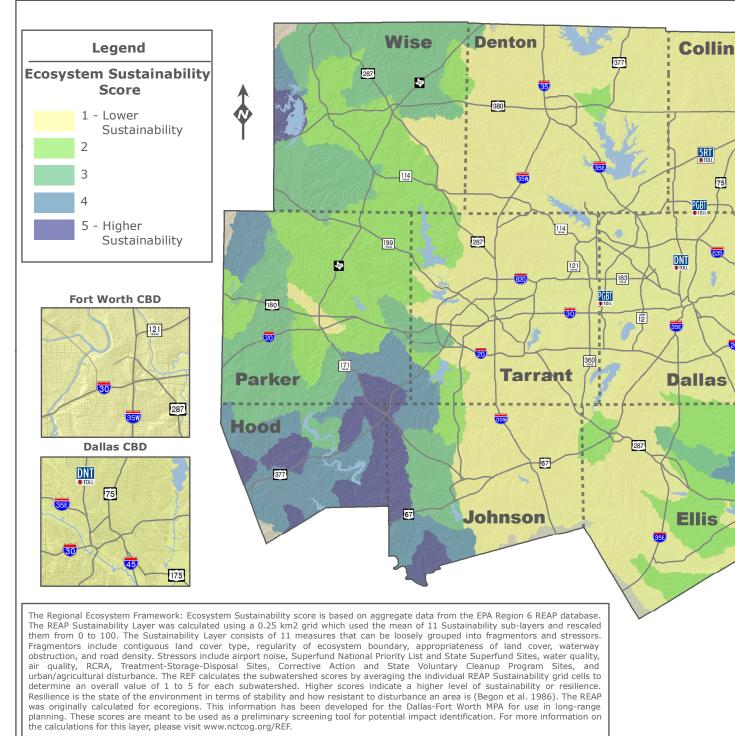
Þ

287





#### **Regional Ecosystem Framework: Ecosystem Sustainability**





Kaufman

Hunt

380

Rockwall

175

80

SRT

PGBT

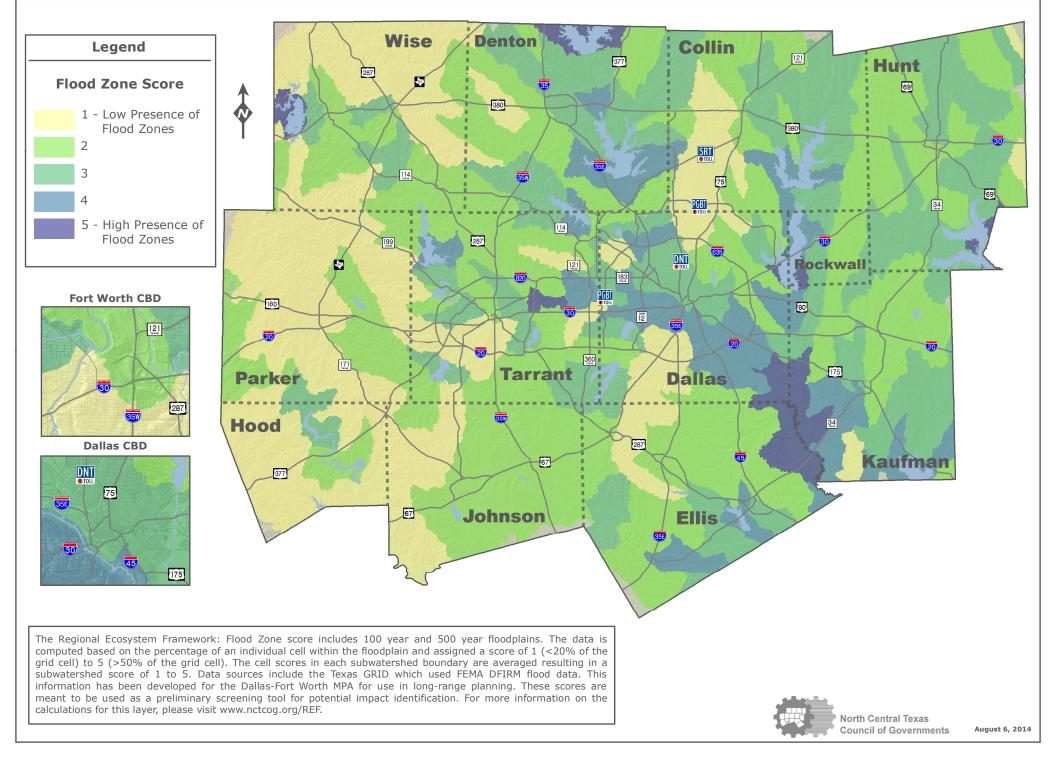
75

69

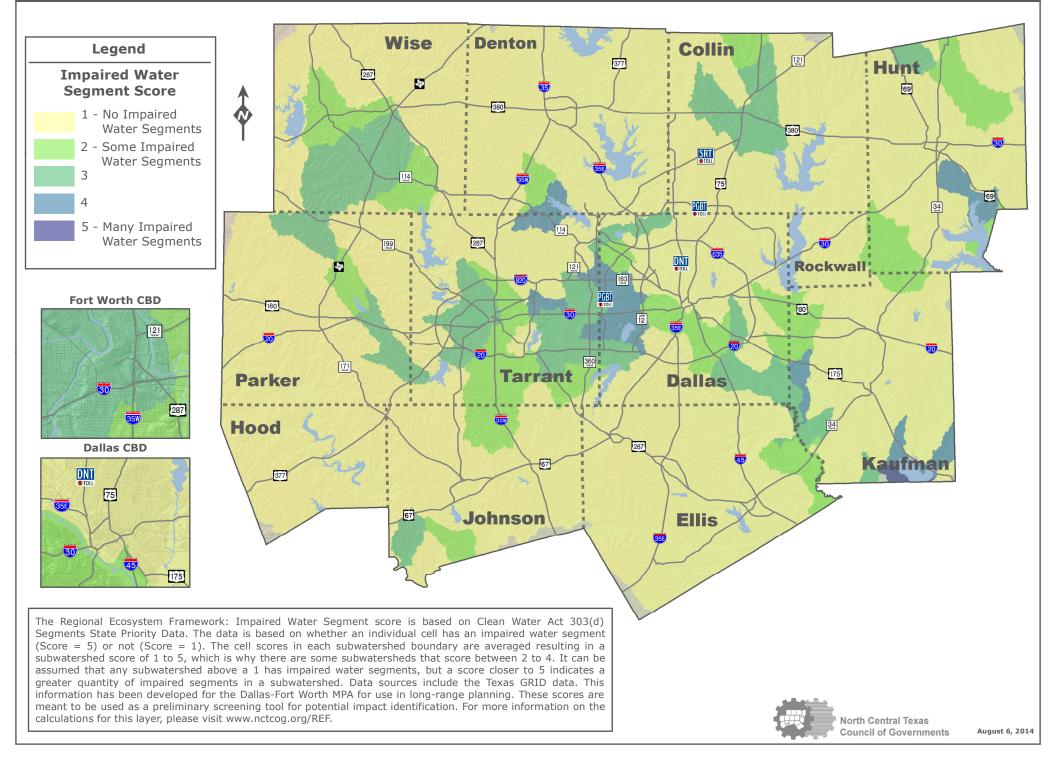
34

69

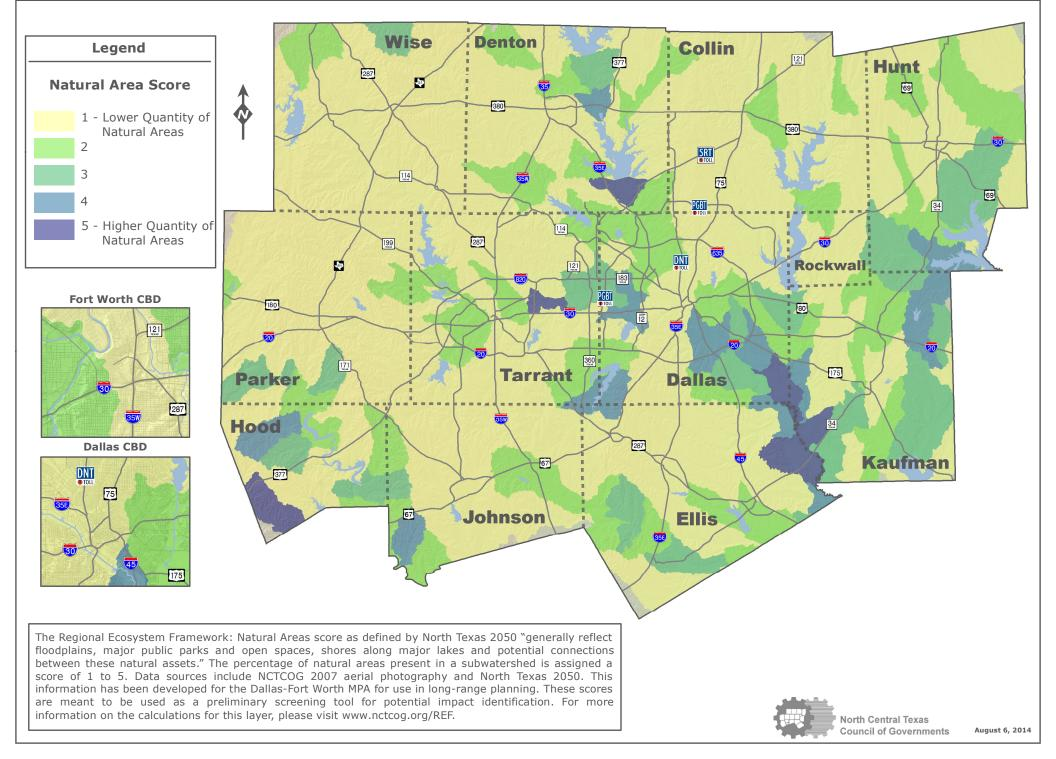
### **Regional Ecosystem Framework: Flood Zones**



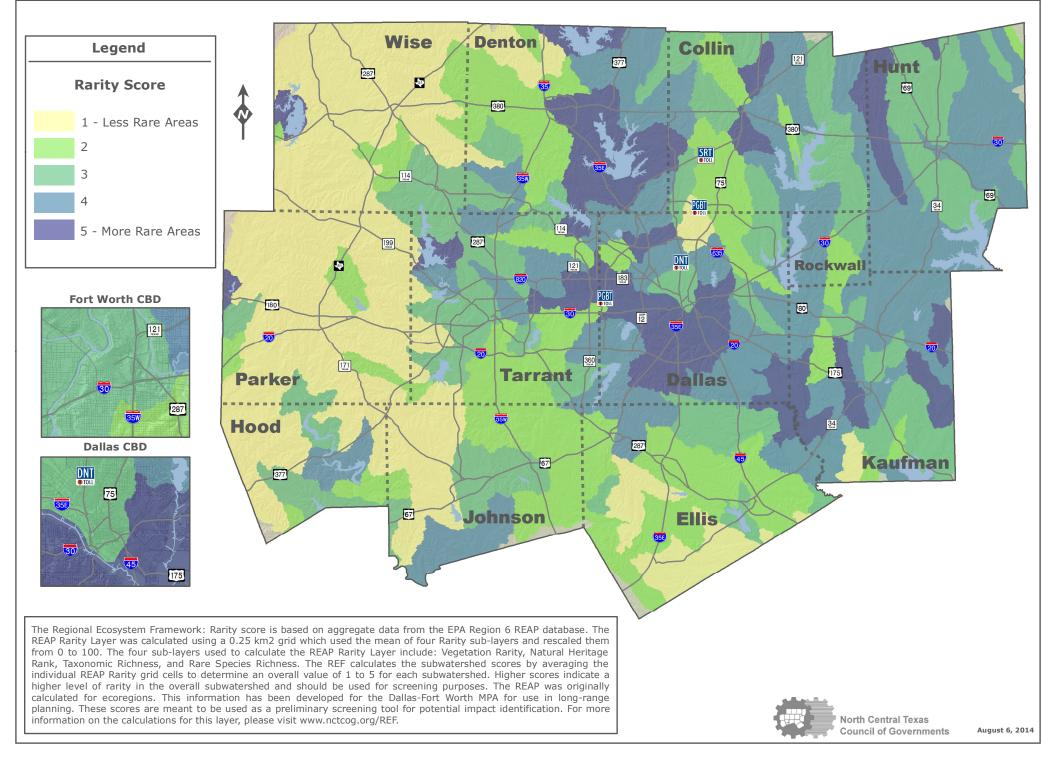
#### **Regional Ecosystem Framework: Impaired Water Segments**



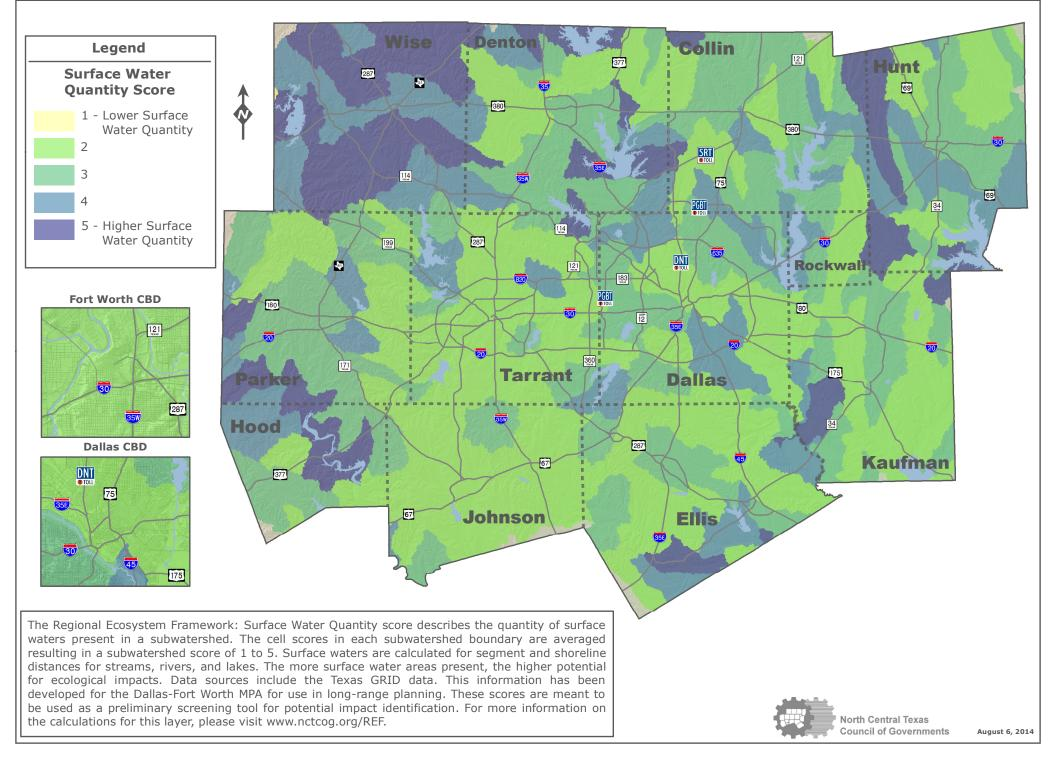
## **Regional Ecosystem Framework: Natural Areas**



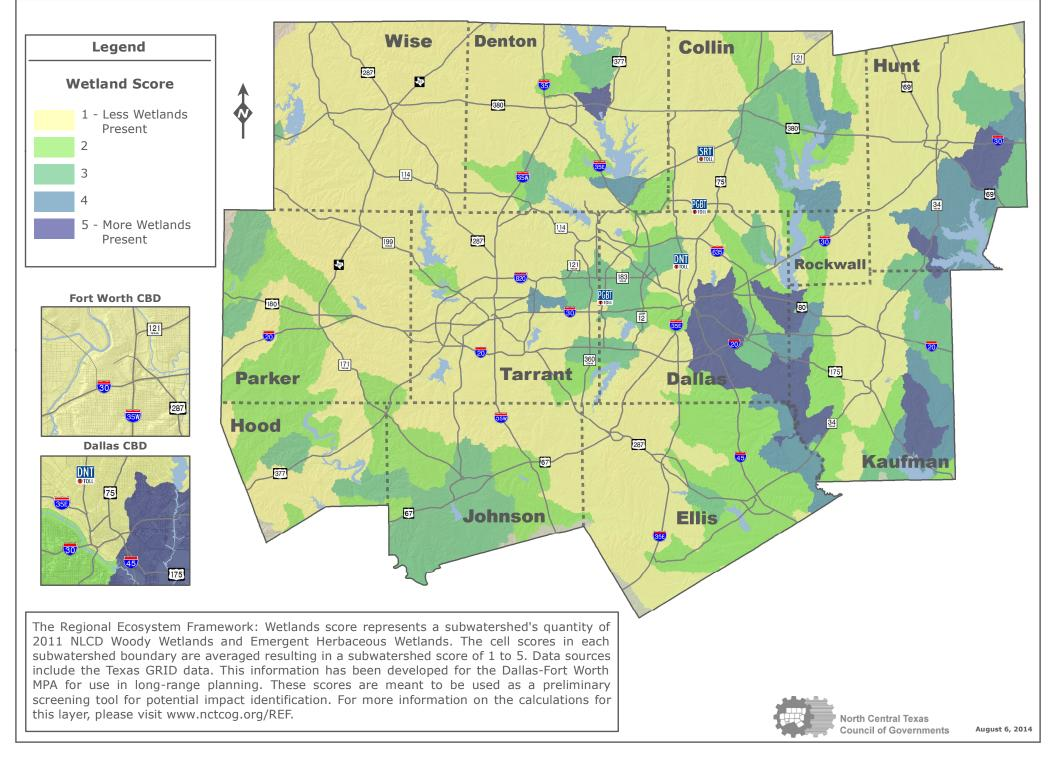
## **Regional Ecosystem Framework: Rarity**



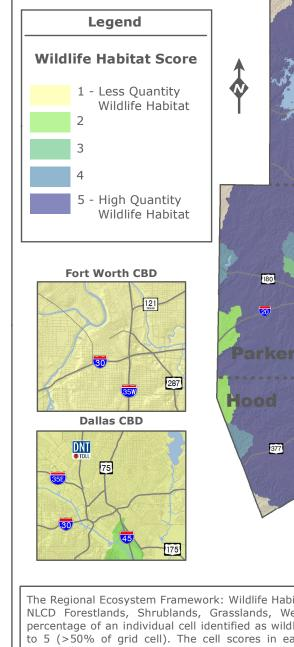
#### **Regional Ecosystem Framework: Surface Water Quantity**

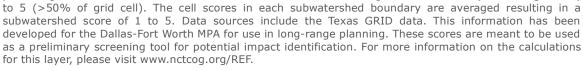


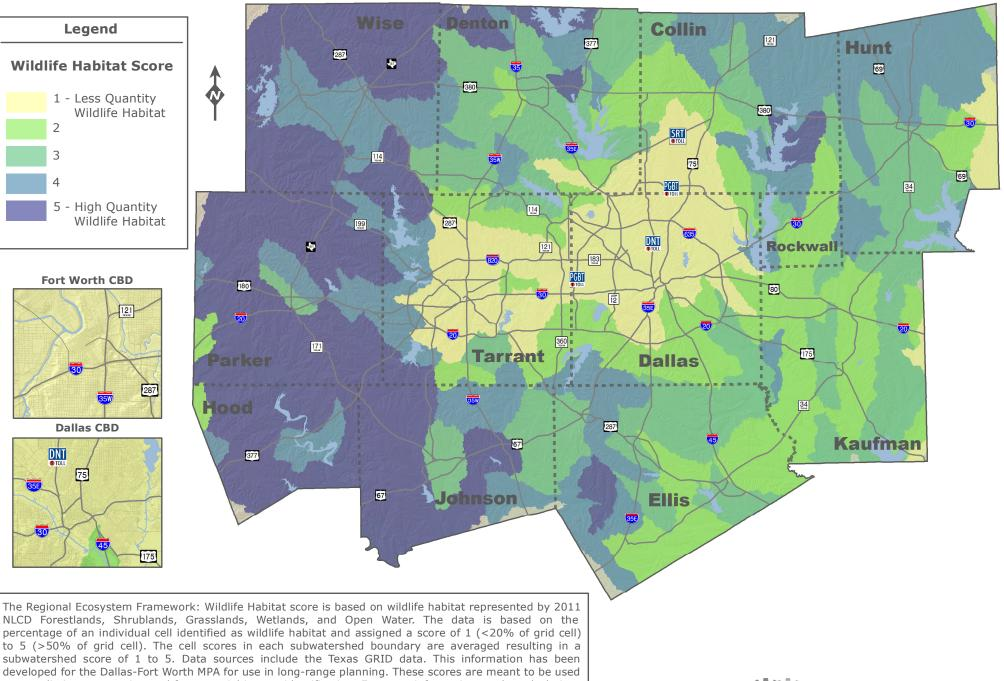
### **Regional Ecosystem Framework: Wetlands**



## **Regional Ecosystem Framework: Wildlife Habitat**







North Central Texas August 6, 2014 Council of Governments

#### **Regional Ecosystem Framework: Unified Subwatershed Map**



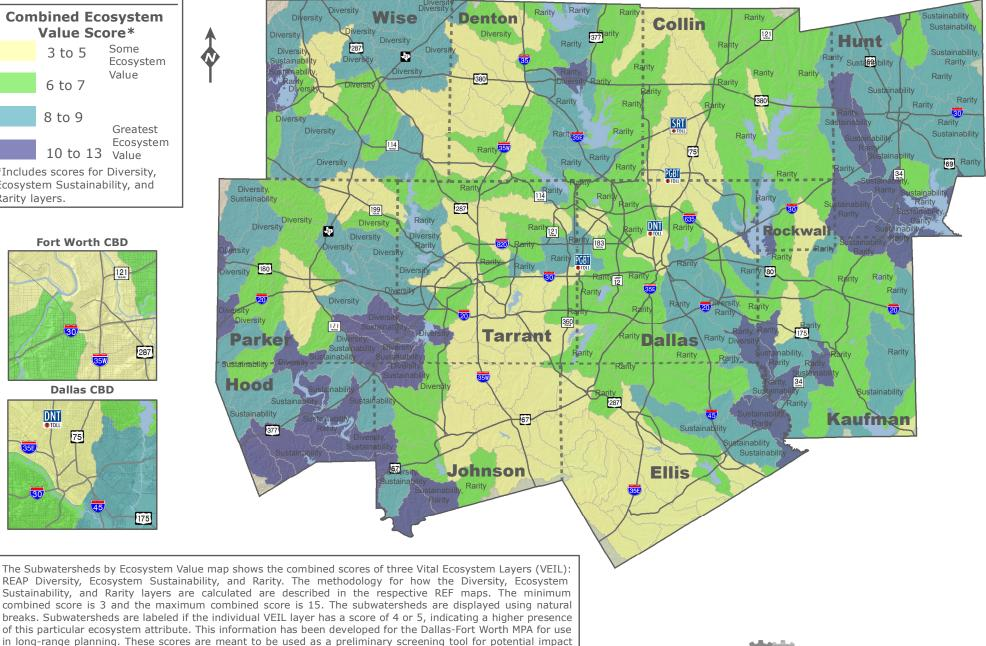




**Dallas CBD** 

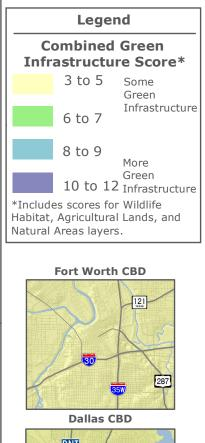


identification. For more information, please visit www.nctcog.org/REF.



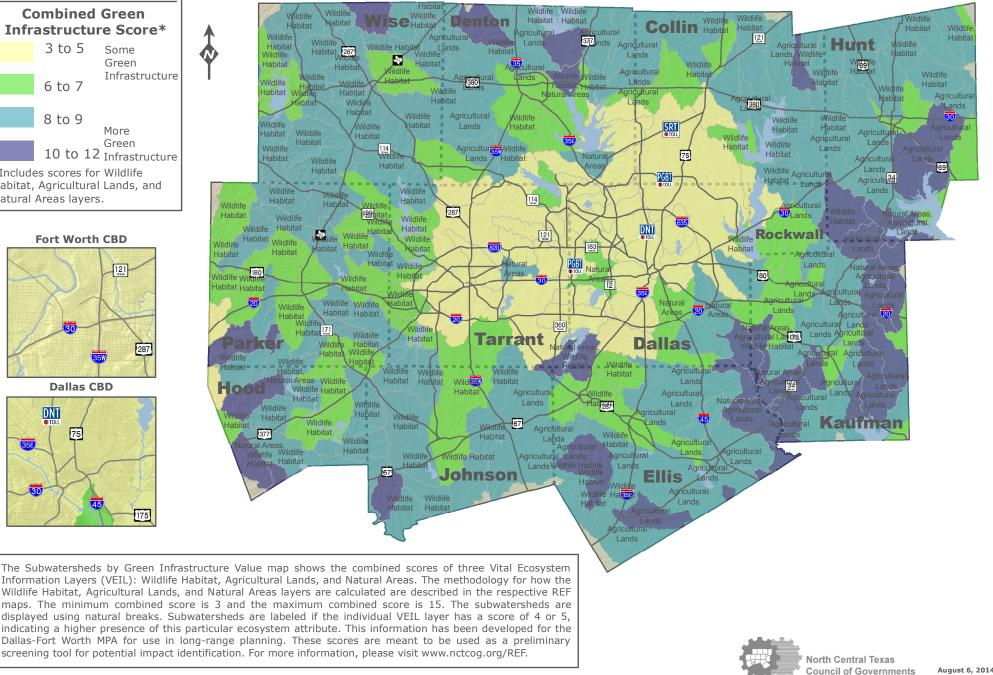
**Ecosystem Value** 

#### **Regional Ecosystem Framework: Unified Subwatershed Map**



# DNT 75 175

#### Green Infrastructure

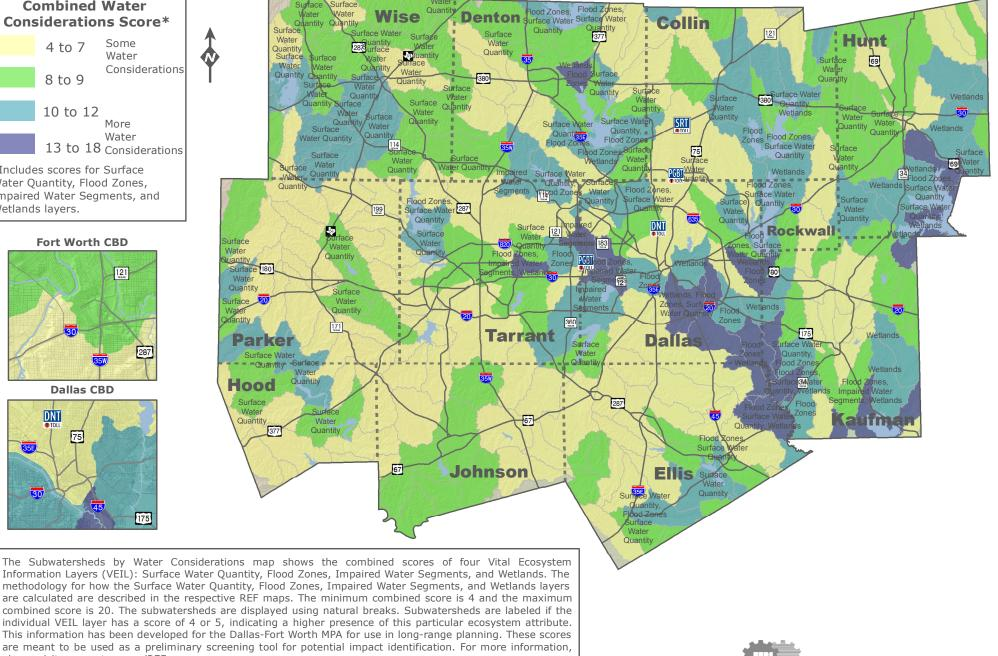


#### **Regional Ecosystem Framework: Unified Subwatershed Map**



please visit www.nctcog.org/REF.

#### Water Considerations



North Central Texas

**Council of Governments** 

August 6, 2014