HIGH-SPEED



TRANSPORTATION

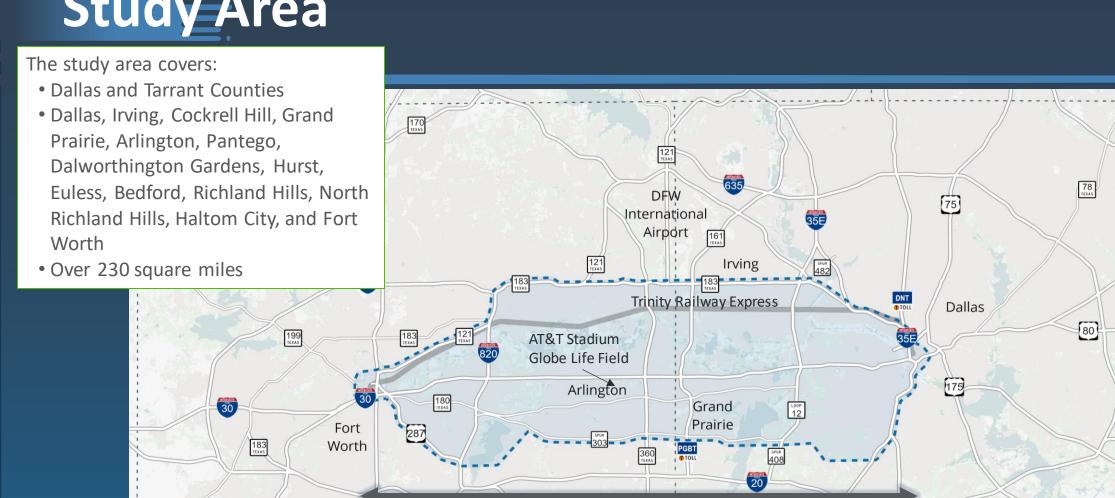
Dallas-Fort Worth



Project Background

Study Area

377



31 miles

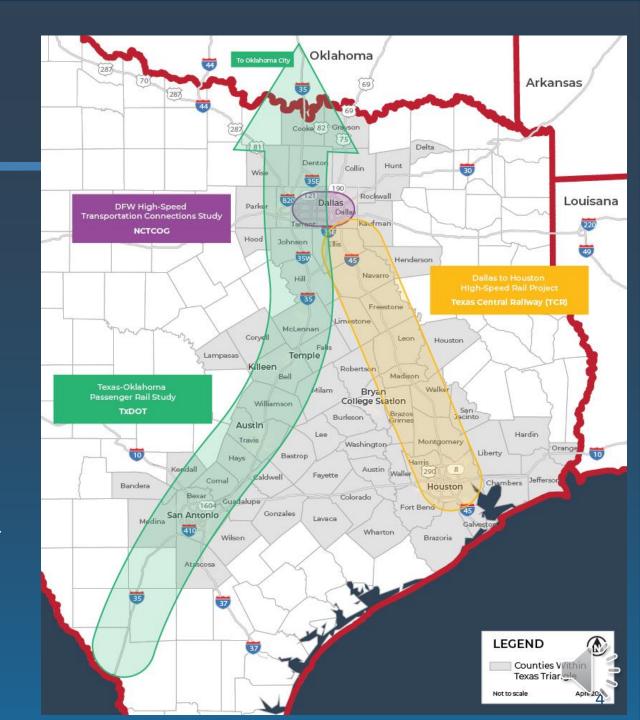
20

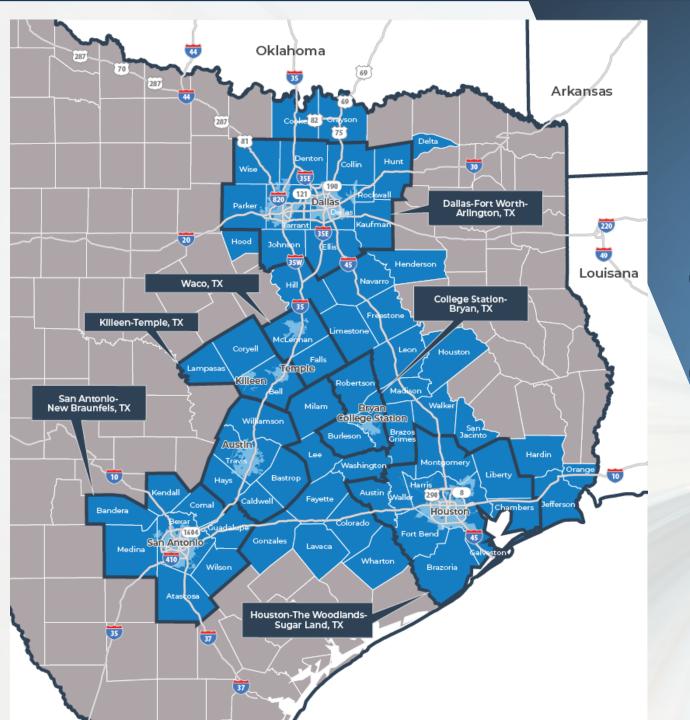
20

Objective of this Study

Evaluate high-speed transportation alternatives (both alignments and technology) to:

- Connect Dallas-Fort Worth to other proposed highperformance passenger systems in the state
- Enhance and connect the Dallas-Fort Worth regional transportation system





Texas Triangle Megaregion



More Travel Choices

Creating:

- More travel options
- Increased connectivity
- Less demand on roadways
- Travel times can be more reliable
- Better air quality





Project Overview

Phased Approach

Phase 1 – Alternative Development

Public and Agency Engagement Includes a technology forum

Alternative Development Includes alignments & technology

Alternative Screening

Phase 2 – Engineering & Environmental

- Conceptual Engineering
- **NEPA** Documentation and Approval
- **Preliminary Engineering**
- Financial and Project Management Plans
- Public and Agency Engagement

Goal for Phase 1

Identify technologies and alignments to be carried into Phase 2

Goal for Phase 2

Federal environmental approval of alignment & technology



Screening Process

Evaluation Methodology



DFW HIGH-SPEED TRANSPORTATION CONNECTIONS STUDY

INITIAL ALTERNATIVES

EVALUATION OF ALTERNATIVES

ALTERNATIVES
CARRIED FORWARD

Identify & Develop Initial Alternatives

Level 1 (Purpose & Need)

Evaluate adherence to Purpose & Need for each alternative

43 alignments and 5 technologies considered

Level 2 (Fatal Flaw & Ranking)

Evaluate alternatives for fatal flaws and rank remaining alternatives

23 alignments and 4 technologies considered

Level 3 (Detailed Evaluation)

Detailed evaluation of top alternatives

10 alignments and 3 technologies considered

Draft Environmental Document

Limited number of technologies and alignments carried forward into Environmental Document



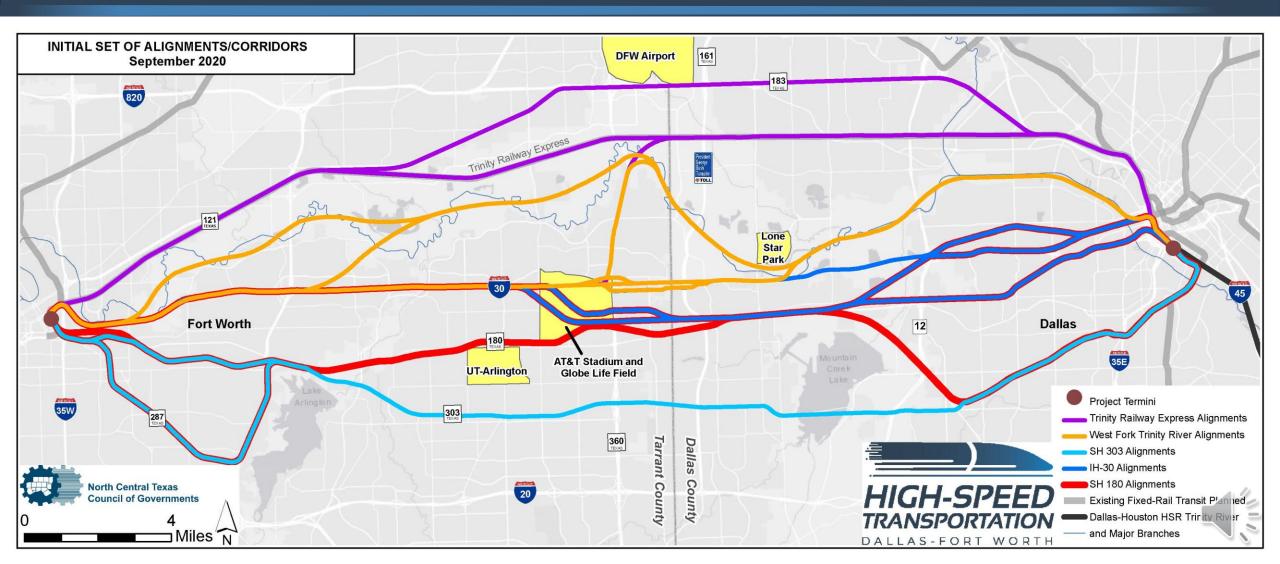
Initial Alignments/Corridors

- Initial alignments developed based on previous studies
- Trying to use existing transportation corridors
- Right-of-Way may be public or private, depending on the method used for project delivery
- All alignments connect to the proposed Dallas highspeed rail station and the Fort Worth Central Station

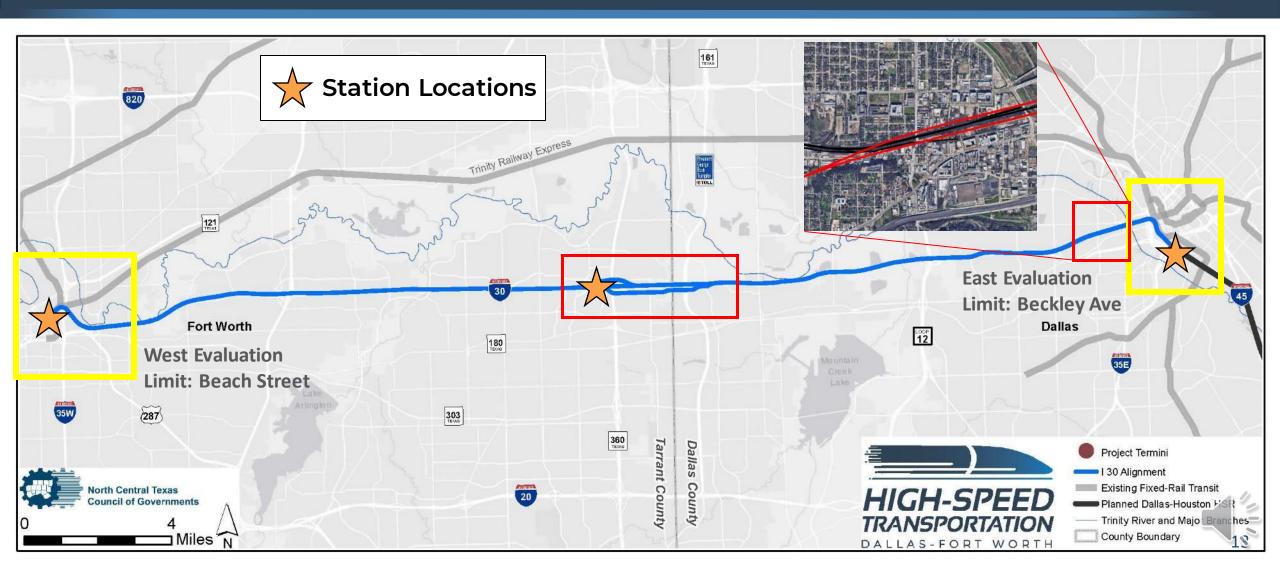
43 end-to-end (Dallas to Fort Worth) alignments/corridors were identified



Initial Set of Alignments/Corridors



Recommended Phase 1 Alignments



Initial Modes of Transportation

Conventional








High-Speed









Maglev

Hyperloop

Emerging Technologies

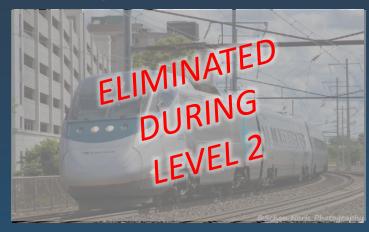


Recommended Phase 1 Modes

Conventional



Higher-Speed



High-Speed











Hyperloop



Next Steps

Project Next Steps

- Wrap-up Phase 1
 - o Recommendations approved by Regional Transportation Council
- Initiate Phase 2
 - o Two-year timeframe anticipated
 - o Environmental document in accordance with NEPA
 - o Preliminary Engineering
 - o Financial and Project Management Plans
 - o Public, Stakeholder, and Agency Outreach



Stay Connected

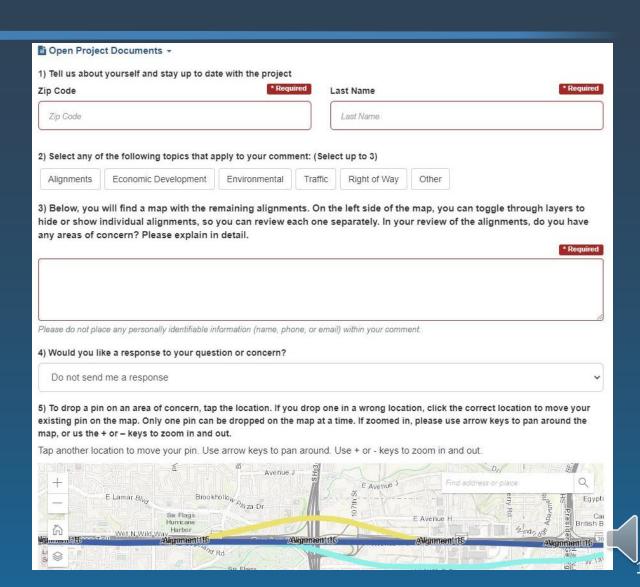
Stay Connected to DFWHSTC

Project Website Link

www.nctcog.org/dfw-hstcs

Interactive Online Public Comment Form

For future public meeting dates, please monitor the project website.



Additional Outreach

- Project team is available to speak at events or to groups within the project study area
- Please contact us with meeting requests or outreach suggestions!

Rebekah Gongora Communications Manager 682.433.0477 rgongora@nctcog.org





Dan Lamers, PE Senior Program Manager 817.695.9263 dlamers@nctcog.org

Rebekah Gongora Communications Manager 682.433.0477 rgongora@nctcog.org Brendon Wheeler, PE, CFM
Principal Transportation Planner
682.433.0478
bwheeler@nctcog.org



Thank you for your interest and time!

Online Comment Form and Project Information: www.nctcog.org/dfw-hstcs

General Questions:

Email HST_DFW@nctcog.org



