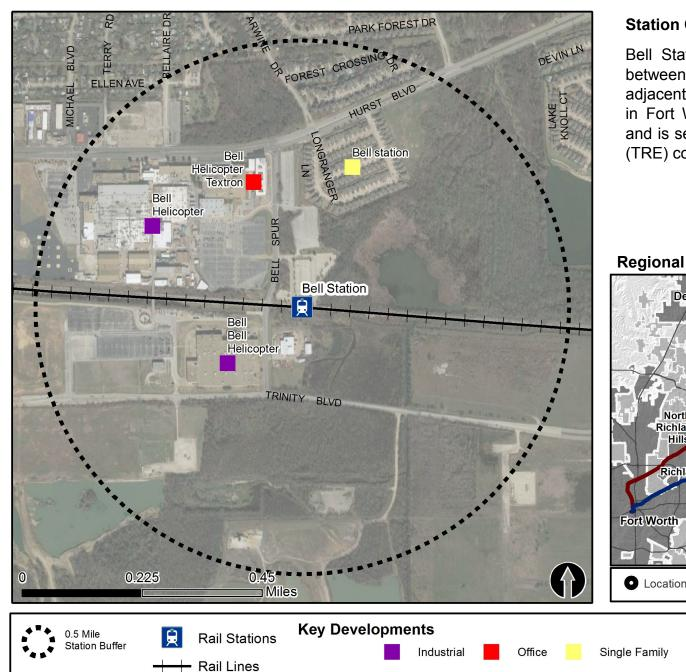
Rail Station Fact Sheet – Bell Station

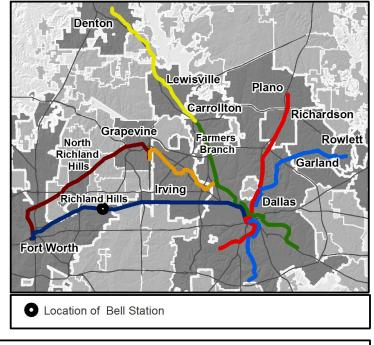




Station Overview

Bell Station is located on Bell Spur Road between Hurst and Trinity Boulevards adjacent to the Bell Helicopter Textron facility in Fort Worth. The station opened in 2000 and is served by the Trinity Railway Express (TRE) commuter rail.

Regional Rail Transit Lines



Rail Station Fact Sheet – Bell Station

Station Characteristics¹

Address	3232 Bell Helicopter Drive
City	Fort Worth
Agency	Trinity Railway Express
Rail Line(s)	TRE
Corridor	Trinity Railway Express
Year Opened	2000
Park & Ride Spaces	407

Ridership¹

2015 Avg. Weekday	480
2015 Avg. Saturday	150
2015 Avg. Sunday	N/A

2014 On-Board Transit Survey: Access Mode to Station²

Bike	3.7%
Drive Alone	45.0%
Carpool	7.5%
Walk	11.7%
Drop Off	29.9%
Other	0.0%
Transit Transfer	2.1%

Station Area Plans and Studies

Title

Publisher

Year

Web Location

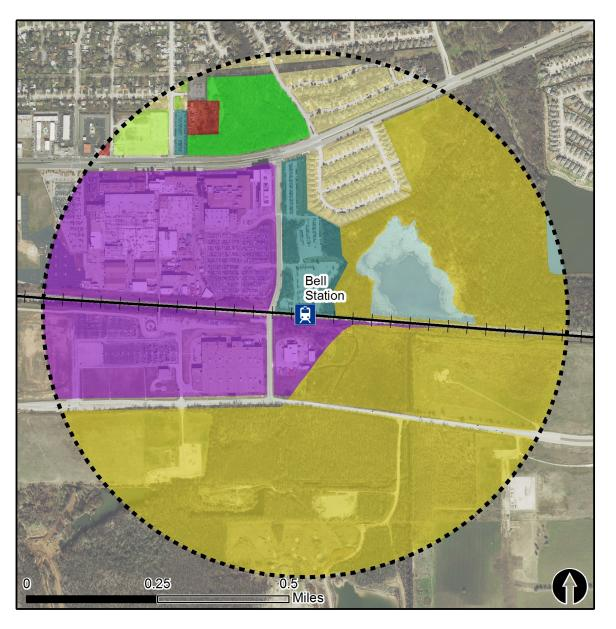


Demographics ³	
Total Population	3,063
Population Density (pop/sq. mile)	1,000
Average Median Age	36
Average Median Income	\$74,980.50
Housing ³	
Total Housing Units	1,066
Housing Density (units/sq. mile)	348
Percent Occupied	95%
Percent Owner-Occupied	76%
Percent Renter-Occupied	24%
Commute To Work ³	
Percent Automobile	93.6%
Percent Drive Alone	81.4%
Percent Carpool	12.2%
Percent Transit	1.7%
Percent Bike	0.0%
Percent Walk	0.6%
Percent Other	0.0%
Percent Work from Home	4.1%
Percent Zero-Vehicle Households	3.5%

Traffic Survey Zone 2017 Employment Forecast²

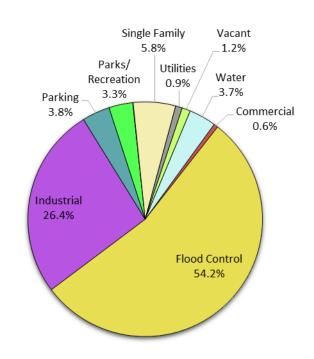
Total Jobs	9,622
Job Density (jobs/sq. mile)	4,085

Land Use (2016) – Bell Station





Land Use Percentages

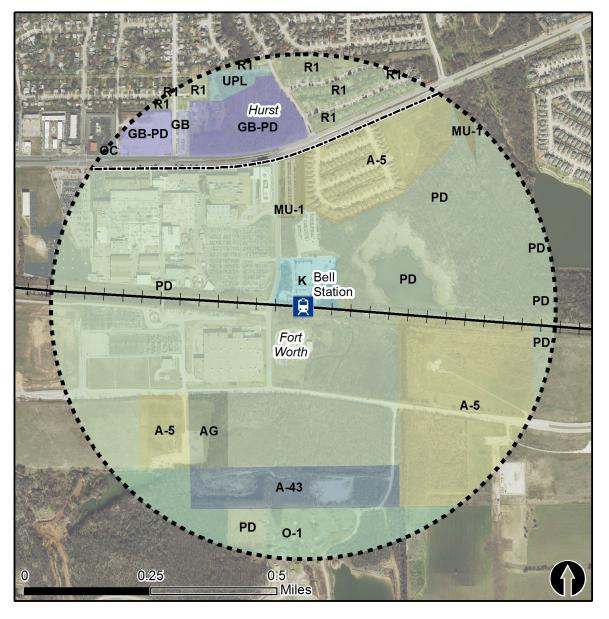




Â

Rail Stations ++++ Rail Lines

Zoning (2016) – Bell Station



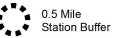


Zoning Districts

- Forth Worth (2014)
 A-43, A-5 One Family
 AG Agricultural
 K Heavy Industrial
 PD Planned Development
 MU-1 Mixed-Use One
 O-1 Flood Plain
 Hurst (2014)
 GB-PD General Business Planned Development
 R1 Dwelling District
 OC Outdoor Commercial
- UPL Parks & Open Space

For more information on zoning, please visit the City of Fort Worth Zoning website at: <u>http://fortworthtexas.gov/zoning/</u>

City of Hurst at : http://www.hursttx.gov/index.aspx?page=141



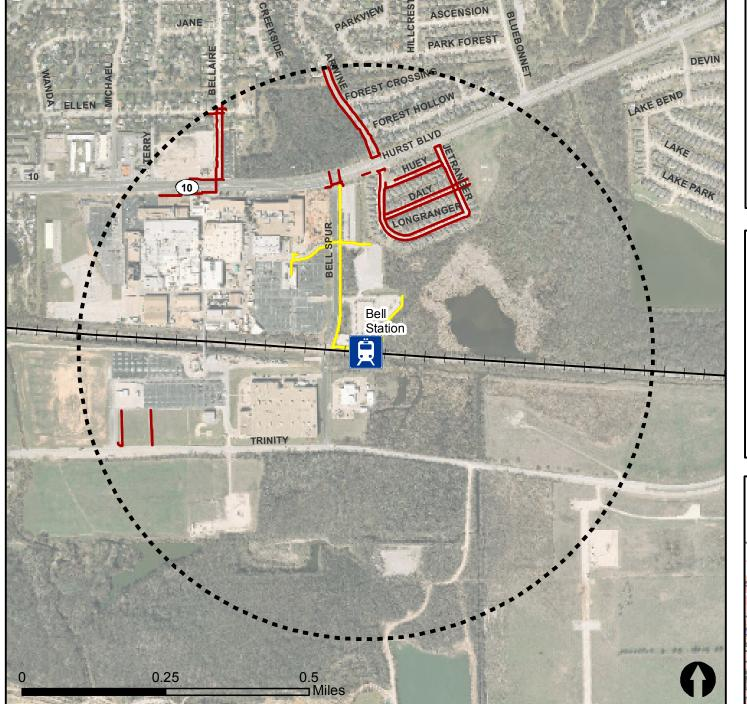
Ö

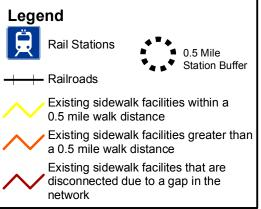
Rail Stations +++ Rail Alignment

Pedestrian Routes to Rail - Bell Station

Last Updated: February 2015







Project Overview

The Pedestrian Routes to Rail study identifies all existing pedestrian facilities within a half-mile radius of existing light rail and commuter rail stations in the Dallas-Fort Worth region based on 2014 data. ArcGIS Network Analyst tool was used to identify continuous facilities that are less than or greater than a half-mile actual walking distance to a station. The maps also reflect existing facilities that are disconnected due to gaps or other barriers not allowing a continuous pedestrian route to a station. The maps do not reflect the condition or ADA compliance of the existing infrastructure. More information on the Routes to Rail study and methodology is available at:

nctcog.org/RoutesToRail



Bicycle Routes to Rail - Bell Station



0.5 Mile Station Buffer

