

School Crossing Guards Initiative

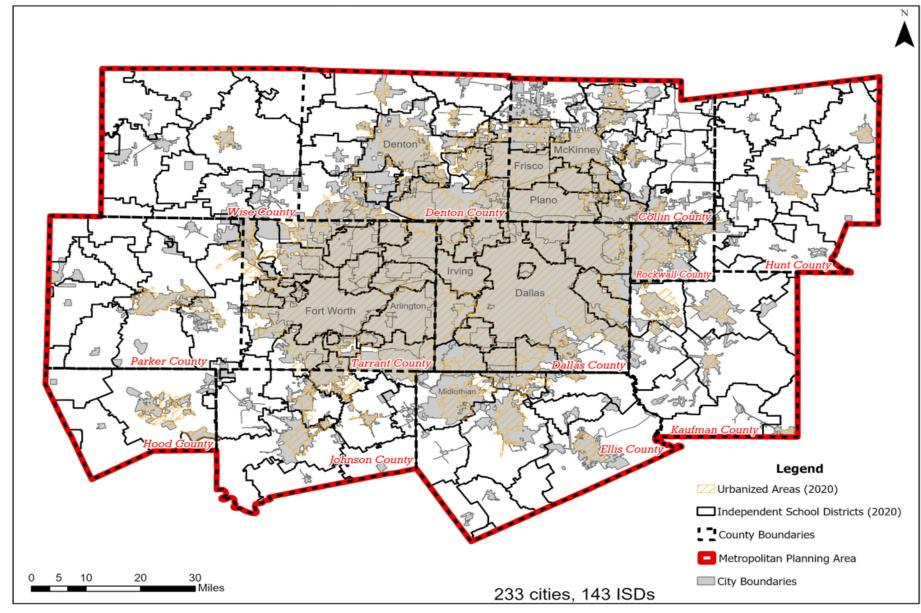
Request and Problem

- Received request for assistance with methods for determining placement of crossing guards
- Address lack of state/federal guidance on crossing guard placement
- Explore possibility of developing regionally-consistent implementation method
- Goal to improve student and guard safety

What We Have Done

- Surveyed stakeholders
- Reviewed state, federal, other guidance
- Compared examples of city crossing guard guidance in the region
- Hosted a regional coordination meeting to update and receive feedback
- Distributed and analyzed an updated survey
- Began development of Safe Streets and Roads for All (SS4A) grant application

Metropolitan Planning Area, Urbanized Areas, Cities and ISDs



1,869 public schools in the MPO boundary and 569 charter/private schools

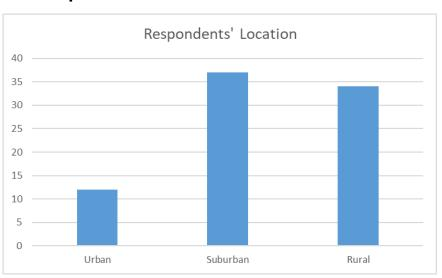
- 1,207 Elementary Schools
- 361 Middle Schools
- 301 High Schools

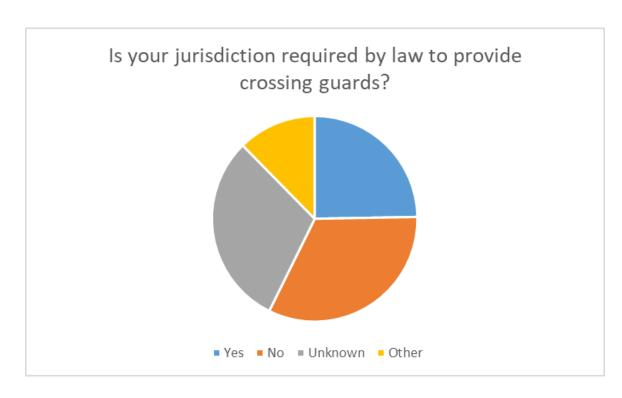
Updated Survey

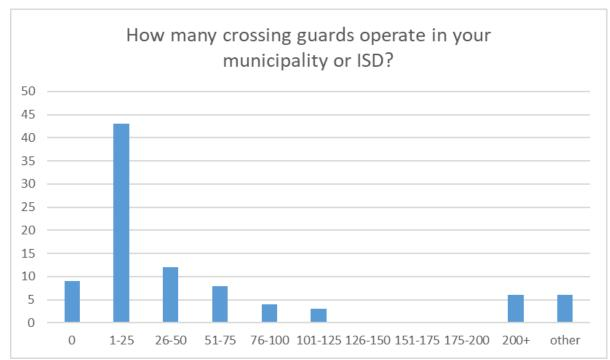
Purpose:

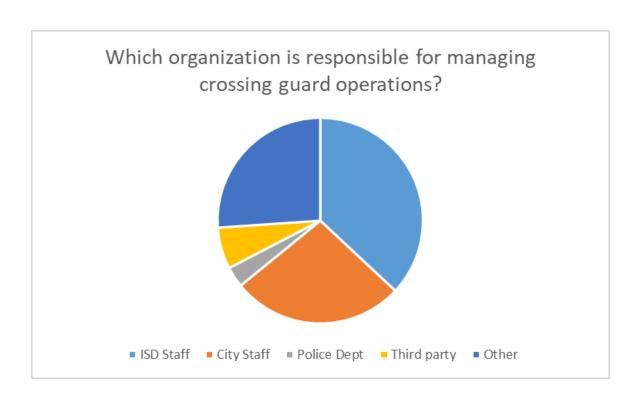
- Explore more in-depth topics based on input from stakeholder meeting
- Target a more diverse range and larger number of respondents
- Gain a better picture of the challenges and current practices around crossing guards
- Inform recommendations for crossing guard implementation process

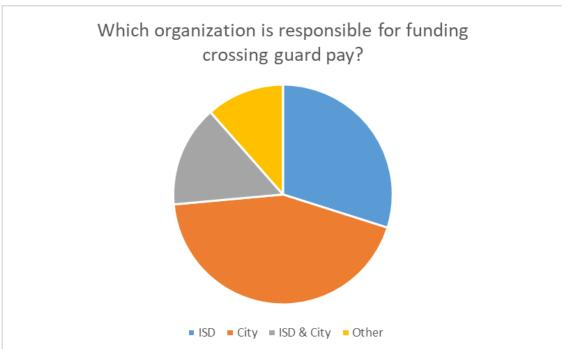
- Sent to ISD admin. assistants, NCTCOG governments/ representatives
- Received over 90 responses
- Rural, urban, and suburban respondents

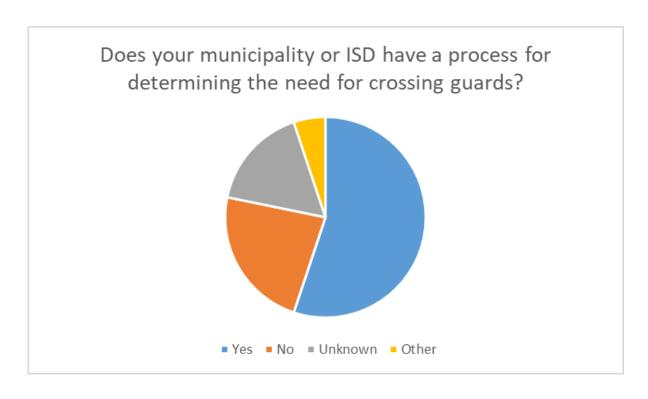




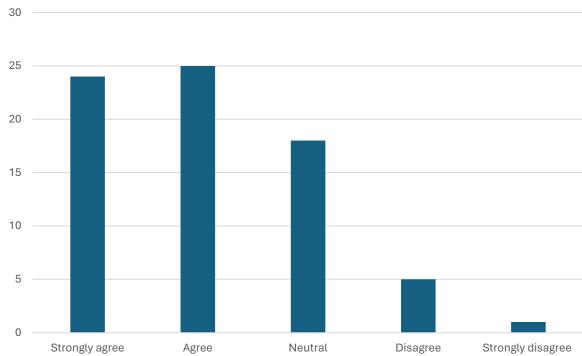


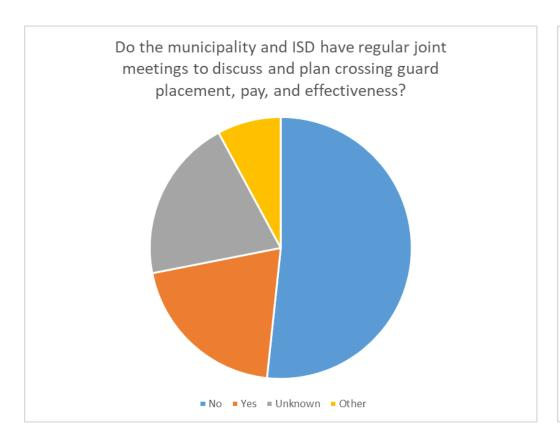


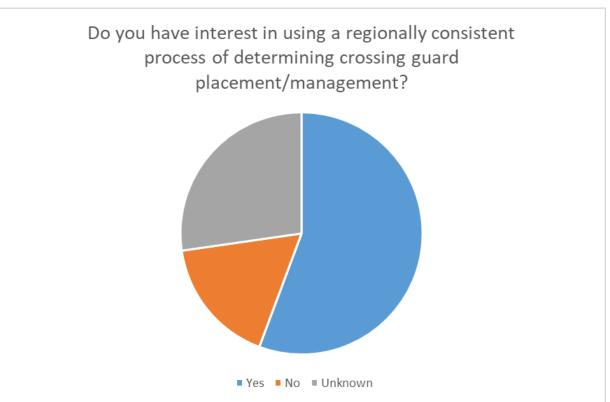




Staffing crossing guard positions is very difficult.







Safe Streets and Roads for All (SS4A) Grant Program

- Created through the Bipartisan Infrastructure Law (BIL)
- Purpose: prevent deaths and serious injuries on our roadways
 - Focus on comprehensive safety action planning and implementing projects/strategies identified in safety action plans
- \$1.26B for FY24 available
- Inclusive of all types of roadway safety interventions across the Safe Systems Approach
- One application per agency allowed

NCTCOG Regional Safe Streets Planning/Demonstration Grant Project

Crossing Students Safely in the Dallas-Fort Worth Region (CroSS-DFW)

- Conduct additional planning around schools in targeted corridors and beyond recommended by the Regional Roadway Safety Plan and the Regional Pedestrian Safety Action Plan:
- Focusing on School Crossing Safety Process
 - Review current practices in Urban, Suburban, and Rural Locations
 - Assess safety concerns and interactions with crossing guards, controlled intersections, and mid-block crossings
 - Analyze school crossing flasher's compatibility with traffic signals and technology for early warnings to motorists
 - Develop a recommended regional standard and process for evaluating and determining school guard crossings and markings within the region
 - Strong coordination with local governments and regional Independent School Districts (ISDs)

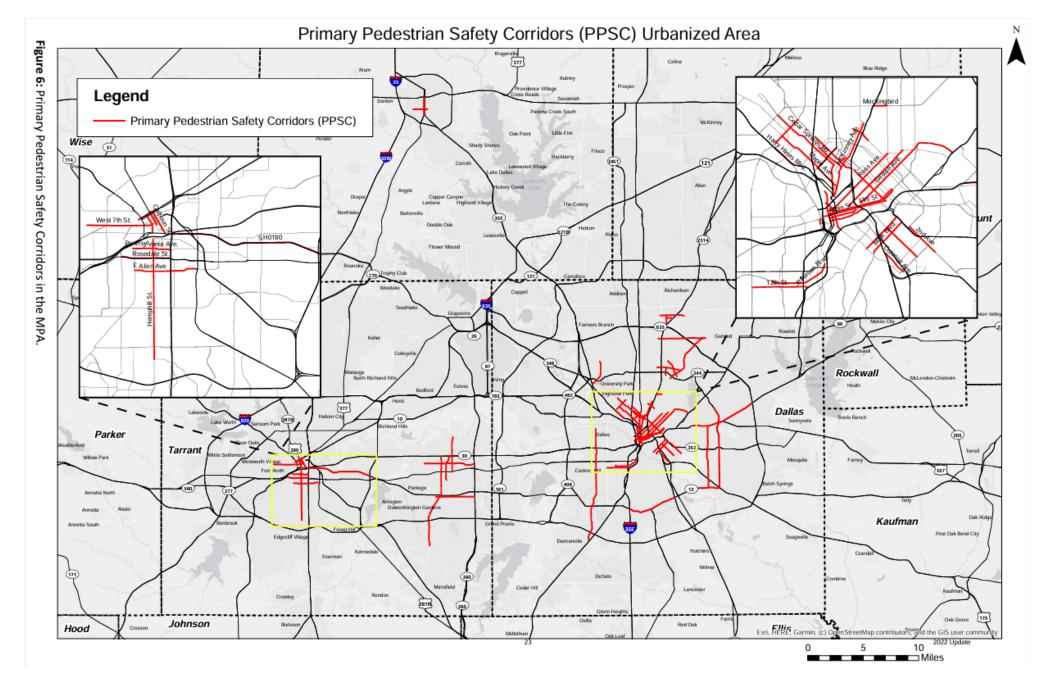
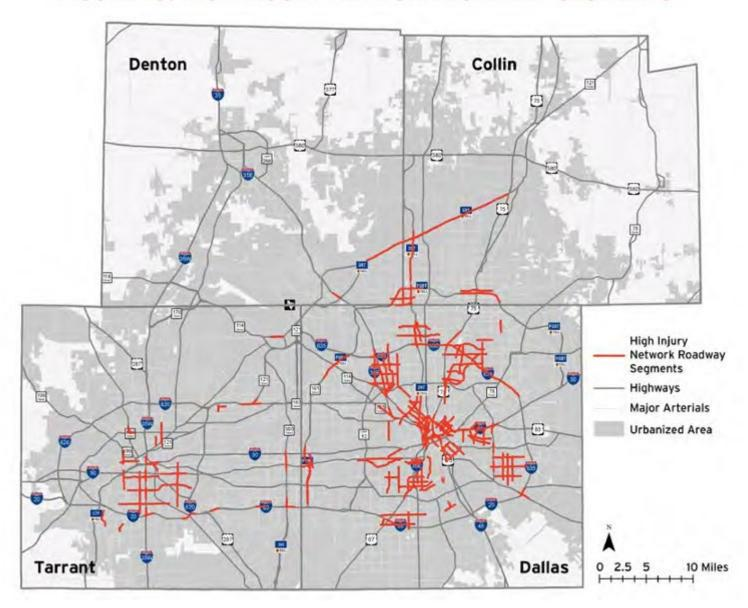



FIGURE 18: HIGH INJURY NETWORK ROADWAY SEGMENTS



www.nctcog.org/rsp 12



Next Steps

- Submit grant application (due May 16)
 - If awarded, hire consultant for regional study
- Follow up with stakeholder group to review survey results and discuss work plan

Contact Us



Karla Windsor, AICP
Senior Program Manager
kwindsor@nctcog.org | 817-608-2376



Shawn Conrad, PhD
Principal Transportation Planner
sconrad@nctcog.org | 817-704-5695



Devia Joshi Transportation Planner

djoshi@nctcog.org | 682-320-2842

